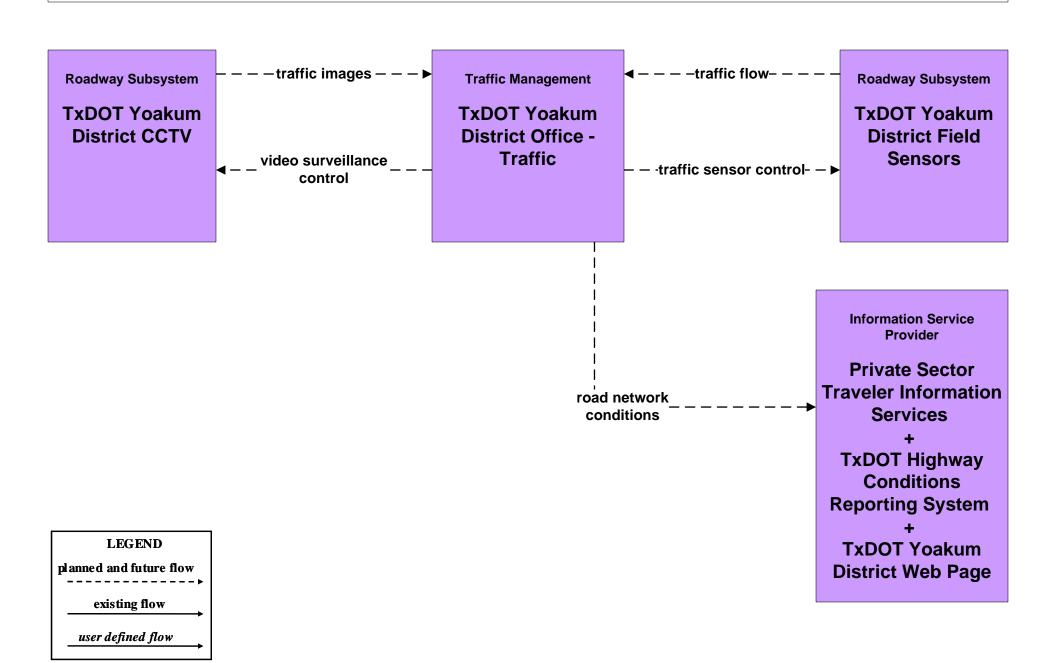
#### **Yoakum Regional ITS Architecture**

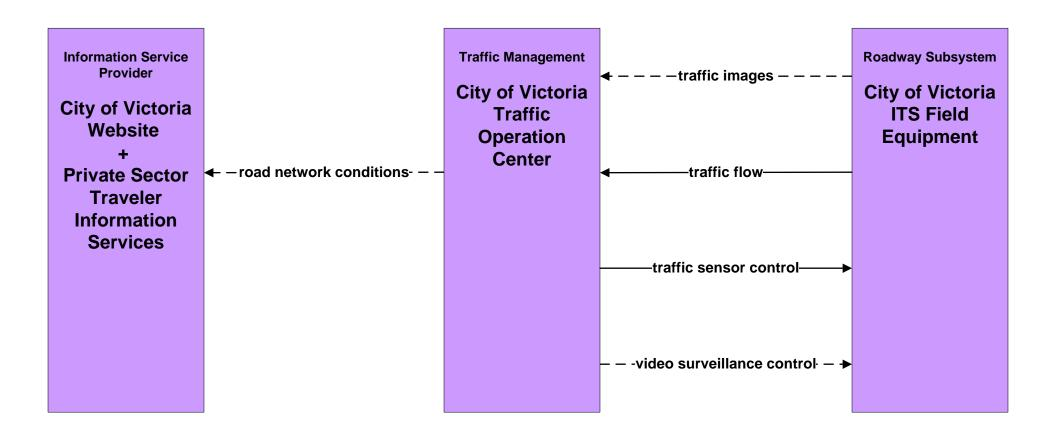
**Customized Market Package Diagrams** 

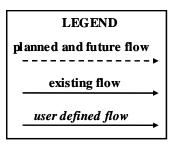
Advanced Traffic Management Systems (ATMS)

#### ATMS01 - Network Surveillance TxDOT Yoakum District Office - Traffic

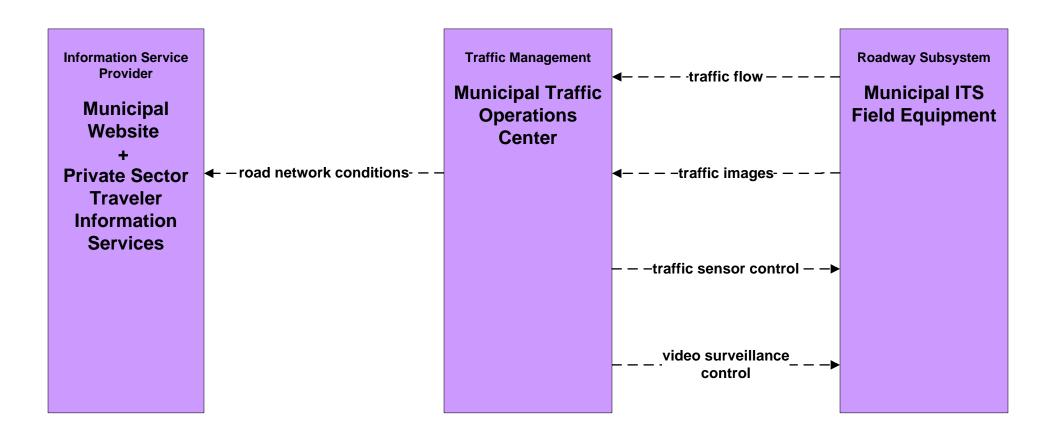


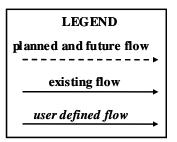
#### ATMS01 - Network Surveillance City of Victoria Traffic Operations Center



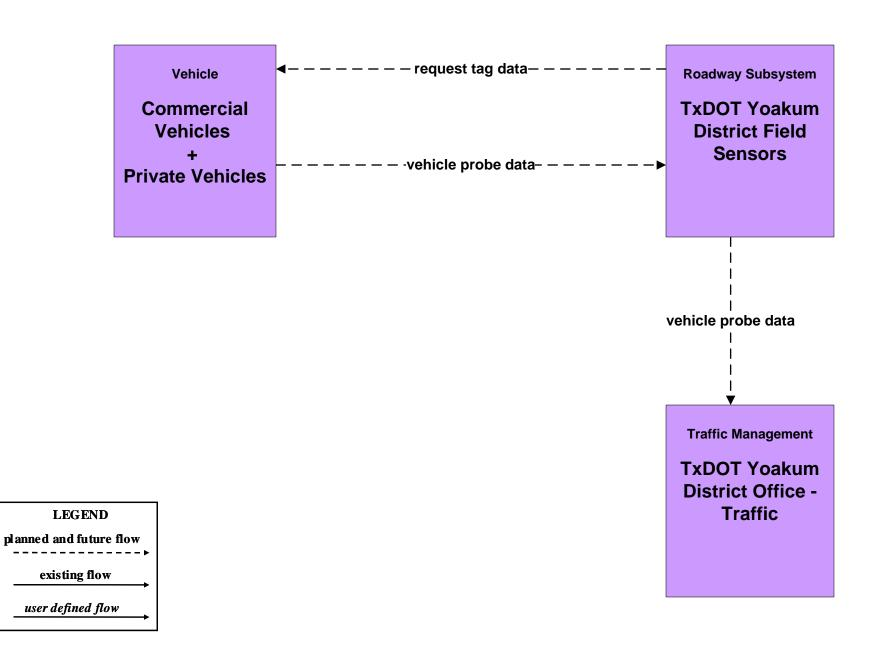


# **ATMS01 - Network Surveillance Municipal Traffic Operations Center**

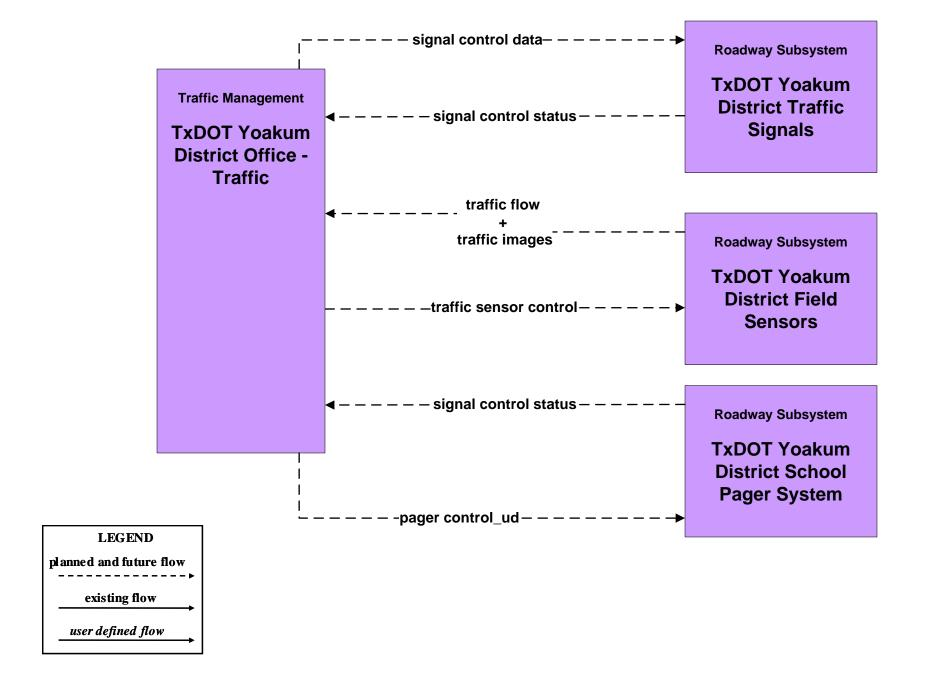




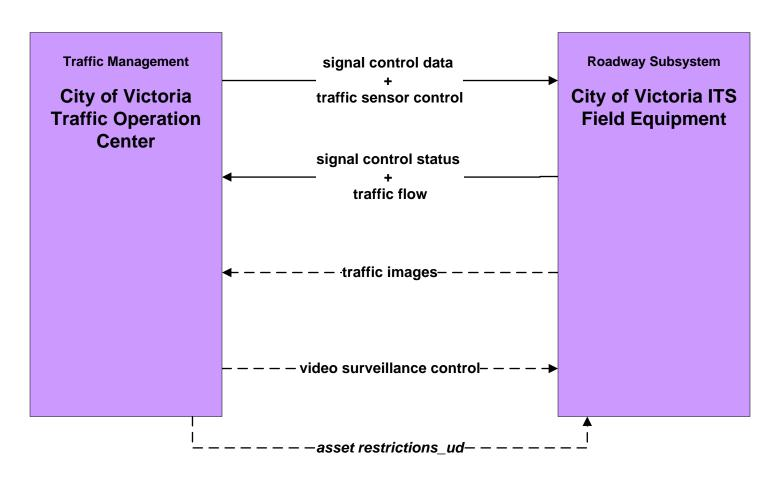
#### ATMS02 - Probe Surveillance TxDOT Yoakum District - Traffic

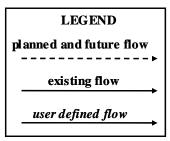


#### ATMS03 - Surface Street Control TxDOT Yoakum District - Traffic

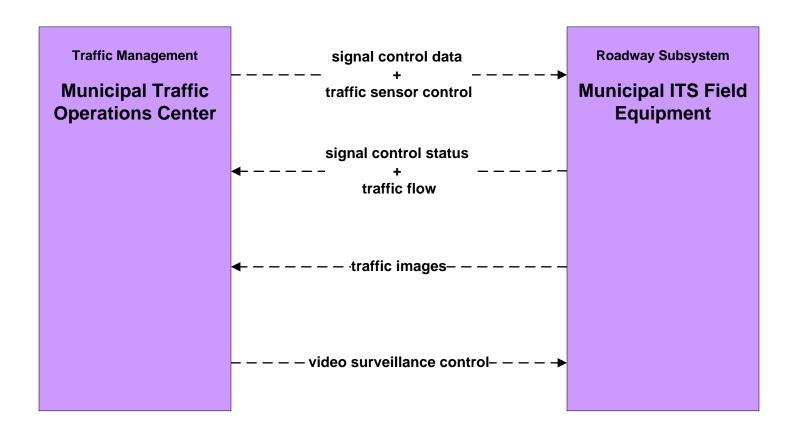


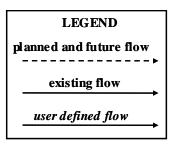
#### ATMS03 - Surface Street Control City of Victoria Traffic Operations Center



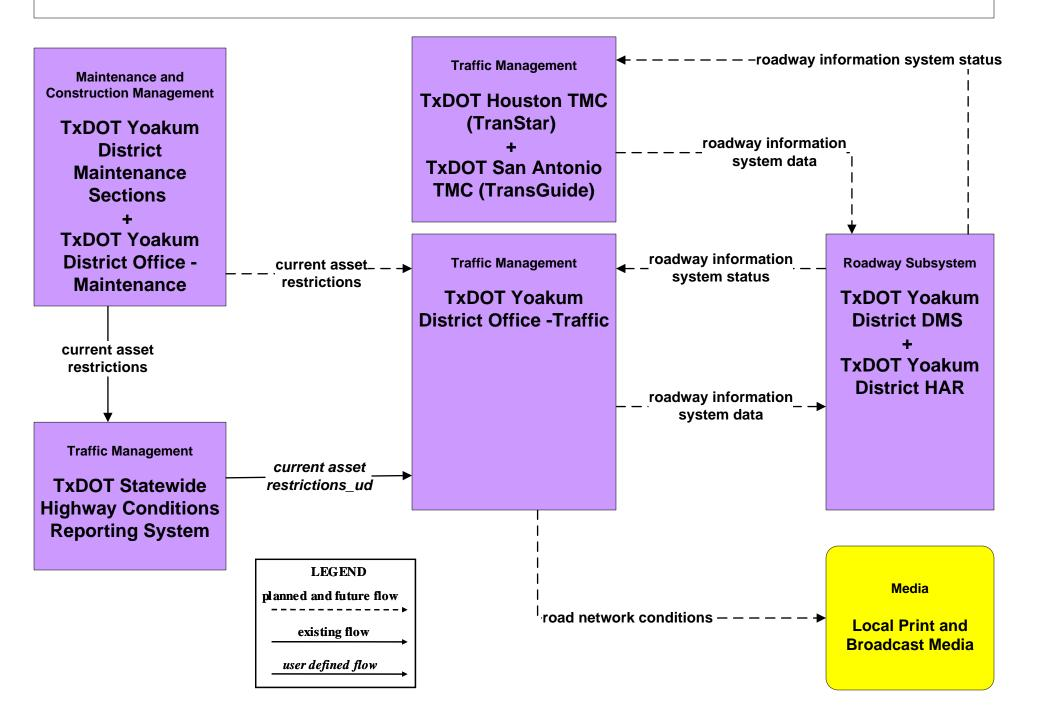


# **ATMS03 - Surface Street Control Municipal Traffic Operations Center**

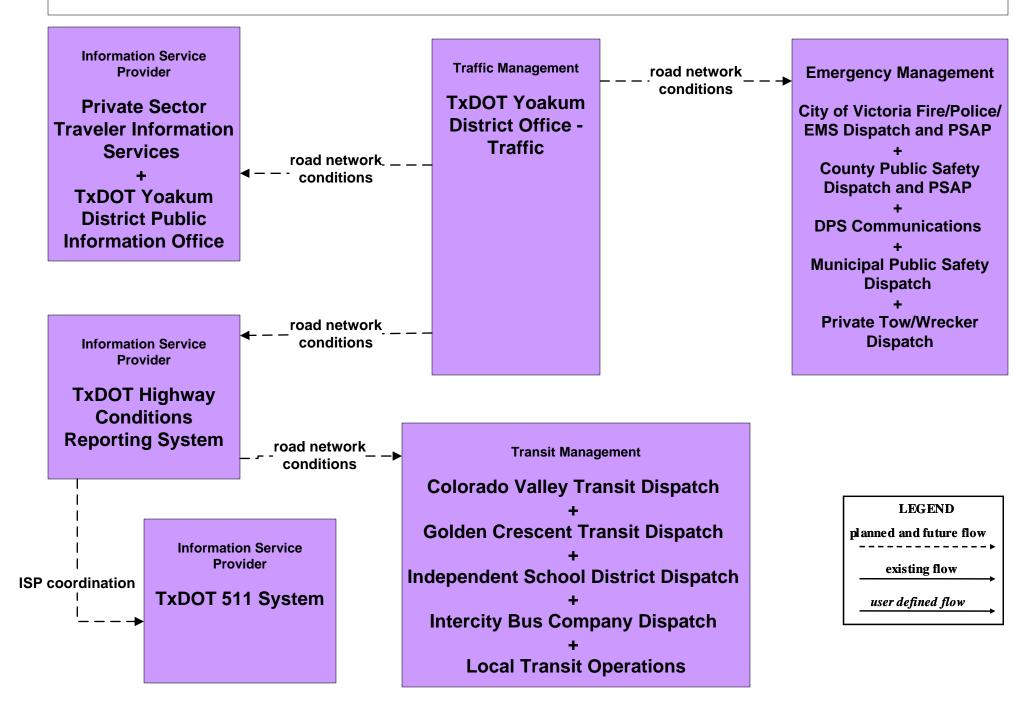




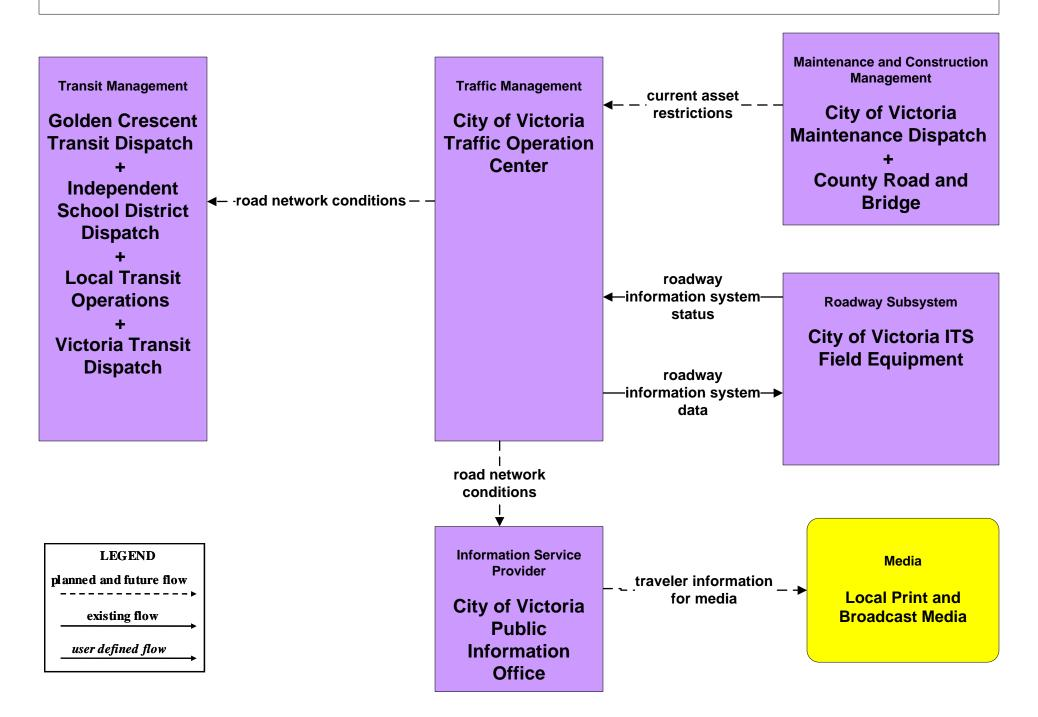
#### ATMS06 - Traffic Information Dissemination TxDOT Yoakum District – Traffic



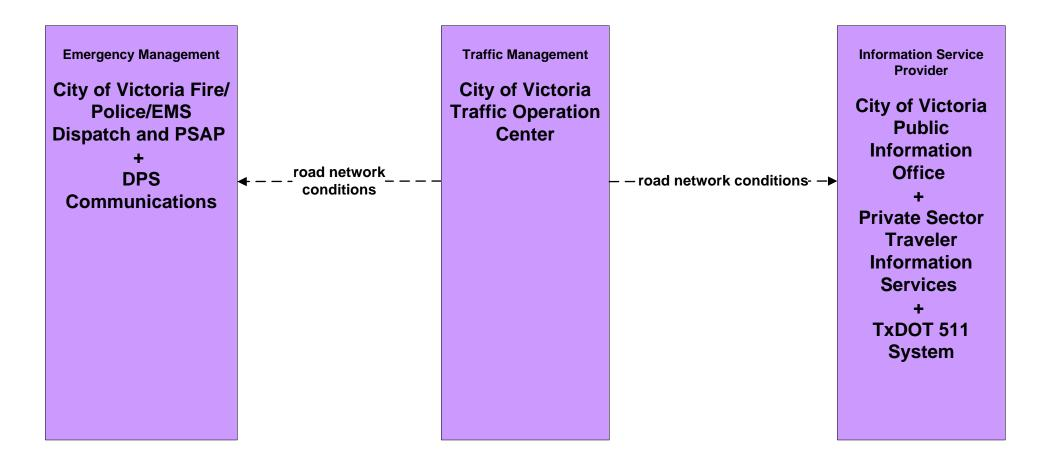
# ATMS06 - Traffic Information Dissemination TxDOT Yoakum District Office - Traffic (TM to EM / ISP)

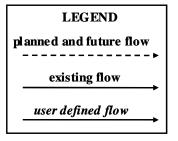


# ATMS06 - Traffic Information Dissemination City of Victoria Traffic Operations Center (1 of 2)

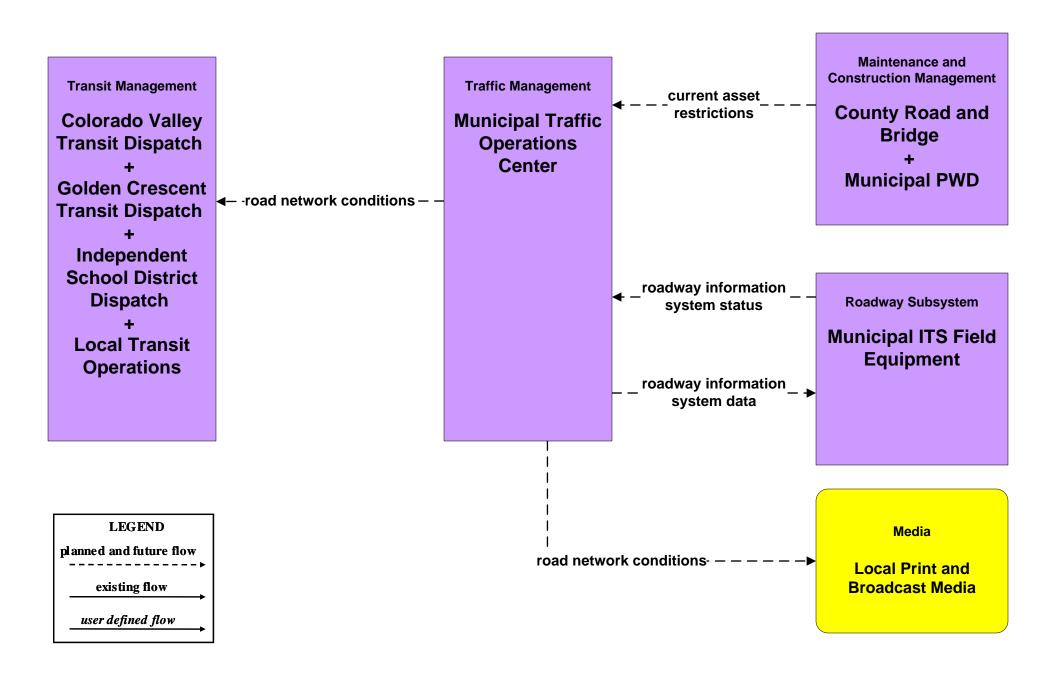


#### ATMS06 - Traffic Information Dissemination City of Victoria Traffic Operations Center (2 of 2)

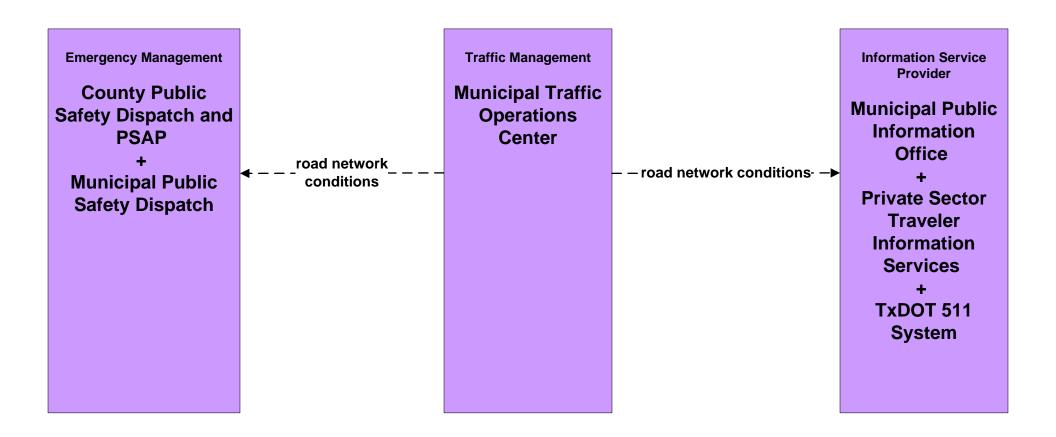


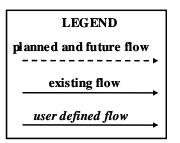


# **ATMS06 - Traffic Information Dissemination Municipal Traffic Operations Center (1 of 2)**

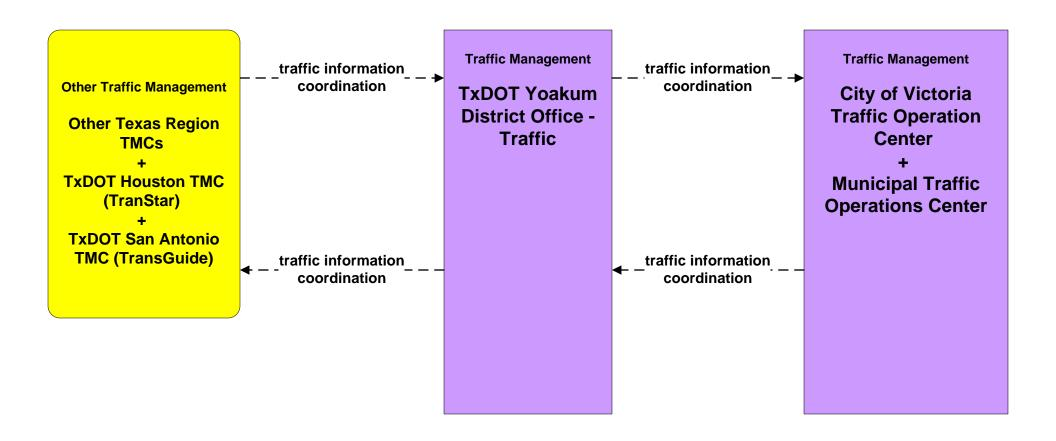


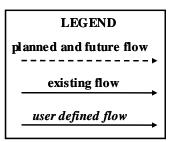
### ATMS06 - Traffic Information Dissemination Municipal Traffic Operations Center (2 of 2)



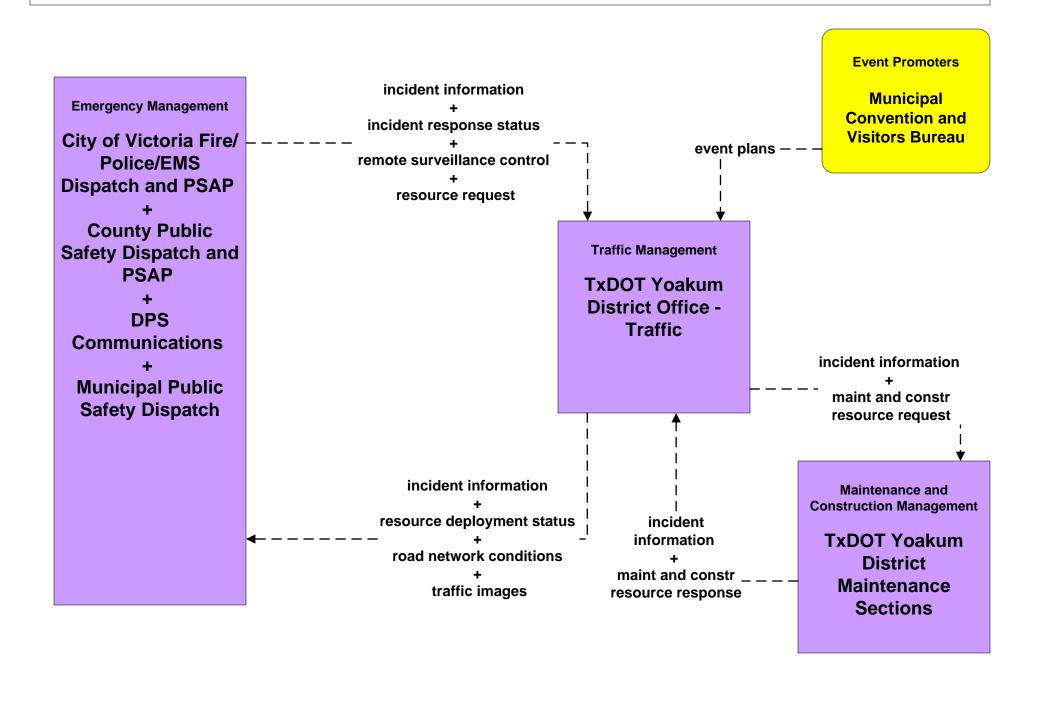


#### ATMS07 - Regional Traffic Control TxDOT Yoakum District Office - Traffic

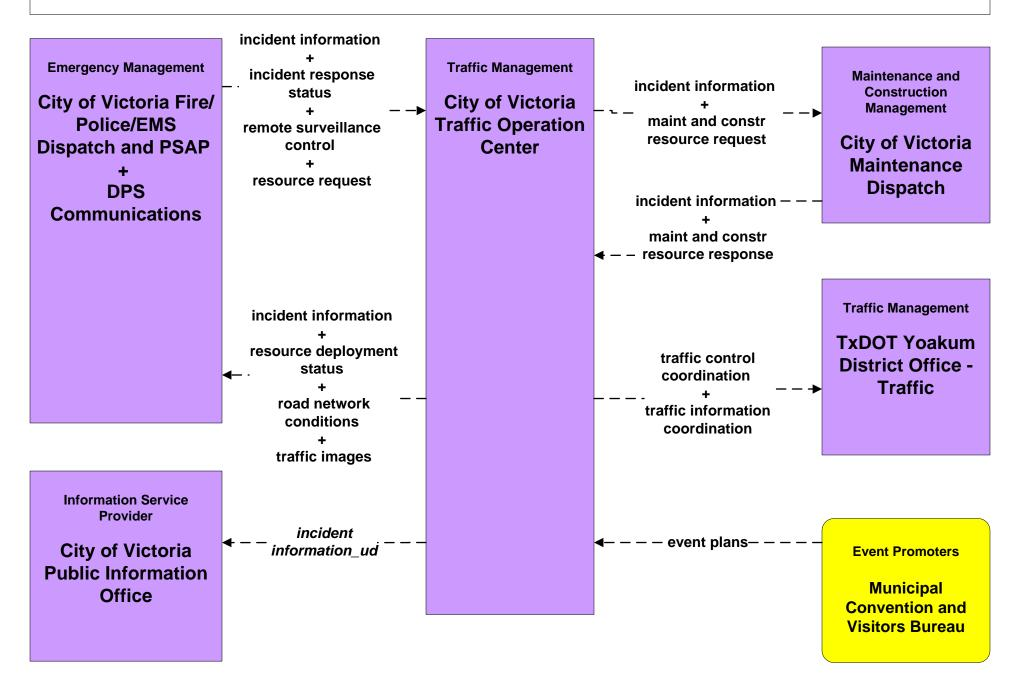




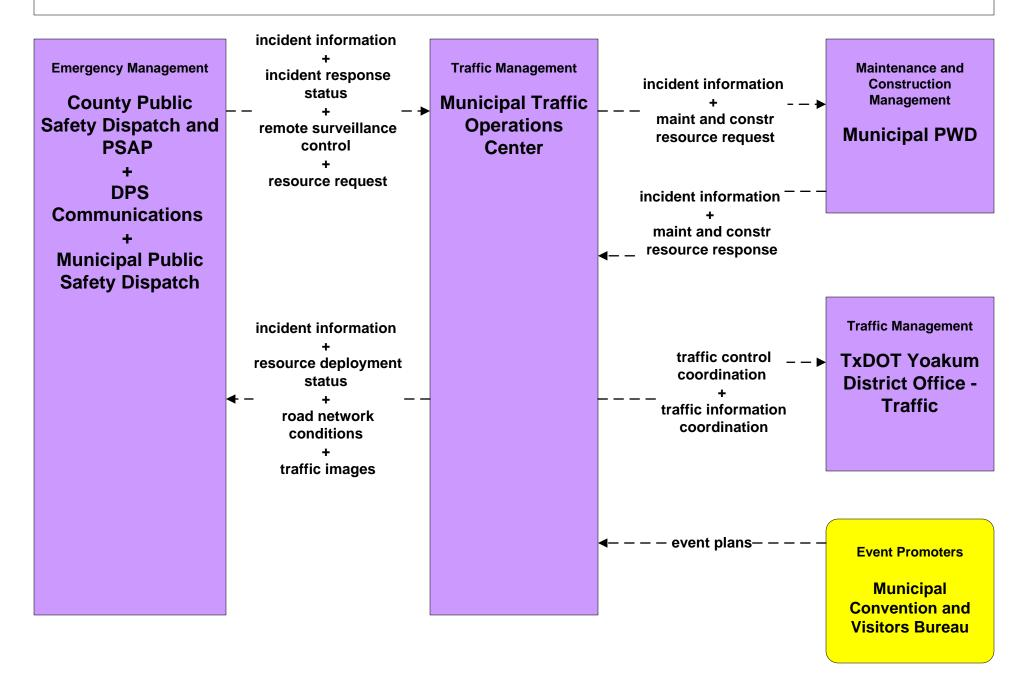
# ATMS08 - Incident Management TxDOT Yoakum District Office - Traffic (TM to EM / MCM)



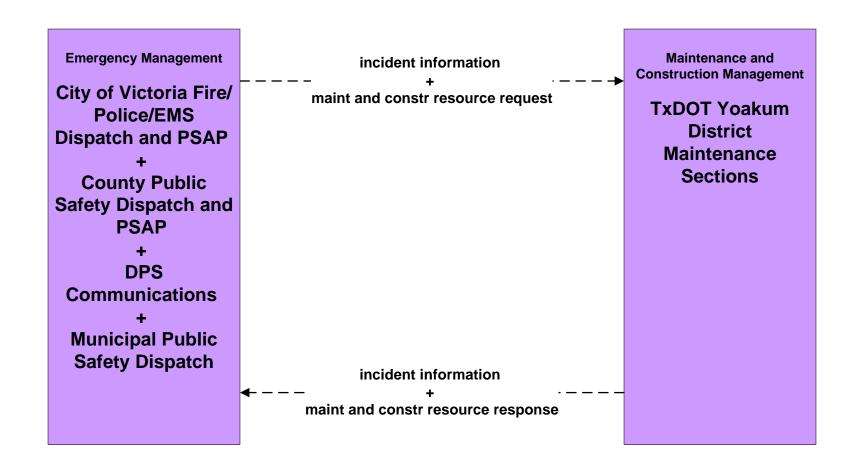
# ATMS08 - Incident Management City of Victoria Traffic Operation Center (TM to EM / MCM)

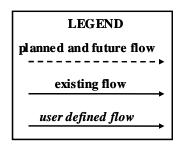


# ATMS08 - Incident Management Municipal Traffic Operations Centers (TM to EM / MCM)

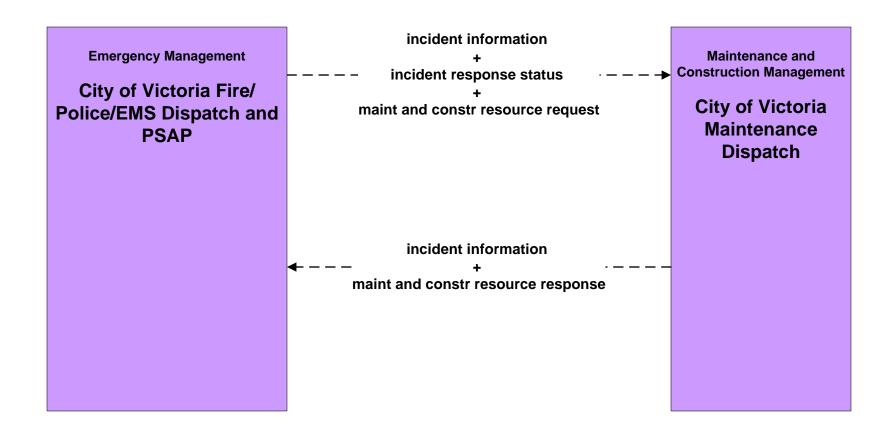


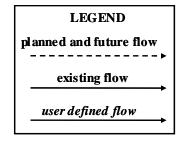
#### ATMS08 - Incident Management TxDOT Yoakum District Maintenance Sections (MCM to EM)



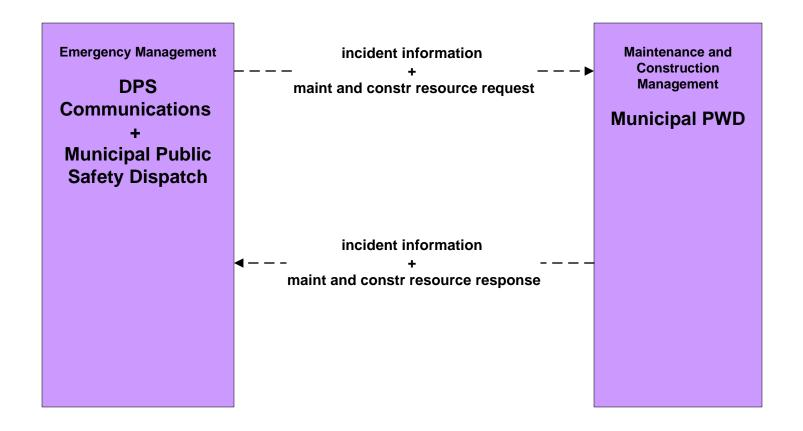


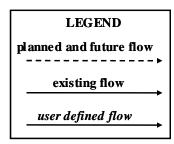
# ATMS08 - Incident Management City of Victoria Maintenance Dispatch (MCM to EM)



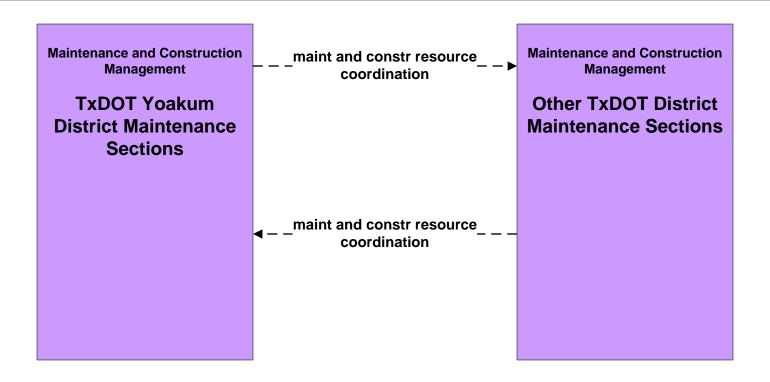


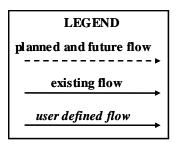
### ATMS08 - Incident Management Municipal PWD (MCM to EM)



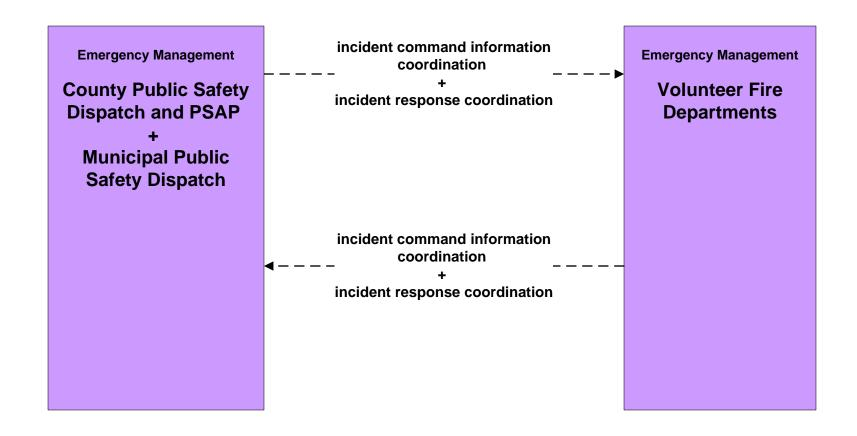


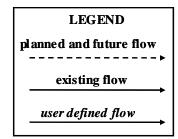
# ATMS08 - Incident Management TxDOT Yoakum District Maintenance Sections (MCM to Other MCM)



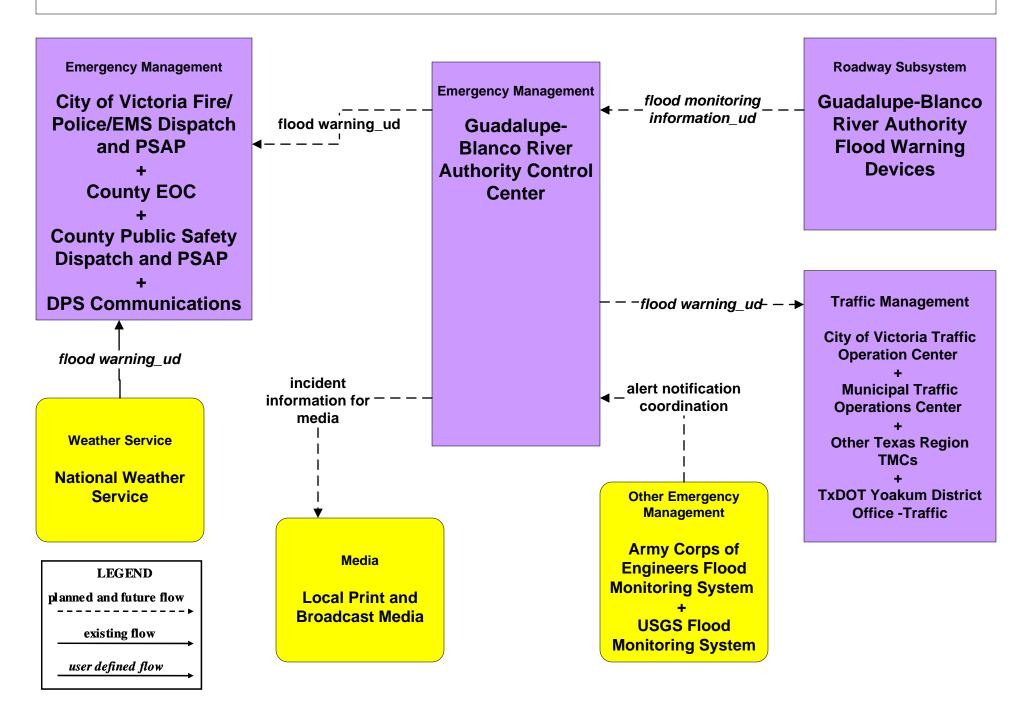


## ATMS08 - Incident Management Volunteer Fire Departments

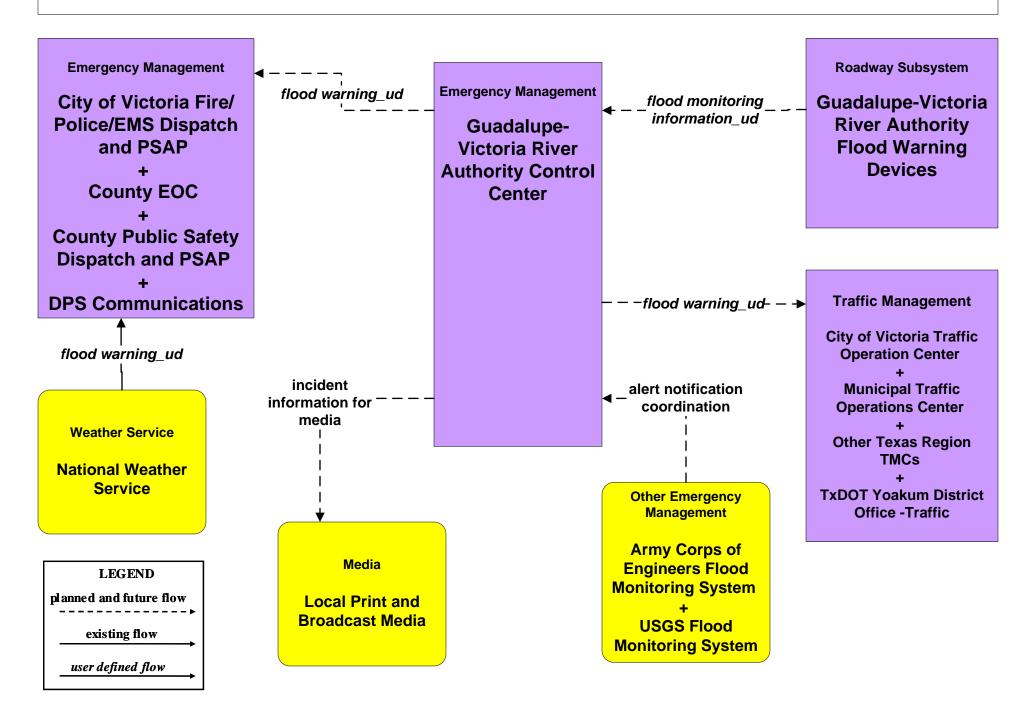




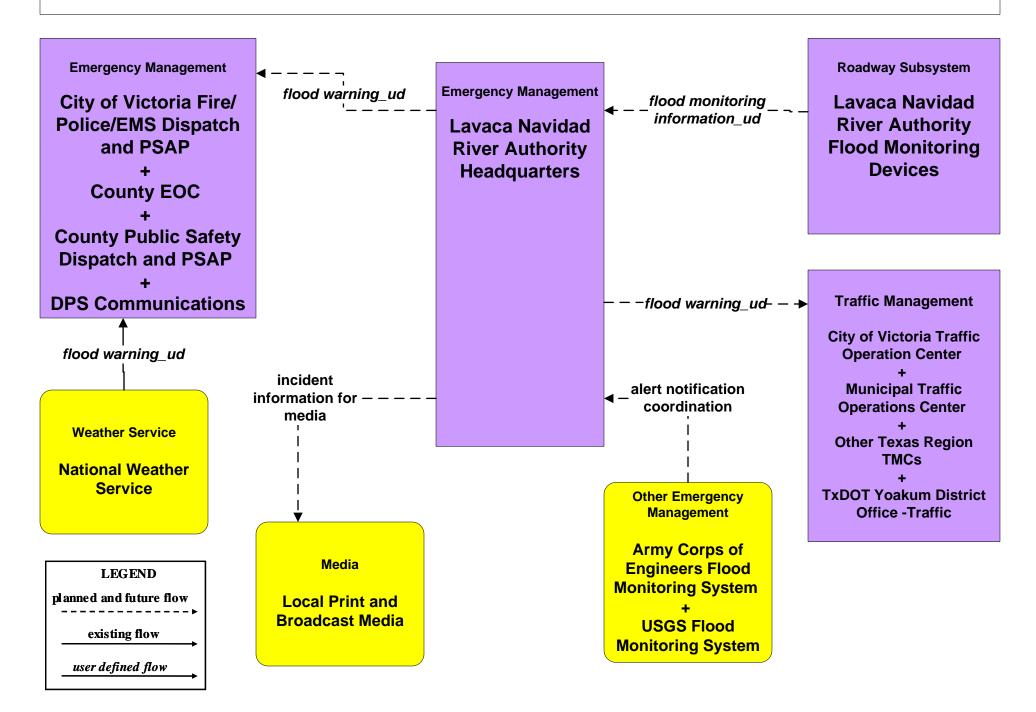
# ATMS08 - Incident Management Flood Monitoring – Guadalupe-Blanco River Authority



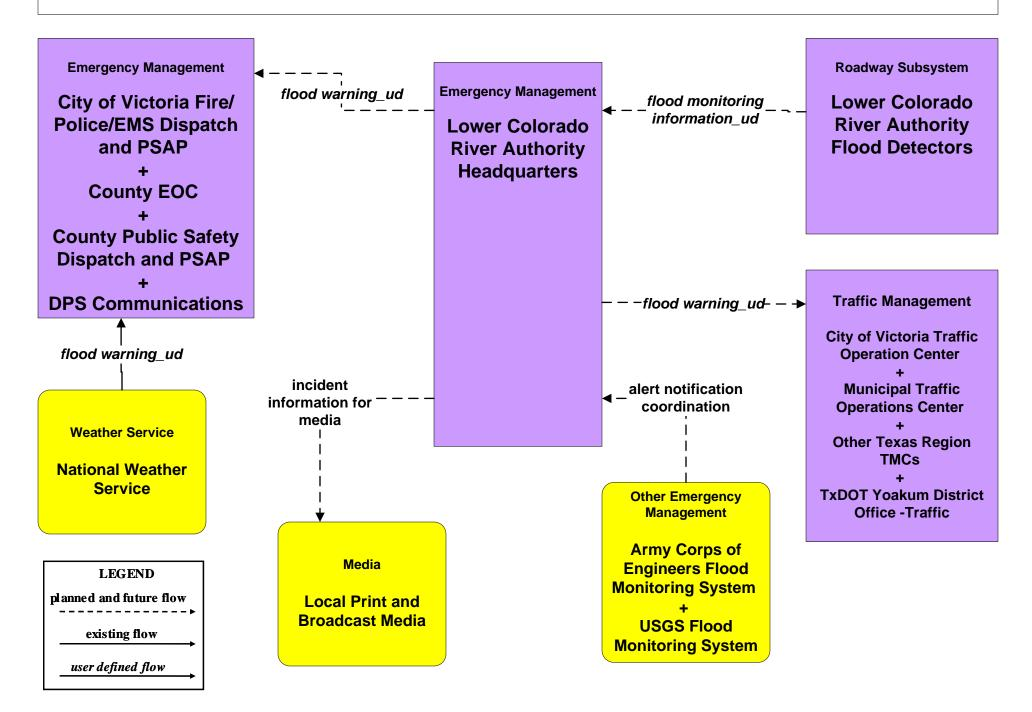
# ATMS08 - Incident Management Flood Monitoring – Guadalupe-Victoria River Authority



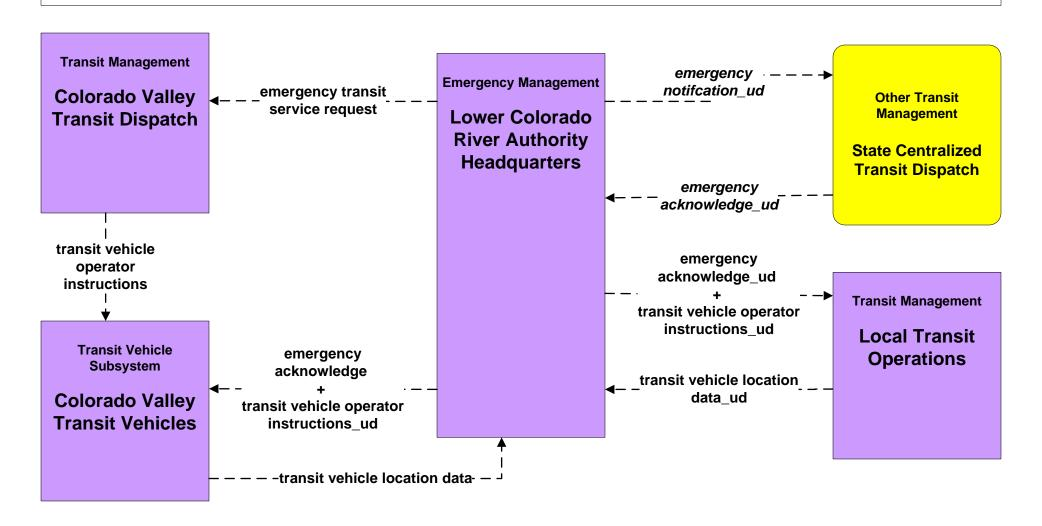
# ATMS08 - Incident Management Flood Monitoring - Lavaca Navidad River Authority

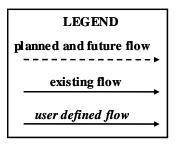


# ATMS08 - Incident Management Flood Monitoring – Lower Colorado River Authority (1 of 2)

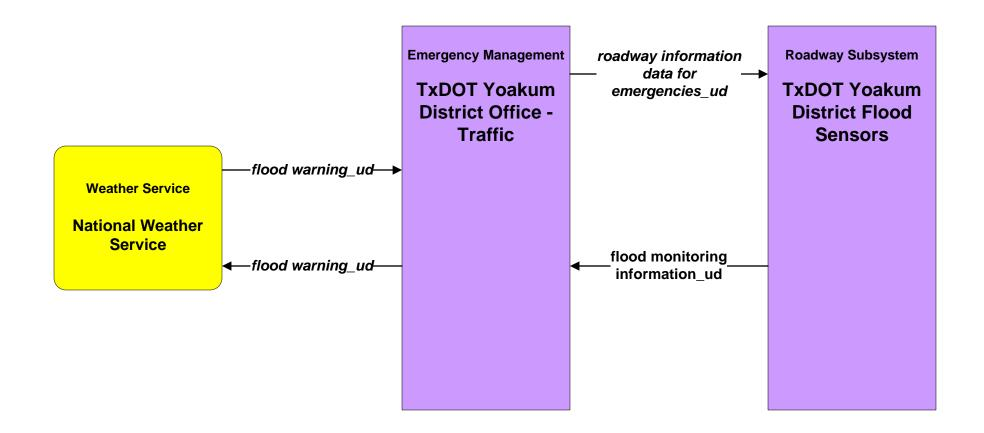


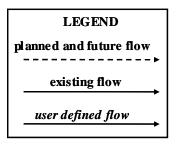
# ATMS08 - Incident Management Flood Monitoring – Lower Colorado River Authority (2 of 2)



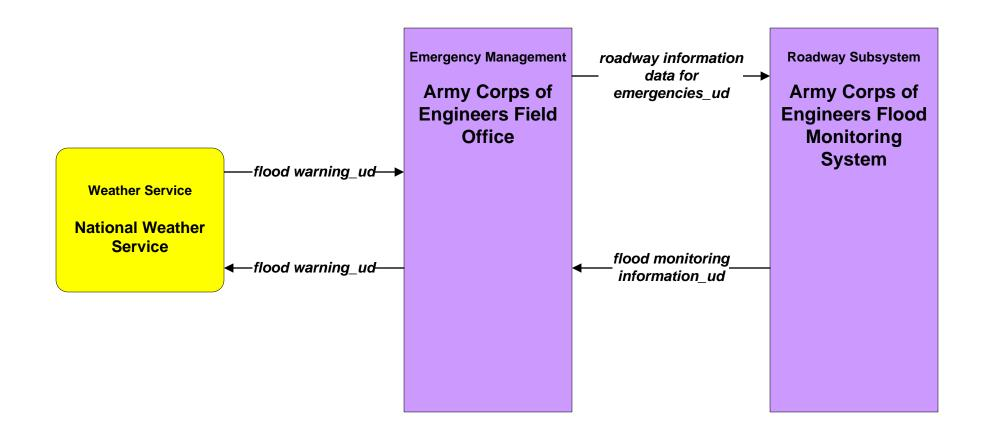


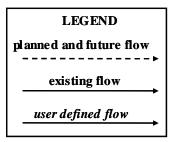
# ATMS08 - Incident Management Flood Monitoring – TxDOT Yoakum



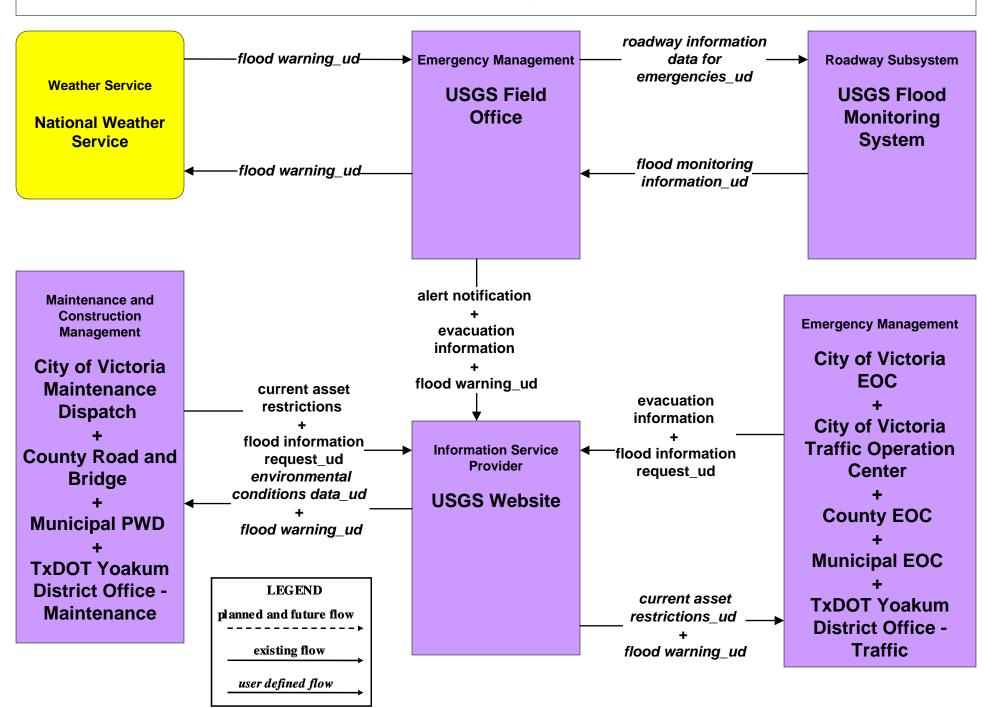


#### ATMS08 - Incident Management Flood Monitoring – Army Corps of Engineers

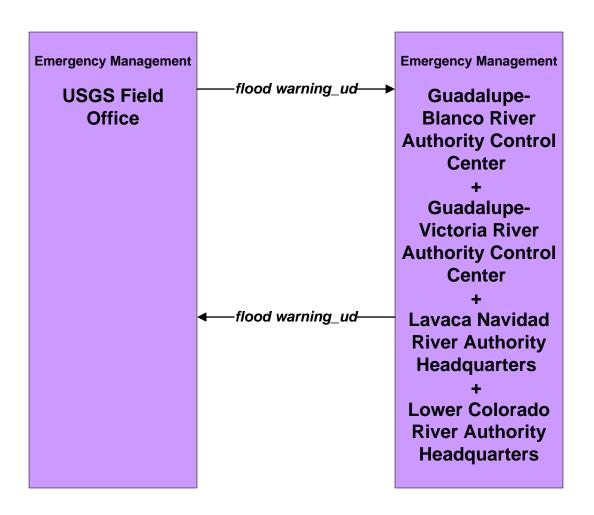


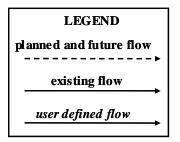


## ATMS08 - Incident Management Flood Monitoring – USGS

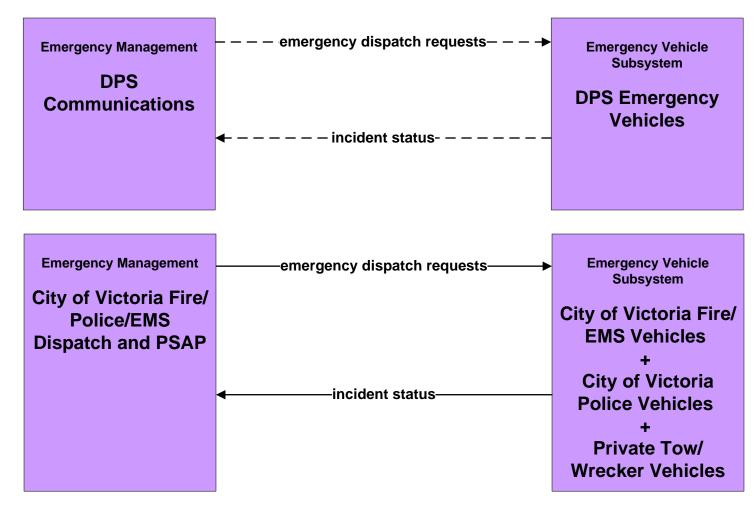


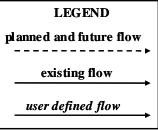
#### **ATMS08 - Incident Management** Flood Monitoring – Coordination



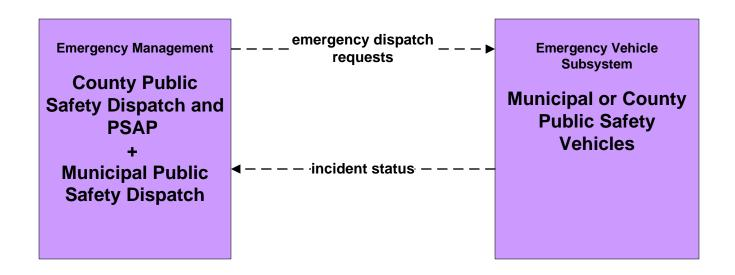


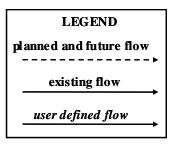
# ATMS08 - Incident Management (EM to EVS)



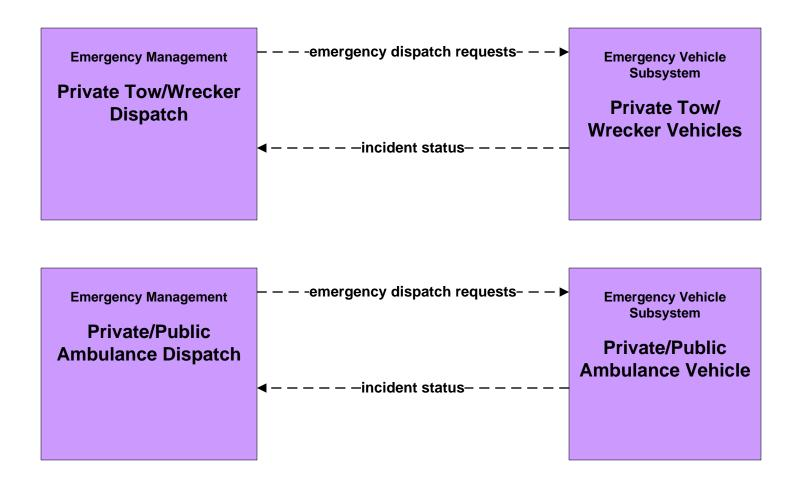


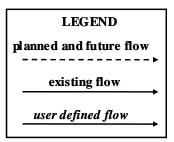
# ATMS08 - Incident Management (EM to EVS)



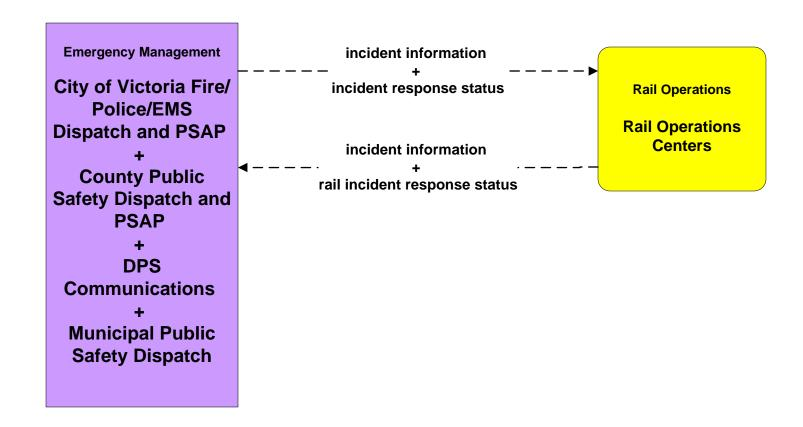


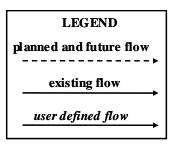
## ATMS08 - Incident Management (EM to EVS)



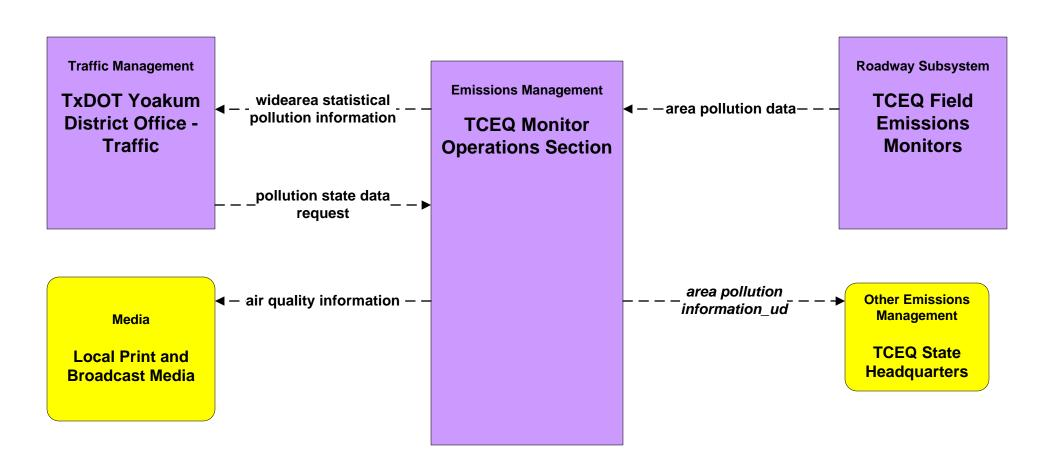


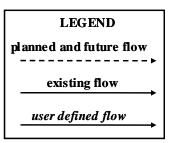
# **ATMS08 - Incident Management Rail Operations Coordination**



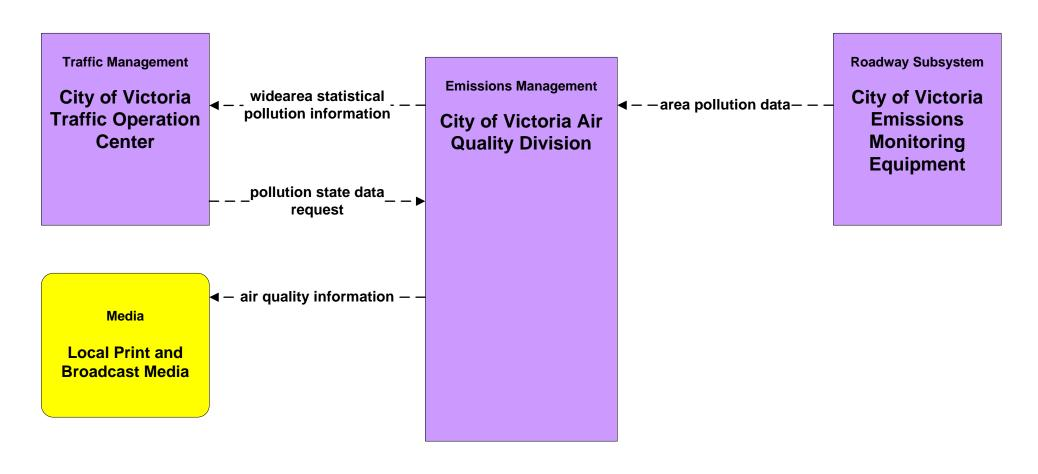


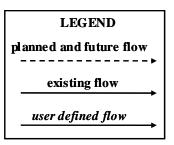
#### ATMS11 - Emissions Monitoring and Management TCEQ



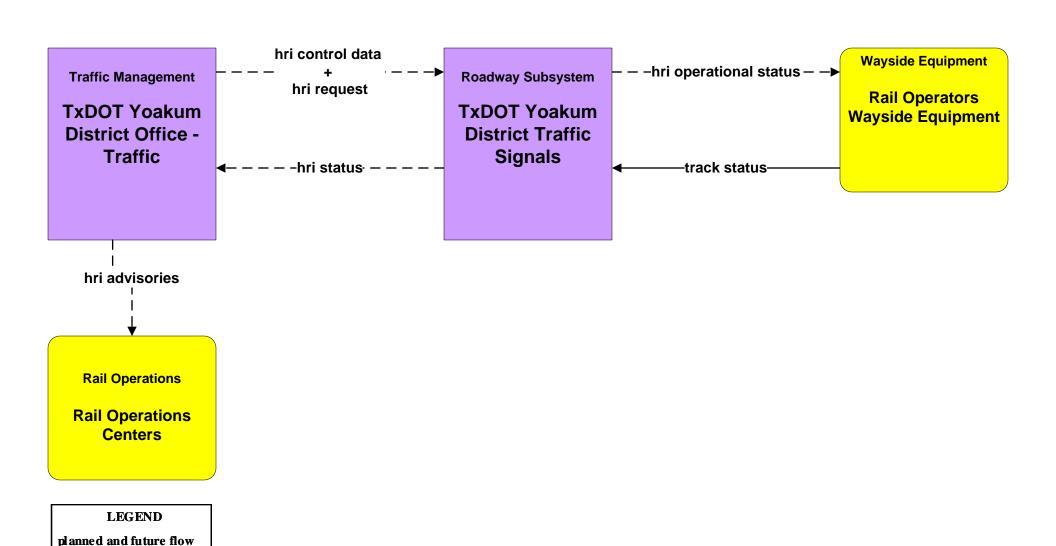


## ATMS11 - Emissions Monitoring and Management City of Victoria





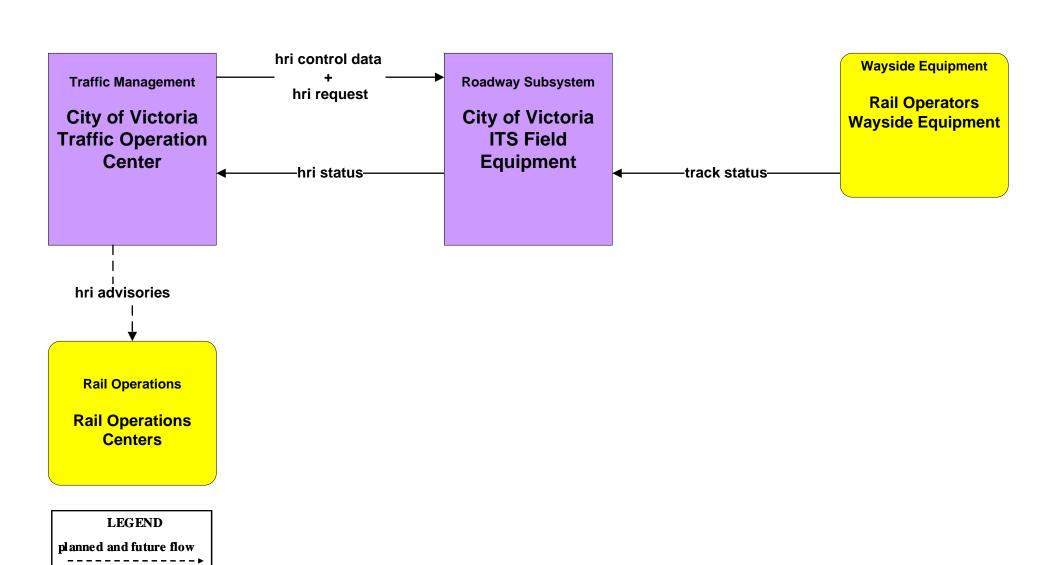
## ATMS13 - Standard Railroad Crossing TxDOT Yoakum District Traffic Management Center



existing flow

user defined flow

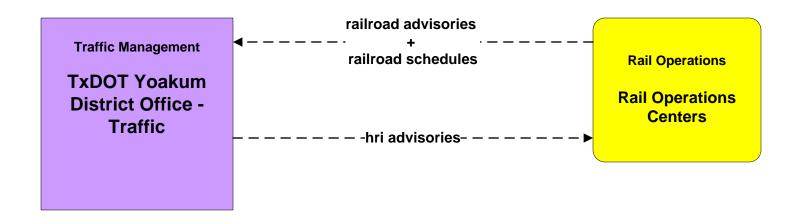
## **ATMS13 - Standard Railroad Crossing City of Victoria Traffic Operations Center**

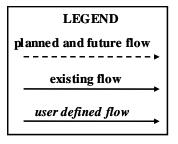


existing flow

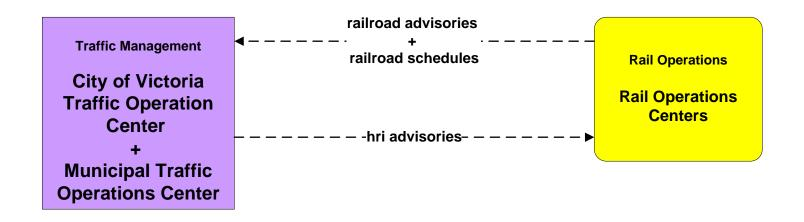
user defined flow

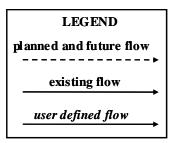
# ATMS15 - Railroad Operations Coordination TxDOT Yoakum District Traffic Management Center



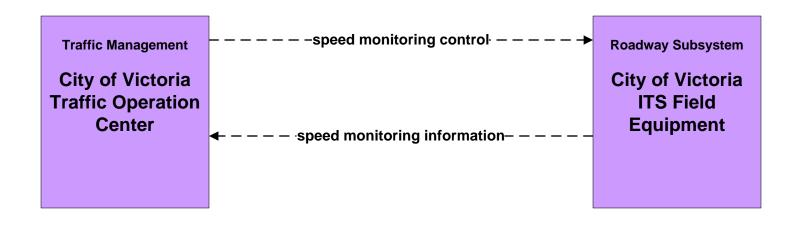


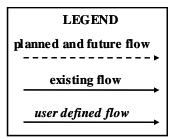
#### ATMS15 - Railroad Operations Coordination Municipal/ City of Victoria Traffic Operations Center



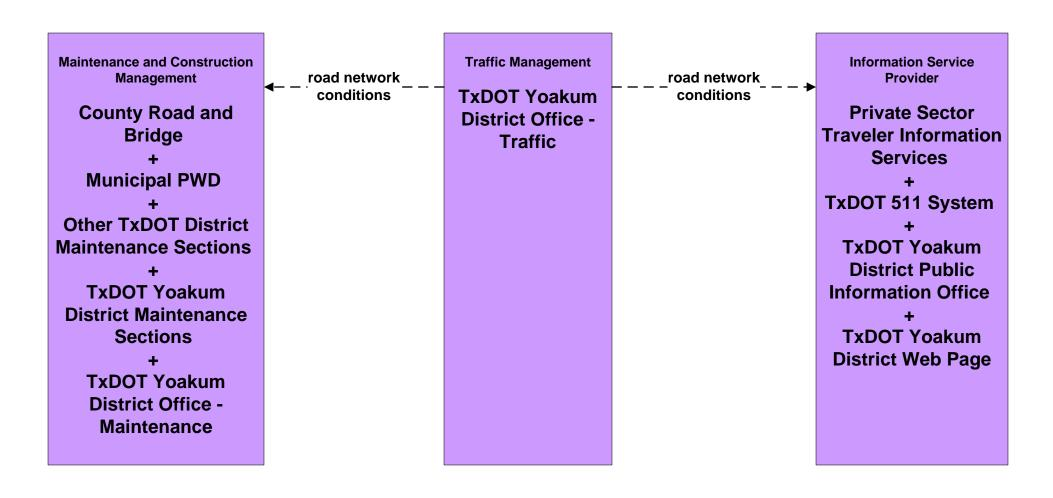


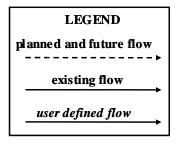
#### ATMS19 - Speed Monitoring City of Victoria



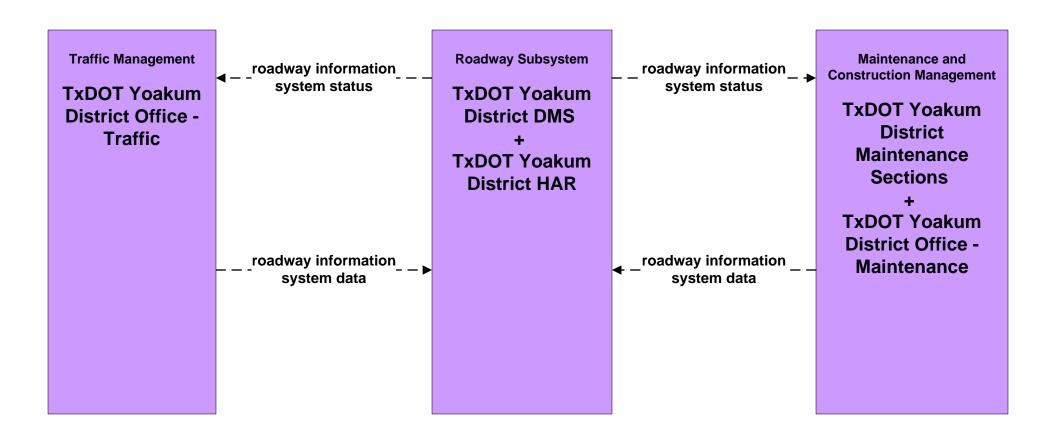


## ATMS21 - Roadway Closure Management TxDOT Yoakum District Traffic Management Center (1 of 3)





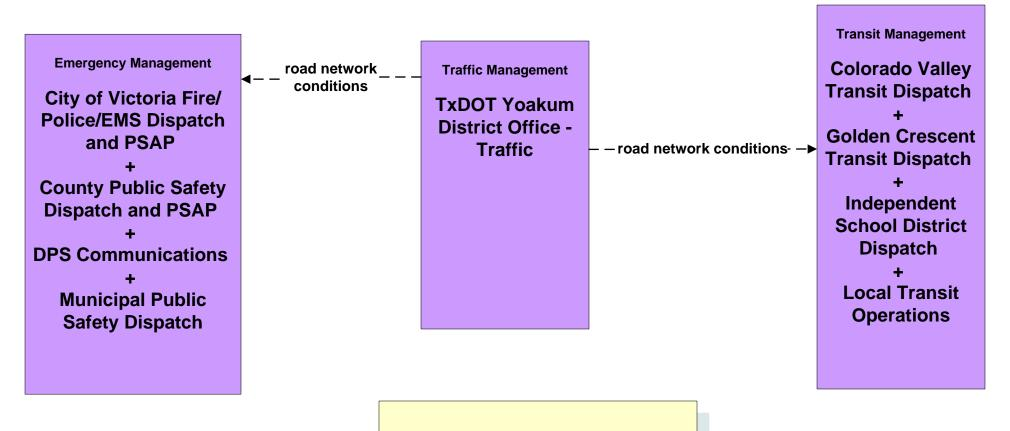
# ATMS21 - Roadway Closure Management TxDOT Yoakum District Traffic Management Center (2 of 3)



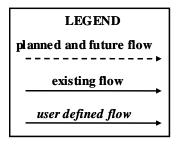
LEGEND
planned and future flow
existing flow
user defined flow

TxDOT Maintenance sections post to HCRS if road closure is projected to br over 4 hours for scheduled maintenance activities.

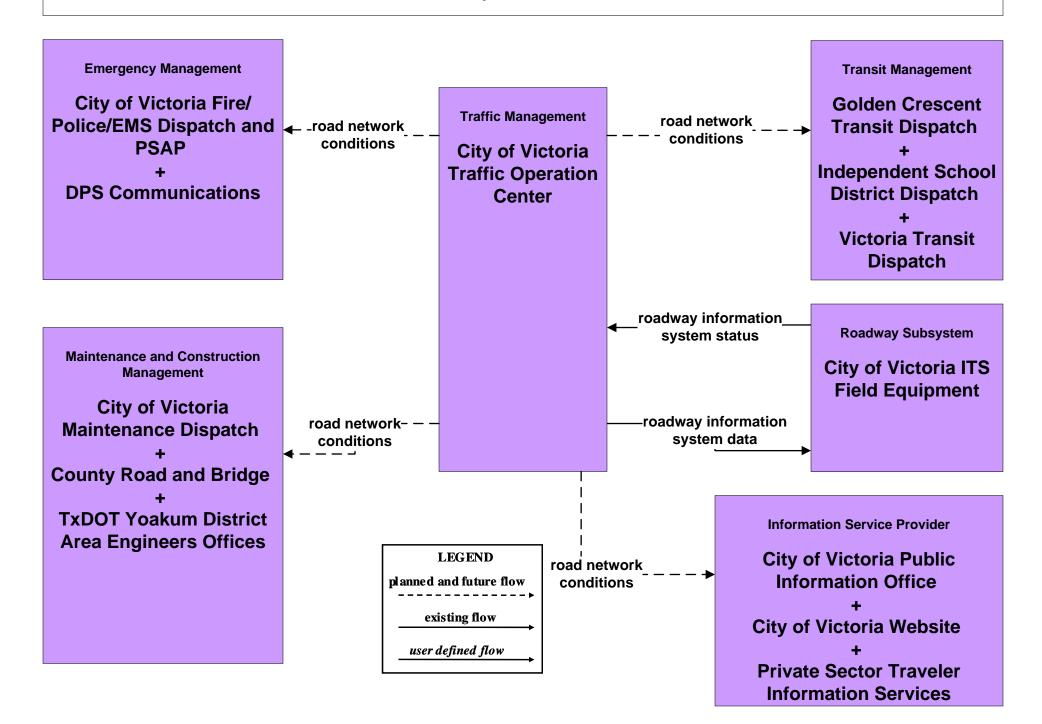
## ATMS21 - Roadway Closure Management TxDOT Yoakum District Traffic Management Center (3 of 3)



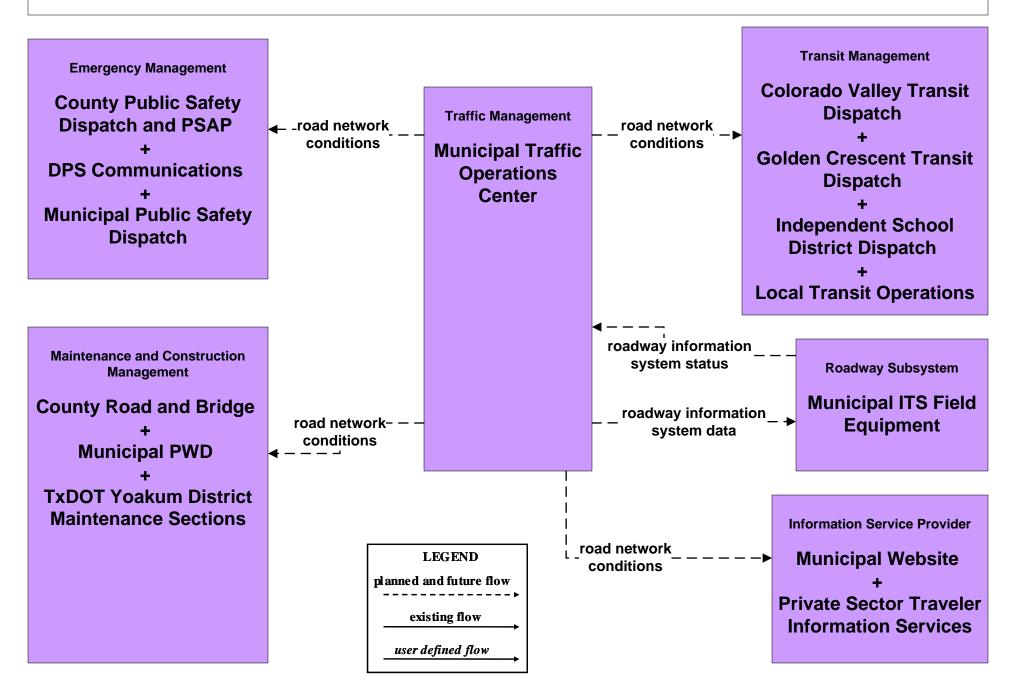
Maint Section notifies school districts today




#### ATMS21 - Roadway Closure Management City of Victoria



## ATMS21 - Roadway Closure Management Municipality Traffic Operations Centers



#### ATM20 – Drawbridge Management TxDOT



Is there ITS equipment such as CCTV, or DMS currently on the bridges, or planned?

