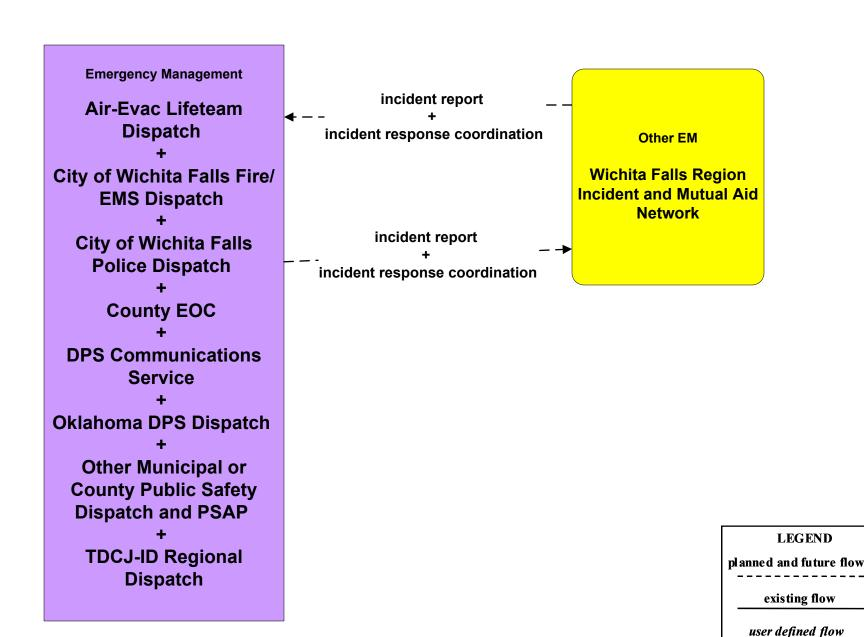
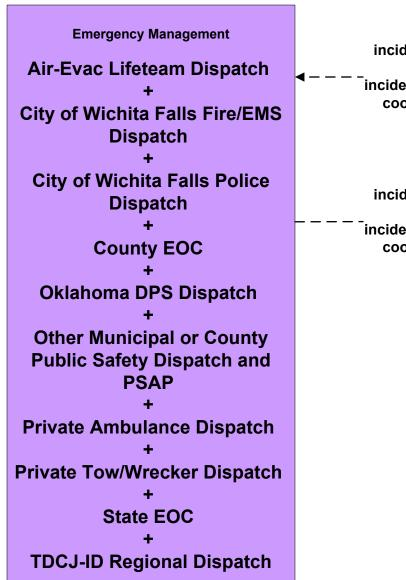
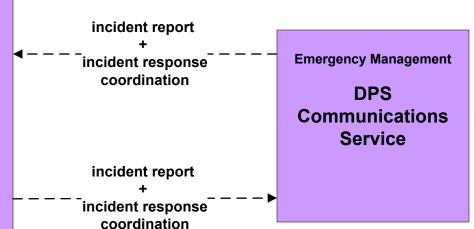
Wichita Falls Regional ITS Architecture Customized Market Package Diagrams Emergency Management (EM)

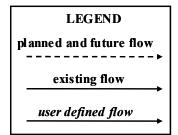
EM1 - Emergency Response Coordination Wichita Falls Region Incident and Mutual Aid Network



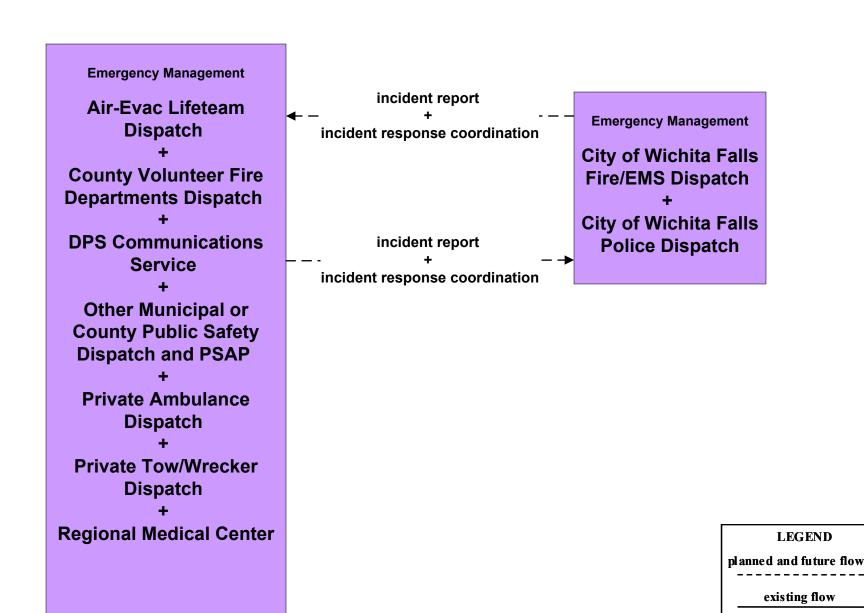
EM1 - Emergency Response Coordination DPS Communications Service





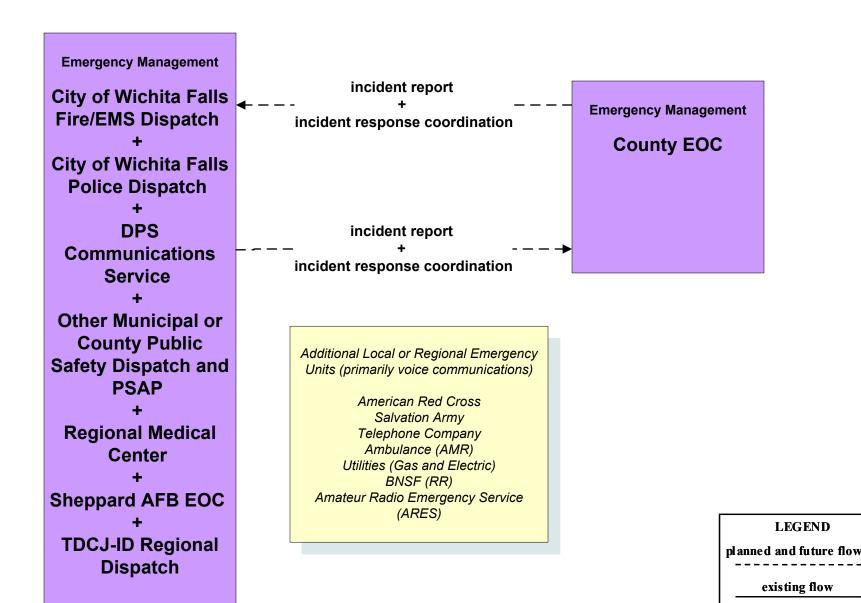


EM1 - Emergency Response City of Wichita Falls



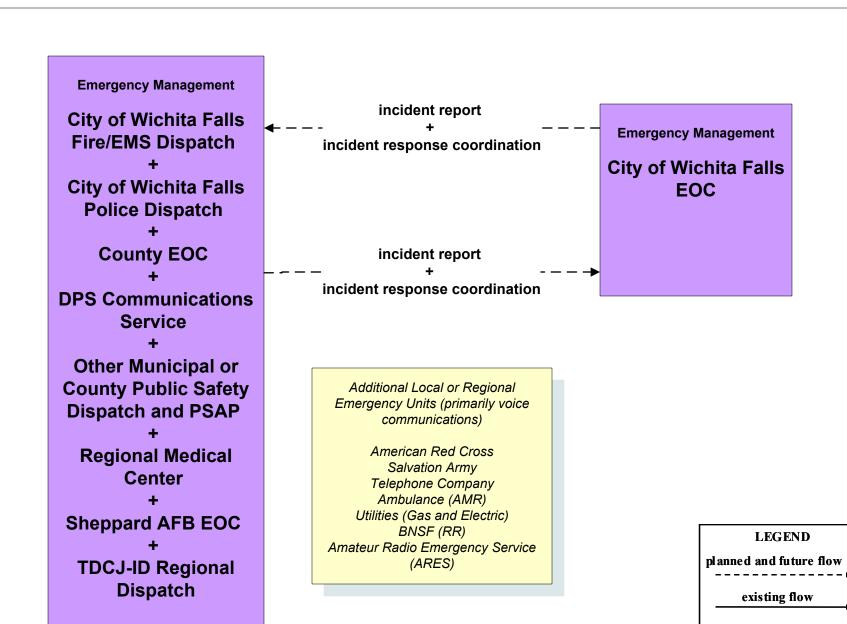
user defined flow

EM1 - Emergency Response County EOC



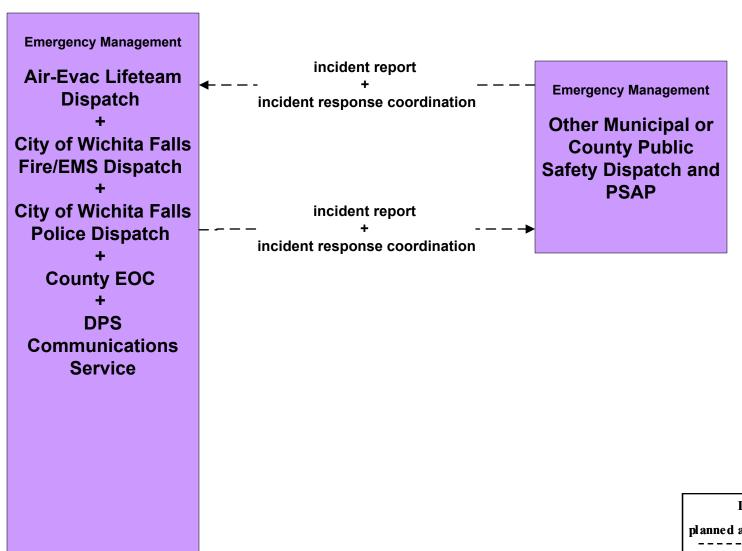
user defined flow

EM1 - Emergency Response City of Wichita Falls EOC



user defined flow

EM1 - Emergency Response County Public Safety



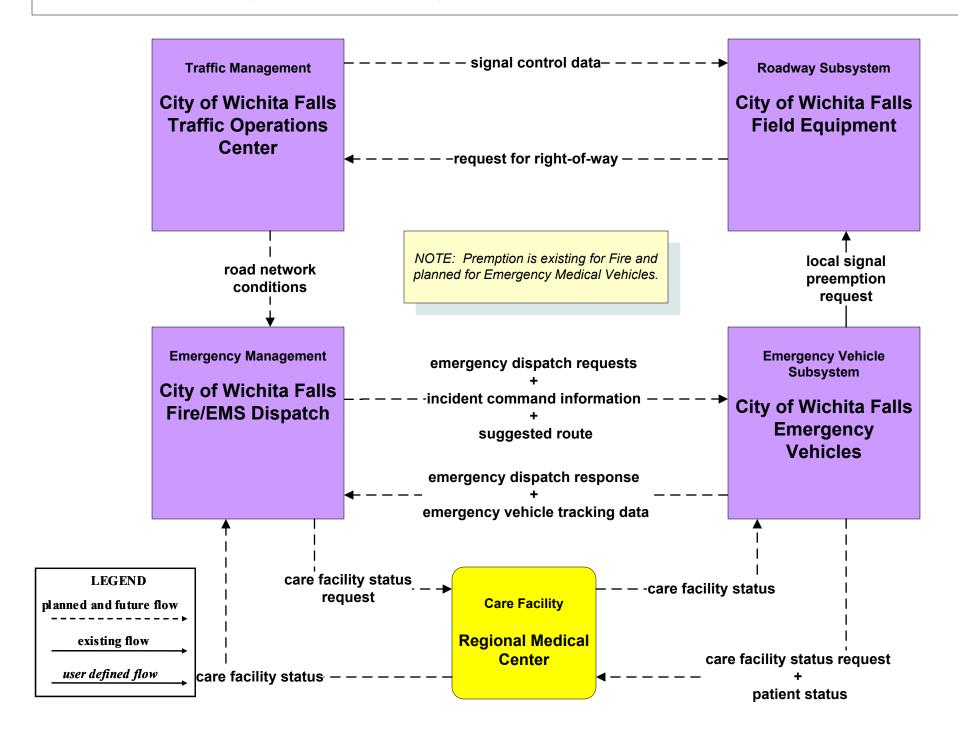
LEGEND

planned and future flow

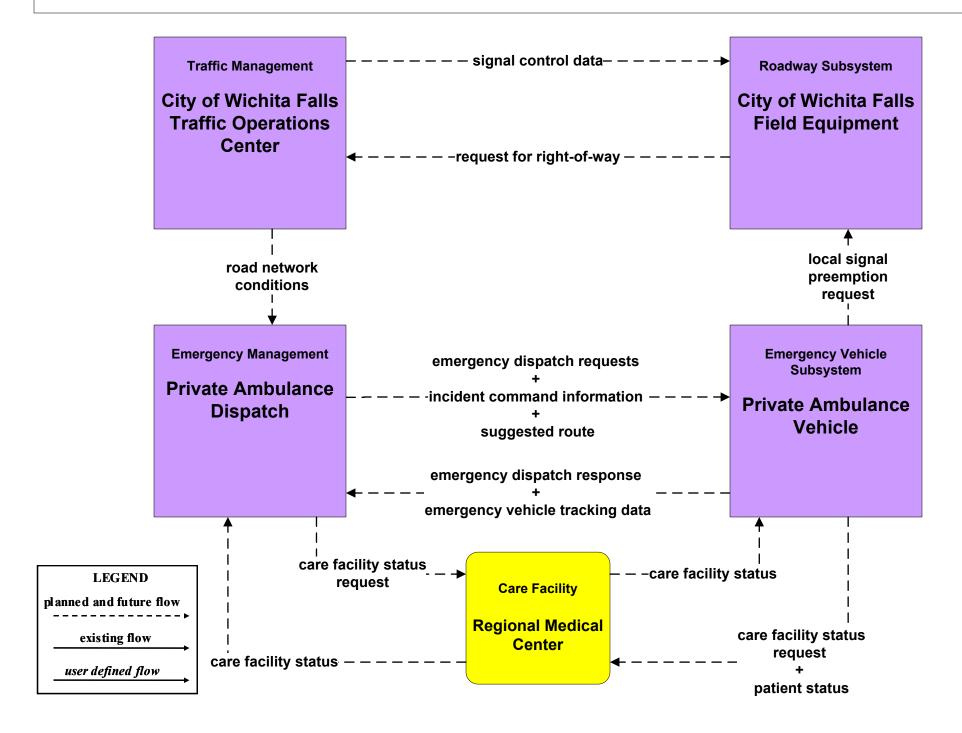
existing flow

user defined flow

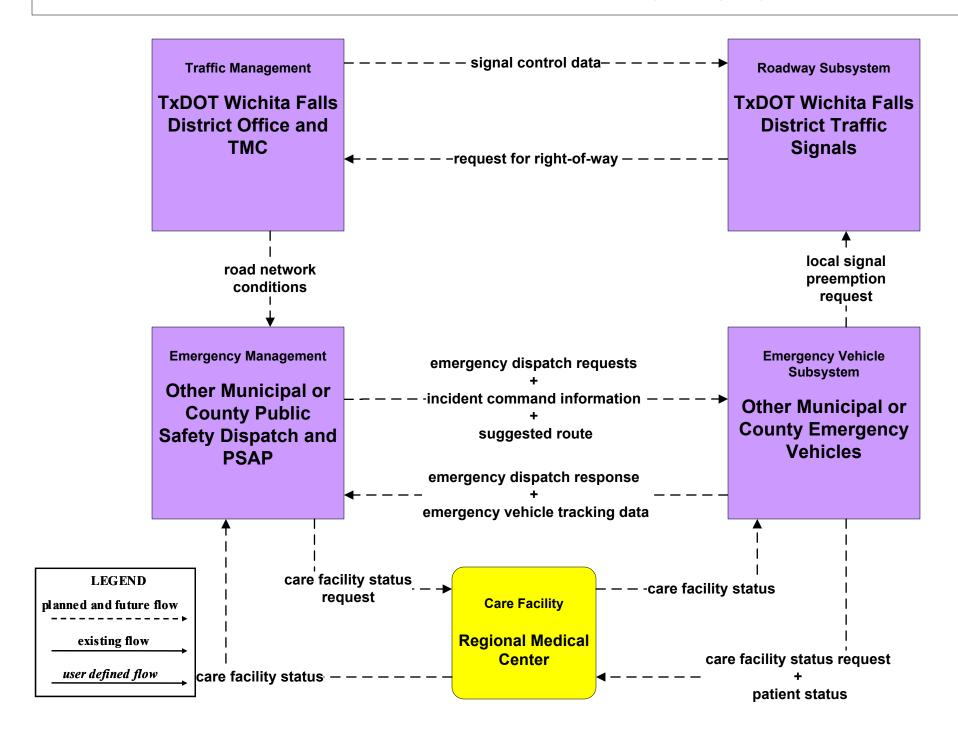
EM2 - Emergency Vehicle Routing City of Wichita Falls (City of Wichita Falls Fire and EMS Vehicles)



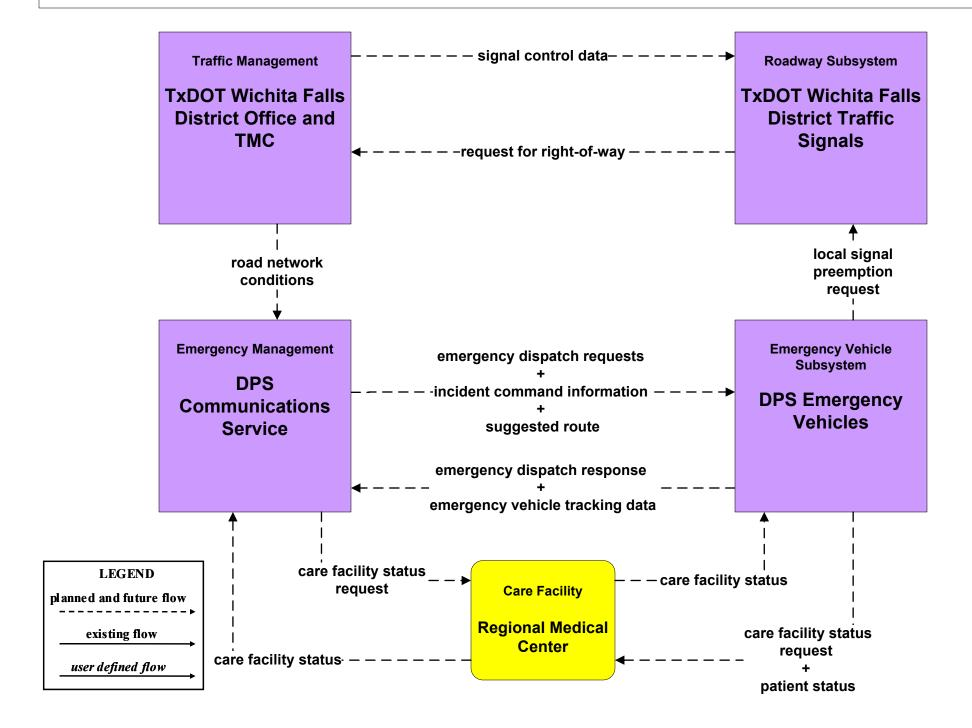
EM2 - Emergency Vehicle Routing City of Wichita Falls (Private Ambulance Vehicles)



EM2 - Emergency Vehicle Routing TxDOT Wichita Falls District (Other Municipal or County Emergency Vehicles)



EM2 - Emergency Vehicle Routing TxDOT Wichita Falls District (DPS Vehicles)



EM2 - Emergency Vehicle Routing TxDOT Wichita Falls District (Private Ambulance Vehicles)

