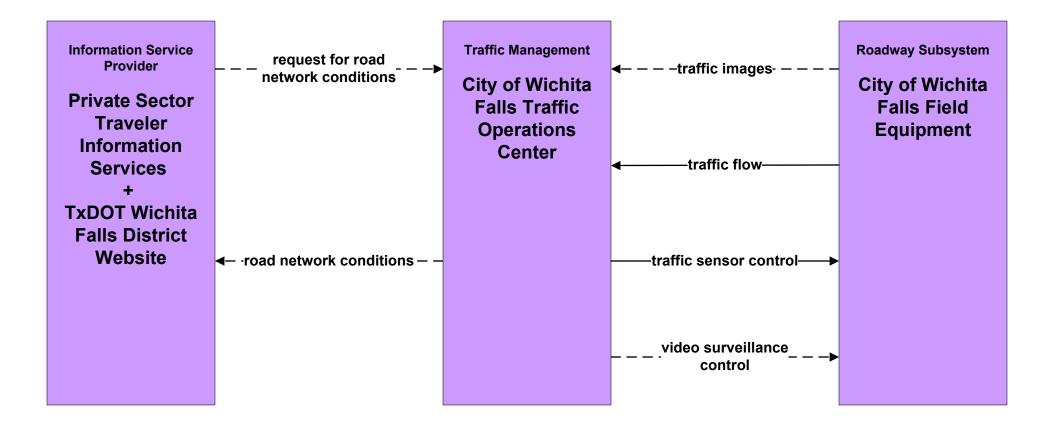
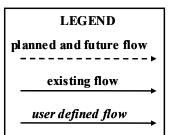
Wichita Falls Regional ITS Architecture

Customized Market Package Diagrams

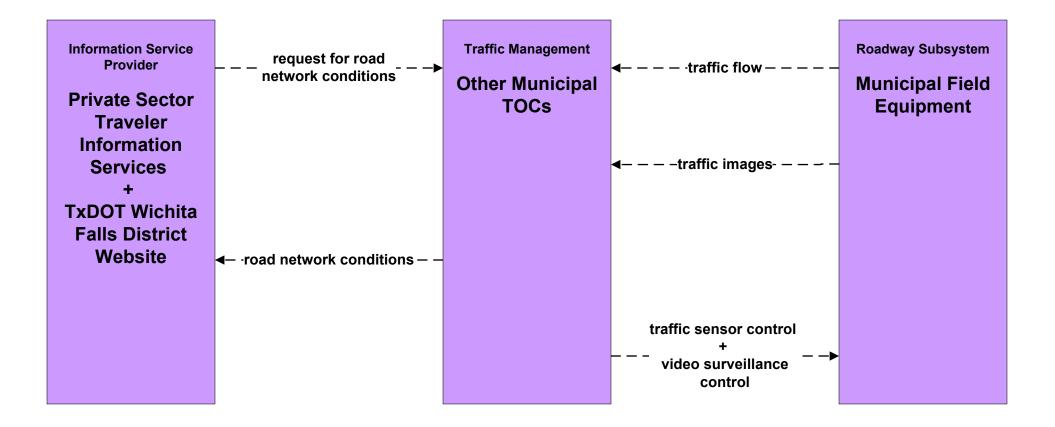
Advanced Traffic Management Systems (ATMS)

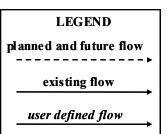
ATMS01 - Network Surveillance City of Wichita Falls Traffic Signal System



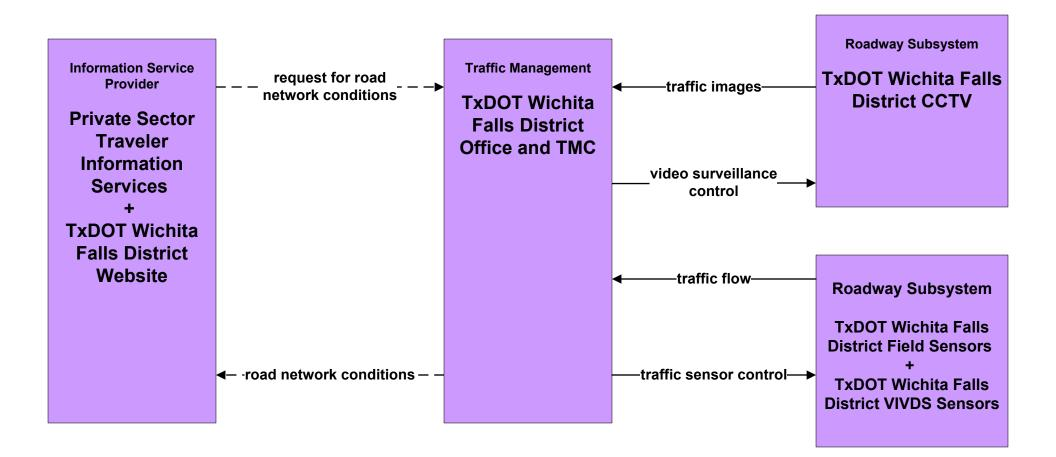


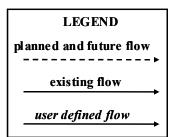
ATMS01 - Network Surveillance Municipal / County Traffic Signal Systems



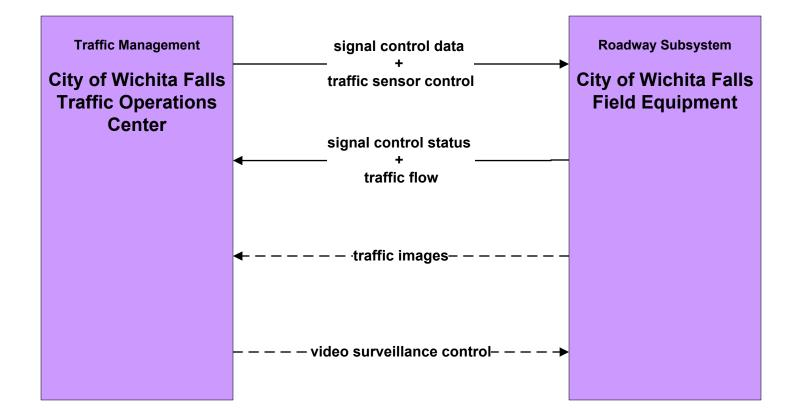


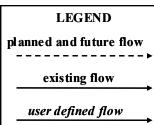
ATMS01 - Network Surveillance TxDOT Wichita Falls District Office



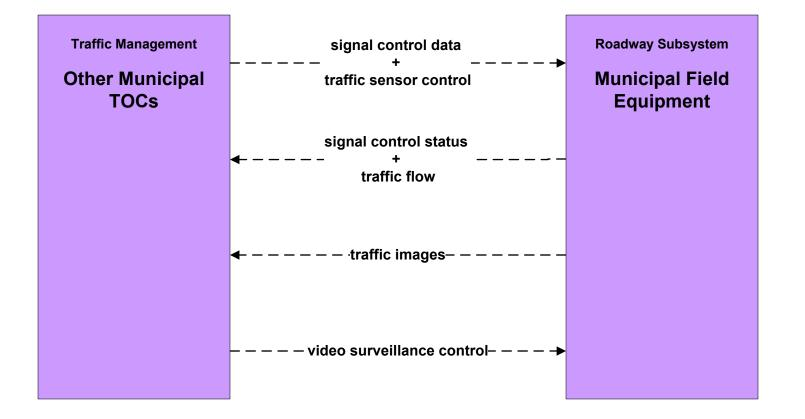


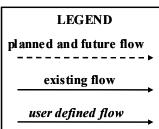
ATMS03 - Surface Street Control City of Wichita Falls Traffic Signal System



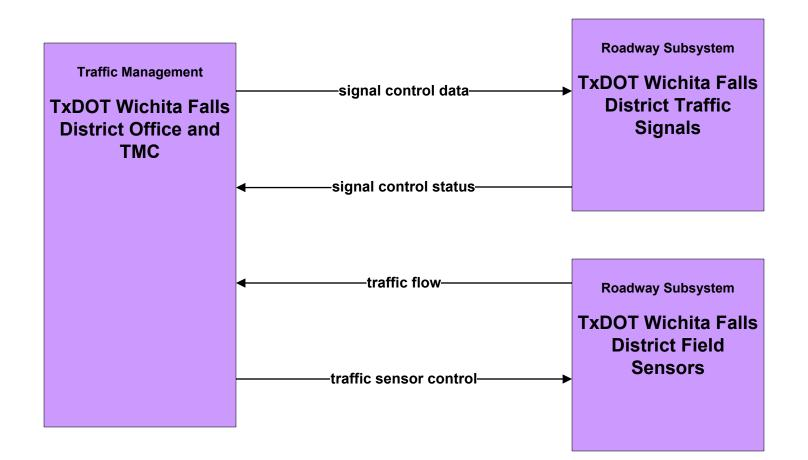


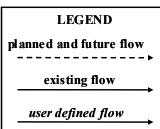
ATMS03 - Surface Street Control Municipal Traffic Signal System



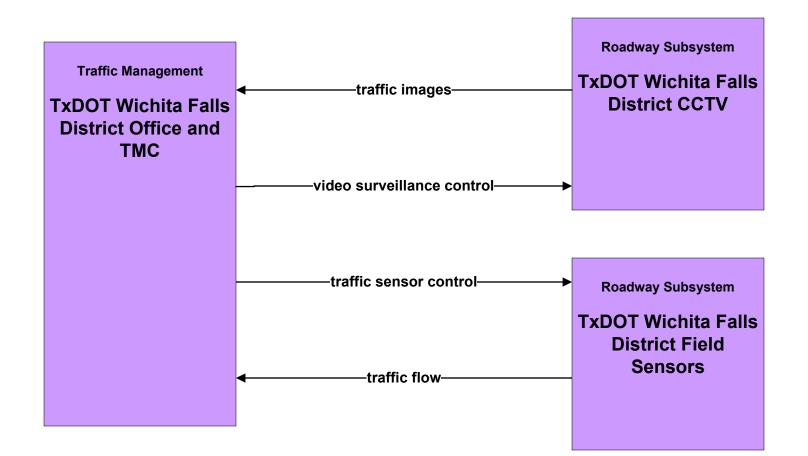


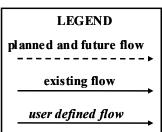
ATMS03 - Surface Street Control TxDOT Wichita Falls District



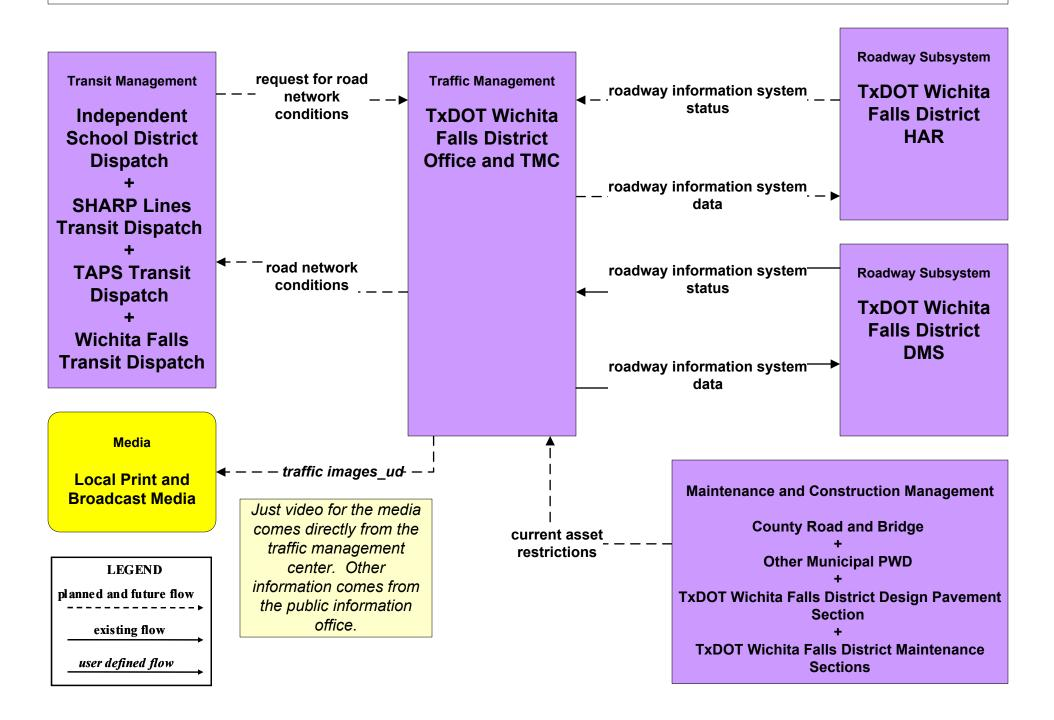


ATMS04 - Freeway Control TxDOT Wichita Falls District

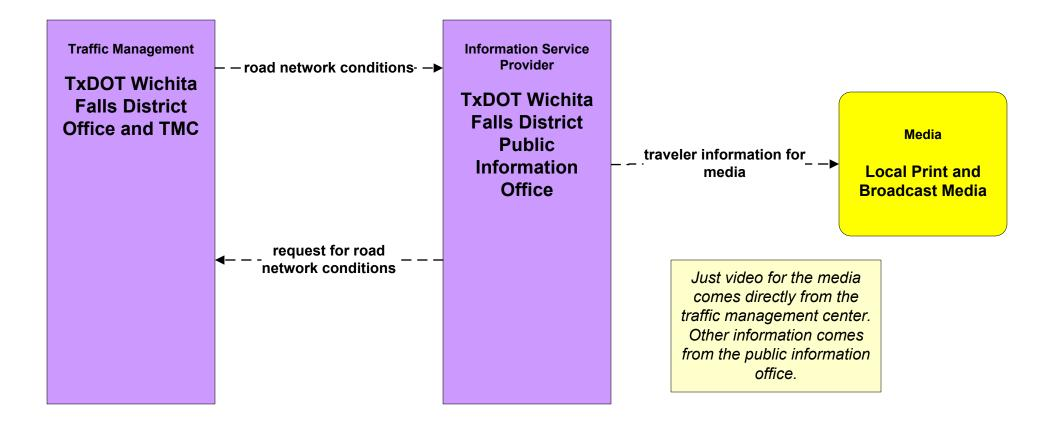


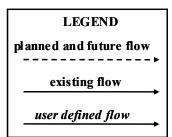


ATMS06 - Traffic Information Dissemination TxDOT Wichita Falls District Office

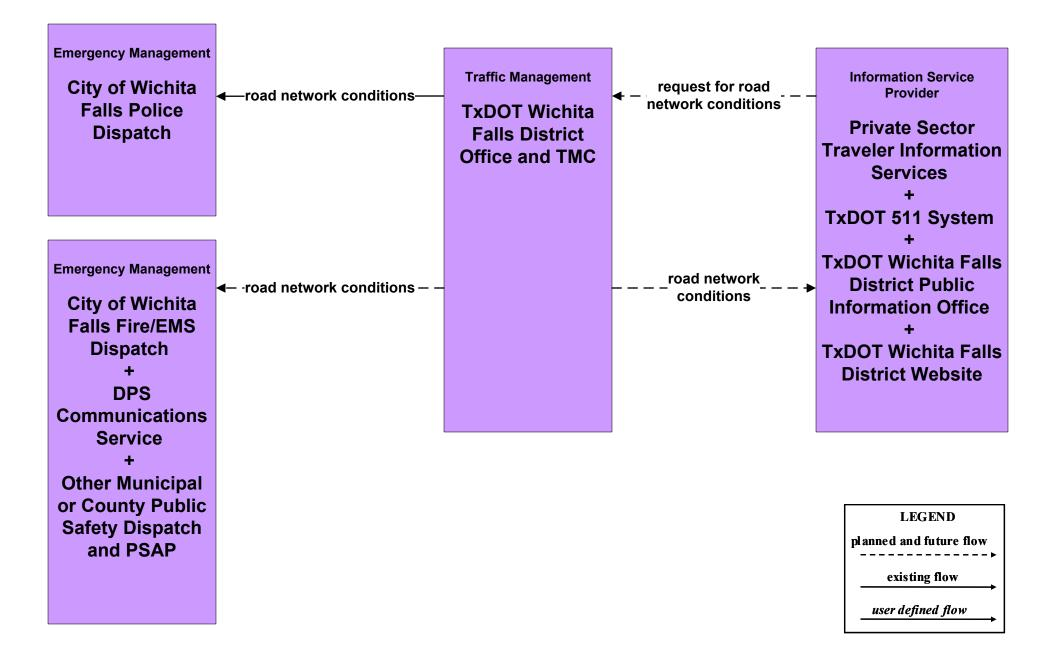


ATMS06 - Traffic Information Dissemination TxDOT Wichita Falls District Office (Public Information Office and Media Communications)

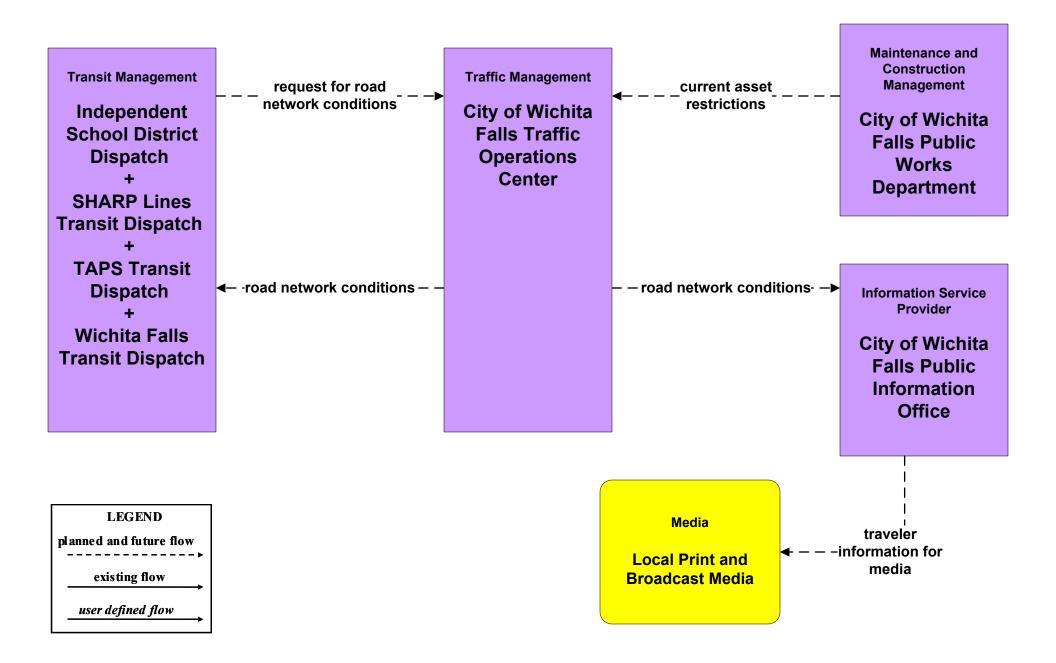




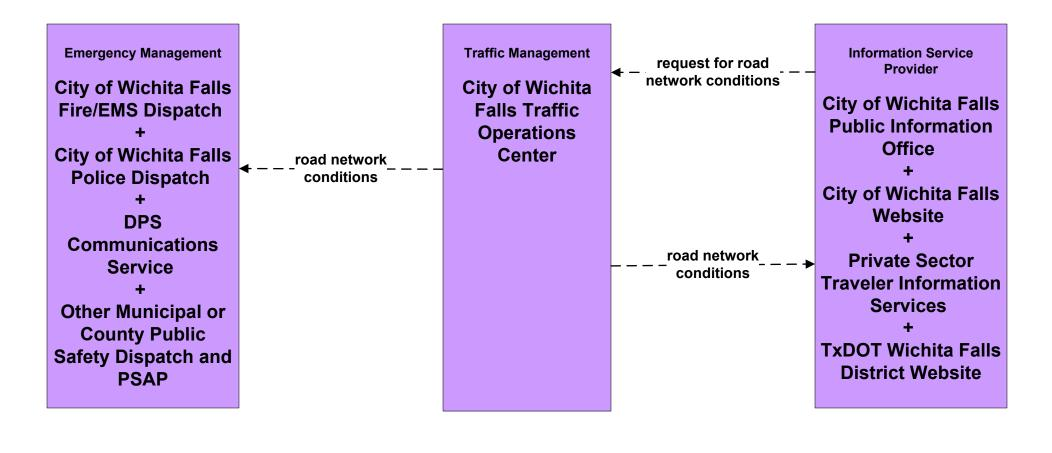
ATMS06 - Traffic Information Dissemination TxDOT Wichita Falls District Office (TM to EM / ISP)

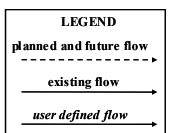


ATMS06 - Traffic Information Dissemination City of Wichita Falls Traffic Signal System



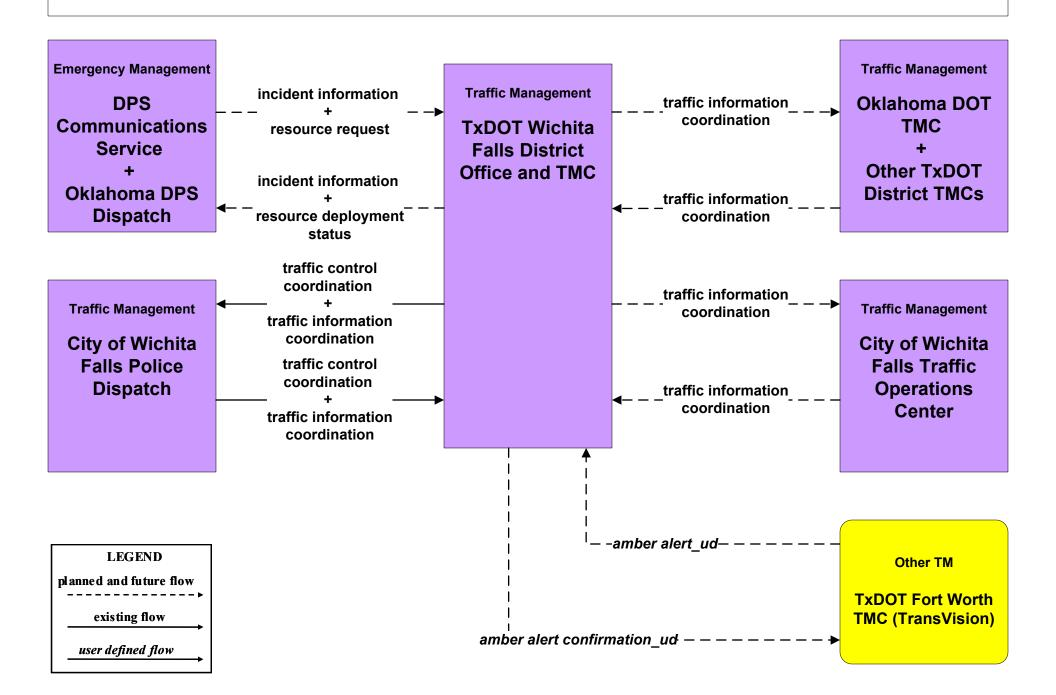
ATMS06 - Traffic Information Dissemination City of Wichita Falls Traffic Signal System (TM to EM / ISP)



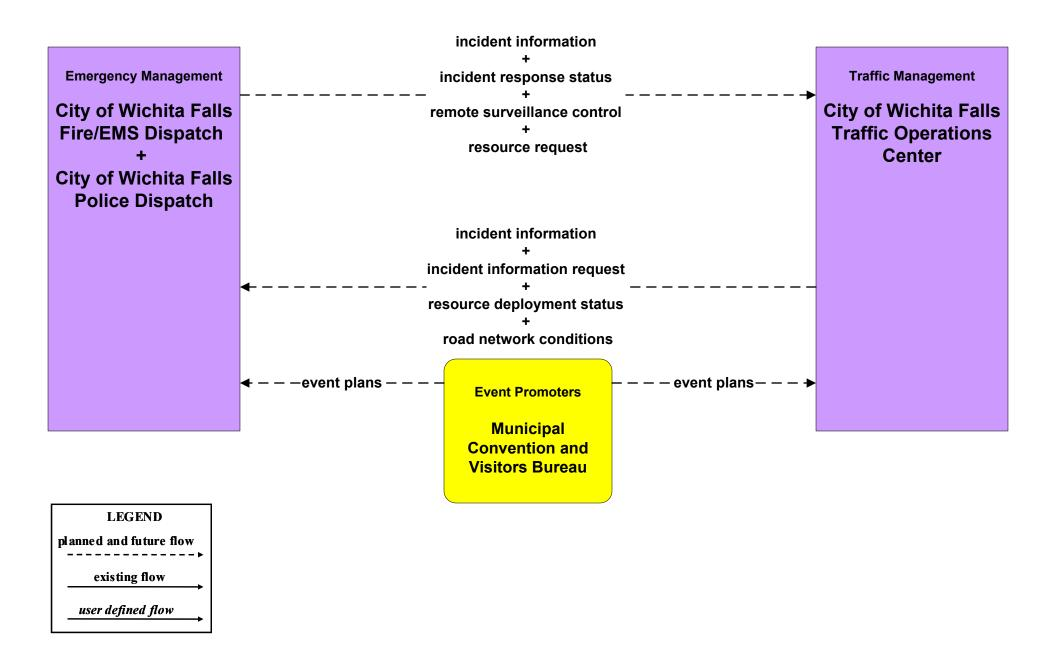


City of Wichita Falls PIO operates City Website

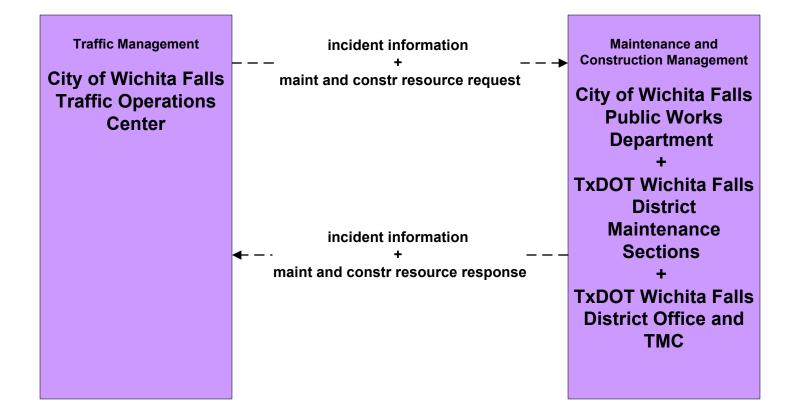
ATMS07 - Regional Traffic Control

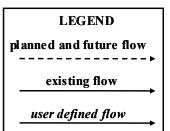


ATMS08 - Incident Management City of Wichita Falls Traffic Signal System (TM to EM)

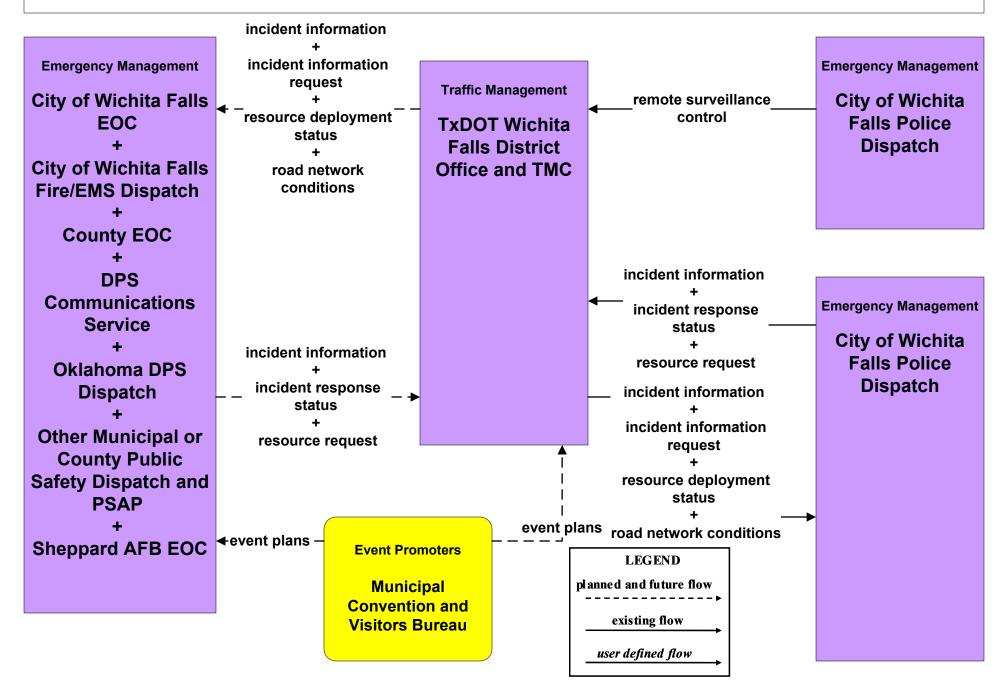


ATMS08 - Incident Management City of Wichita Falls Traffic Signal System (TM to MCM)

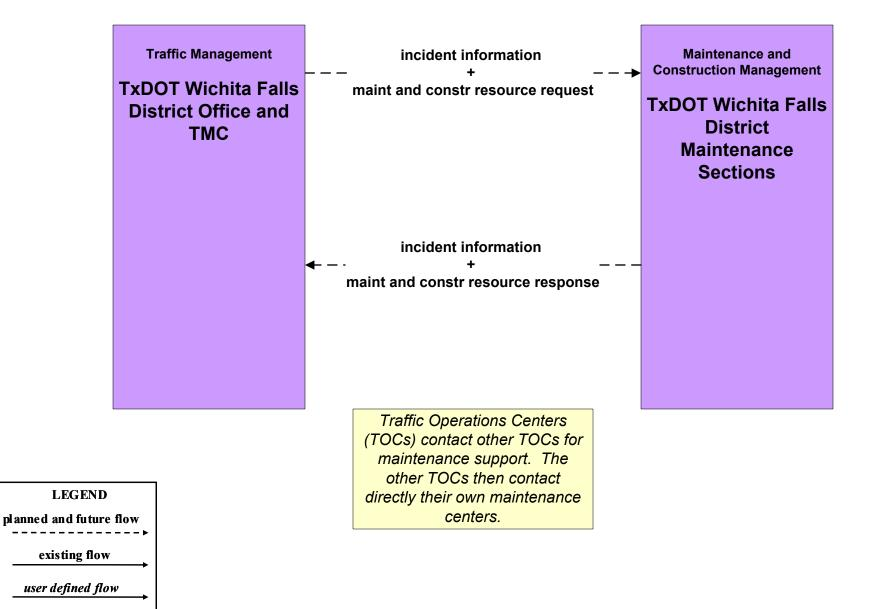




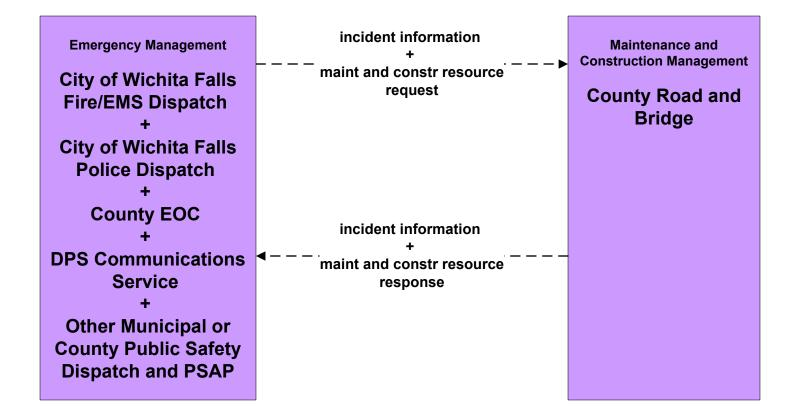
ATMS08 - Incident Management TxDOT Wichita Falls District Office (TM to EM)

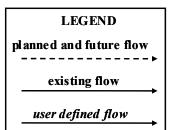


ATMS08 - Incident Management TxDOT Wichita Falls District Office (TM to MCM)

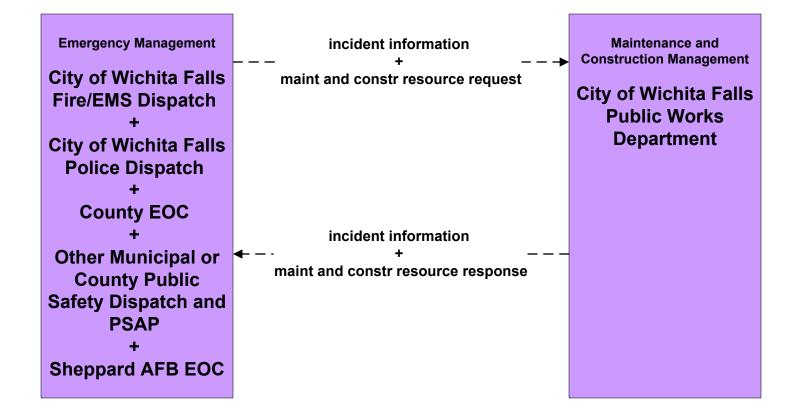


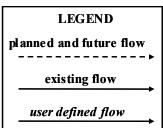
ATMS08 - Incident Management County Road and Bridge (MCM to EM)



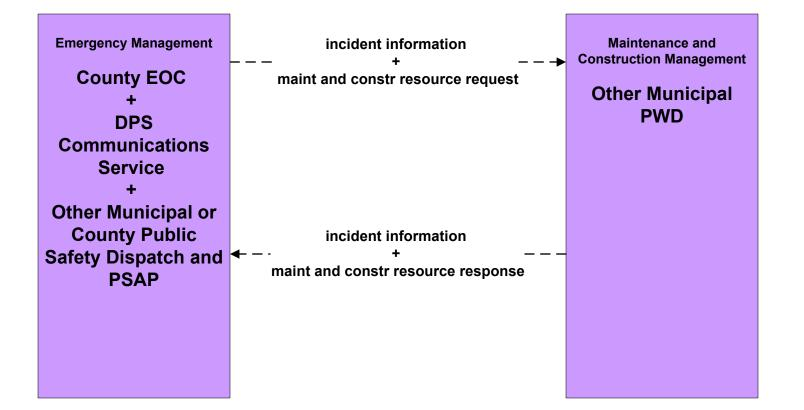


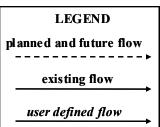
ATMS08 - Incident Management City of Wichita Falls Maintenance (MCM to EM)



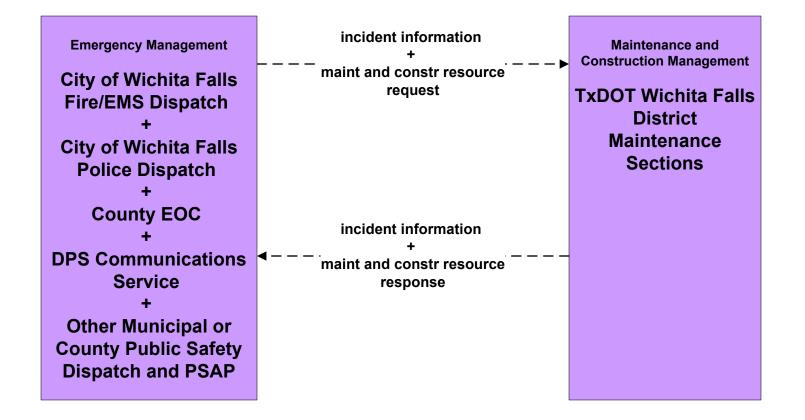


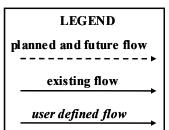
ATMS08 - Incident Management Municipal PWD (MCM to EM)



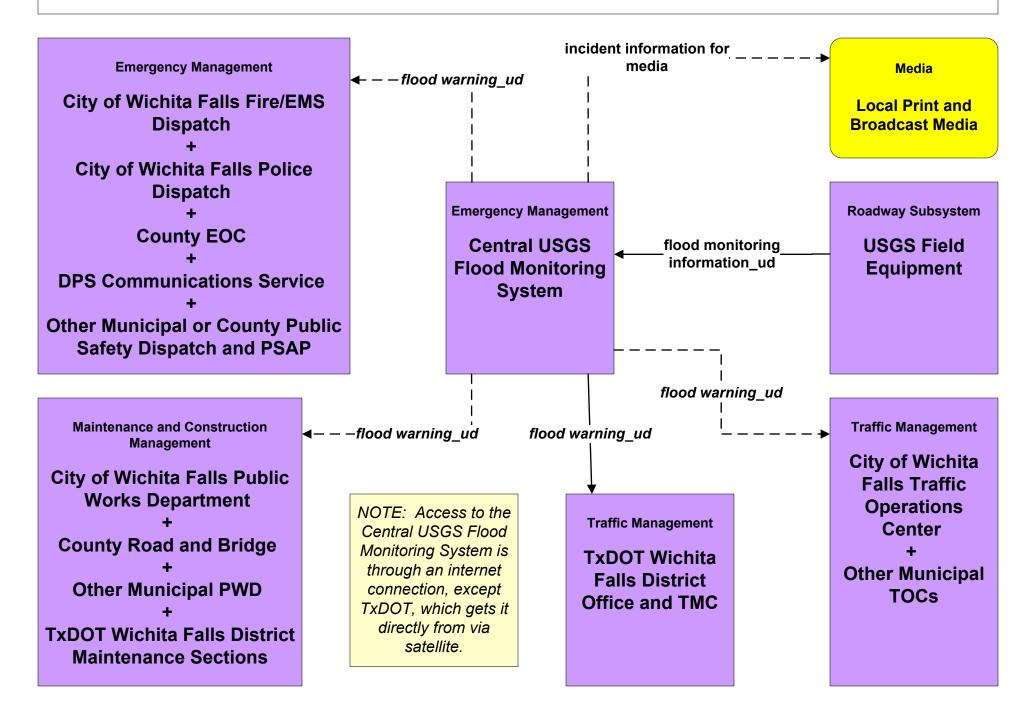


ATMS08 - Incident Management TxDOT Wichita Falls District Maintenance Sections (MCM to EM)

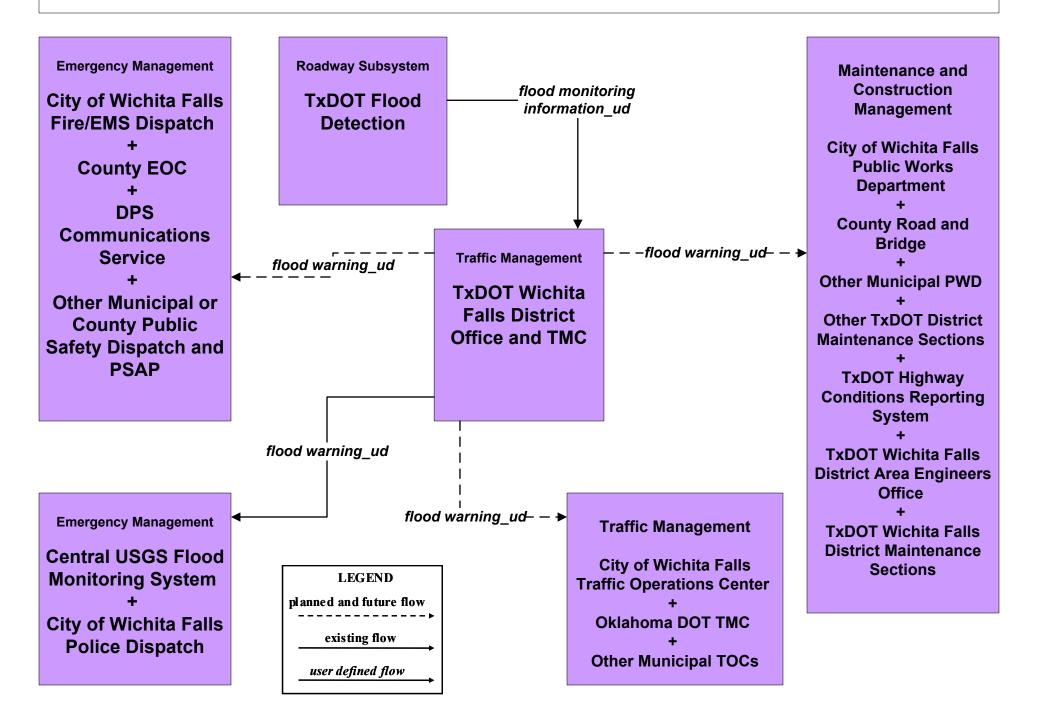




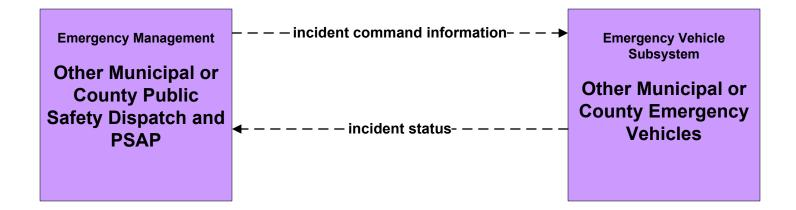
ATMS08 - Incident Management USGS

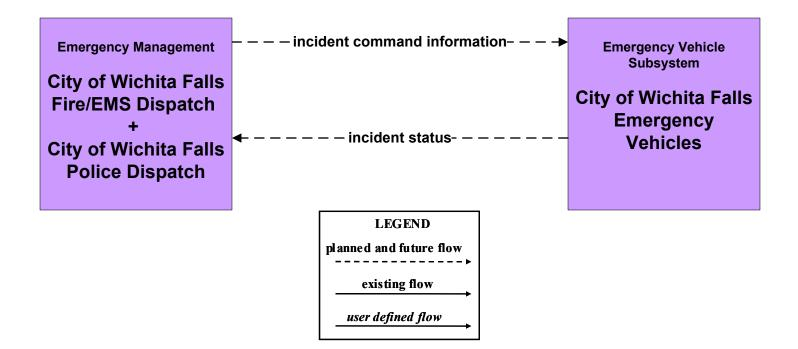


ATMS08 - Incident Management Flood Monitoring - TxDOT

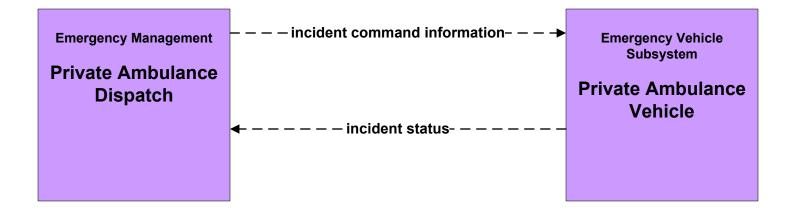


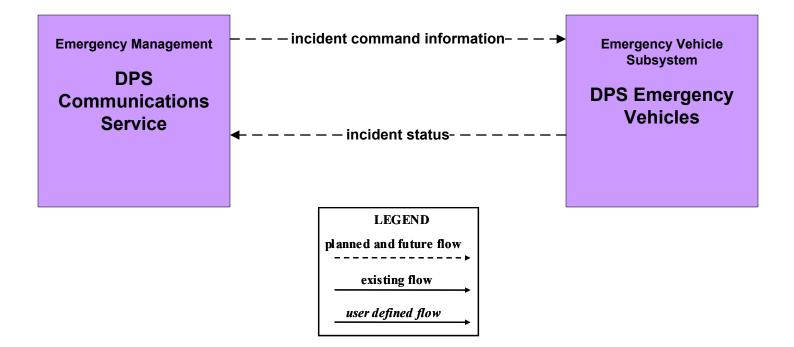
ATMS08 - Incident Management (EM to EVS)



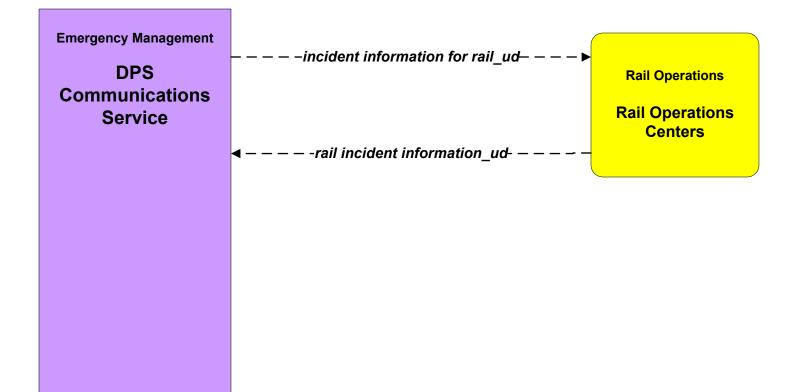


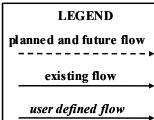
ATMS08 - Incident Management (EM to EVS)



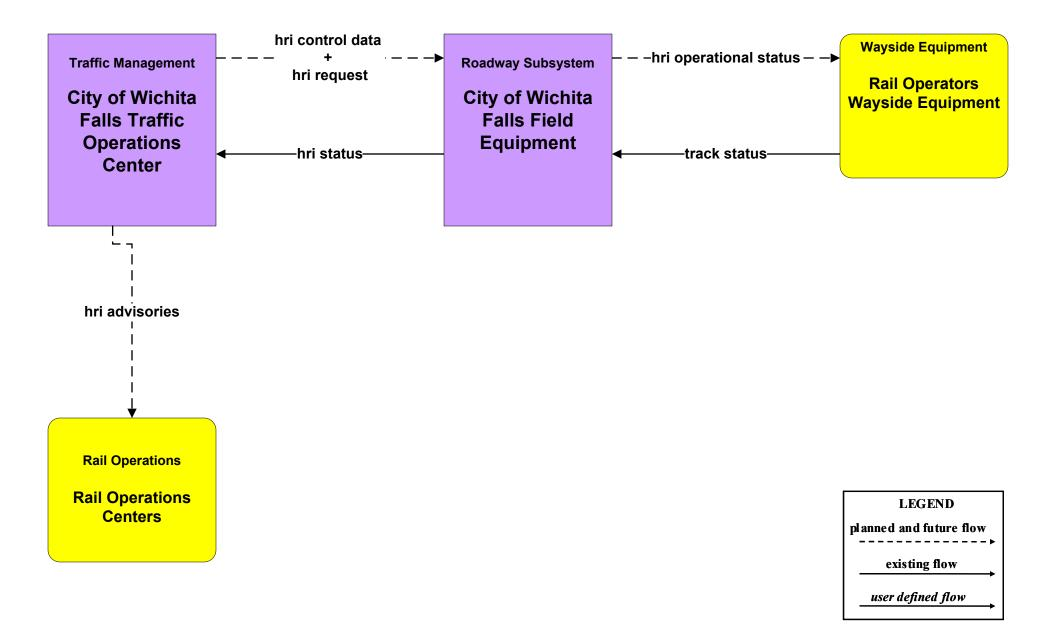


ATMS08 - Incident Management Rail Operations Coordination

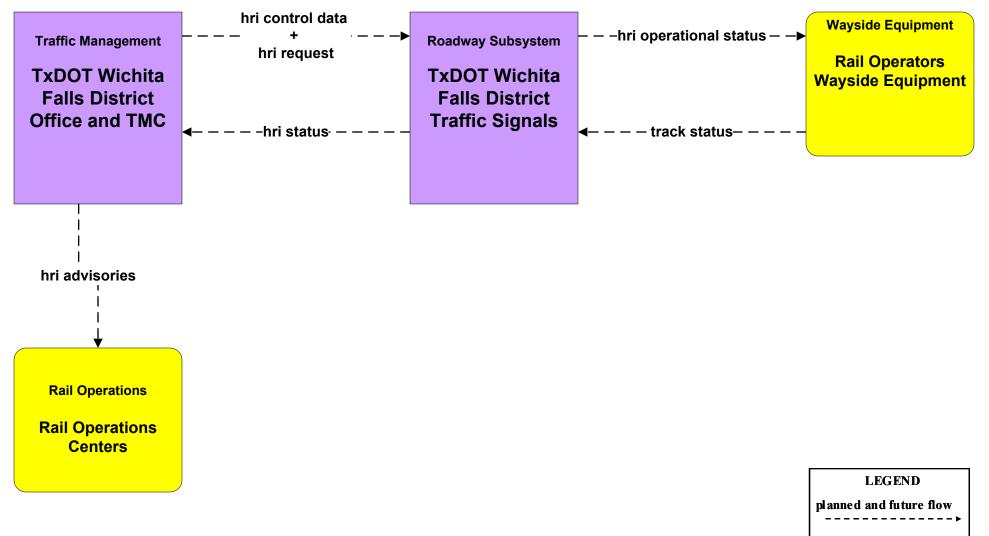




ATMS13 - Standard Railroad Crossing City of Wichita Falls Traffic Signal System



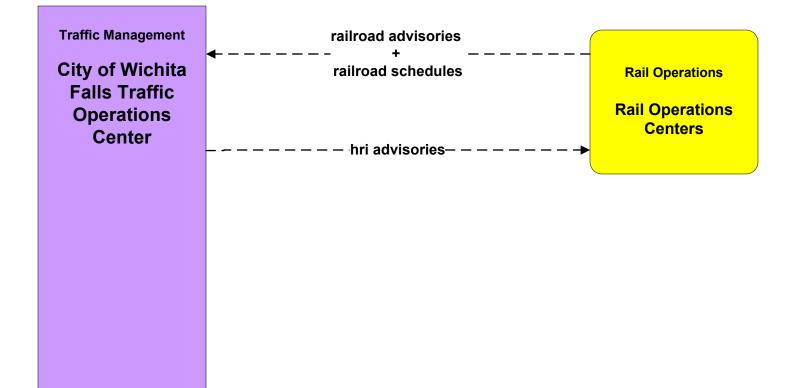
ATMS13 - Standard Railroad Crossing TxDOT Wichita Falls District Office

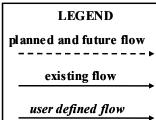


existing flow

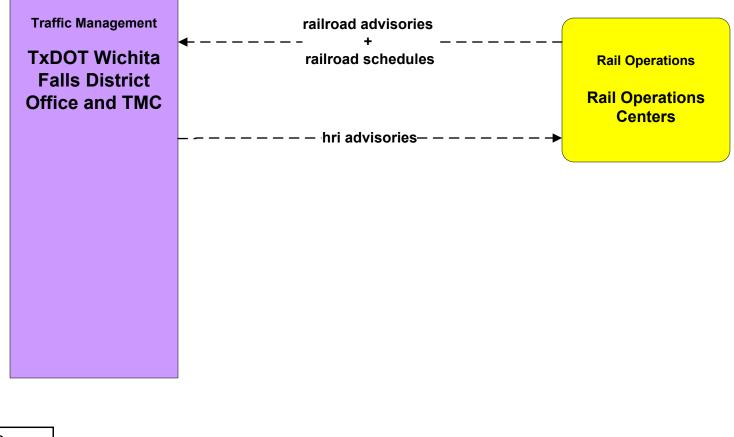
user defined flow

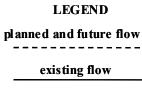
ATMS15 - Railroad Operations Coordination City of Wichita Falls Traffic Signal System





ATMS15 - Railroad Operations Coordination TxDOT Wichita Falls District Office





user defined flow