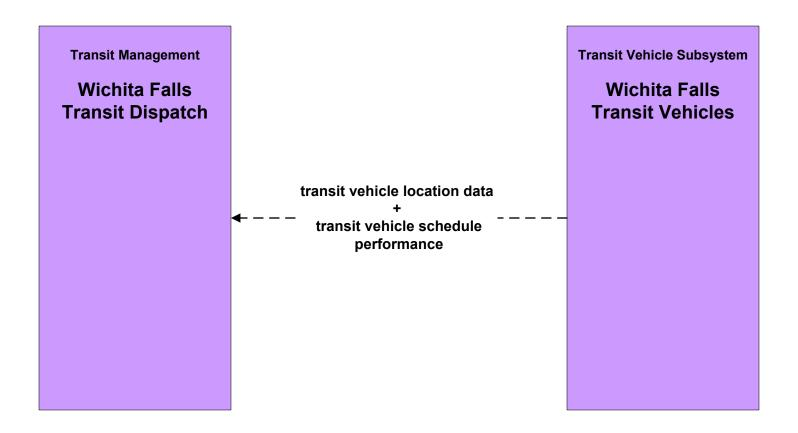
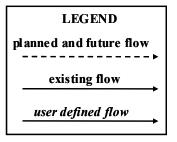
Wichita Falls Regional ITS Architecture

Customized Market Package Diagrams

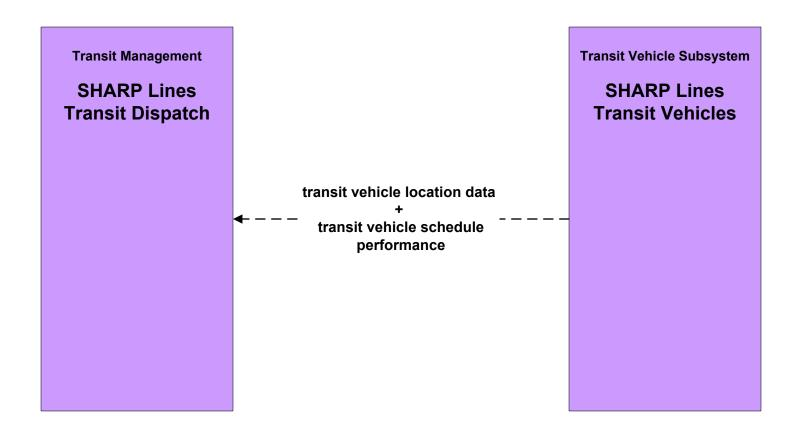
Advanced Public Transportation Systems (APTS)

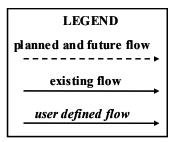
APTS1 - Transit Vehicle Tracking Wichita Falls Transit



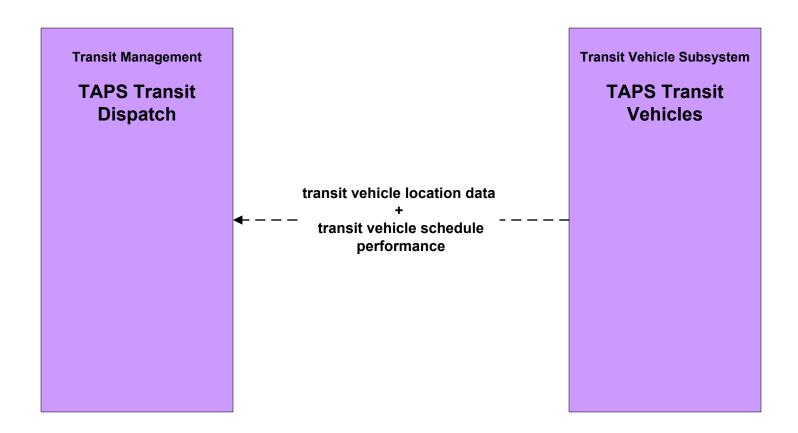


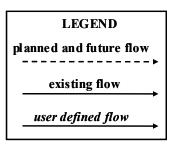
APTS1 - Transit Vehicle Tracking SHARP Lines Transit



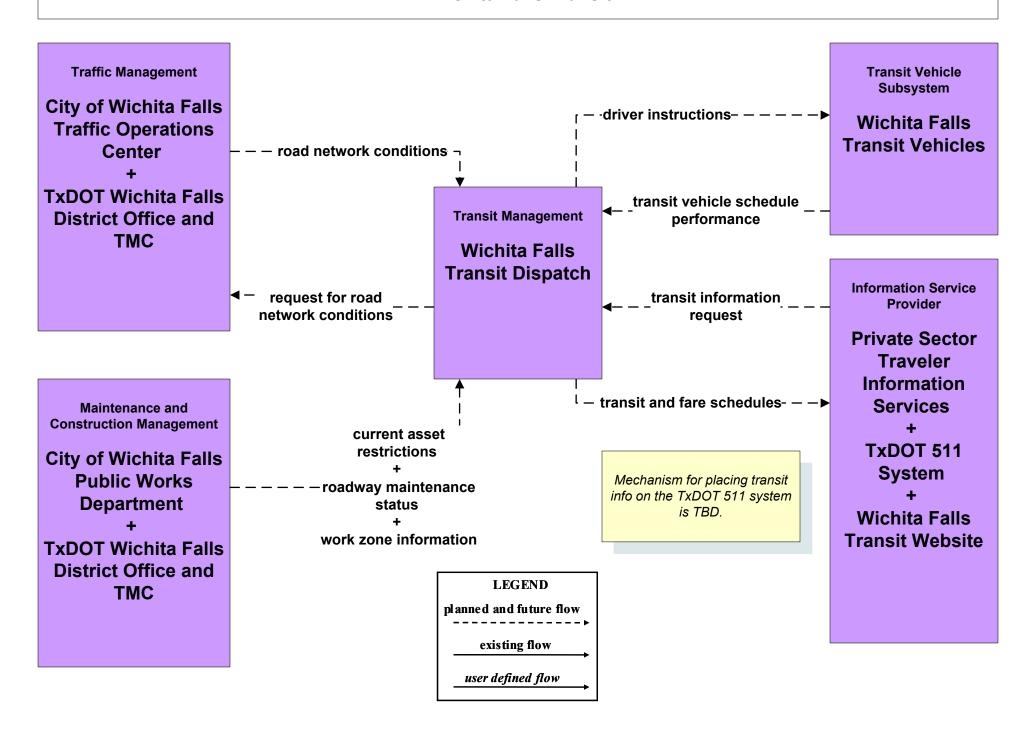


APTS1 - Transit Vehicle Tracking TAPS Transit

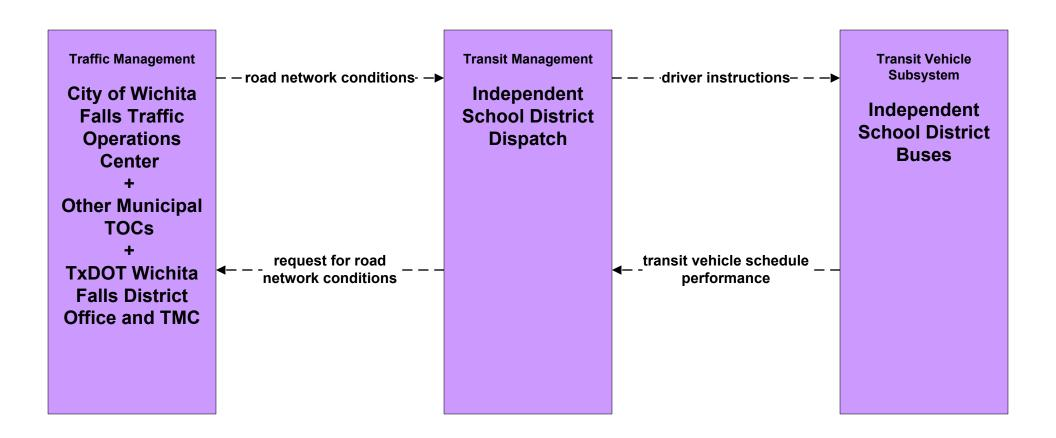


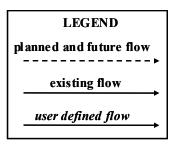


APTS2 - Transit Fixed-Route Operations Wichita Falls Transit

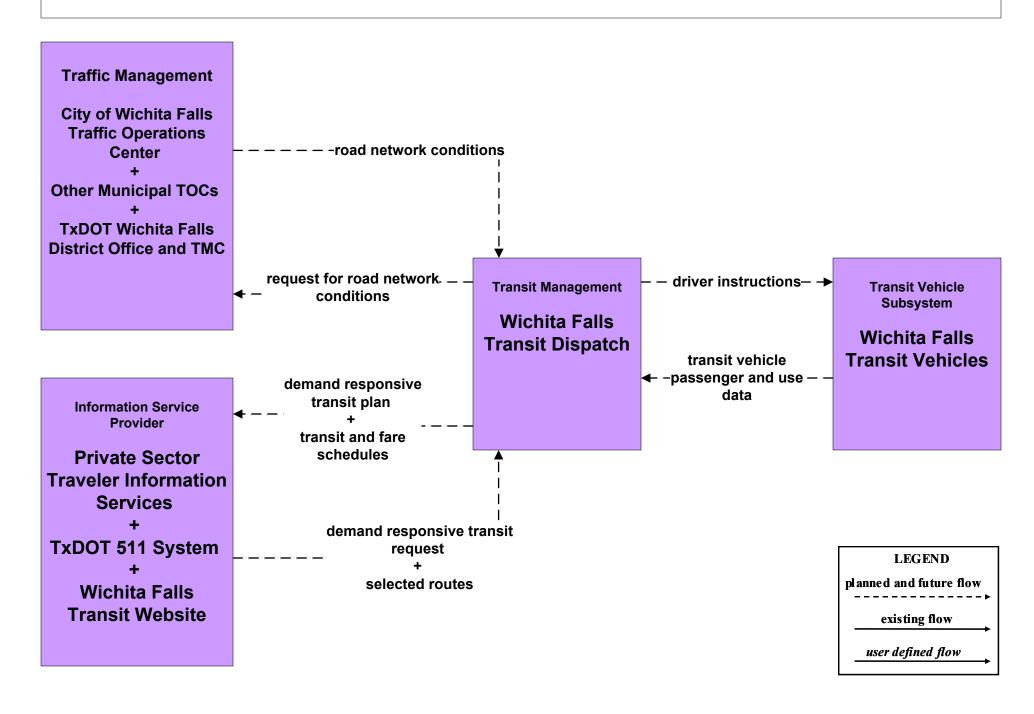


APTS2 - Transit Fixed-Route Operations Independent School Districts

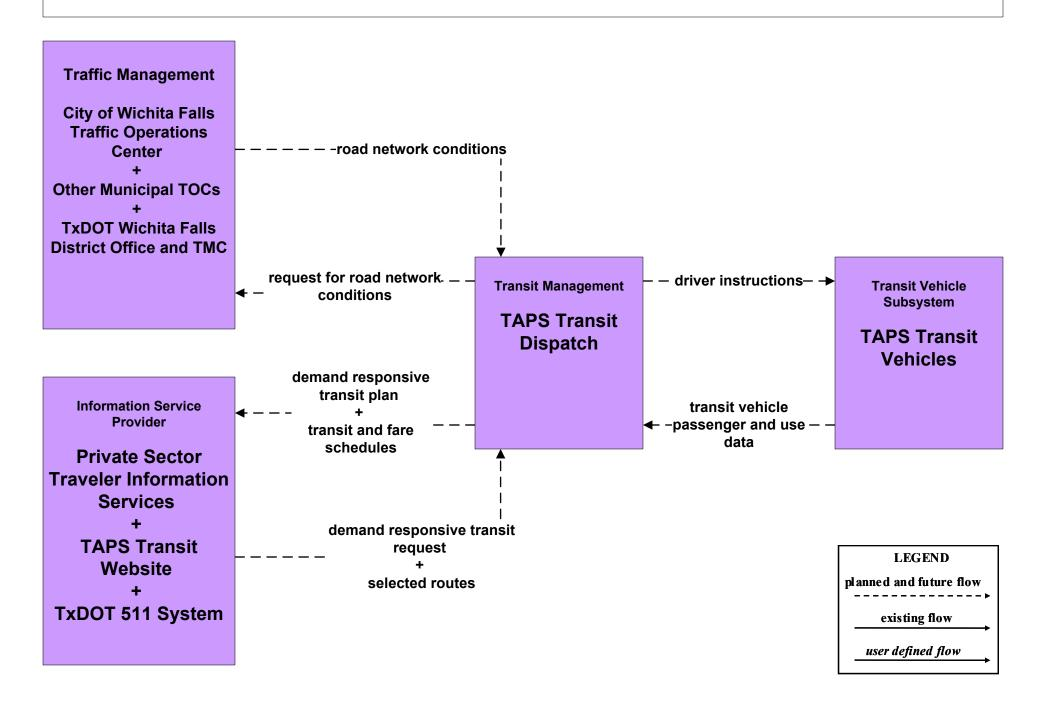




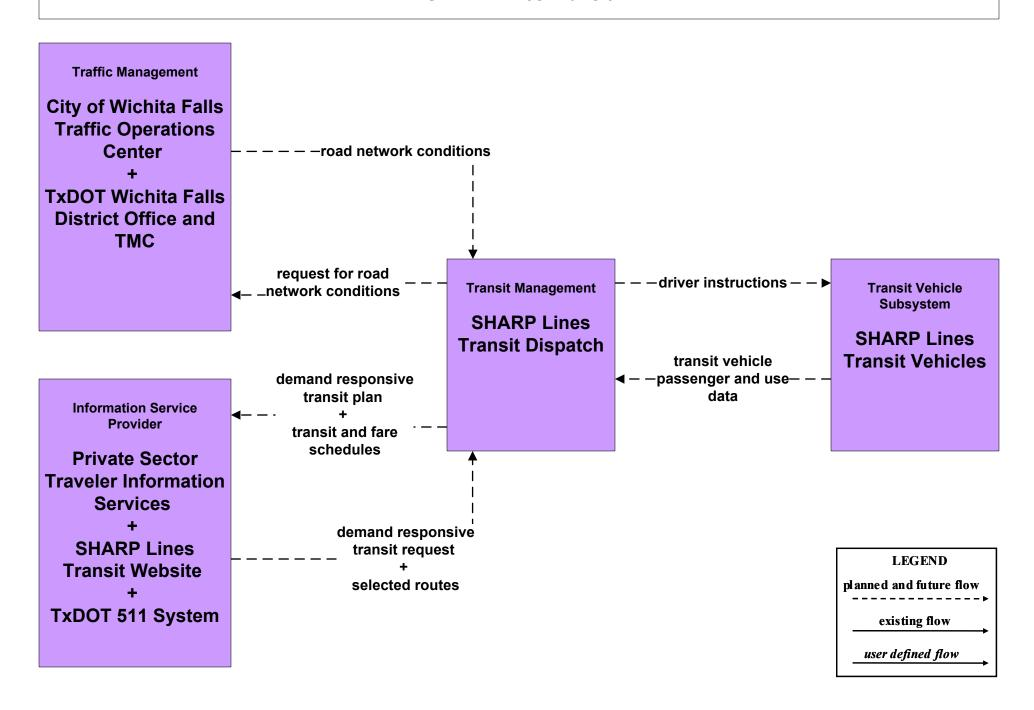
APTS3 - Demand Response Transit Operations Wichita Falls Transit



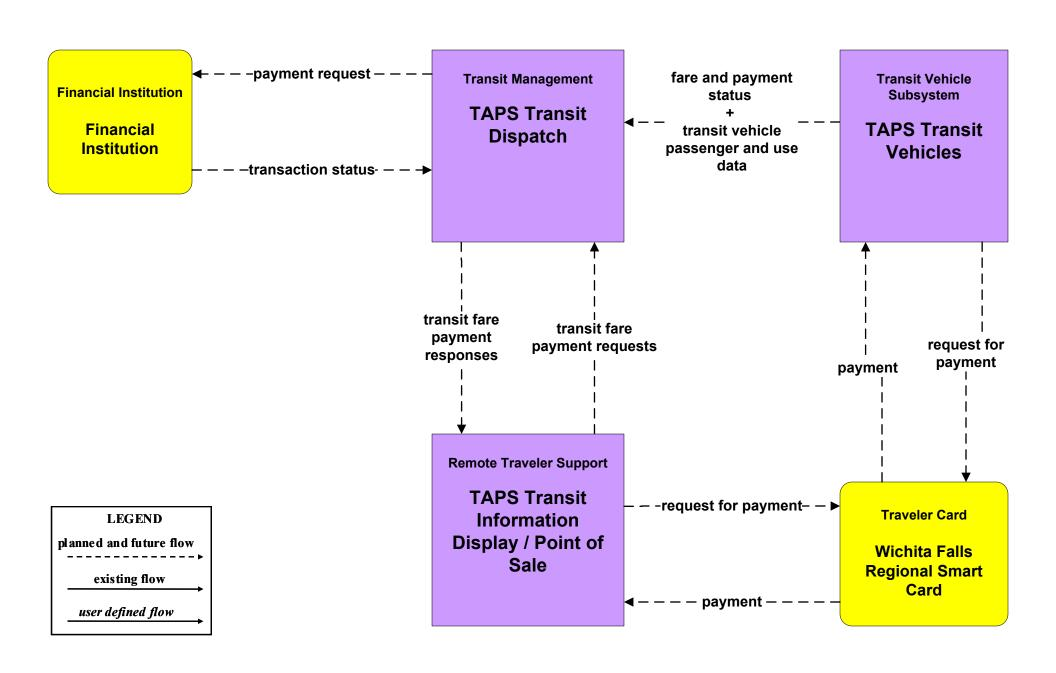
APTS3 - Demand Response Transit Operations TAPS



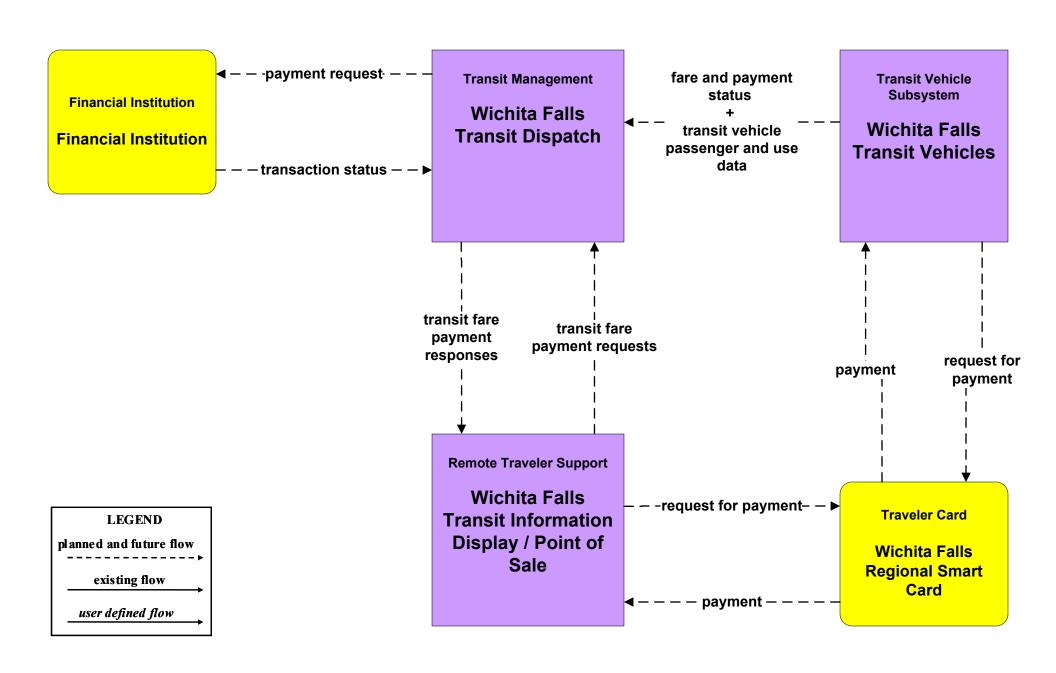
APTS3 - Demand Response Transit Operations SHARP Lines Transit



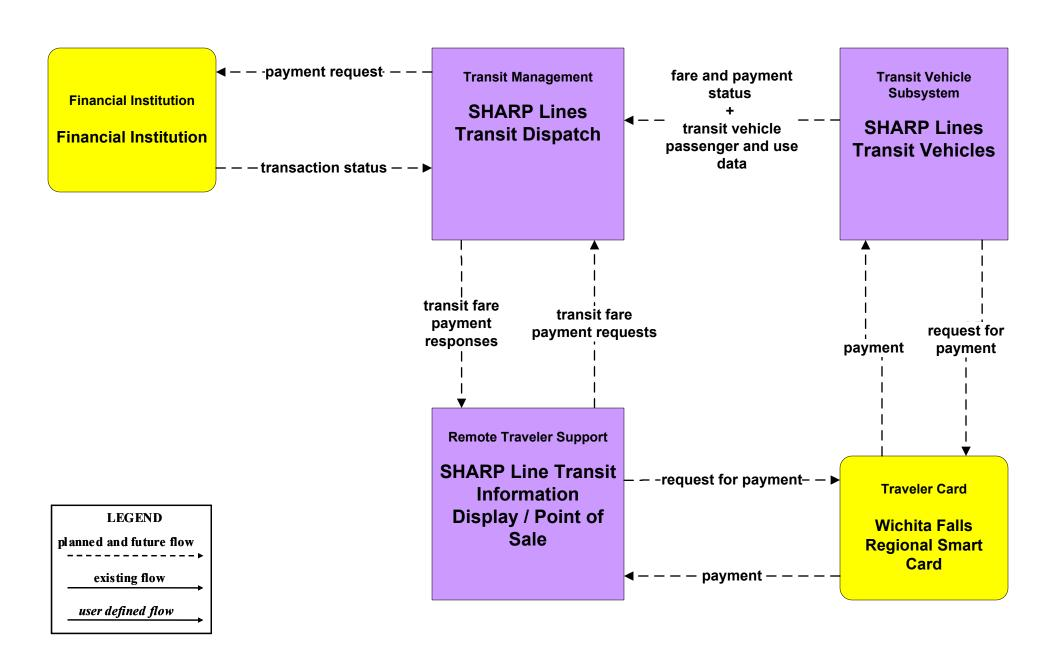
APTS4 - Transit Passenger and Fare Payment TAPS



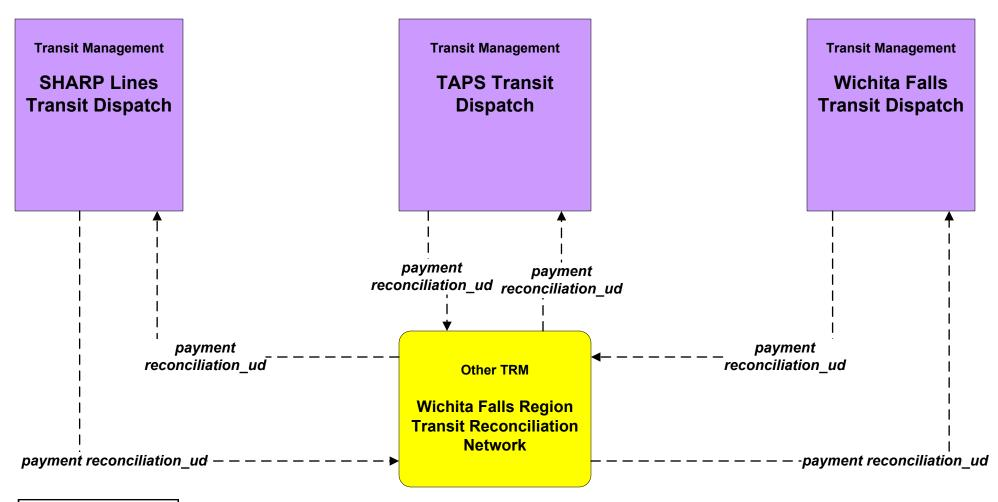
APTS4 - Transit Passenger and Fare Payment Wichita Falls Transit



APTS4 - Transit Passenger and Fare Payment SHARP Lines Transit



APTS4 - Transit Passenger and Fare Payment Wichita Falls Region Transit Fare Payment Reconciliation Network



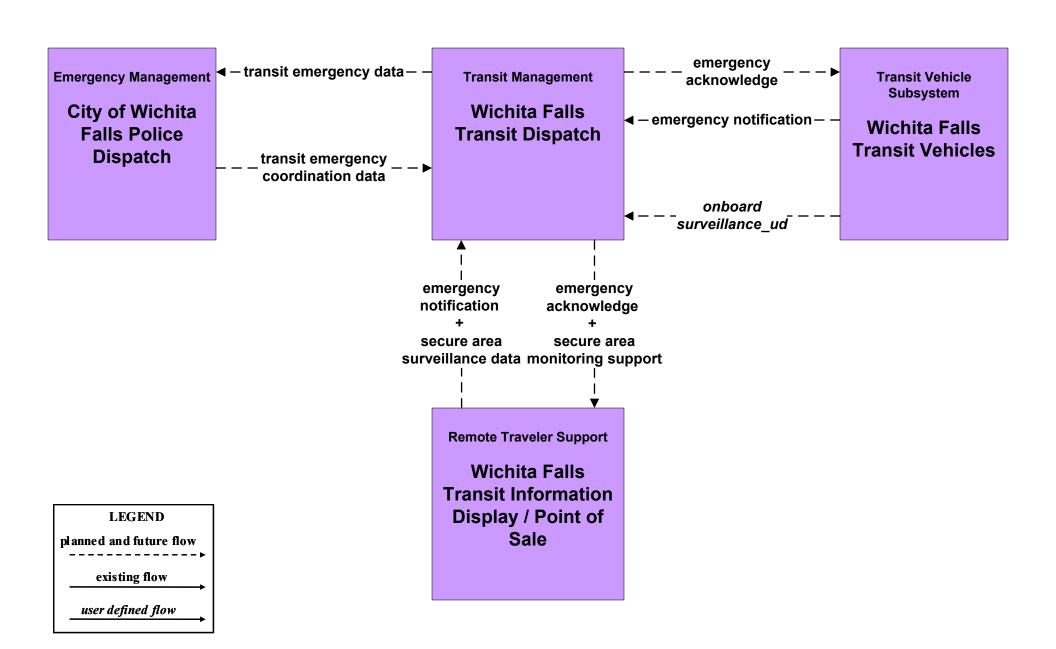
LEGEND

planned and future flow

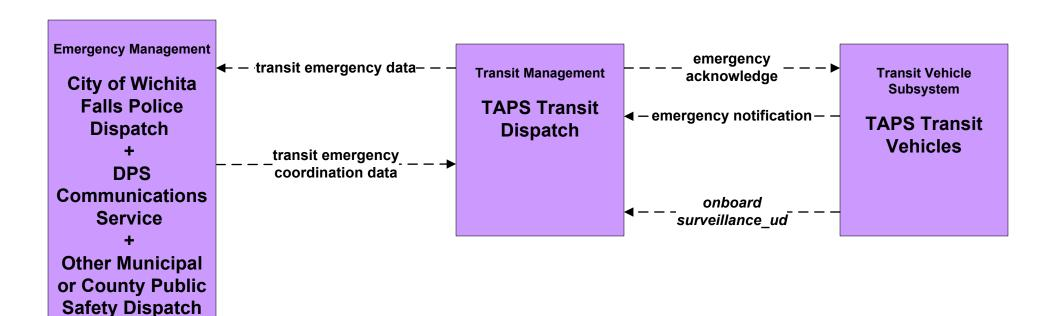
existing flow

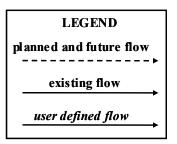
user defined flow

APTS5 - Transit Security Wichita Falls Transit



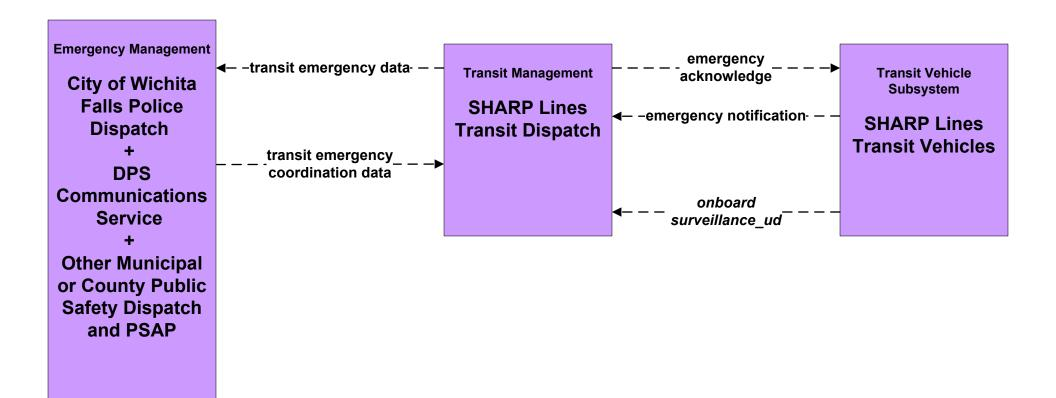
APTS5 - Transit Security TAPS

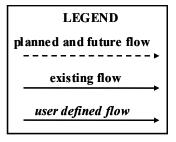




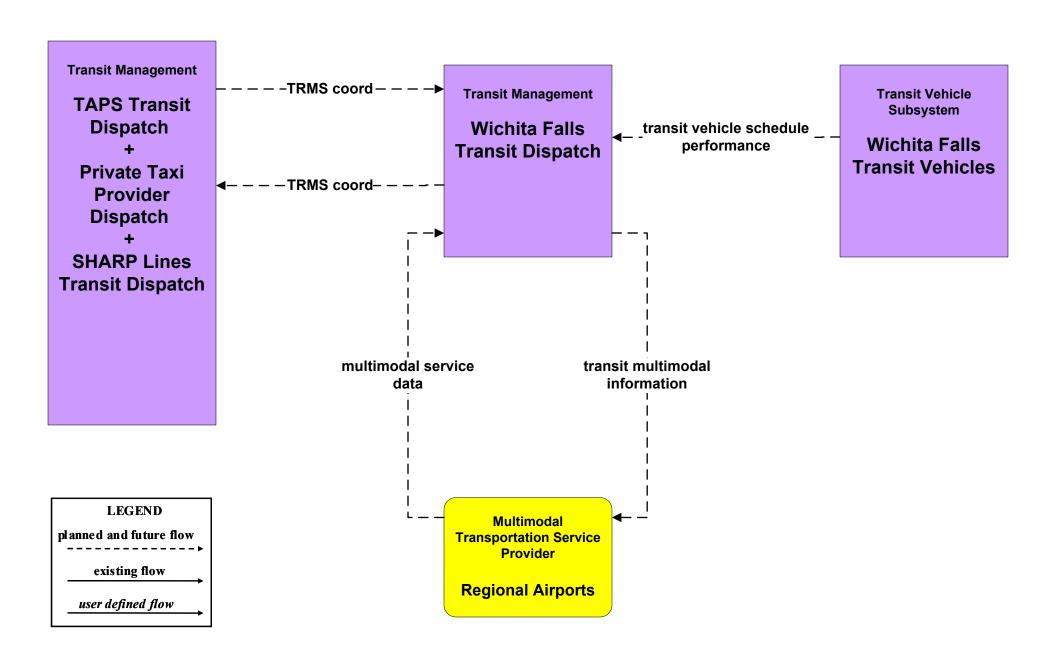
and PSAP

APTS5 - Transit Security SHARP Lines Transit

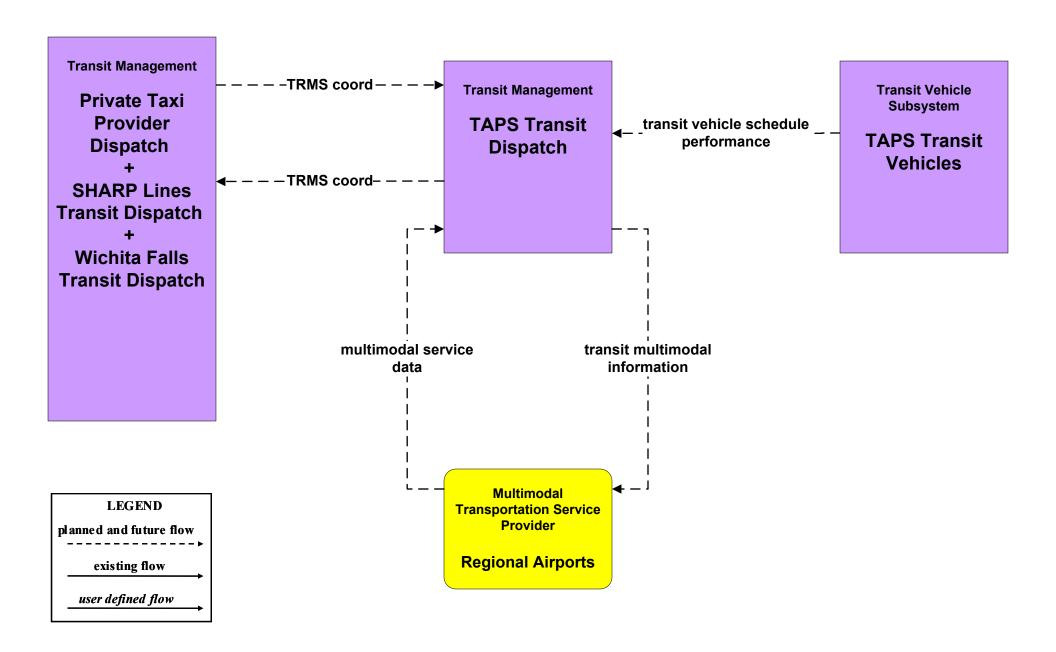




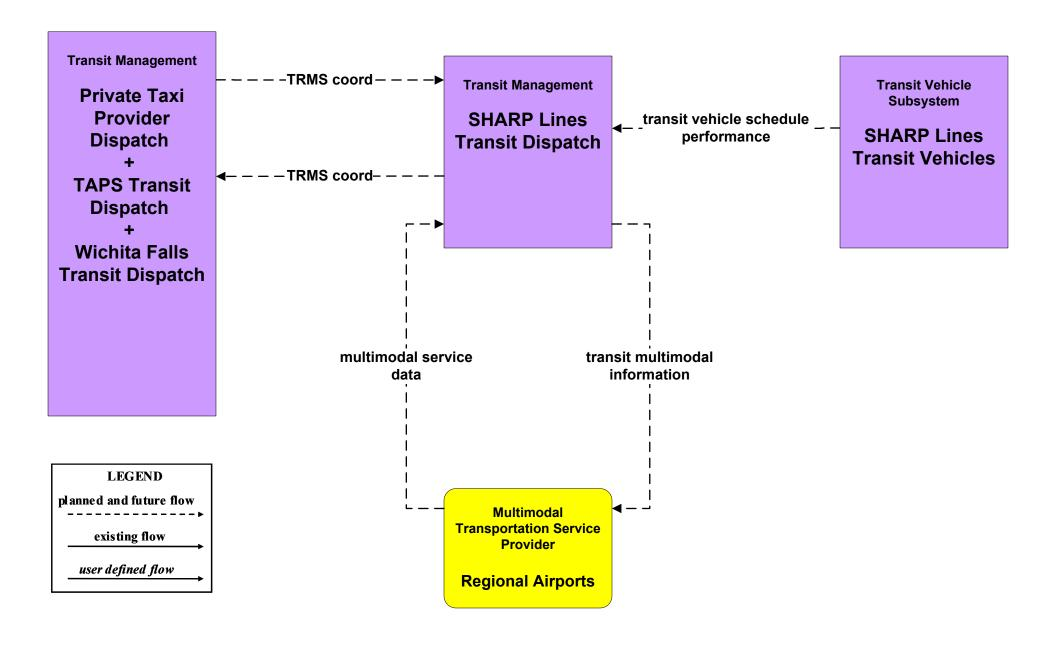
APTS7 - Multimodal Coordination Wichita Falls Transit



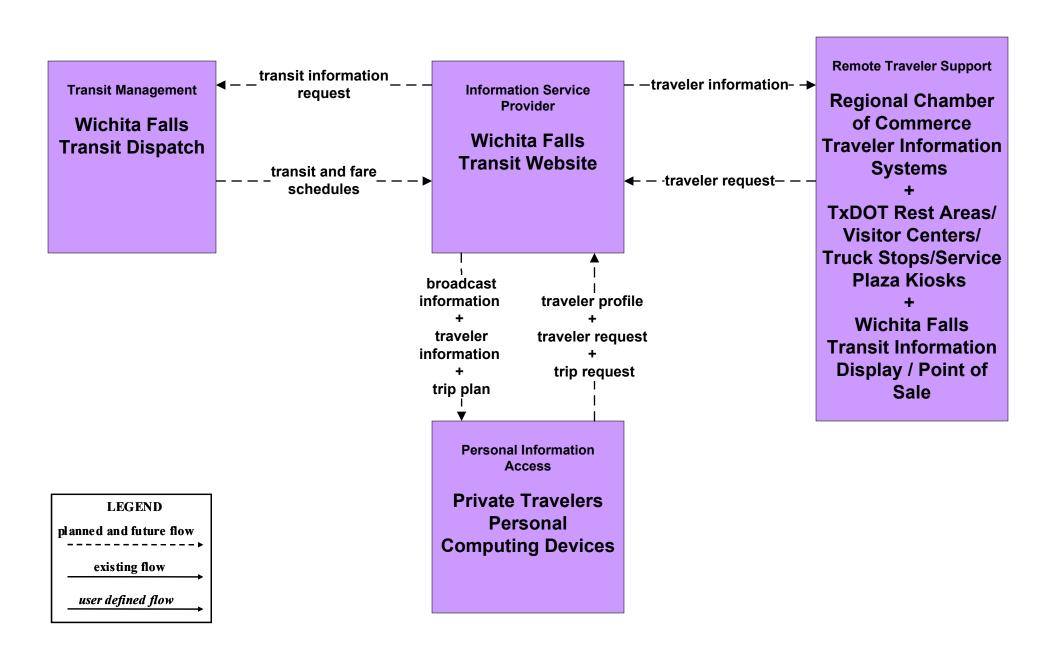
APTS7 - Multimodal Coordination TAPS



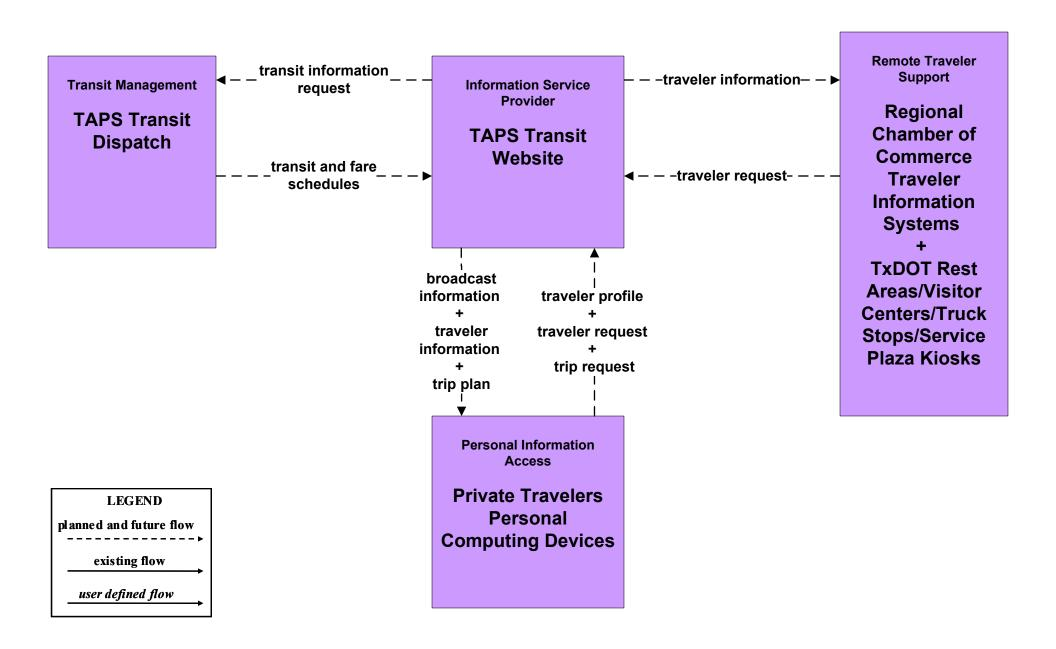
APTS7 - Multimodal Coordination SHARP Lines Transit



APTS8 - Transit Traveler Information Wichita Falls Transit



APTS8 - Transit Traveler Information TAPS



APTS8 - Transit Traveler Information SHARP Lines Transit

