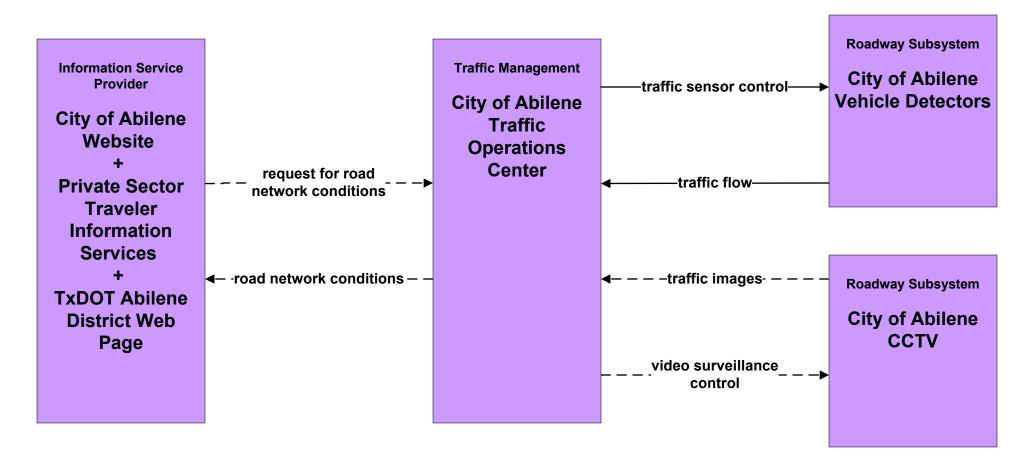
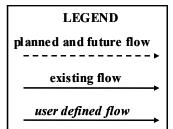
West Central Texas Regional ITS Architecture

Customized Market Package Diagrams

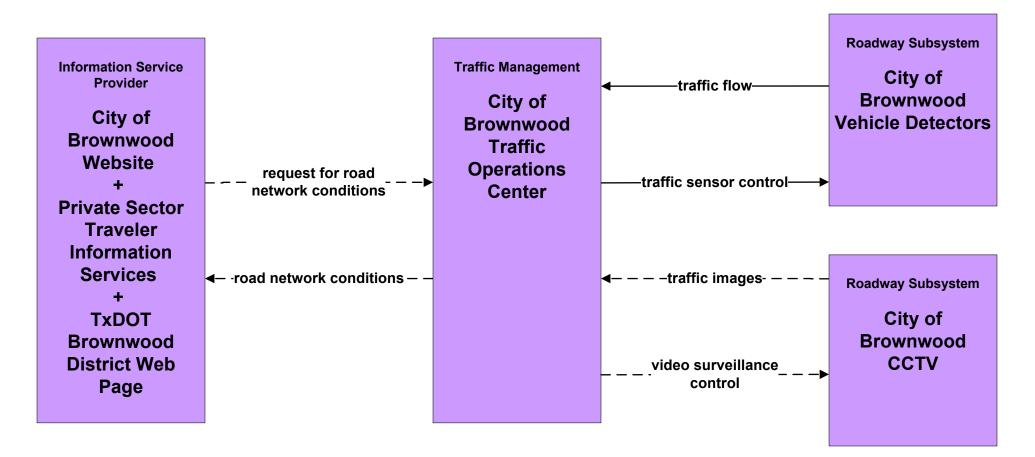
Advanced Traffic Management Systems (ATMS)

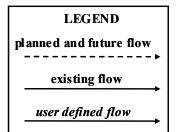
ATMS01 - Network Surveillance City of Abilene Traffic Operations Center



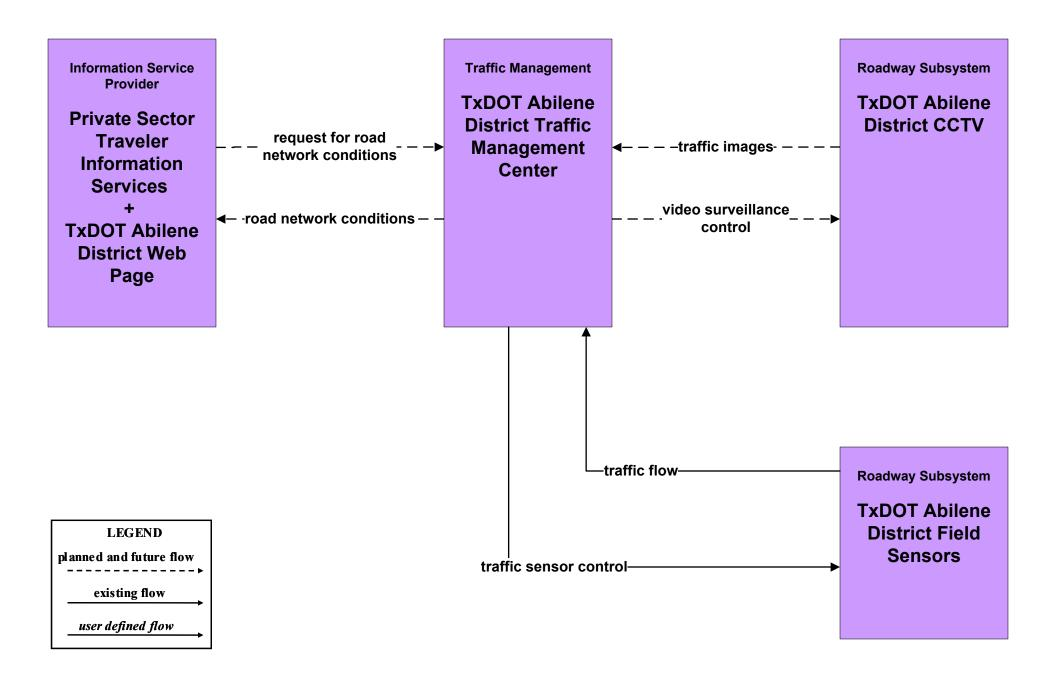


ATMS01 - Network Surveillance City of Brownwood Traffic Operations Center

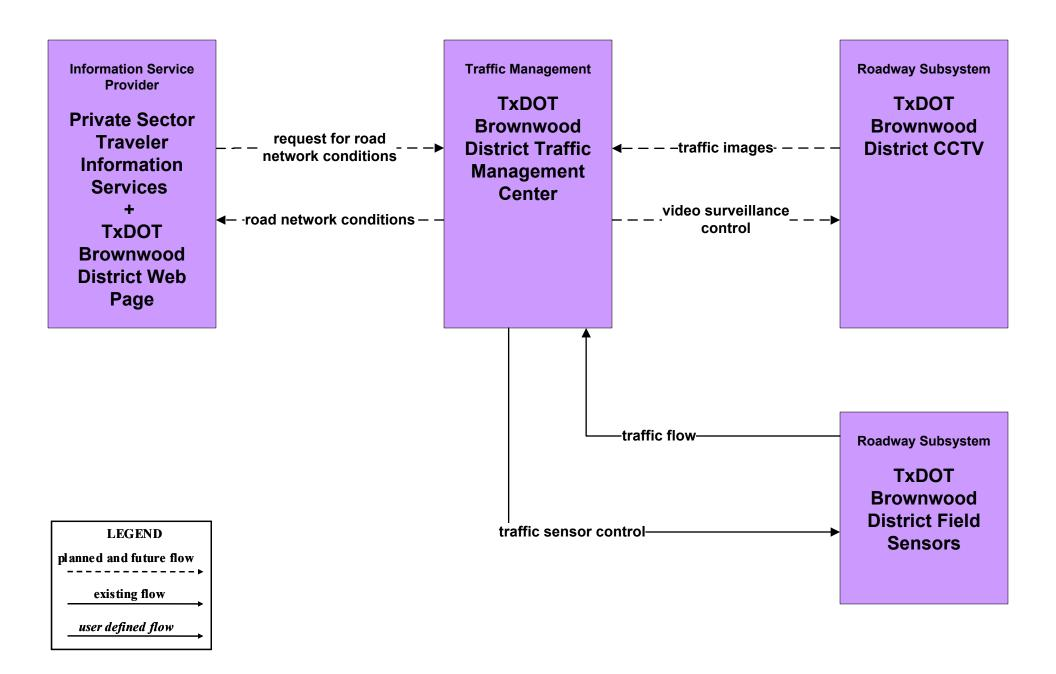


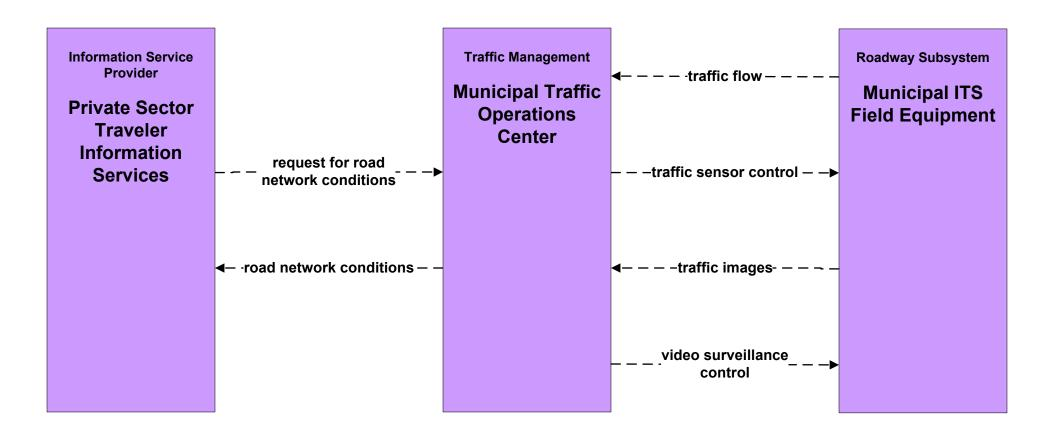


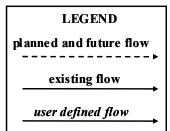
ATMS01 - Network Surveillance TxDOT Abilene Traffic Management Center



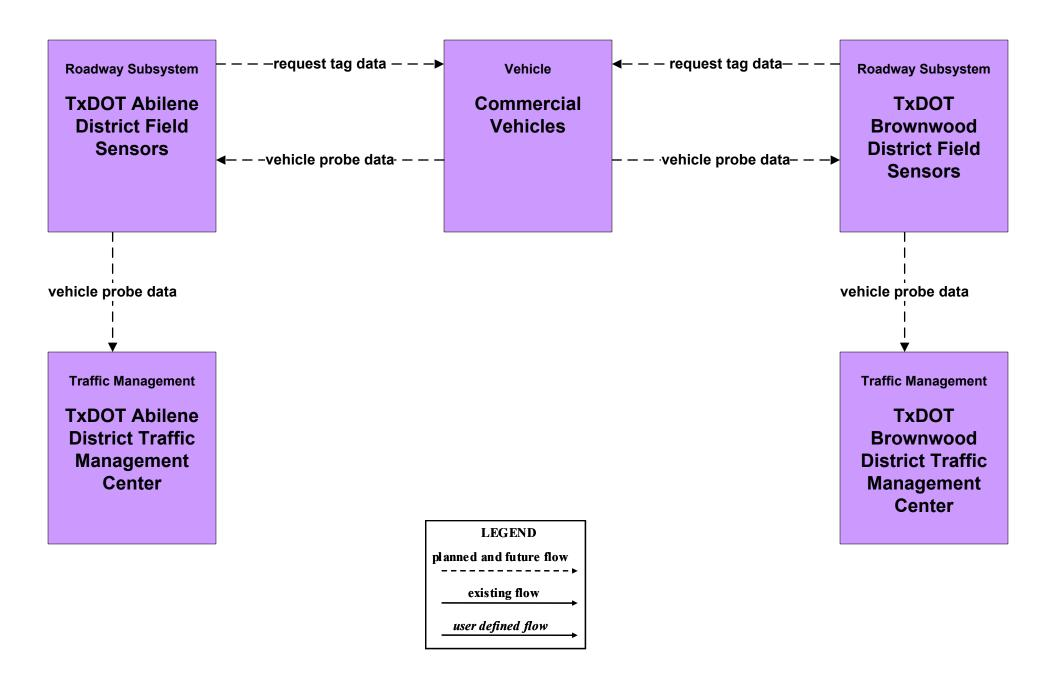
ATMS01 - Network Surveillance TxDOT Brownwood Traffic Management Center

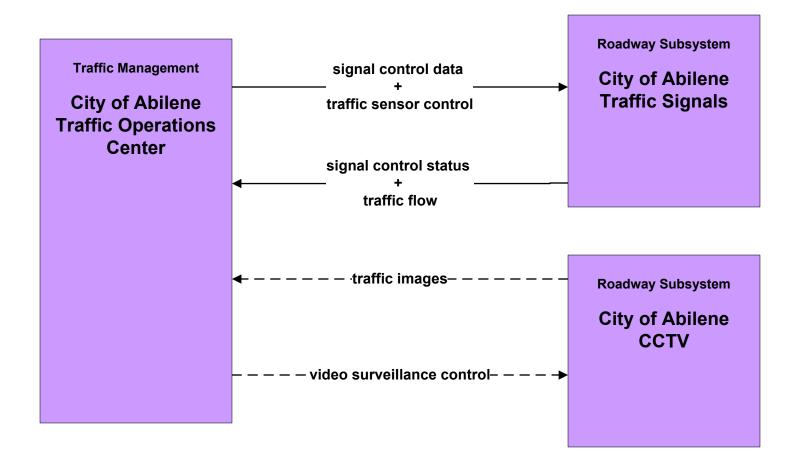


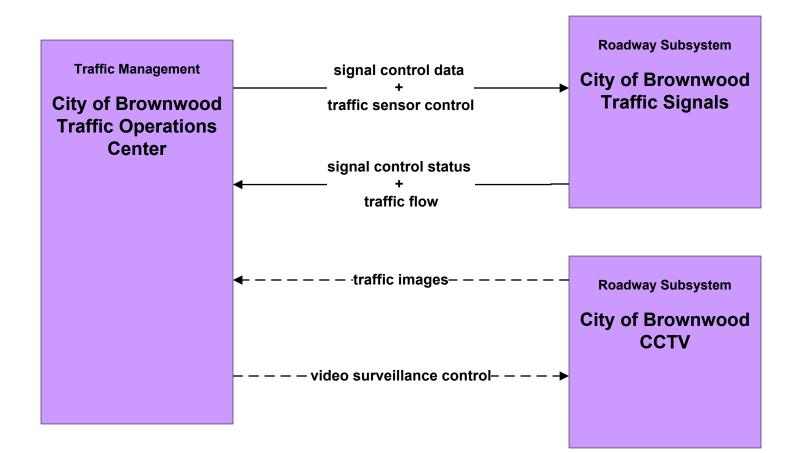




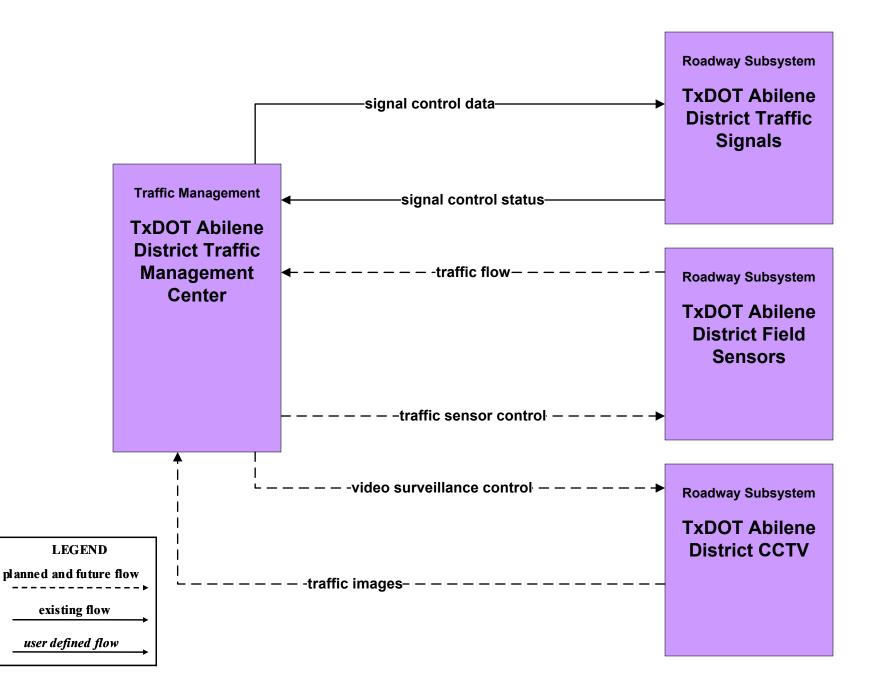
ATMS02 - Probe Surveillance TxDOT Districts



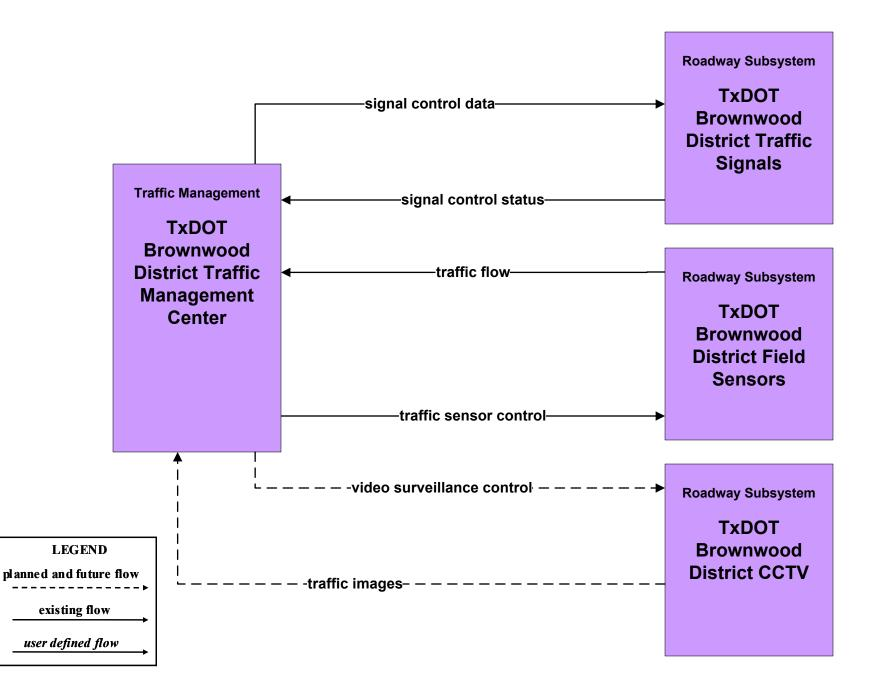


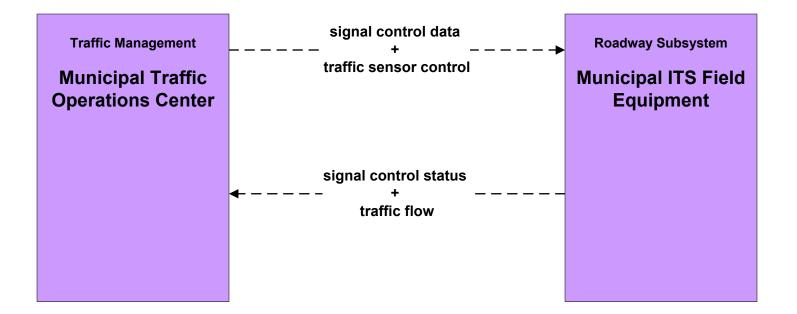


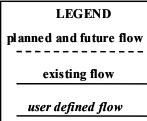
ATMS03 - Surface Street Control TxDOT Abilene District Traffic Management Center



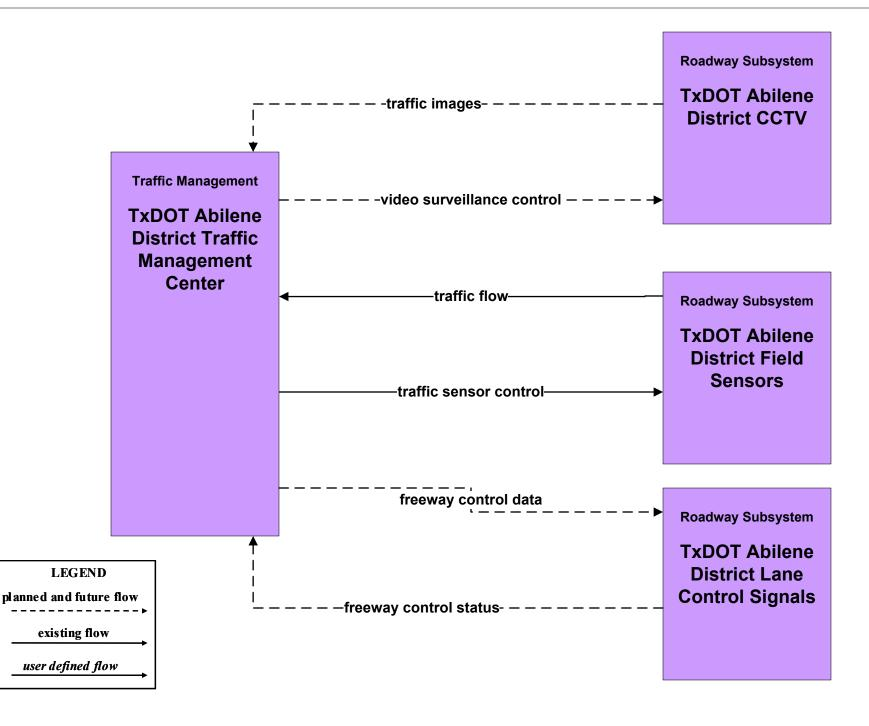
ATMS03 - Surface Street Control TxDOT Brownwood District Traffic Management Center

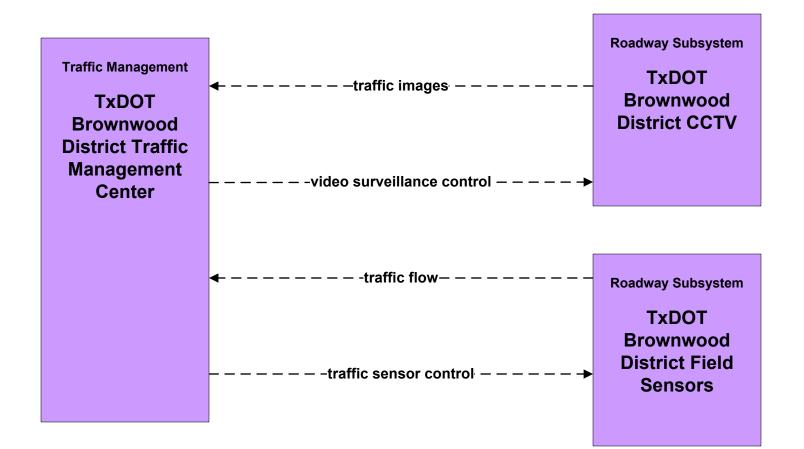


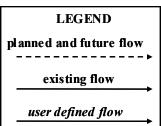




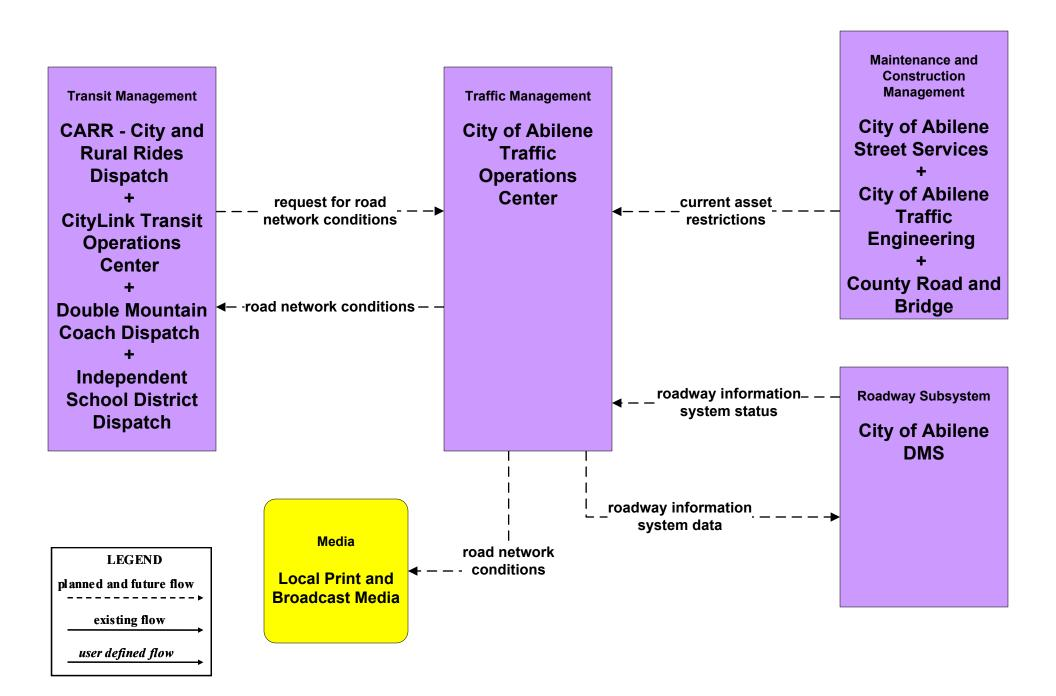
ATMS04 - Freeway Control TxDOT Abilene District



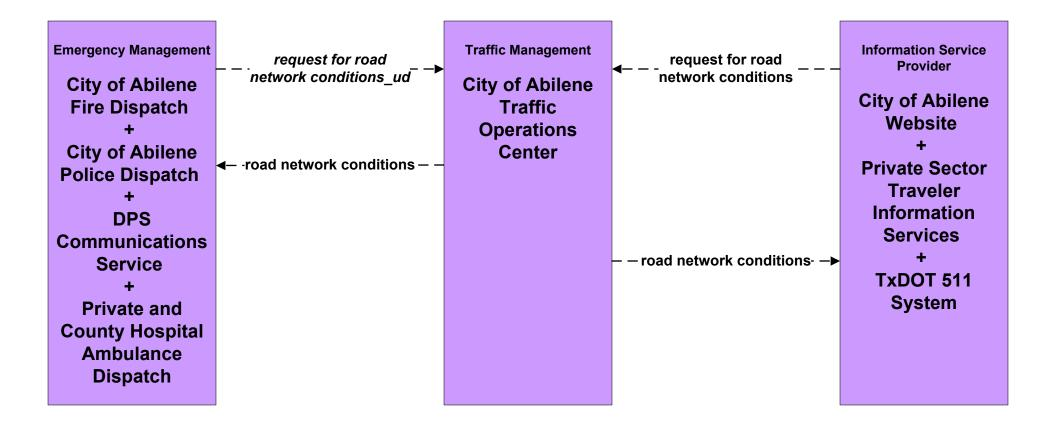


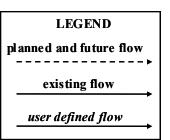


ATMS06 - Traffic Information Dissemination City of Abilene Traffic Operations Center (TM to TrM/MCM)

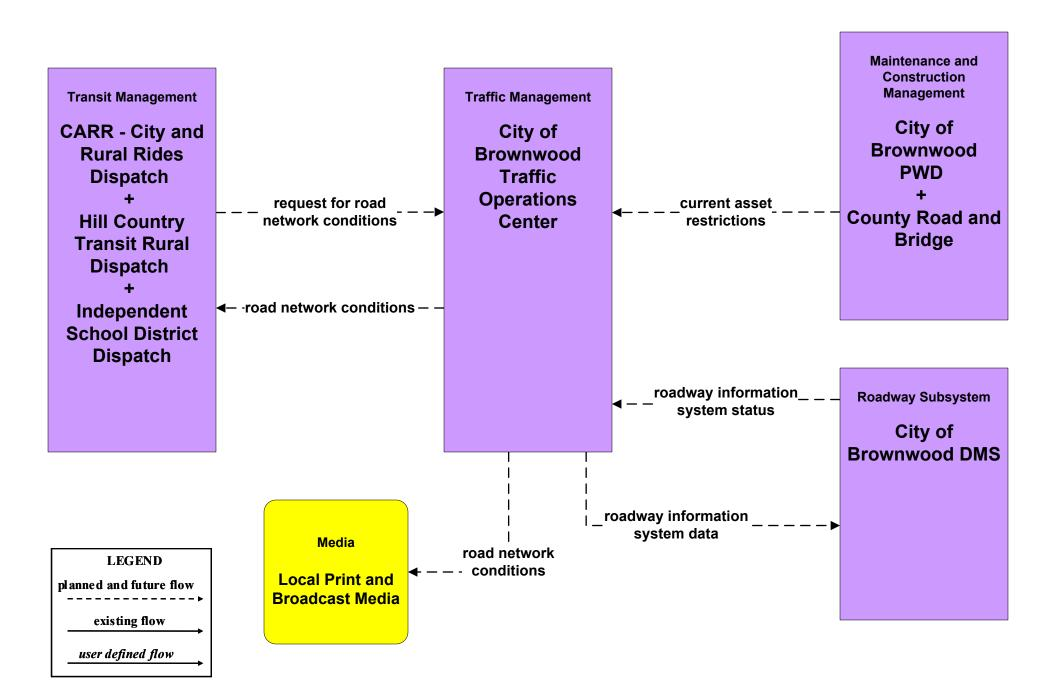


ATMS06 - Traffic Information Dissemination City of Abilene Traffic Operations Center (TM to EM / ISP)

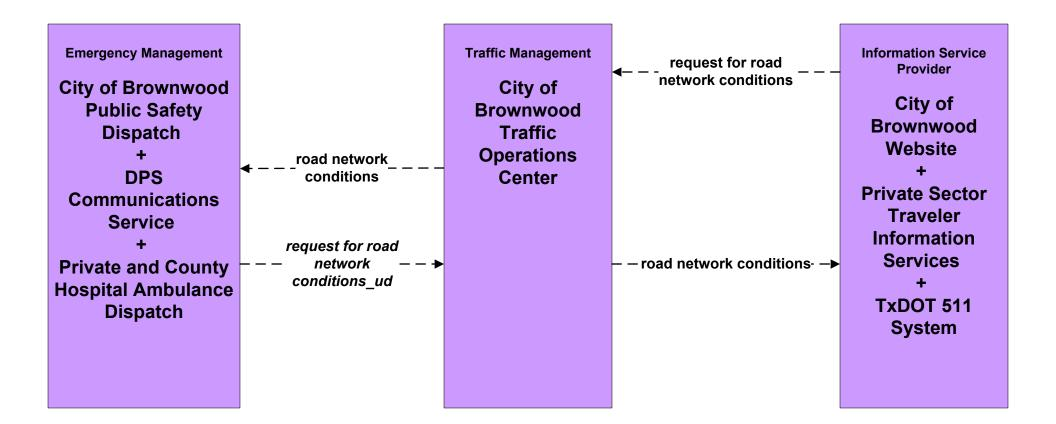


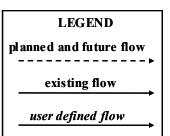


ATMS06 - Traffic Information Dissemination City of Brownwood Traffic Operations Center (TM to TrM/MCM)

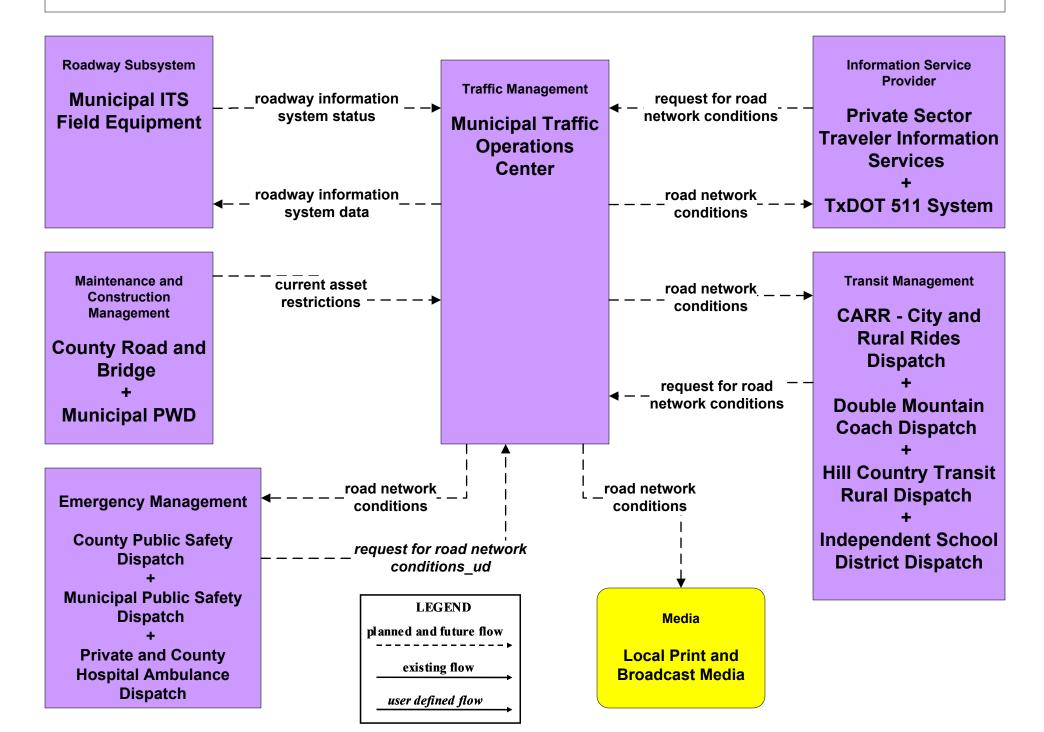


ATMS06 - Traffic Information Dissemination City of Brownwood Traffic Operations Center (TM to EM/ISP)

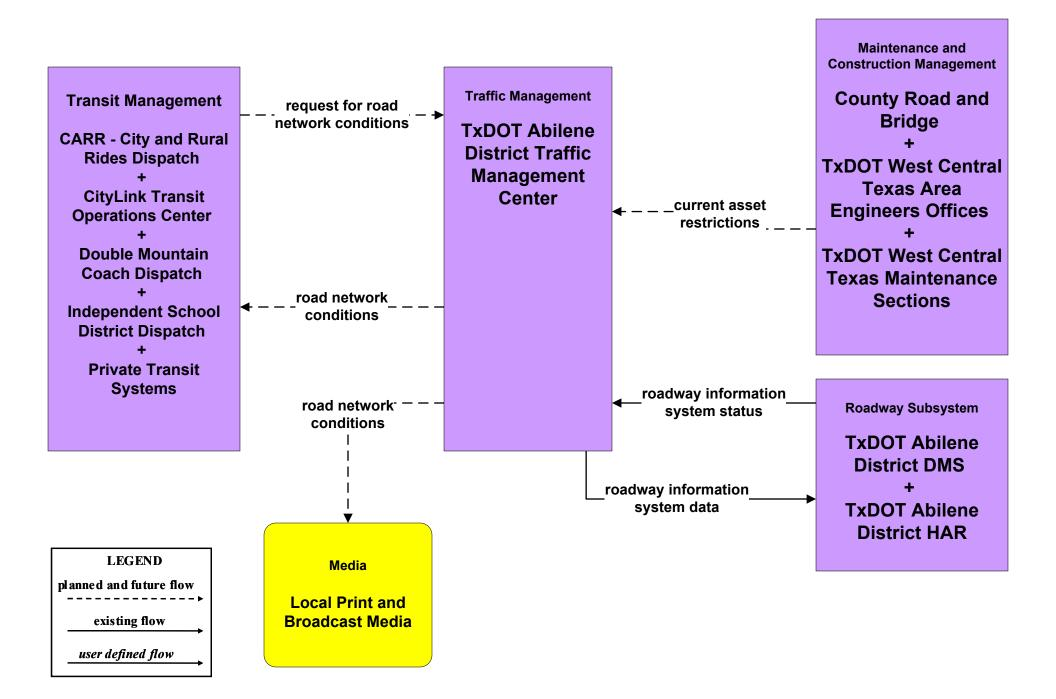




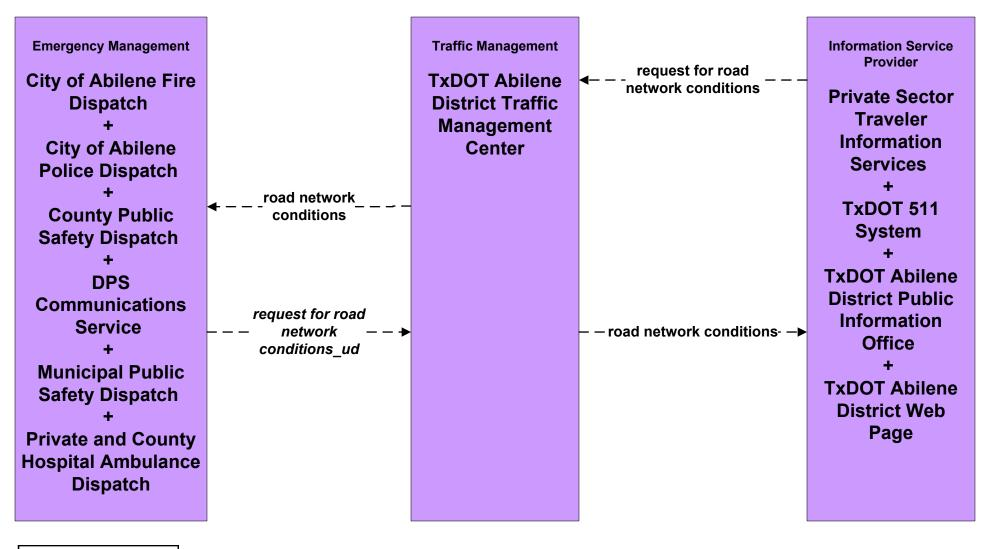
ATMS06 - Traffic Information Dissemination Municipal Traffic Operations Centers

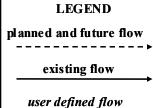


ATMS06 - Traffic Information Dissemination TxDOT Abilene District Traffic Management Center

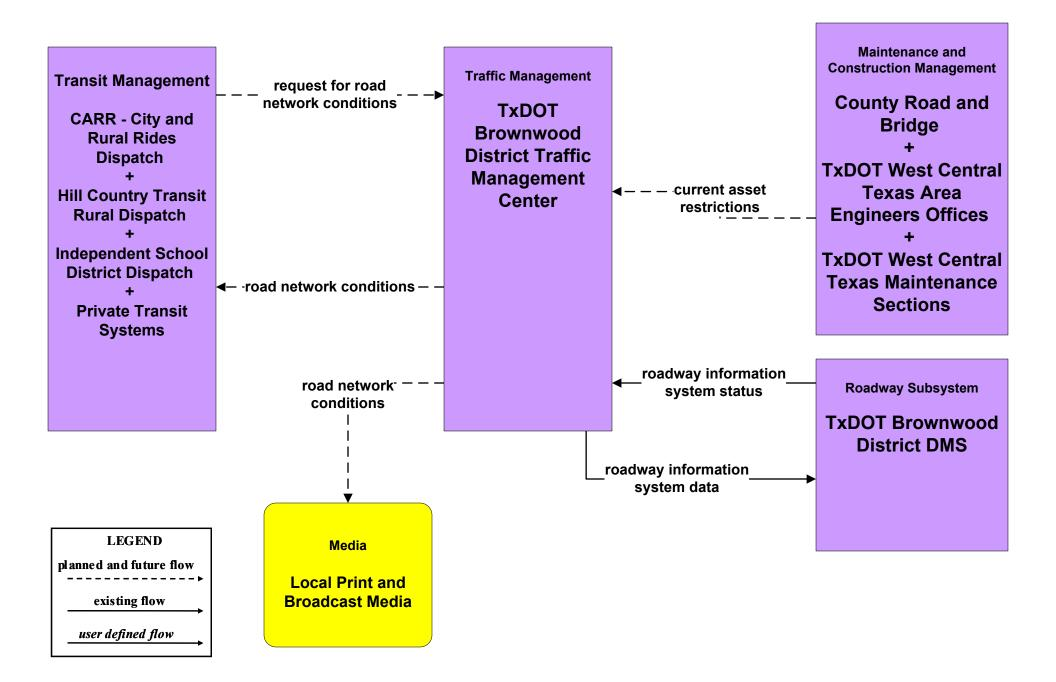


ATMS06 - Traffic Information Dissemination TxDOT Abilene Traffic Management Center (TM to EM / ISP)

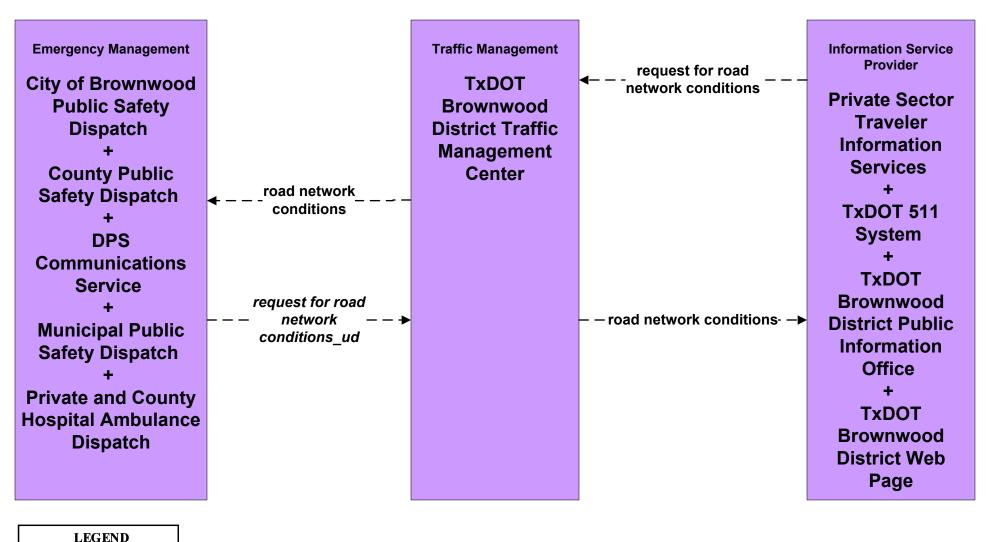


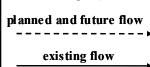


ATMS06 - Traffic Information Dissemination TxDOT Brownwood District Traffic Management Center



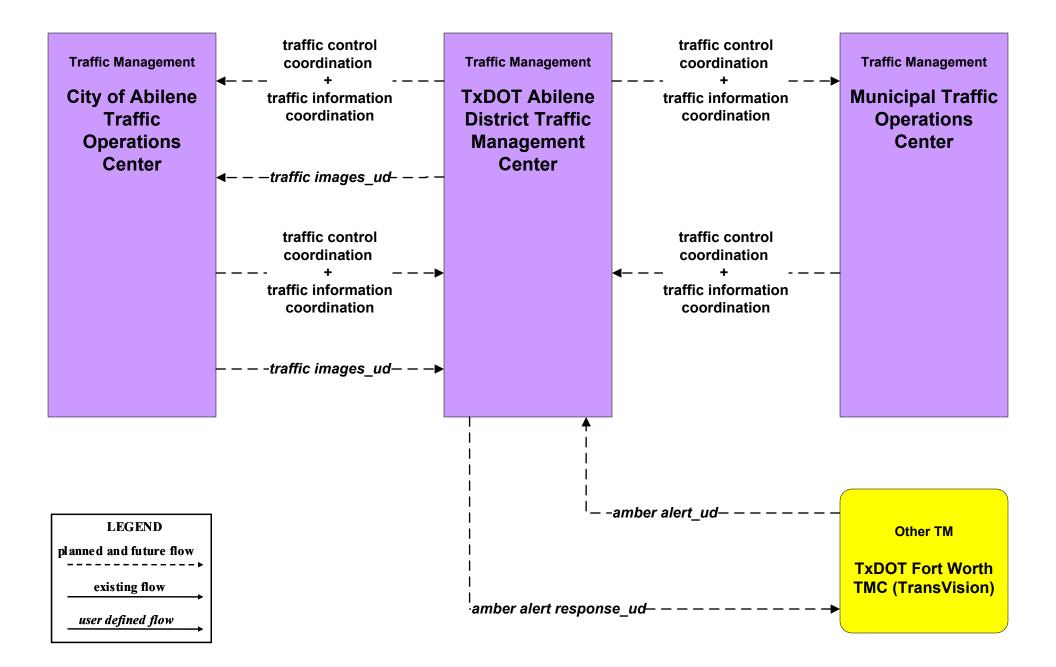
ATMS06 - Traffic Information Dissemination TxDOT Brownwood Traffic District Management Center (TM to EM / ISP)



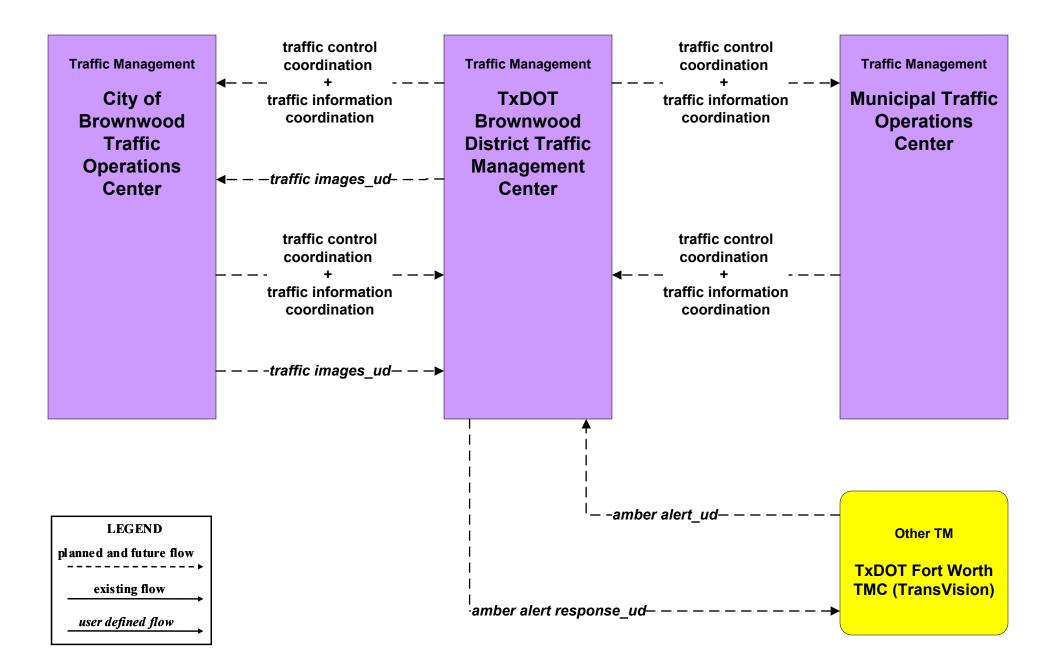


user defined flow

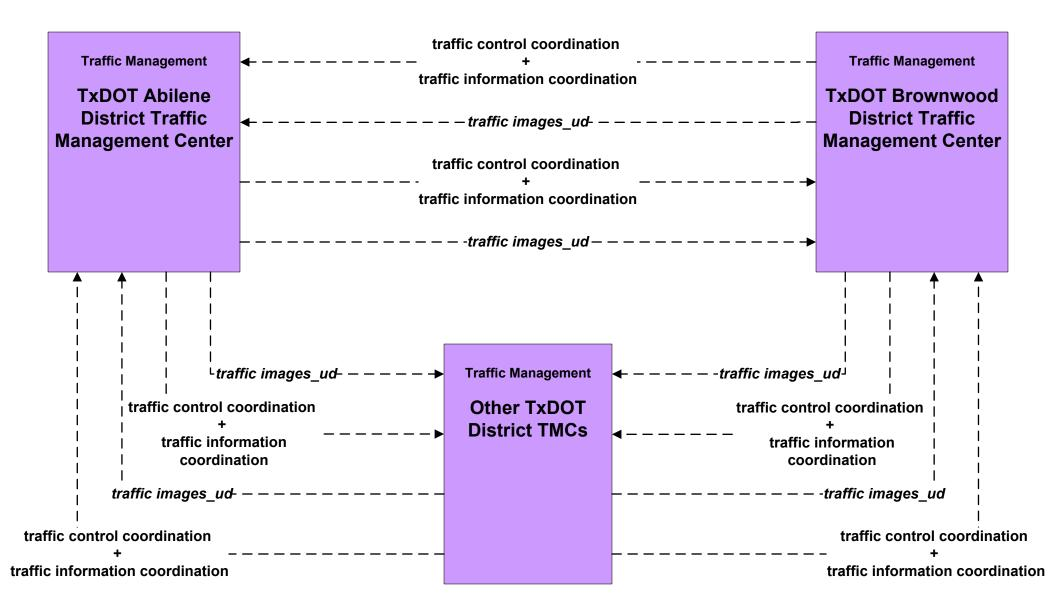
ATMS07 - Regional Traffic Control TxDOT Abilene District



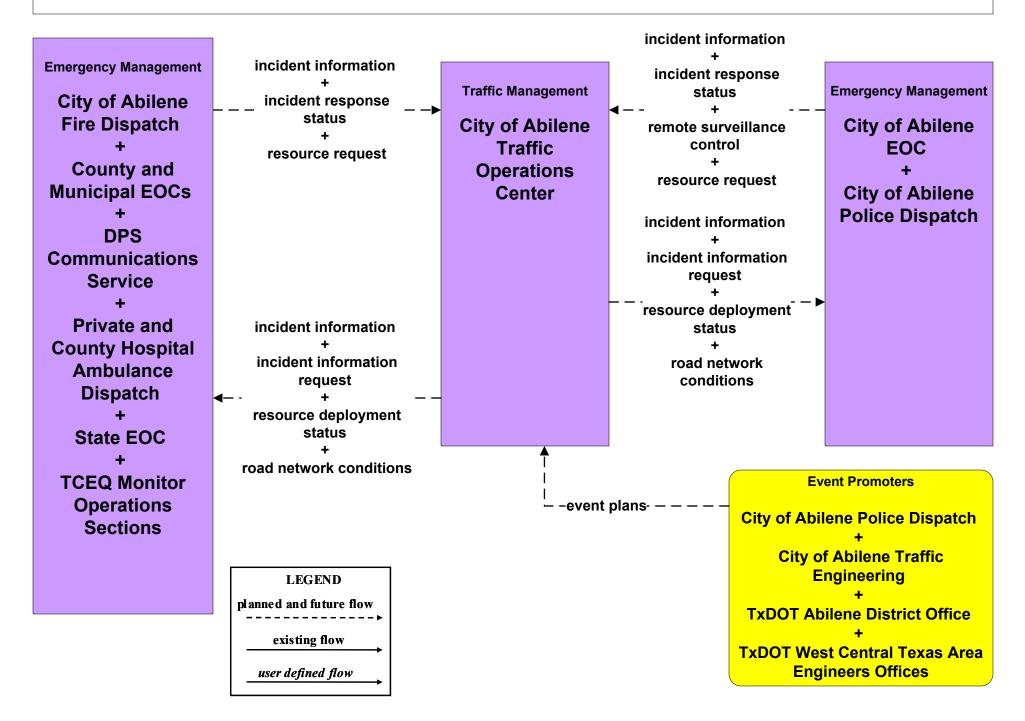
ATMS07 - Regional Traffic Control TxDOT Brownwood District



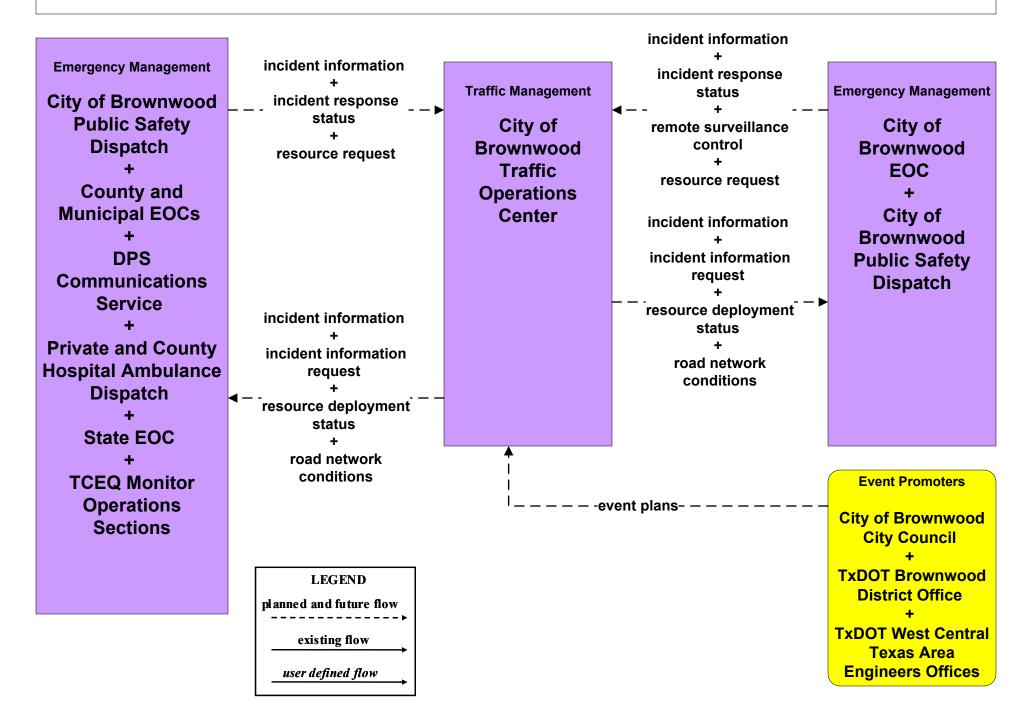
ATMS07 - Regional Traffic Control TxDOT District

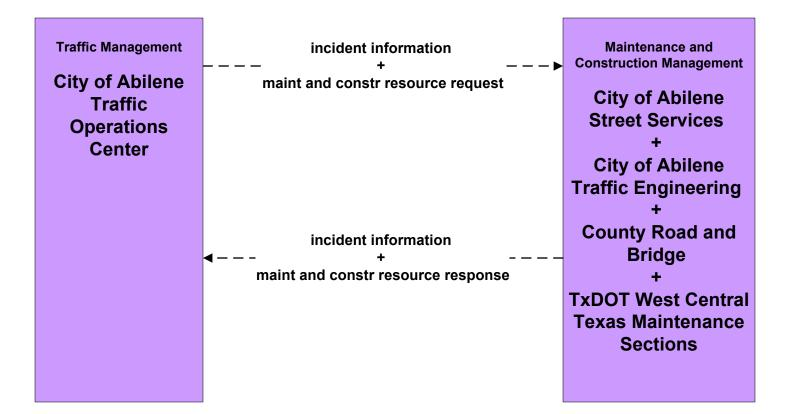


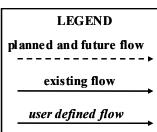
ATMS08 - Incident Management City of Abilene Traffic Operations Center (TM to EM)



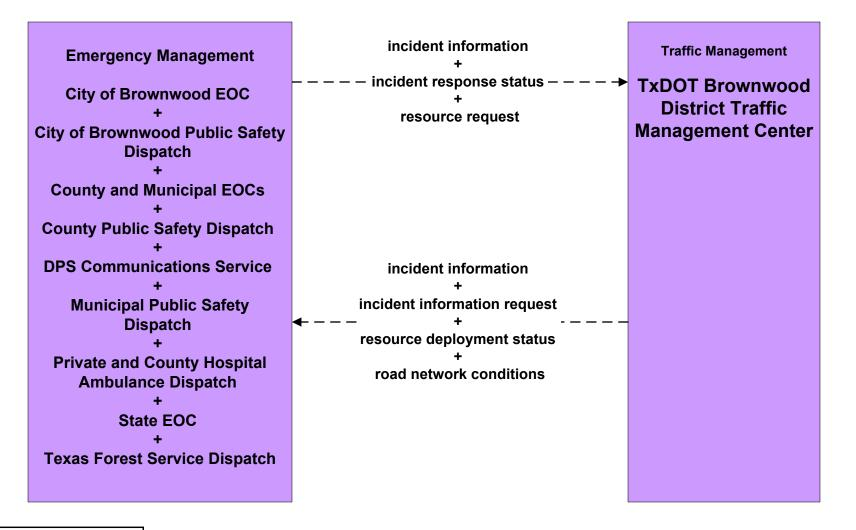
ATMS08 - Incident Management City of Brownwood Traffic Operations Center (TM to EM)







ATMS08 - Incident Management TxDOT Brownwood District Traffic Management Center (TM to EM)



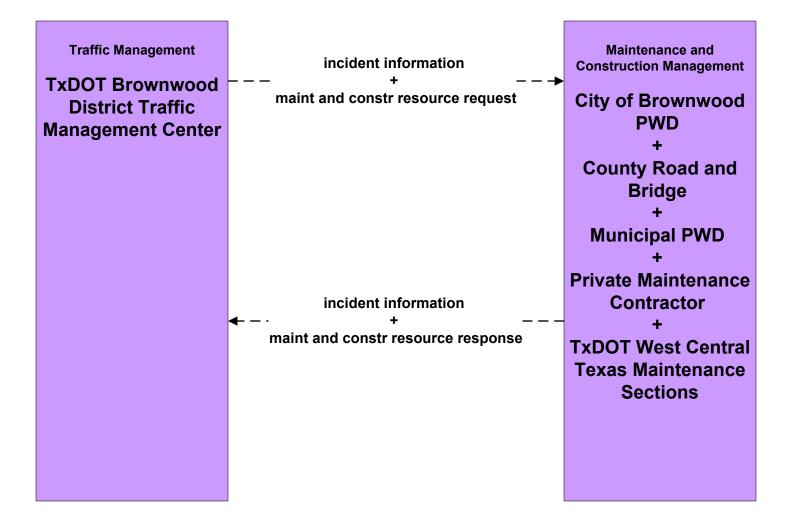
LEGEND

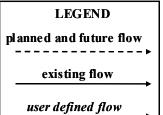
planned and future flow

existing flow

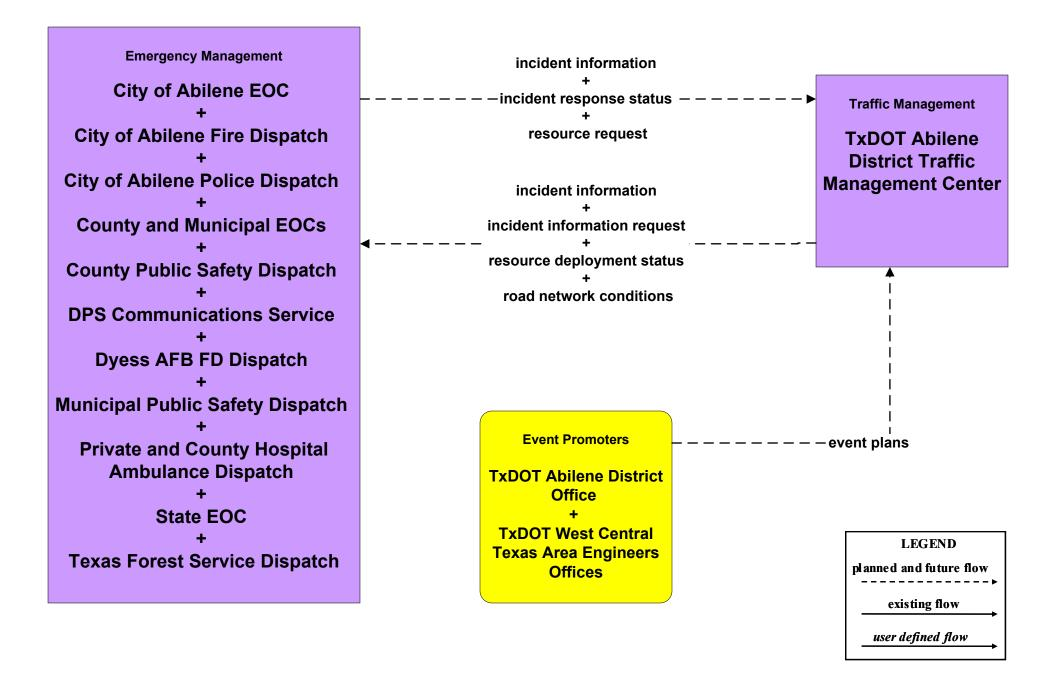
user defined flow

ATMS08 - Incident Management TxDOT Brownwood District Traffic Management Center (TM to MCM)

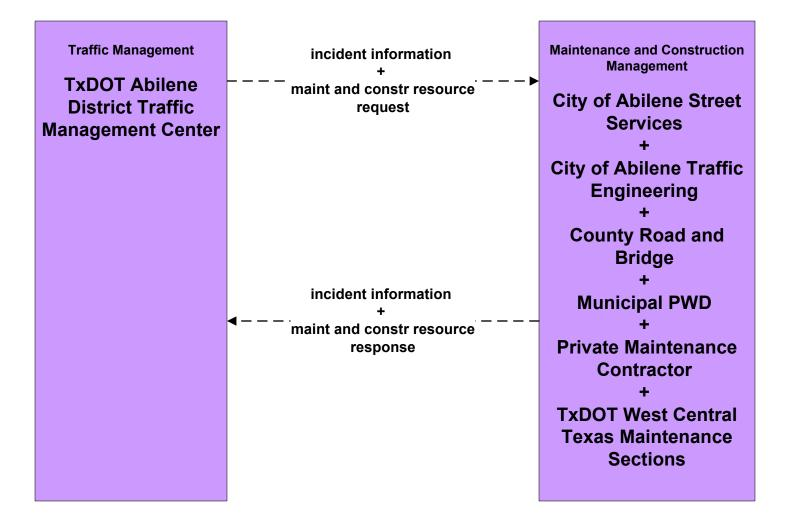


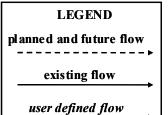


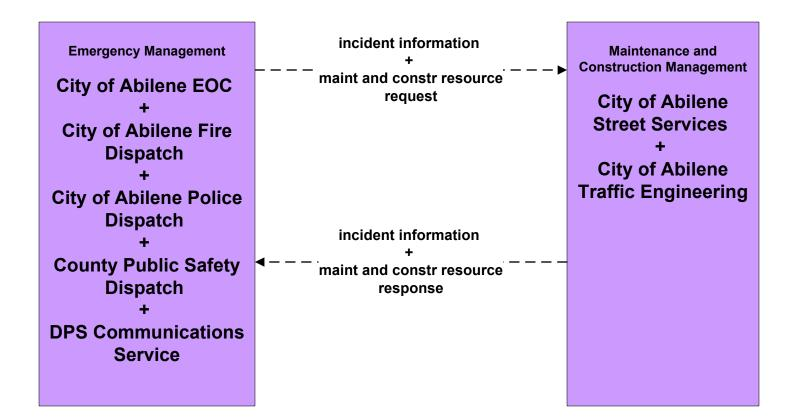
ATMS08 - Incident Management TxDOT Abilene District Traffic Management Center (TM to EM)

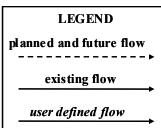


ATMS08 - Incident Management TxDOT Abilene District Traffic Management Center (TM to MCM)

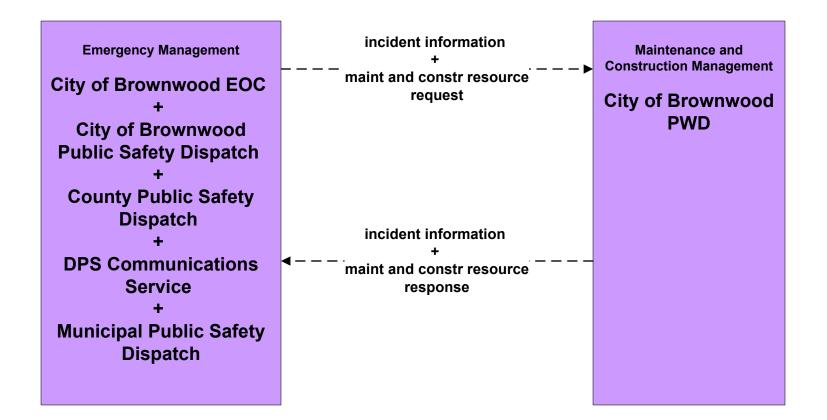


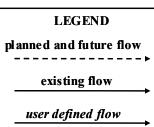




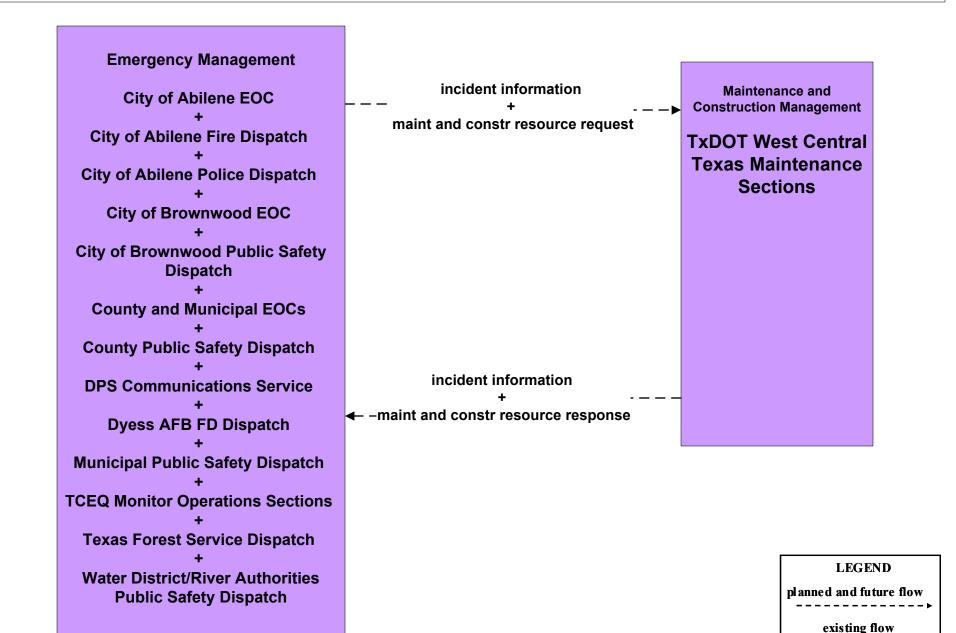


ATMS08 - Incident Management City of Brownwood PWD (MCM to EM)



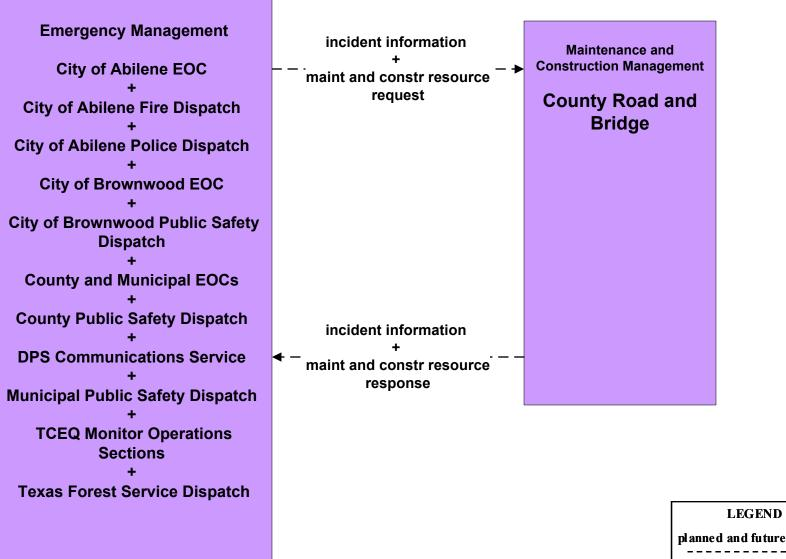


ATMS08 - Incident Management TxDOT West Central Texas Maintenance Sections (MCM to EM)



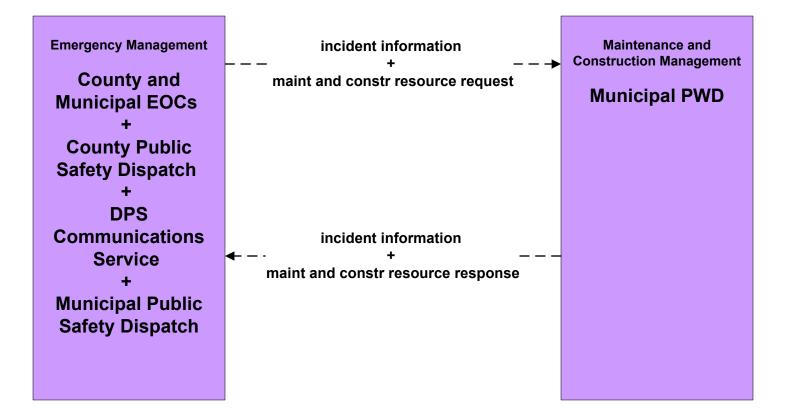
user defined flow


ATMS08 - Incident Management County Road and Bridge (MCM to EM)



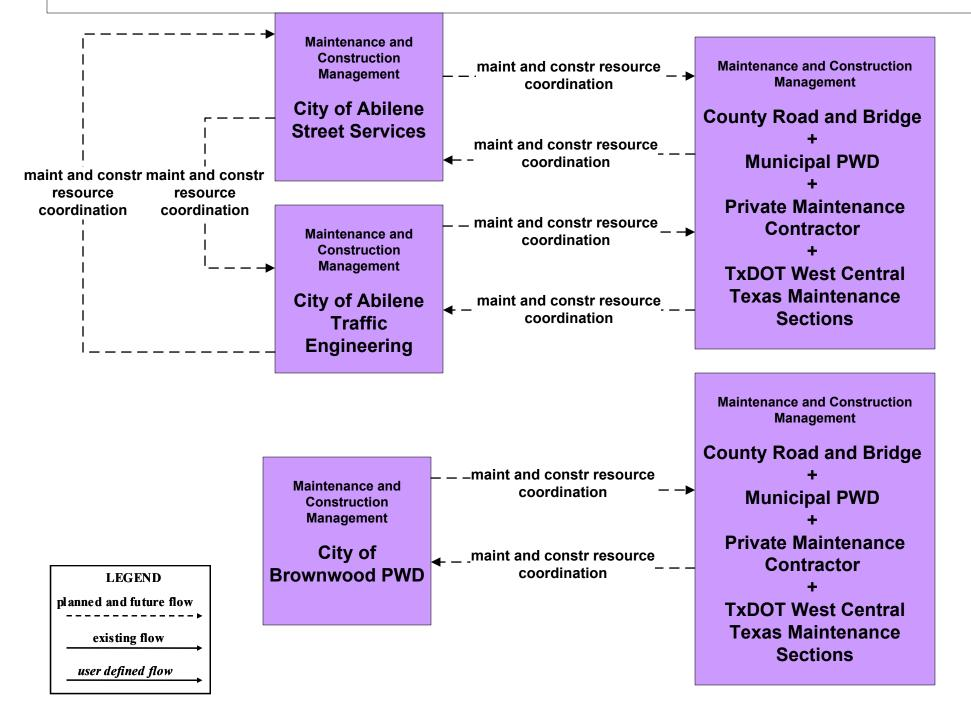
planned and future flow existing flow user defined flow

ATMS08 - Incident Management Municipal PWD (MCM to EM)

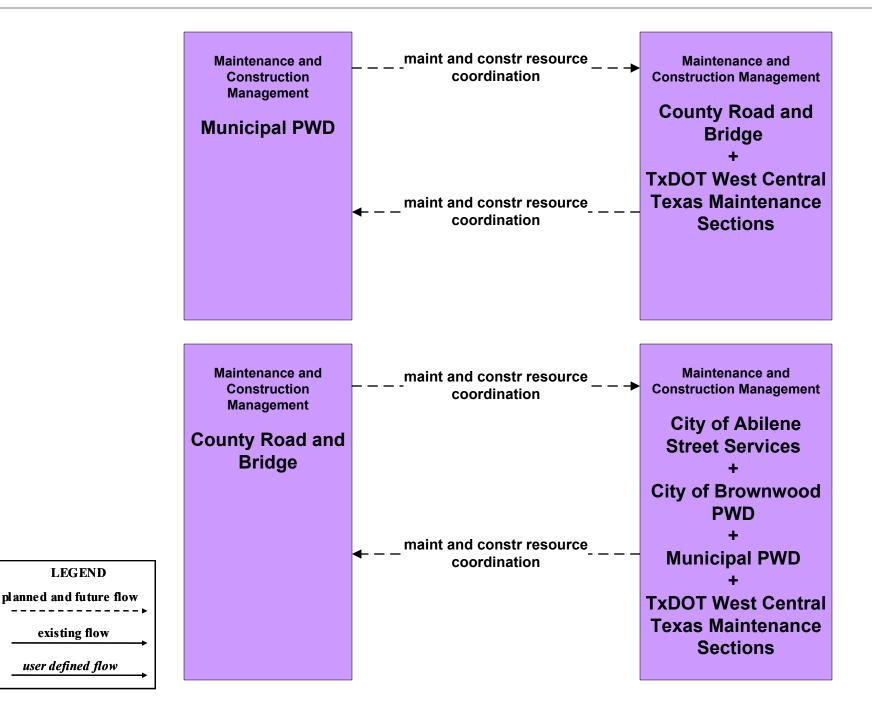




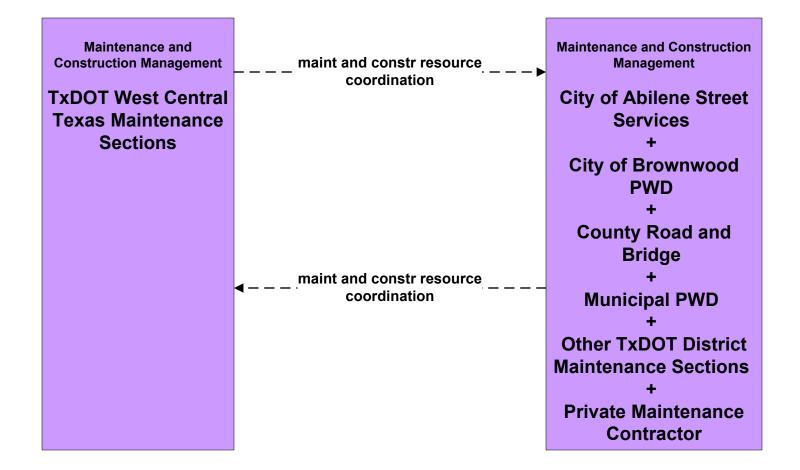
ATMS08 - Incident Management City of Abilene / City of Brownwood Maintenance (MCM to Other MCM)

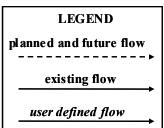


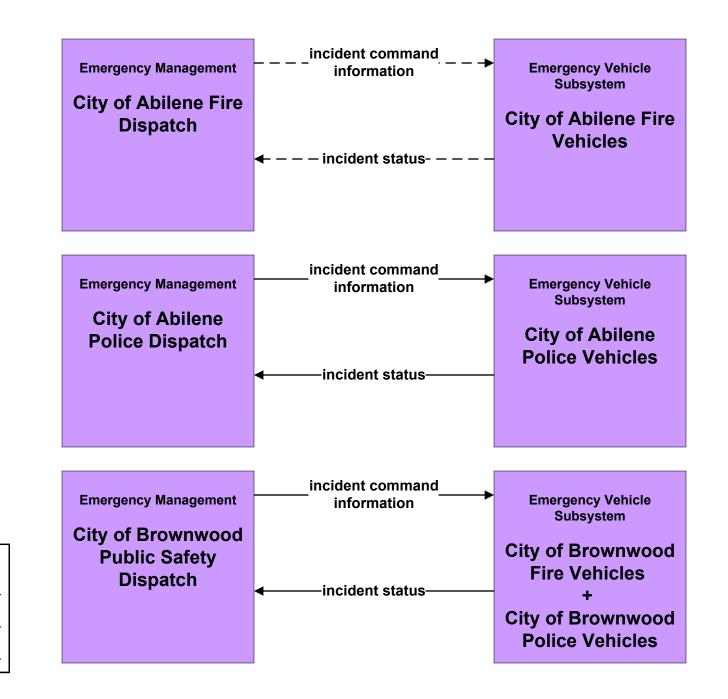
ATMS08 - Incident Management Municipal PWD / County Road & Bridge Maintenance (MCM to Other MCM)

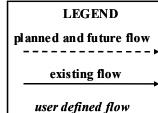


ATMS08 - Incident Management TxDOT West Central Maintenance Sections (MCM to Other MCM)

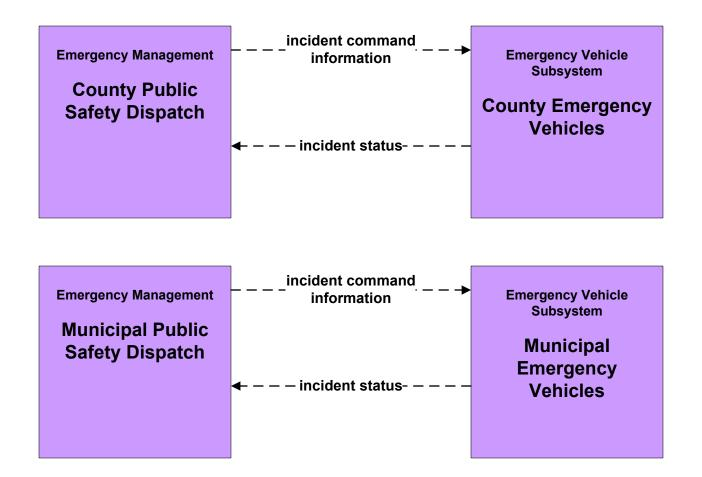


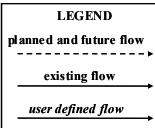




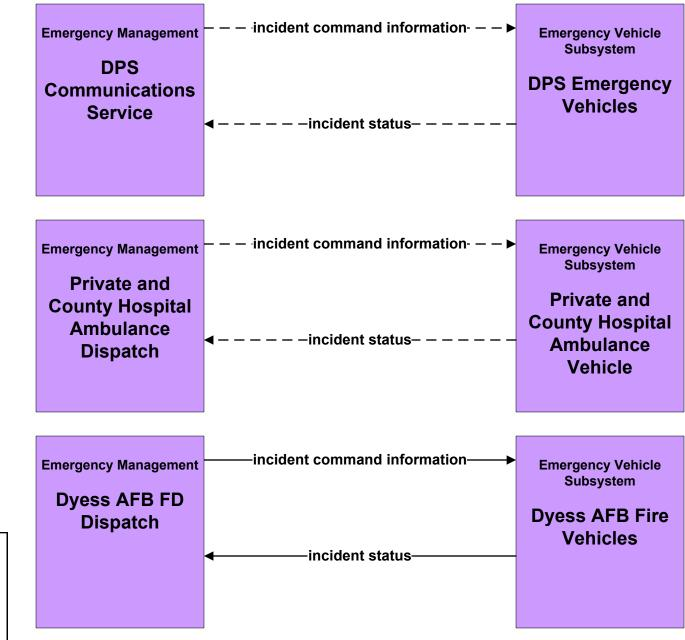



ATMS08 - Incident Management EM to EVS



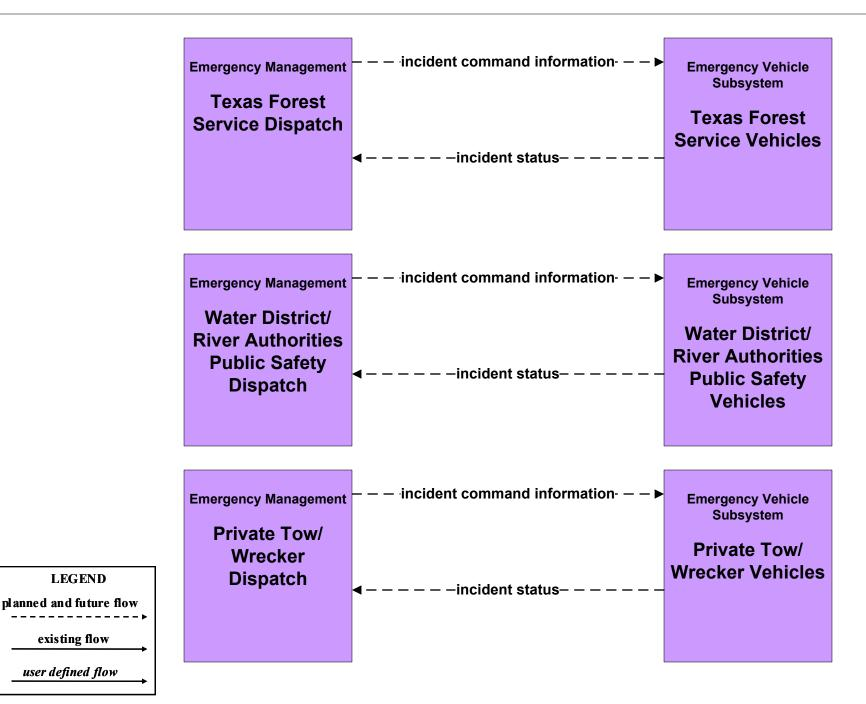


ATMS08 - Incident Management EM to EVS





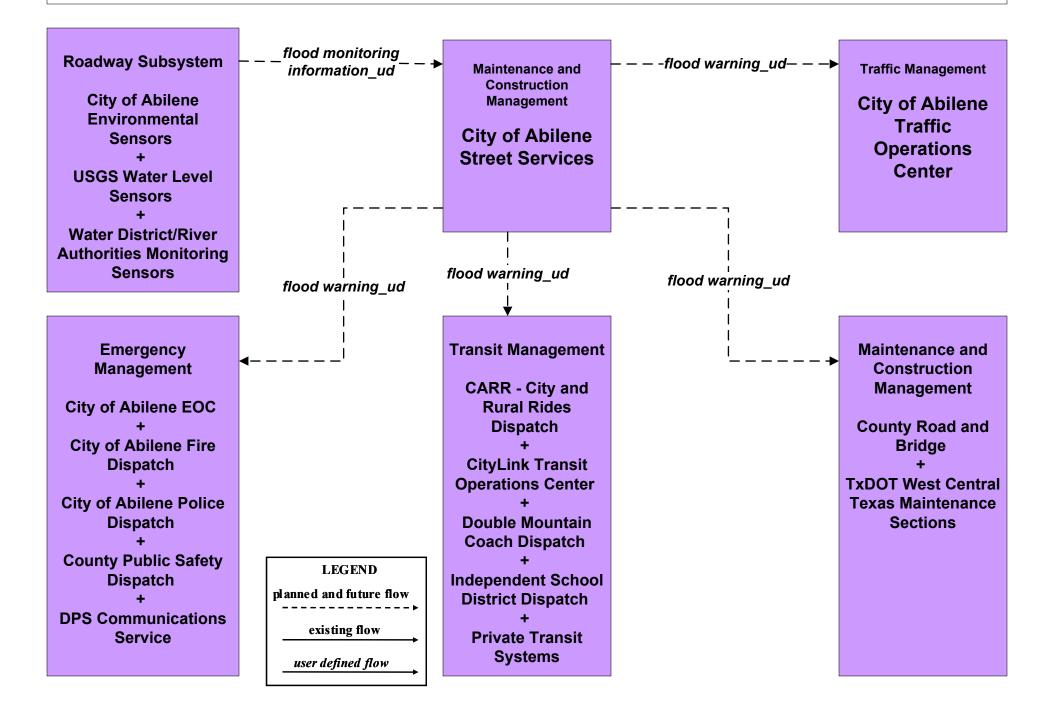
ATMS08 - Incident Management EM to EVS



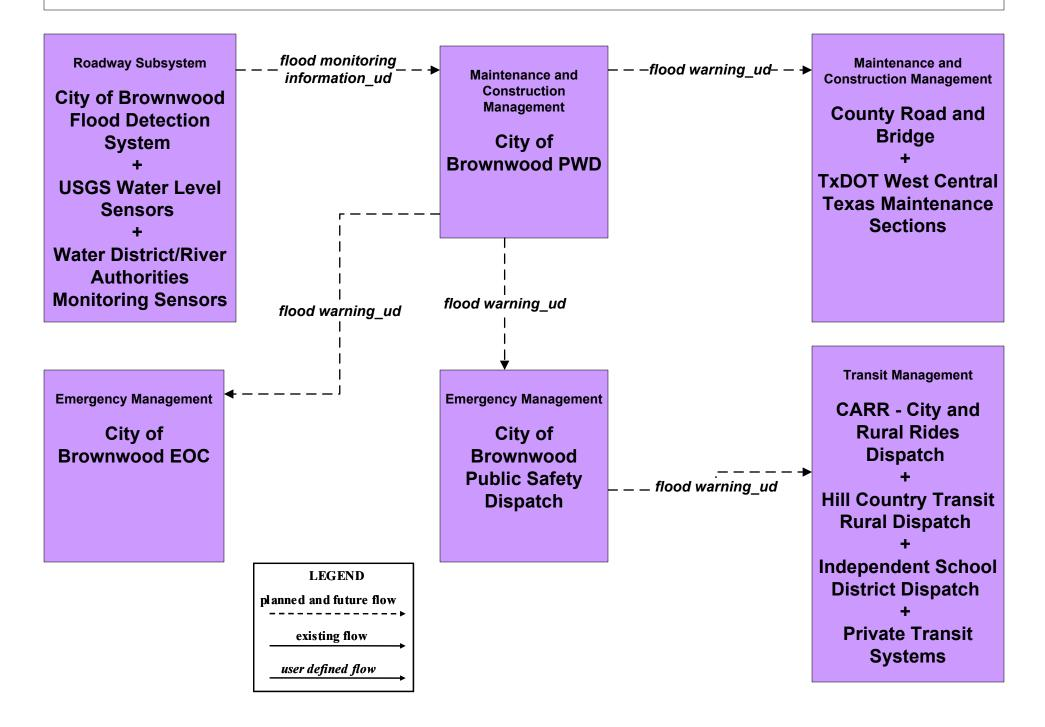
LEGEND

existing flow

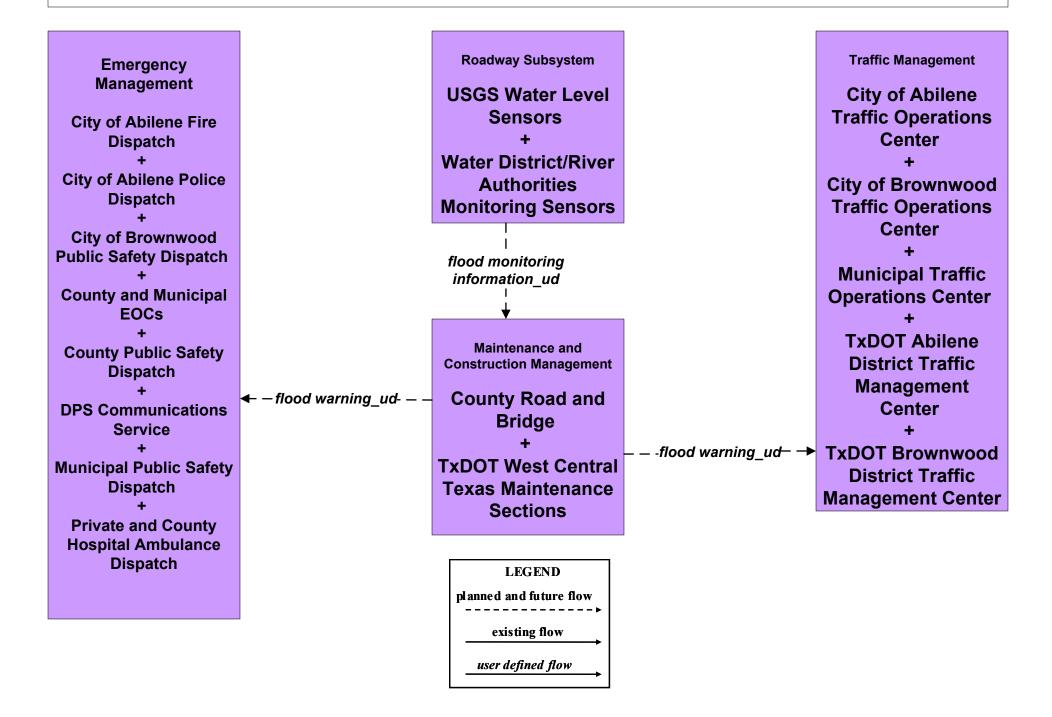
ATMS08 - Incident Management Flood Monitoring - City of Abilene



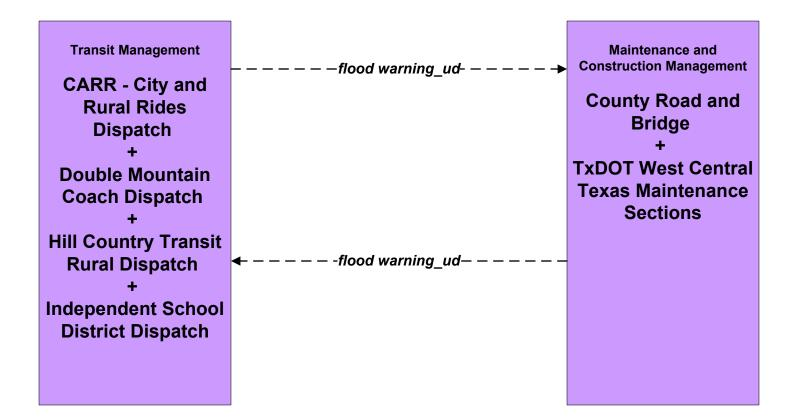
ATMS08 - Incident Management Flood Monitoring - City of Brownwood

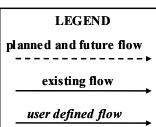


ATMS08 - Incident Management Flood Monitoring - County Road and Bridge / TxDOT Maintenance Section (MCM - TM/EM)

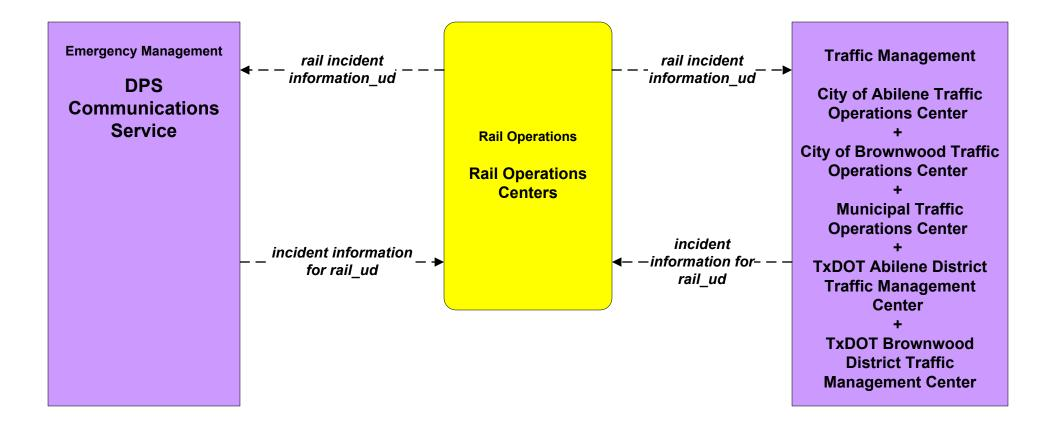


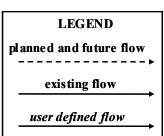
ATMS08 - Incident Management Flood Monitoring - County Road and Bridge / TxDOT Maintenance Section (MCM - TRM)



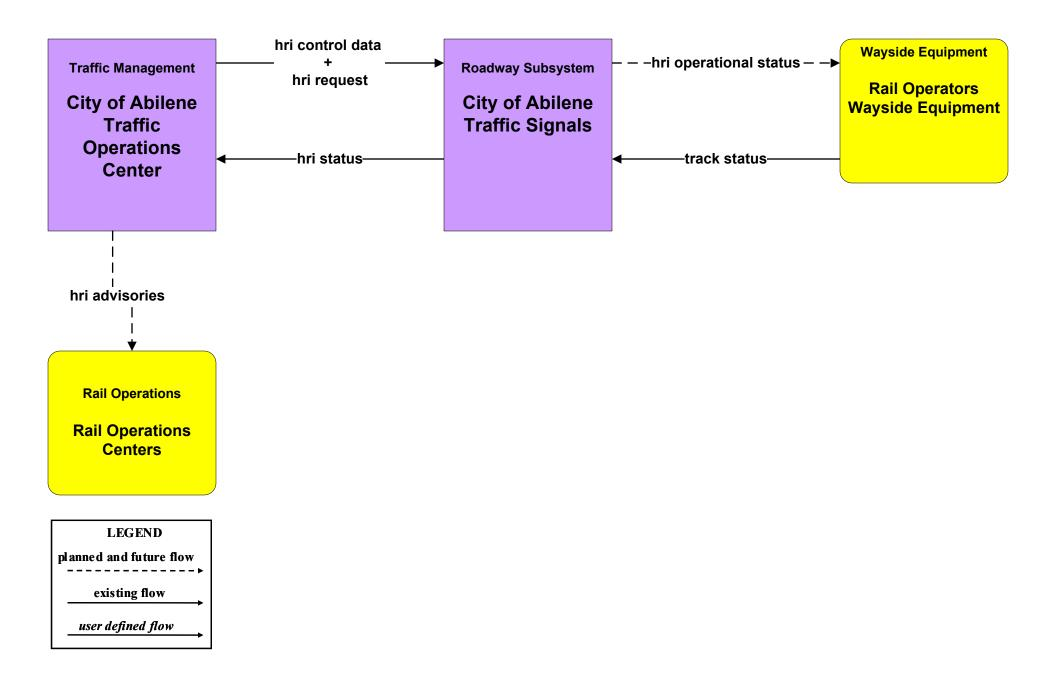


ATMS08 - Incident Management Rail Operations Coordination

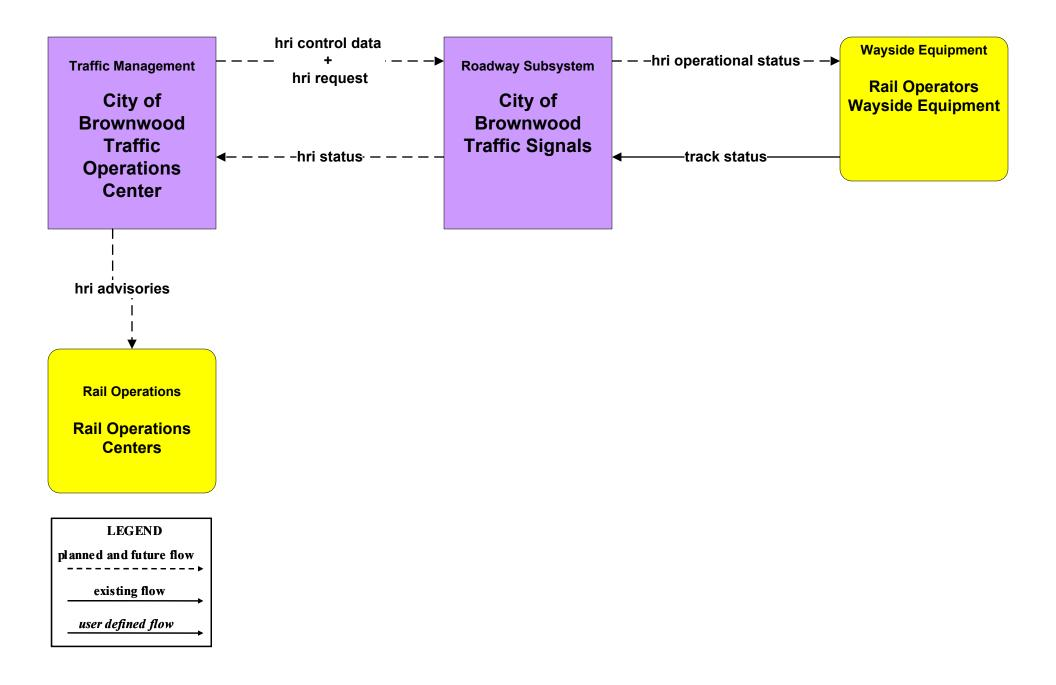




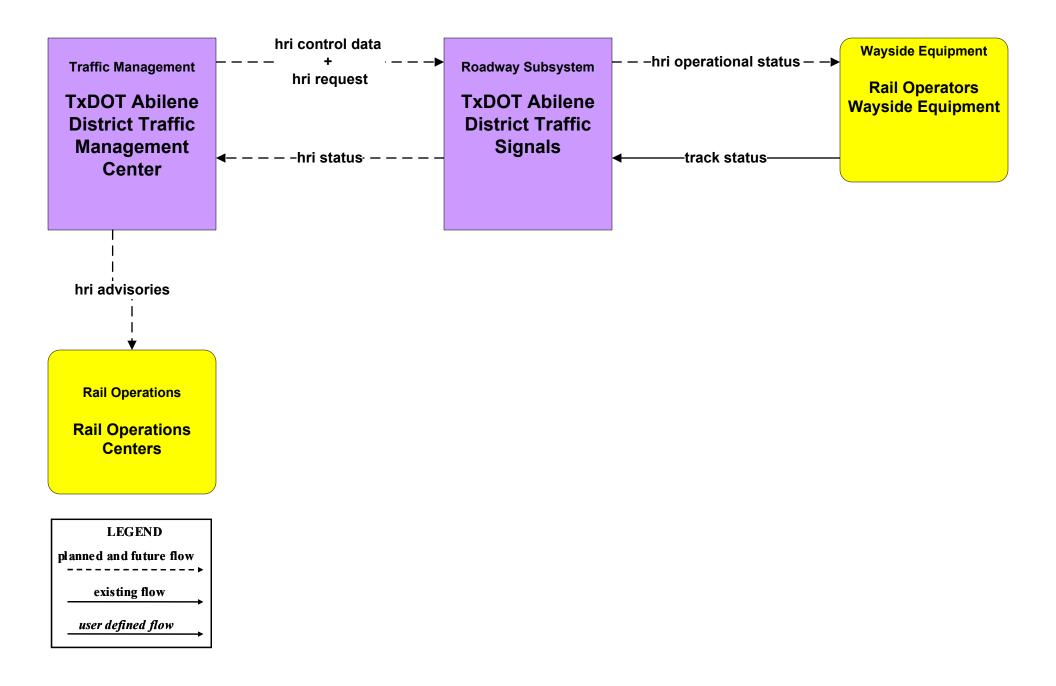
ATMS13 - Standard Railroad Crossing City of Abilene Traffic Operations Center



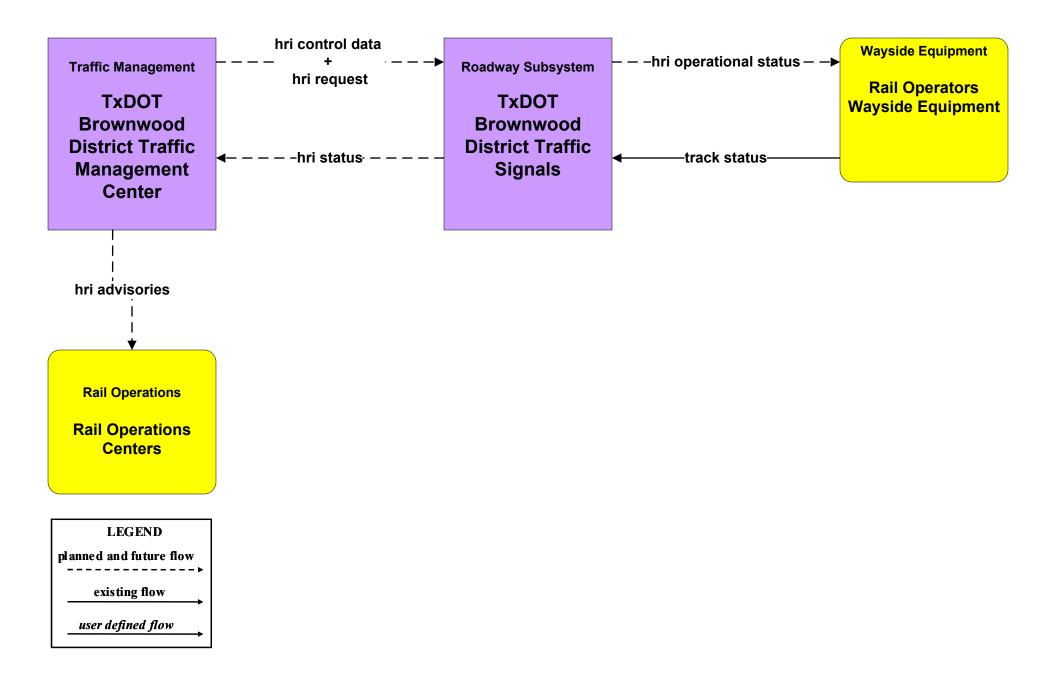
ATMS13 - Standard Railroad Crossing City of Brownwood Traffic Operations Center



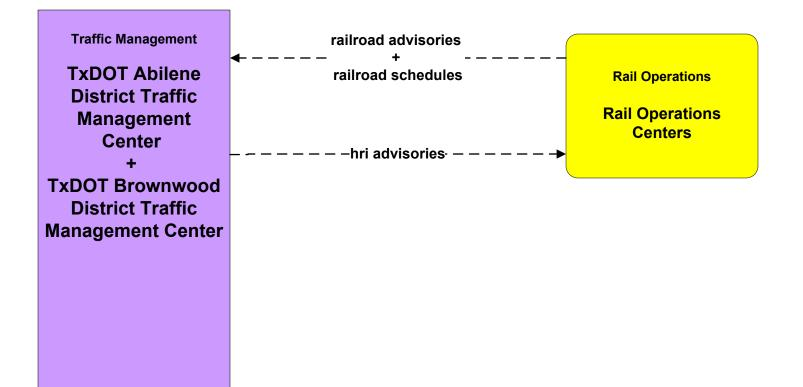
ATMS13 - Standard Railroad Crossing TxDOT Abilene District Traffic Management Center

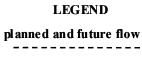


ATMS13 - Standard Railroad Crossing TxDOT Brownwood District Traffic Management Center



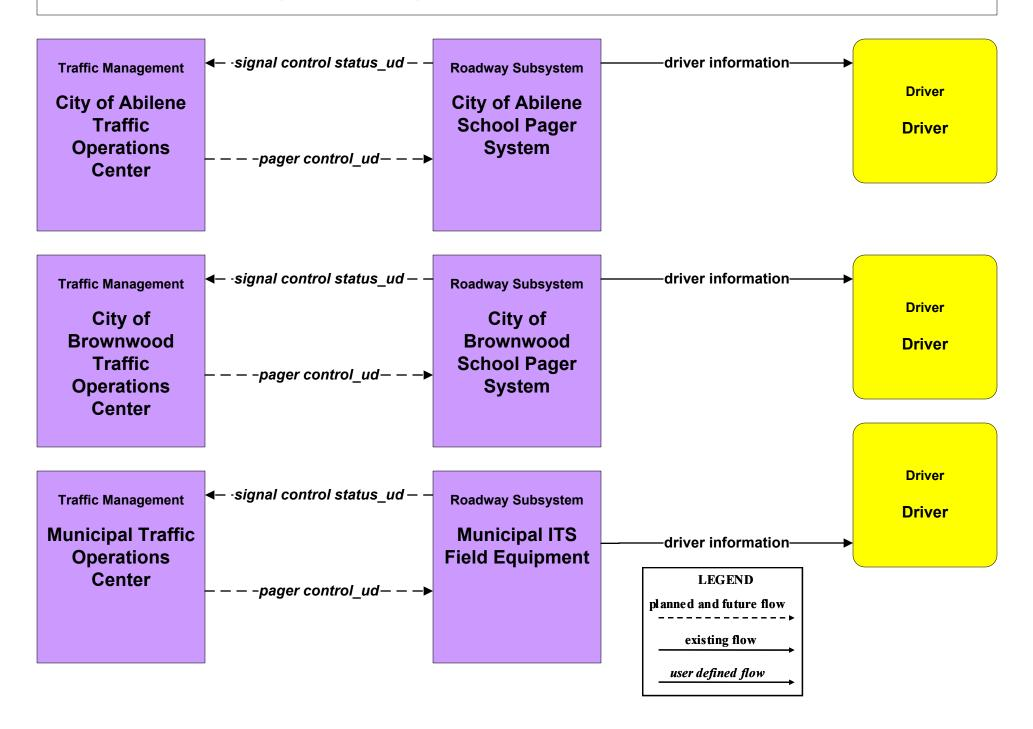
ATMS15 - Railroad Operations Coordination TxDOT Districts





existing flow

ATMS19 - Speed Control City of Abilene/City of Brownwood/Municipal School Zones



ATMS19 - Speed Control TxDOT District School Zones

