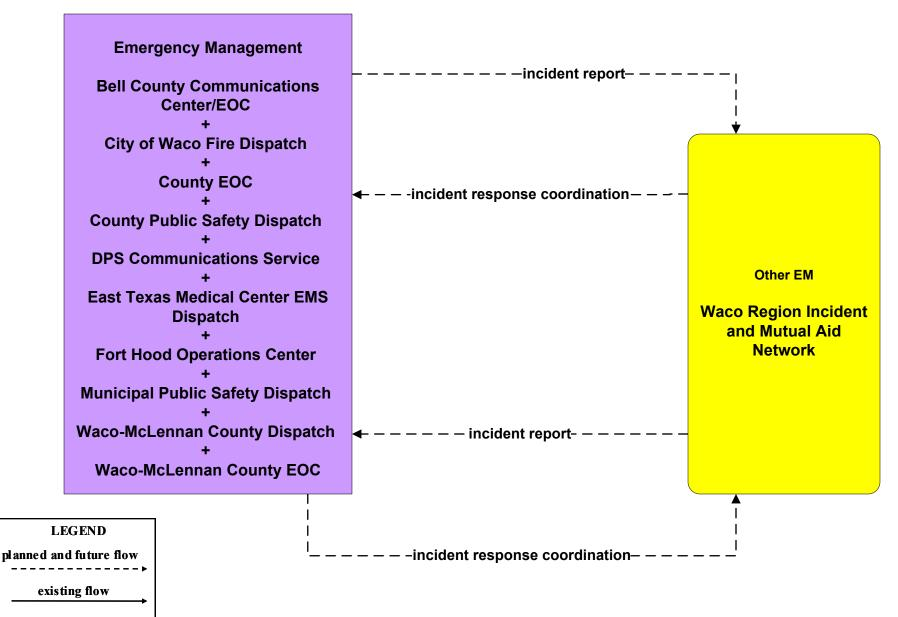
Waco Regional ITS Architecture

Customized Market Package Diagrams

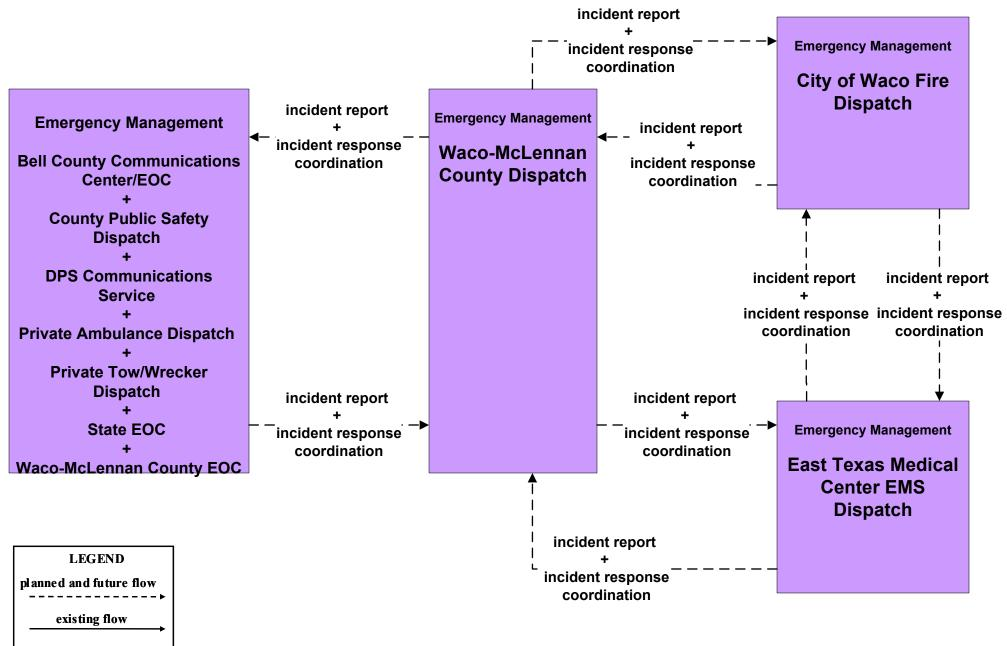
Emergency Management (EM)

EM1 - Emergency Response Coordination Waco Region Incident and Mutual Aid Network



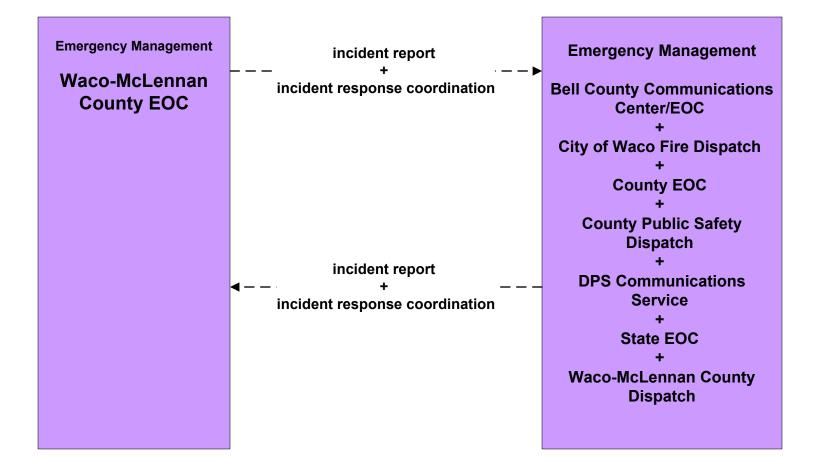
user defined flow

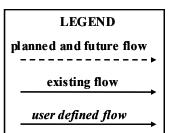
EM1 - Emergency Response Waco-McLennan County Dispatch



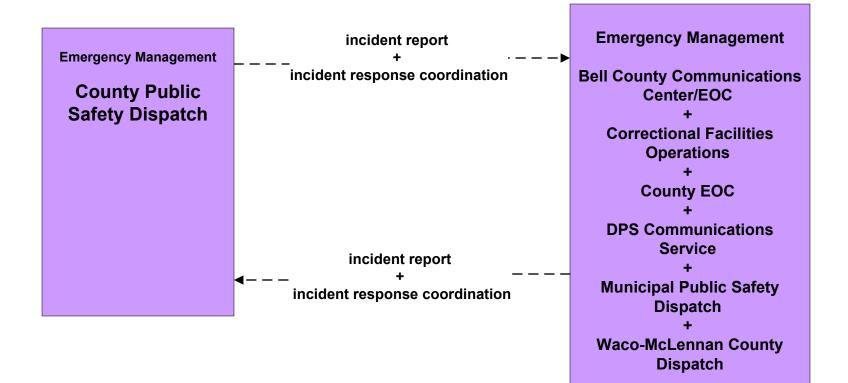
user defined flow

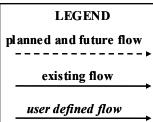
EM1 - Emergency Response City of Waco EOC

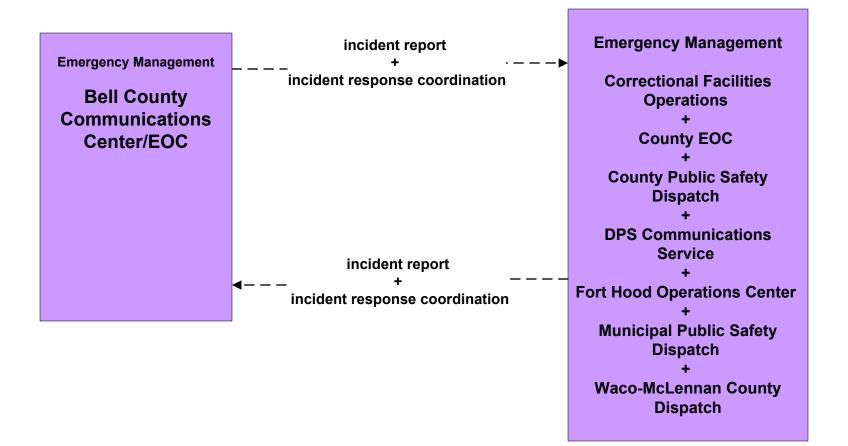


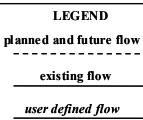


EM1 - Emergency Response County Public Safety

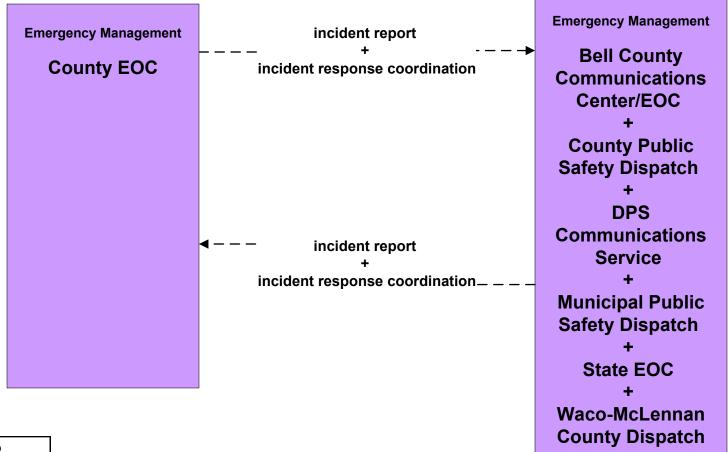


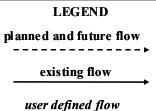




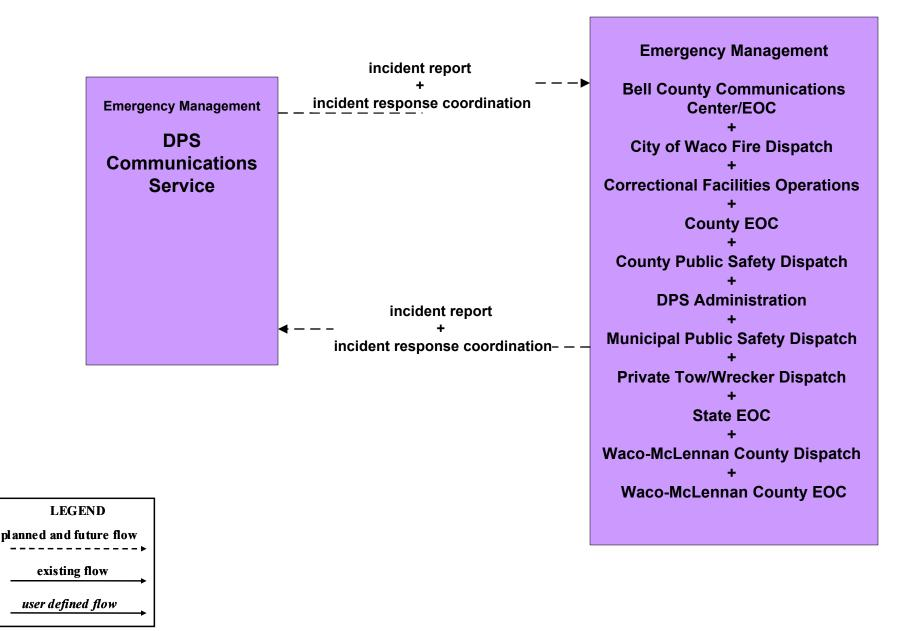


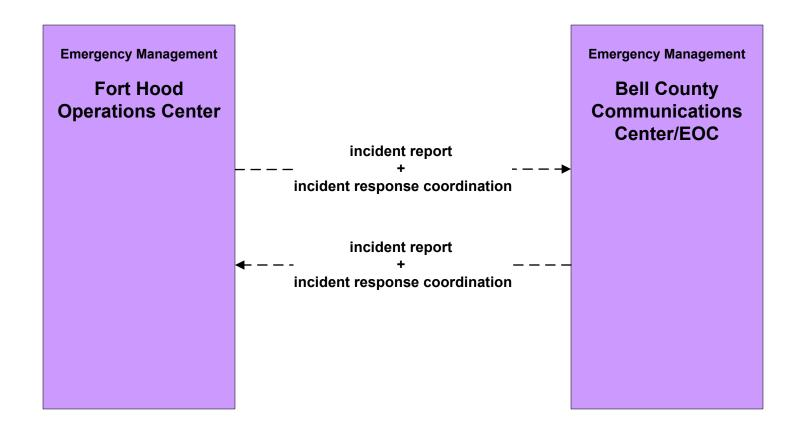
EM1 - Emergency Response County EOC

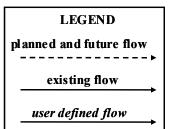




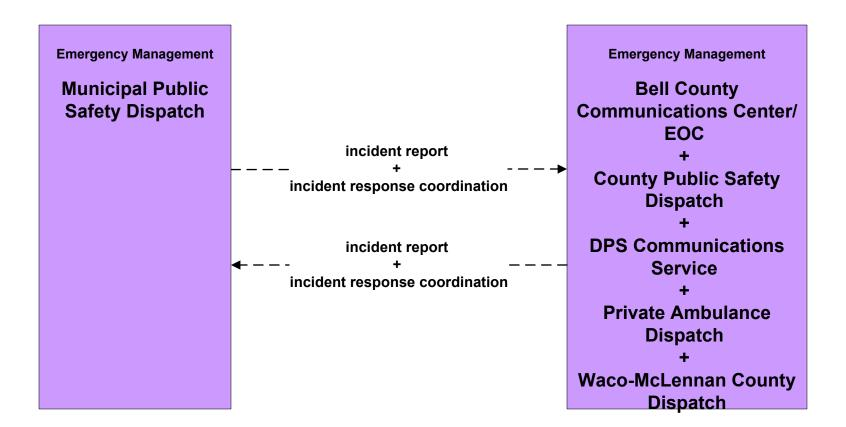
EM1 - Emergency Response DPS

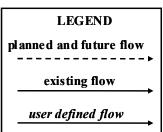


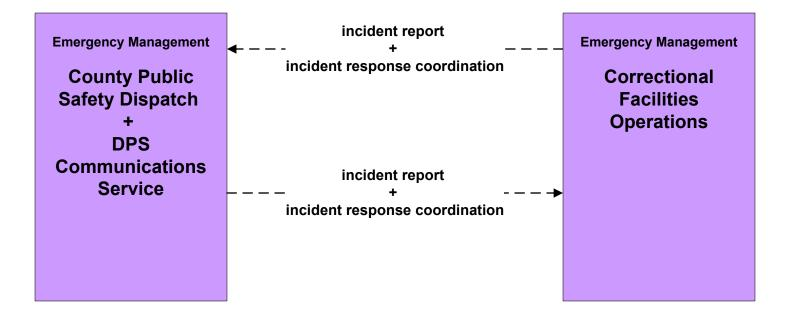


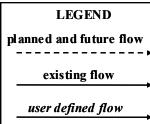


EM1 - Emergency Response Municipal Public Safety

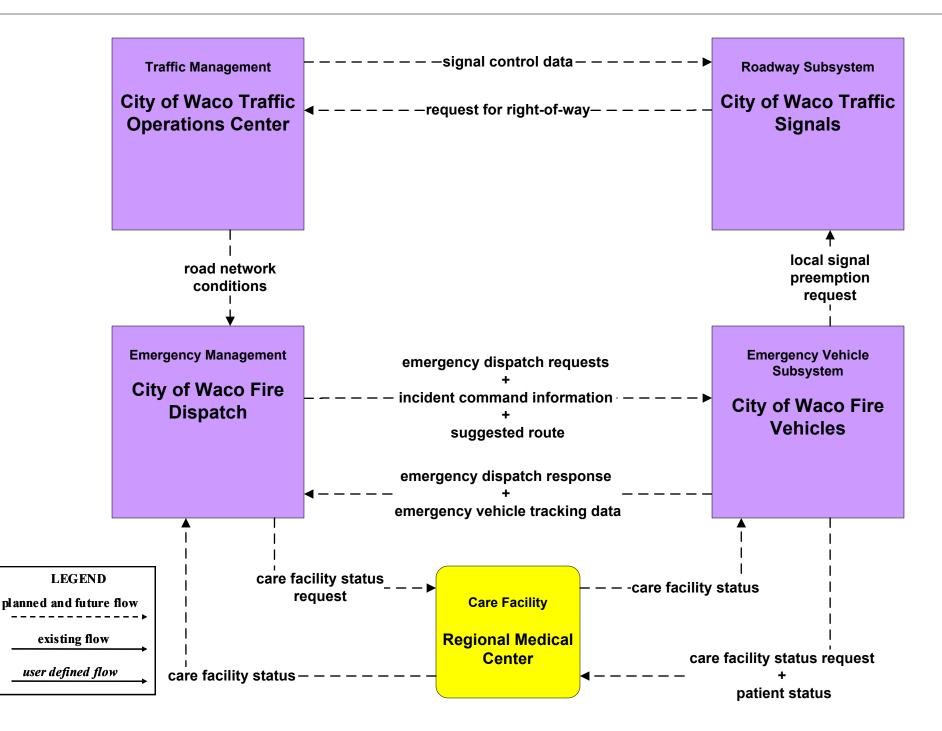




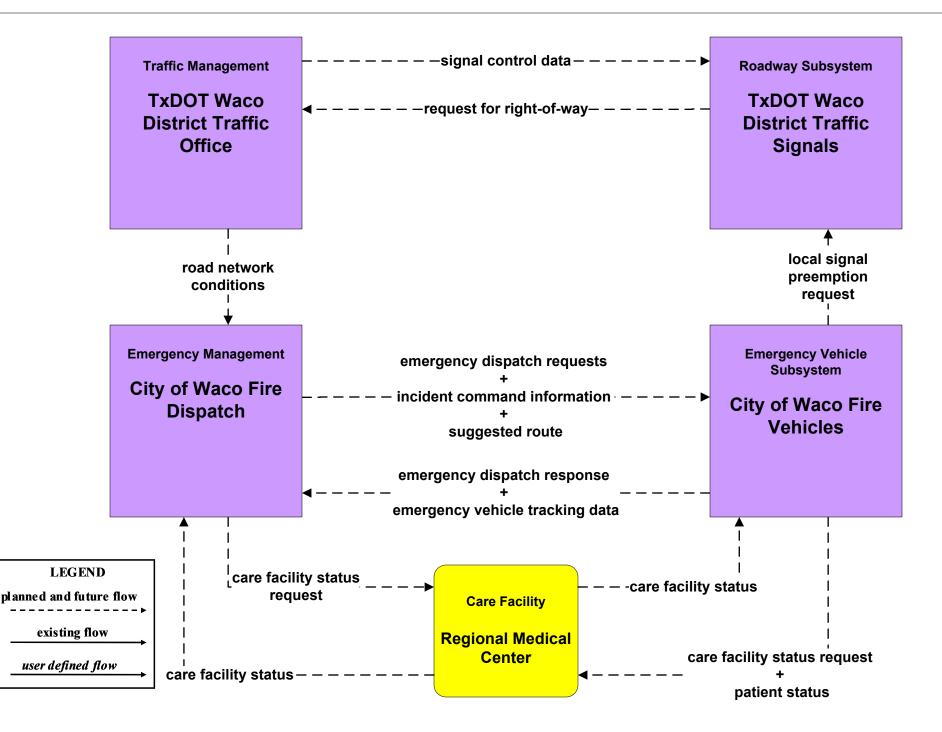




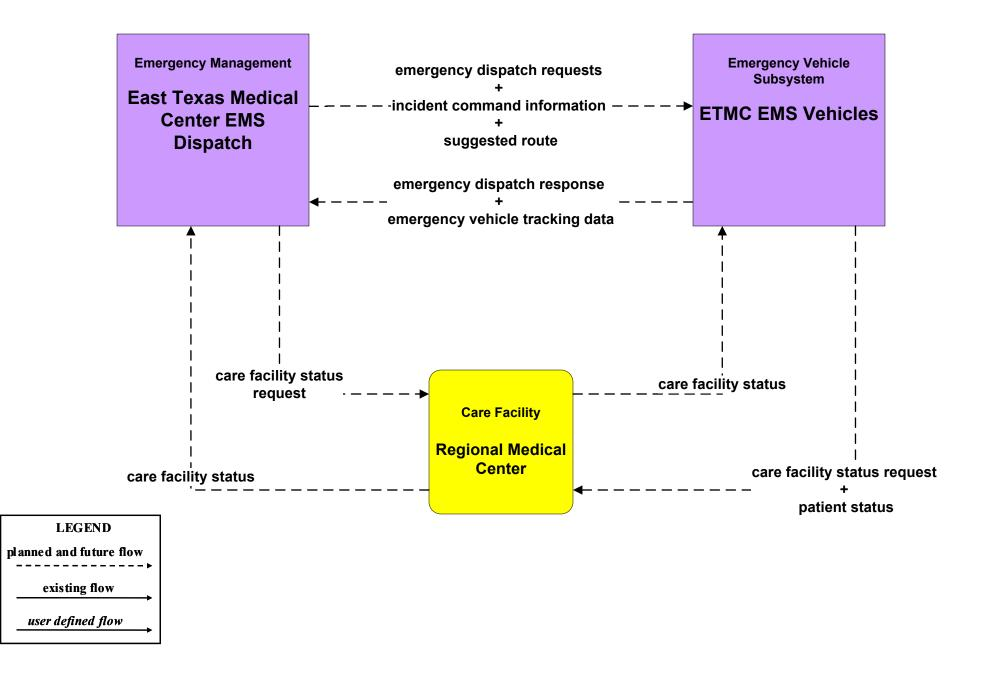
EM2 - Emergency Vehicle Routing City of Waco Fire Vehicles

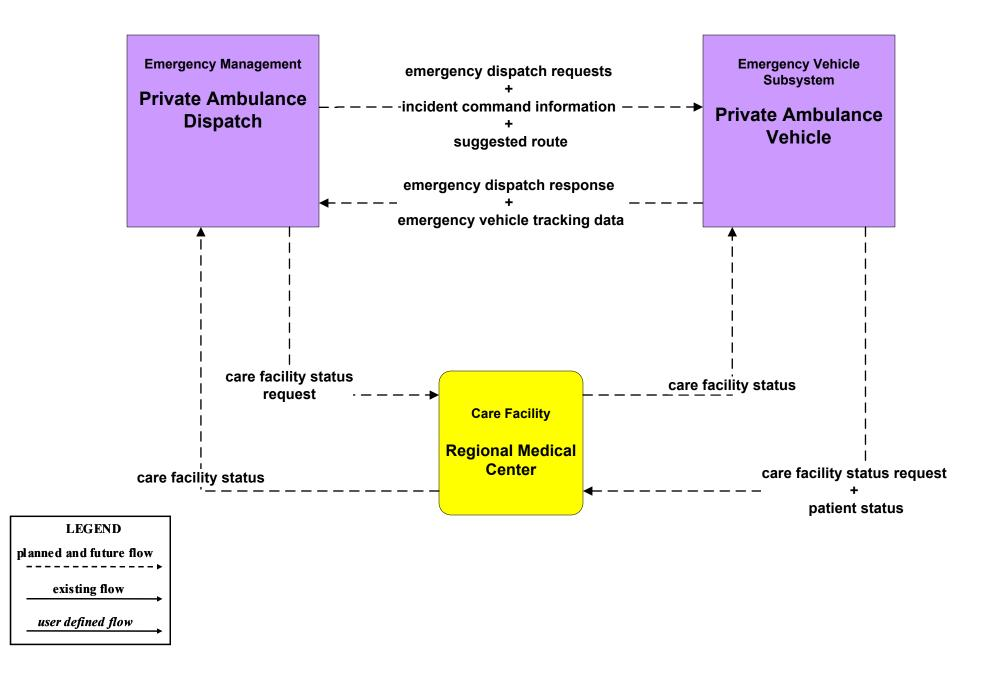


EM2 - Emergency Vehicle Routing TxDOT Waco District

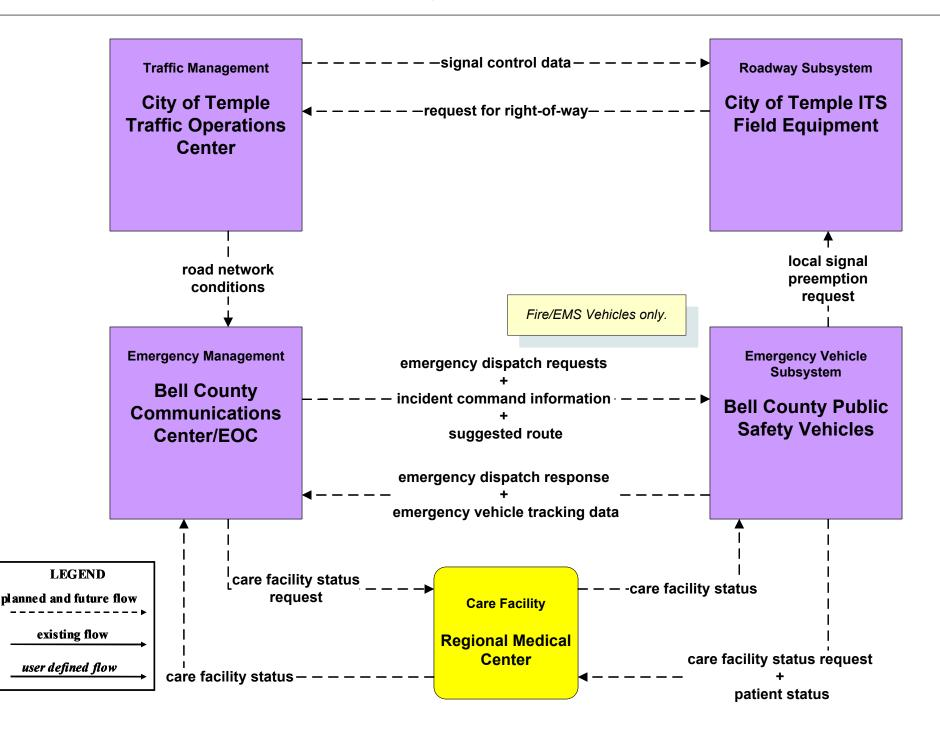


EM2 - Emergency Vehicle Routing City of Waco EMS Vehicles

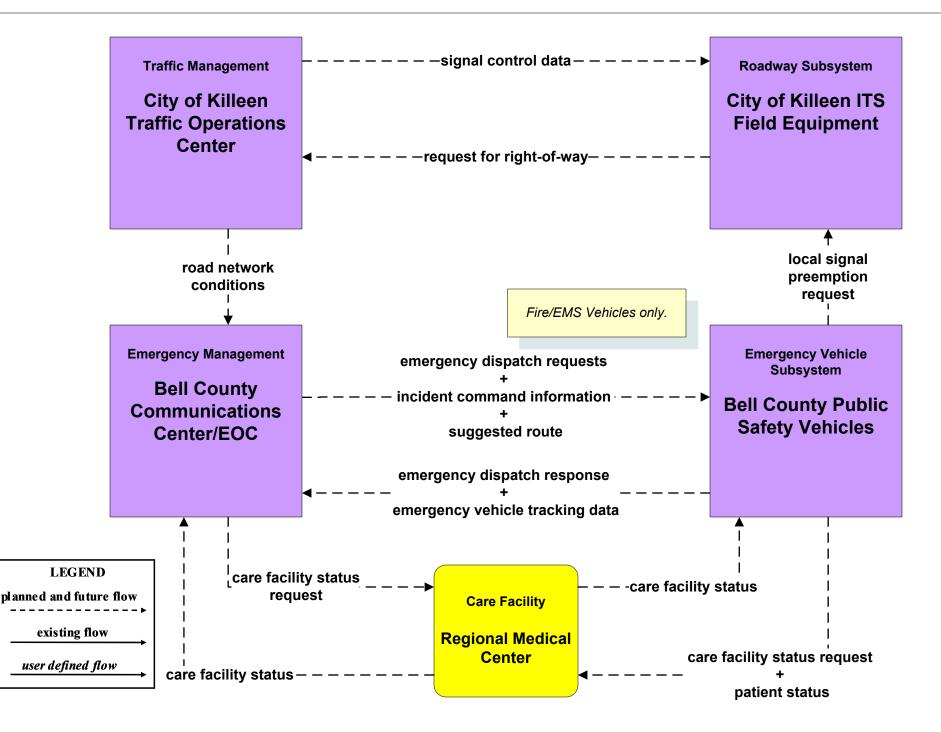




EM2 - Emergency Vehicle Routing City of Temple



EM2 - Emergency Vehicle Routing City of Killeen



EM2 - Emergency Vehicle Routing Municipal Traffic Operations Center

