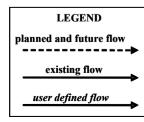
Tyler Regional ITS Architecture

Customized Market Package Diagrams

Advanced Public Transportation Systems (APTS)

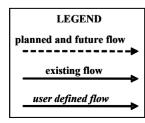
APTS1 - Transit Vehicle Tracking City of Tyler Transit





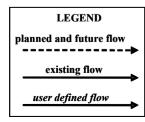
APTS1 - Transit Vehicle Tracking COLT



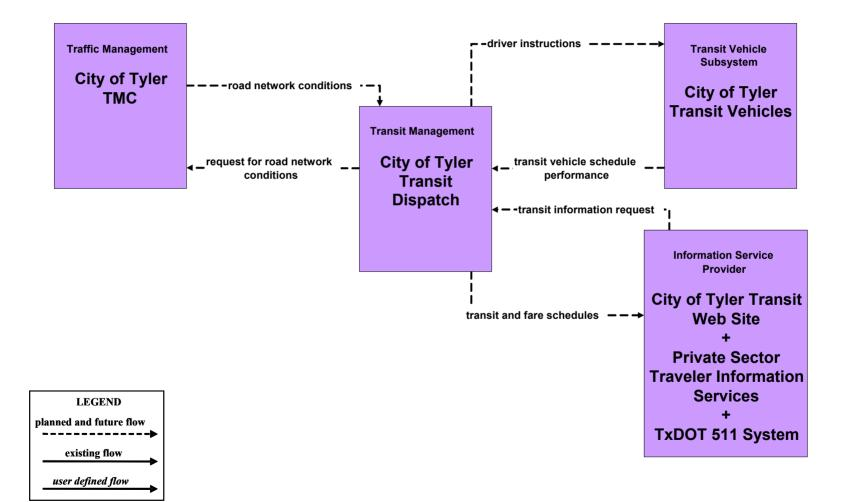


APTS1 - Transit Vehicle Tracking ETCOG Rural Transit

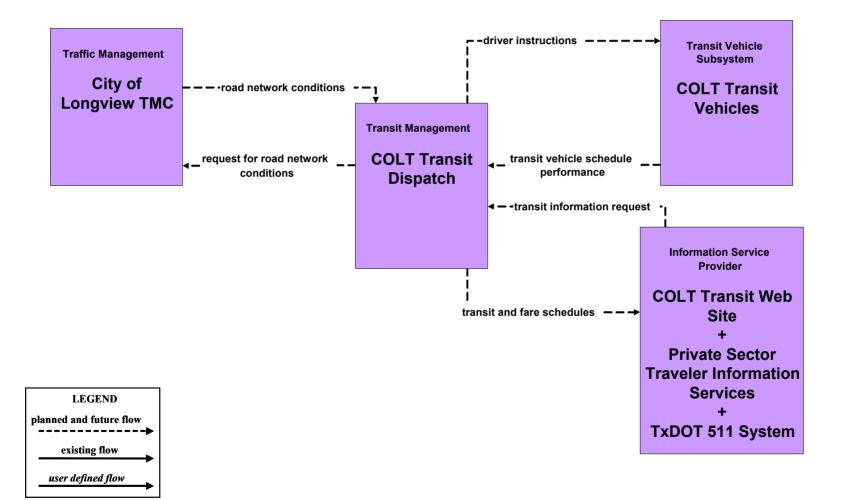




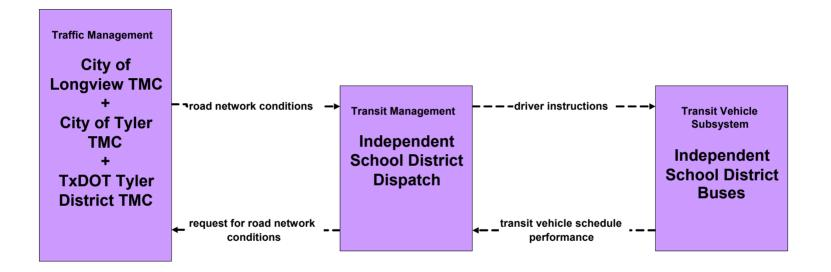
APTS2 - Transit Fixed-Route Operations City of Tyler Transit

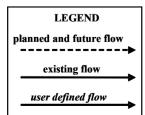


APTS2 - Transit Fixed-Route Operations City of Tyler Transit

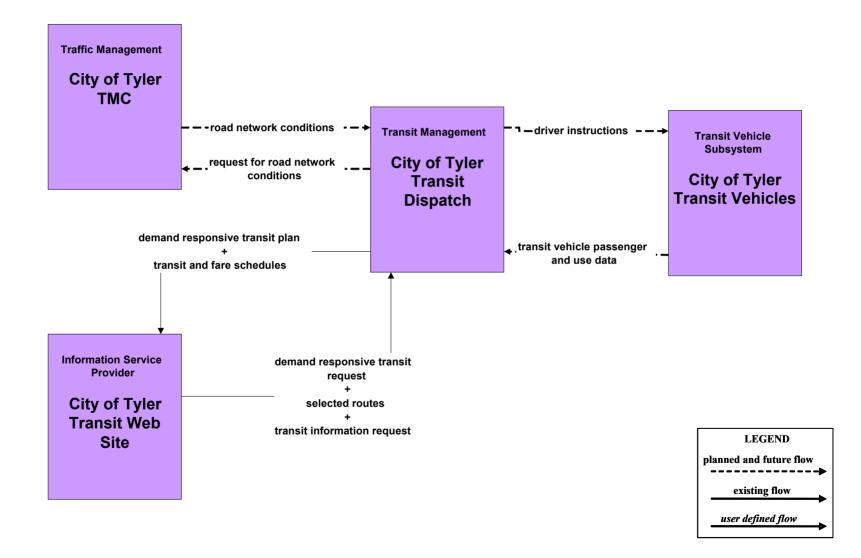


APTS2 - Transit Fixed-Route Operations Independent School Districts

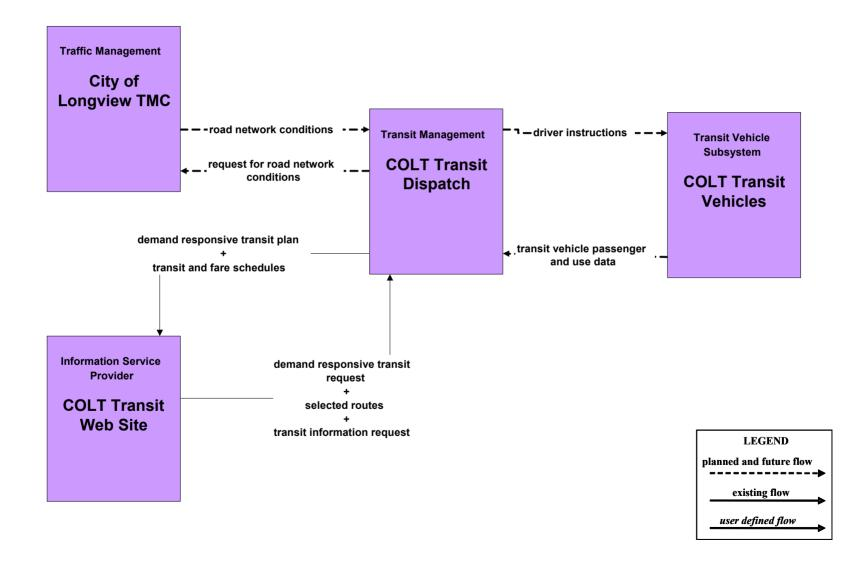




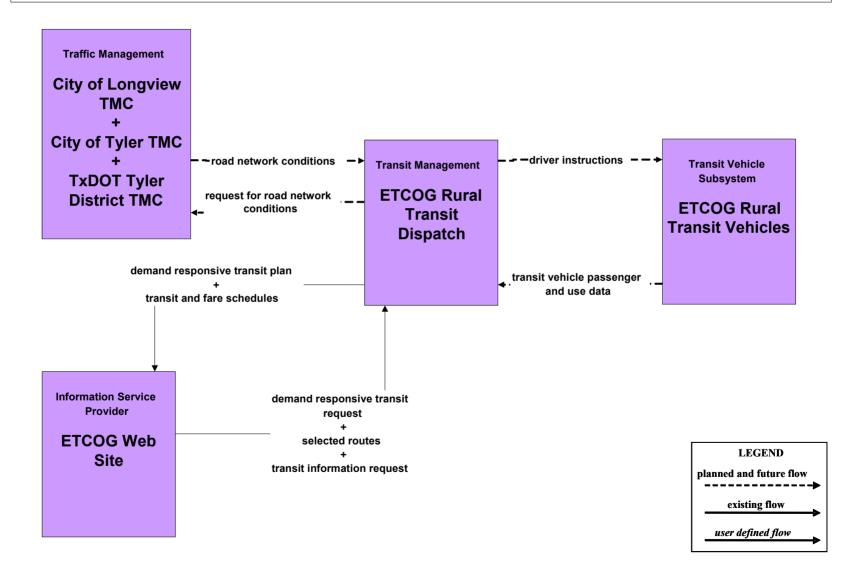
APTS3 - Demand Response Transit Operations City of Tyler Transit



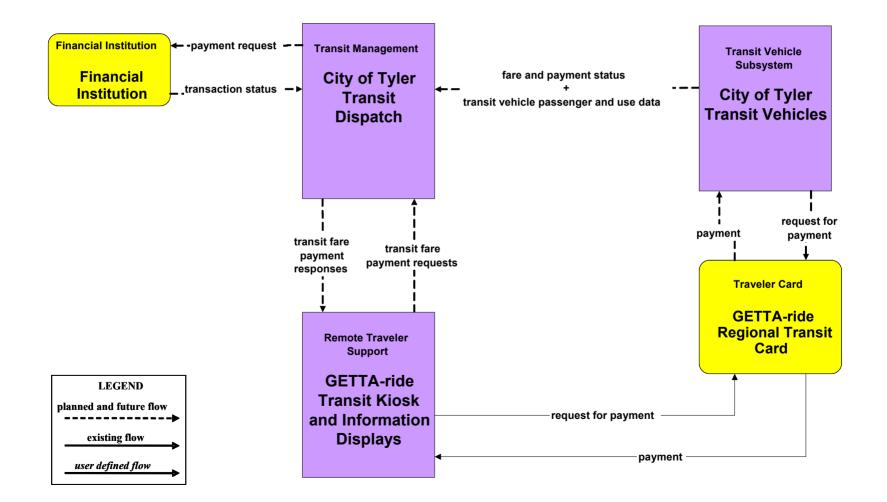
APTS3 - Demand Response Transit Operations COLT



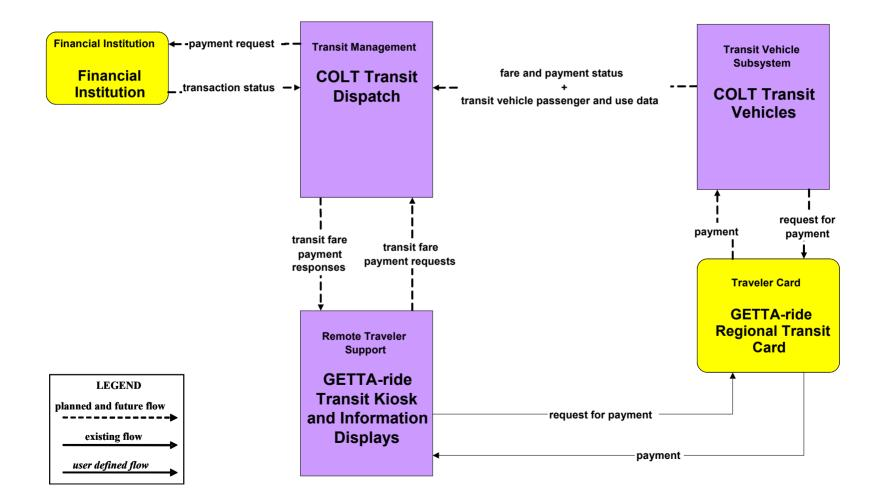
APTS3 - Demand Response Transit Operations ETCOG Rural Transit



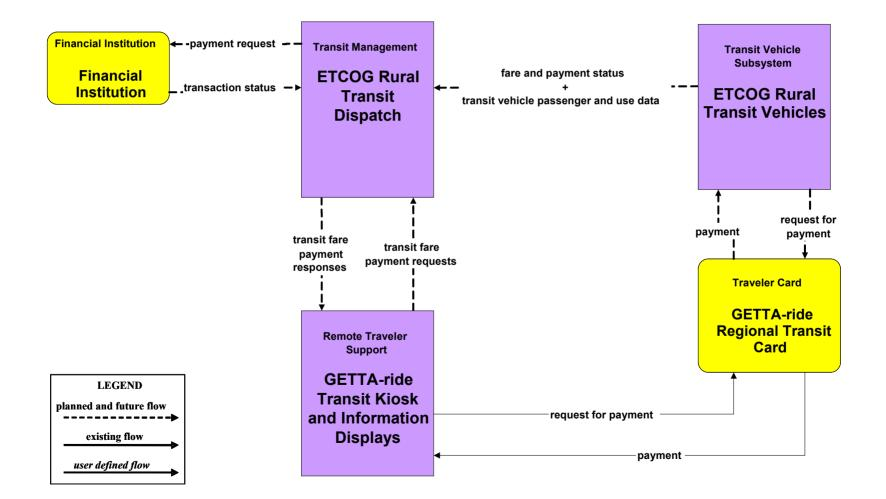
APTS4 - Transit Passenger and Fare Payment City of Tyler Transit



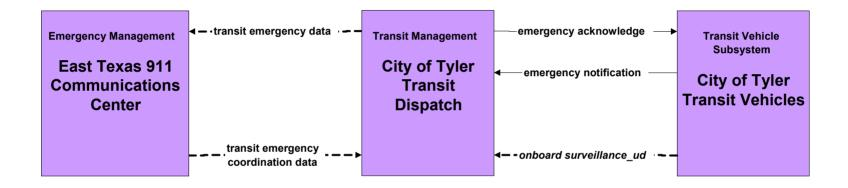
APTS4 - Transit Passenger and Fare Payment COLT

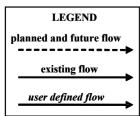


APTS4 - Transit Passenger and Fare Payment ETCOG Rural Transit

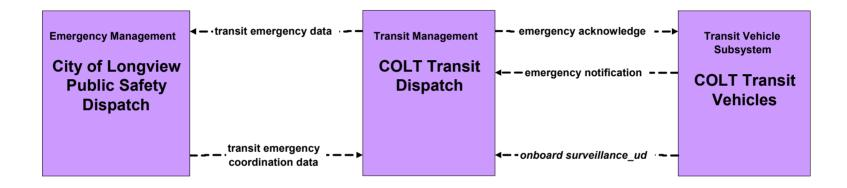


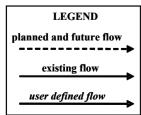
APTS5 - Transit Security City of Tyler Transit



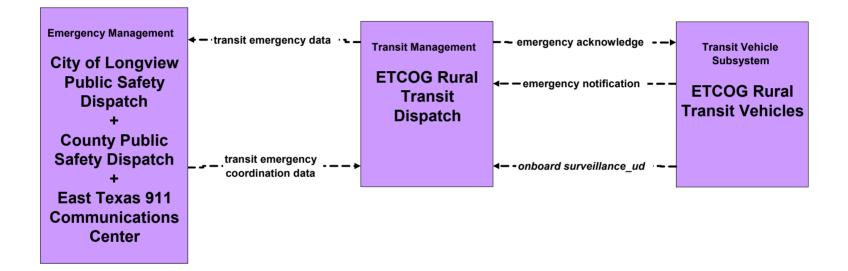


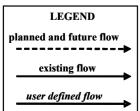
APTS5 - Transit Security COLT



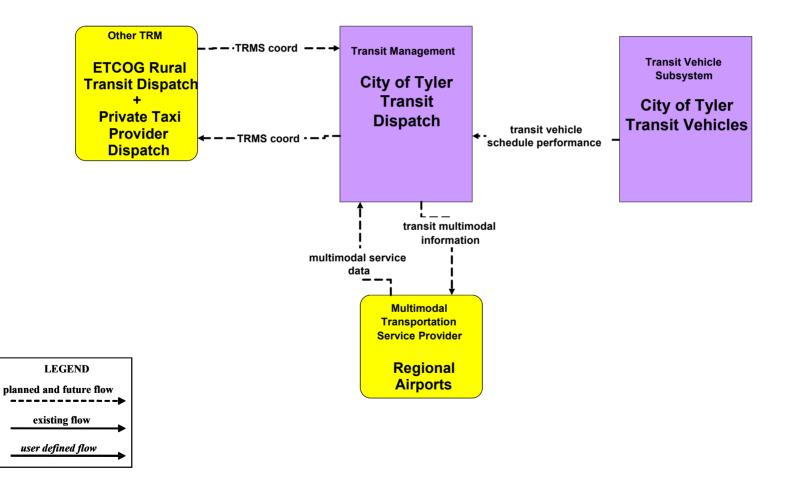


APTS5 - Transit Security ETCOG Rural Transit

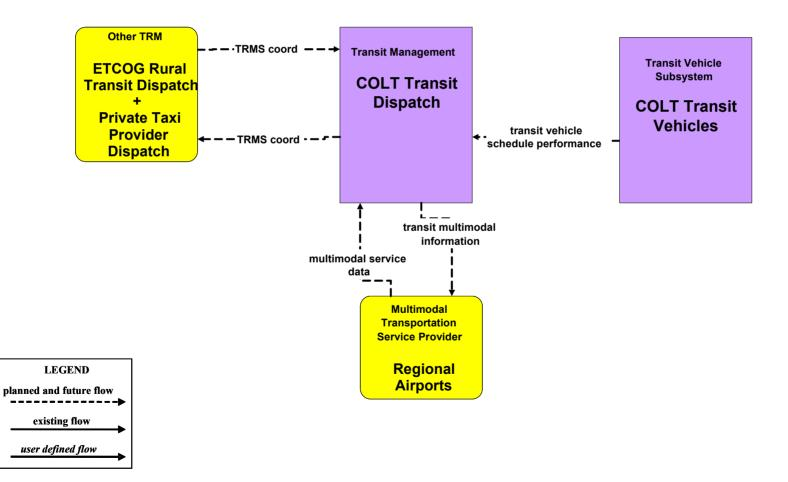




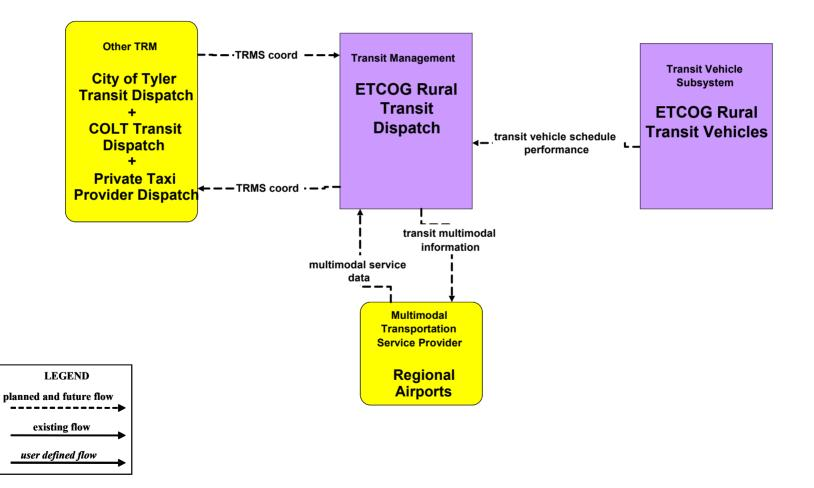
APTS7 - Multimodal Coordination City of Tyler Transit



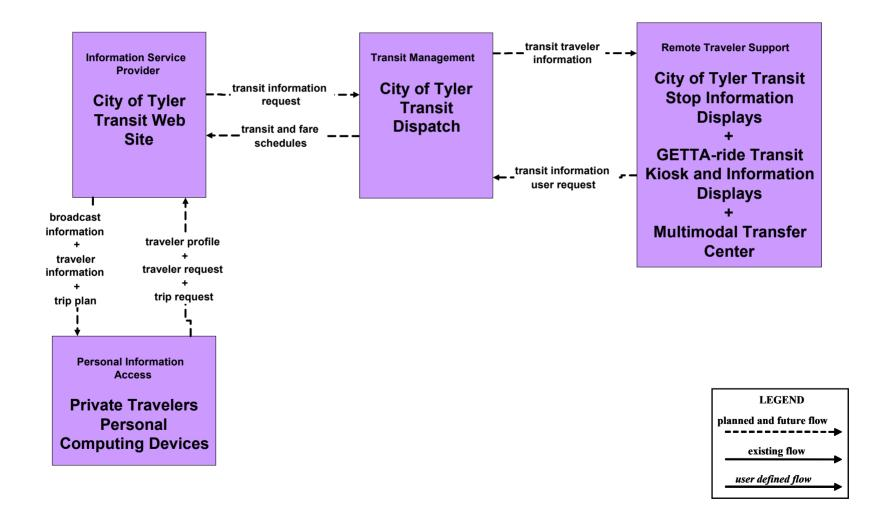
APTS7 - Multimodal Coordination COLT



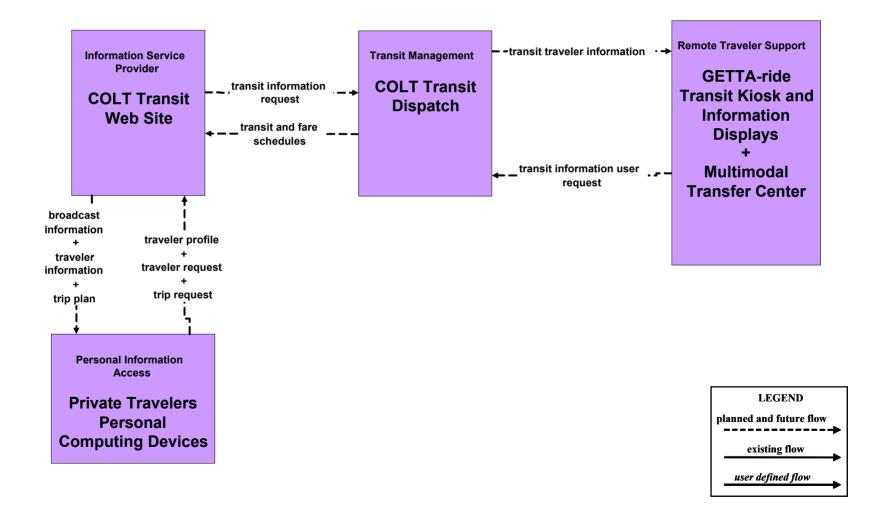
APTS7 - Multimodal Coordination ETCOG Rural Transit



APTS8 - Transit Traveler Information City of Tyler Transit



APTS8 - Transit Traveler Information City of Tyler Transit



APTS8 - Transit Traveler Information ETCOG Rural Transit

