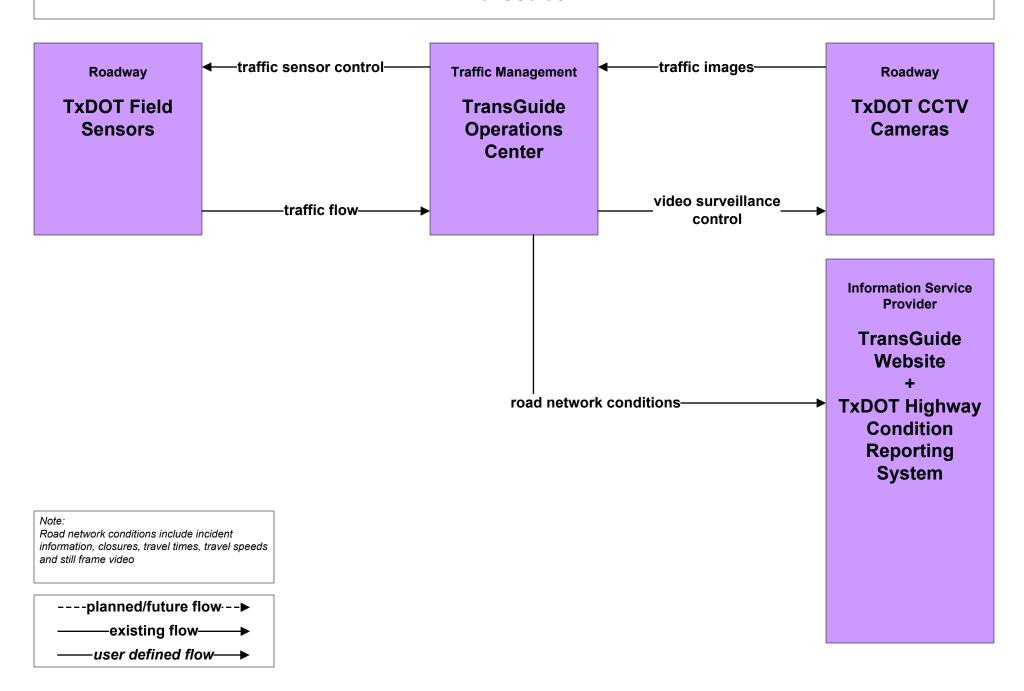
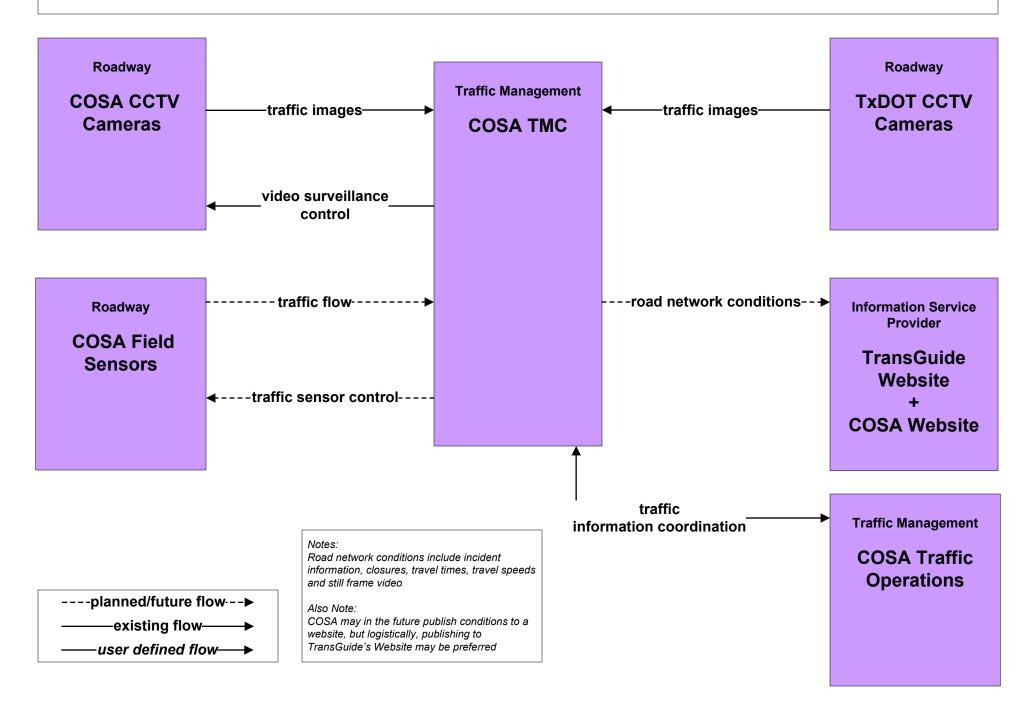
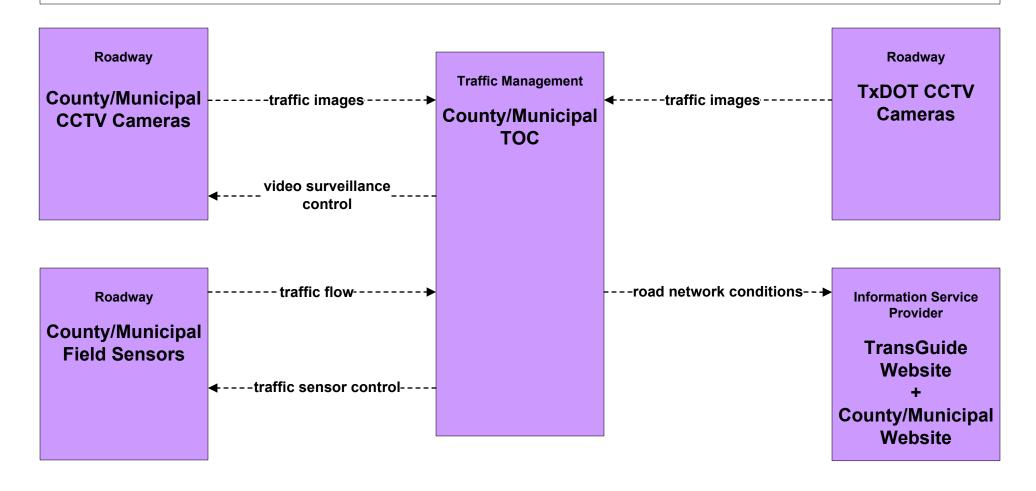
ATMS01-1 – Network Surveillance TransGuide

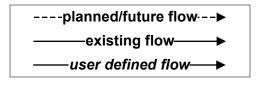


ATMS01-2 – Network Surveillance City of San Antonio TMC

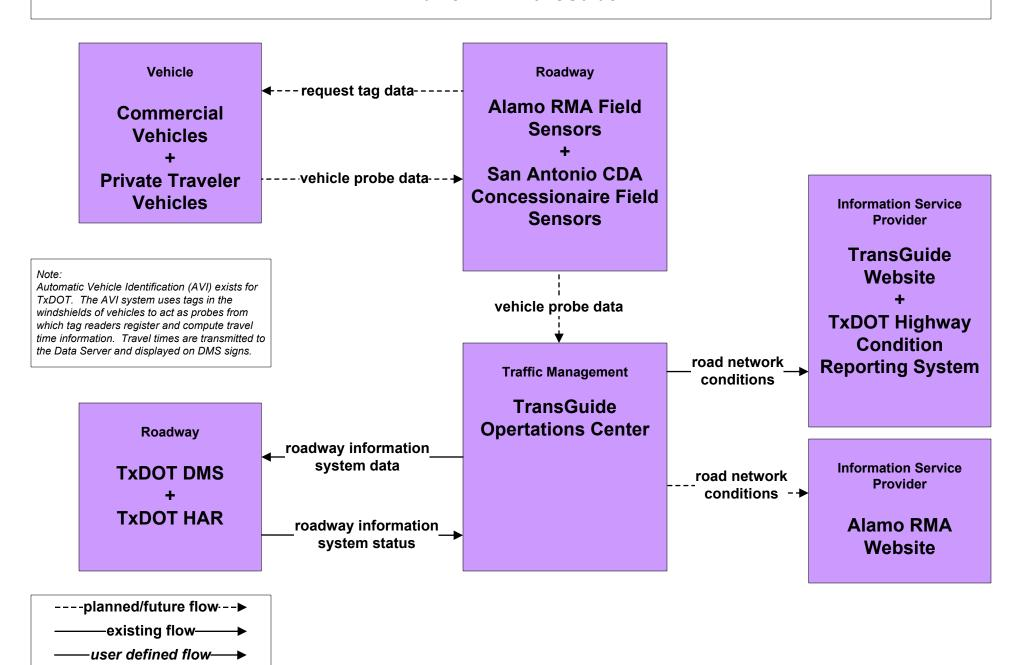


ATMS01-3 – Network Surveillance County/Municipal TOC

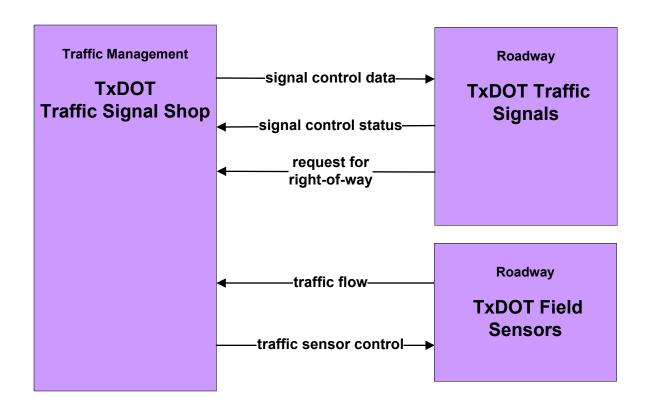


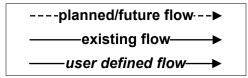


ATMS02-1 – Probe Surveillance Alamo RMA/TransGuide

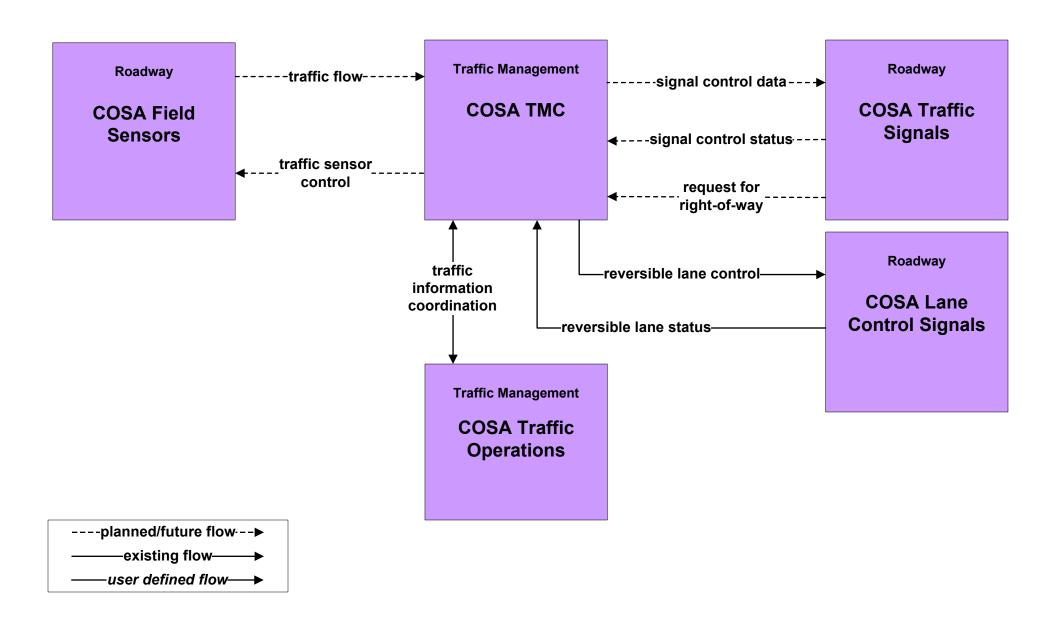


ATMS03-1 – Surface Street Control TxDOT San Antonio District

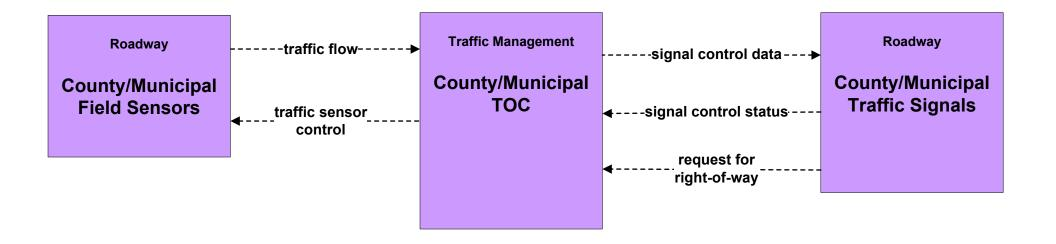


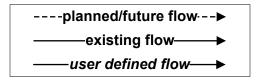


ATMS03-2 – Surface Street Control City of San Antonio

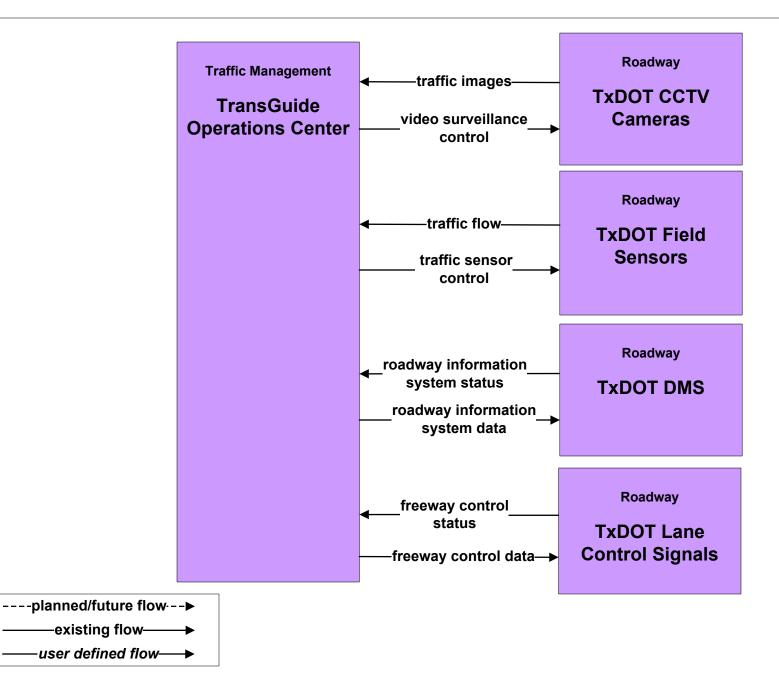


ATMS03-3 – Surface Street Control County/Municipal

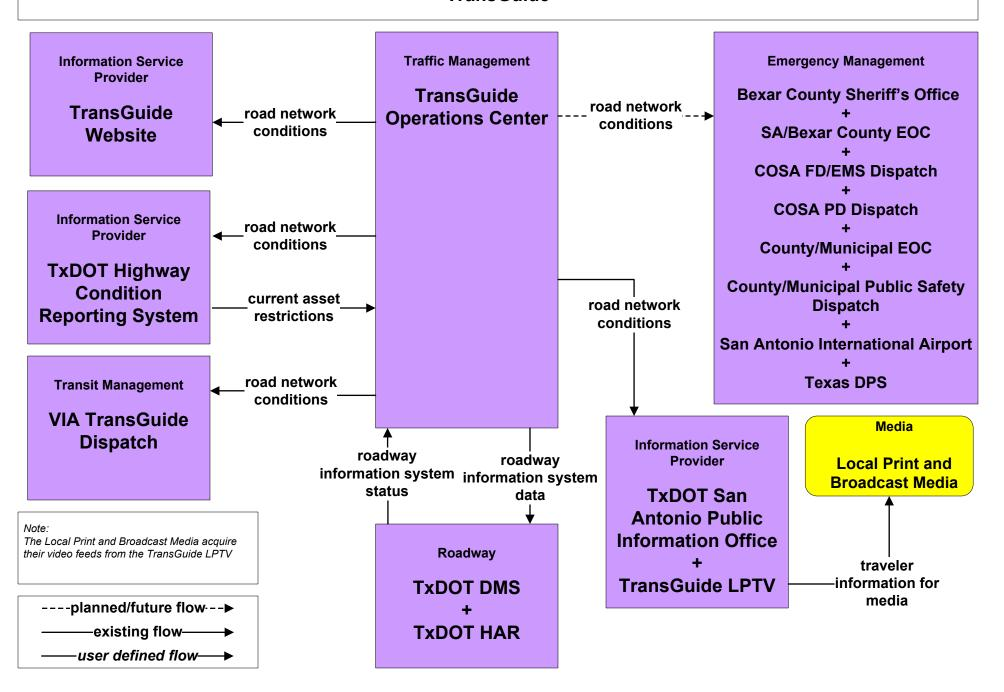




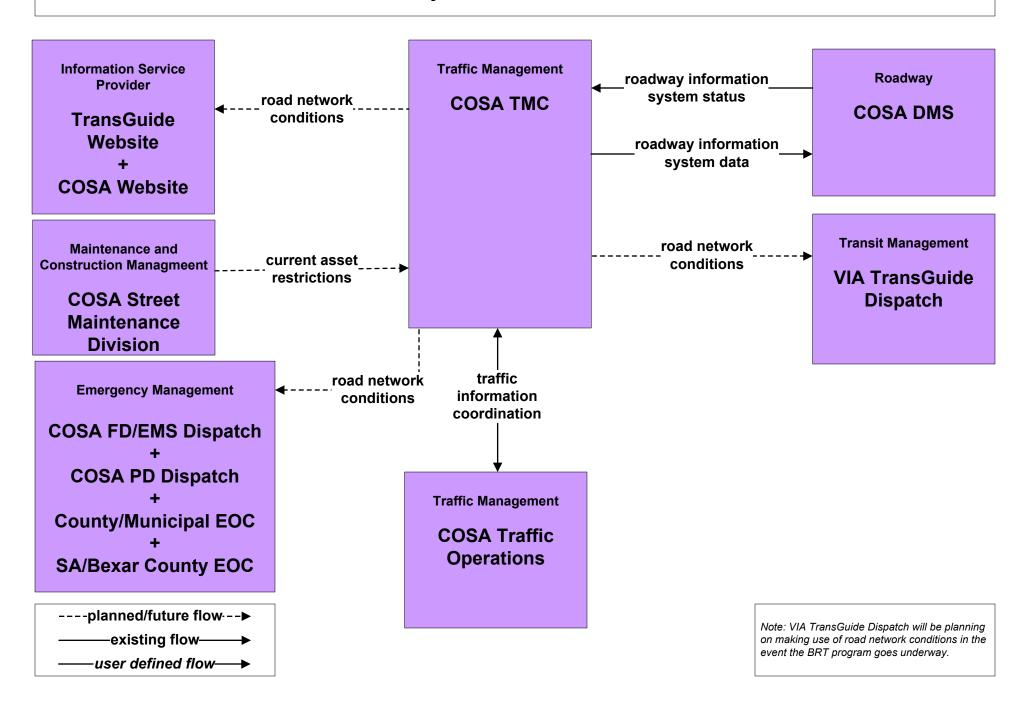
ATMS04-1 – Freeway Control TransGuide



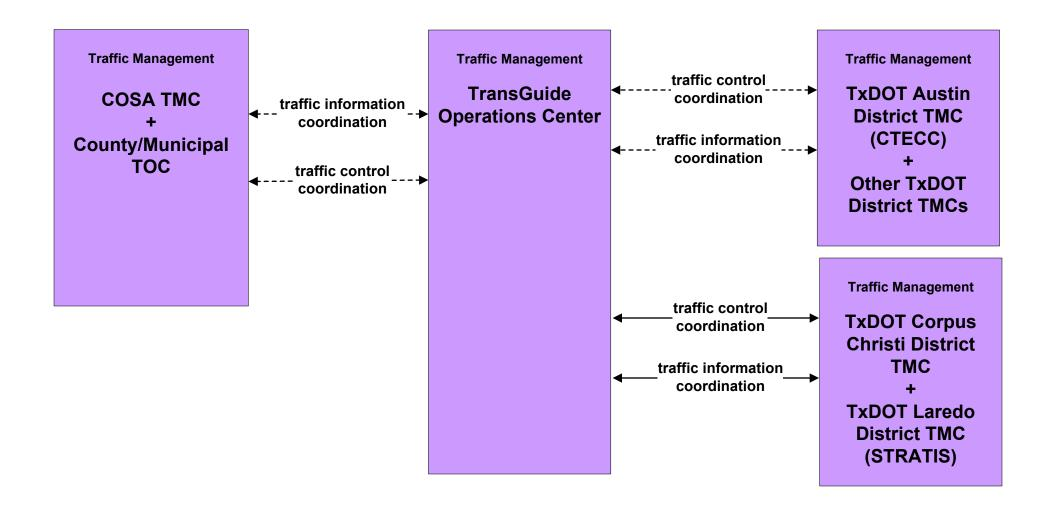
ATMS06-1 – Traffic Information Dissemination TransGuide

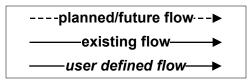


ATMS06-2 – Traffic Information Dissemination City of San Antonio TMC



ATMS07-1 – Regional Traffic Control TransGuide

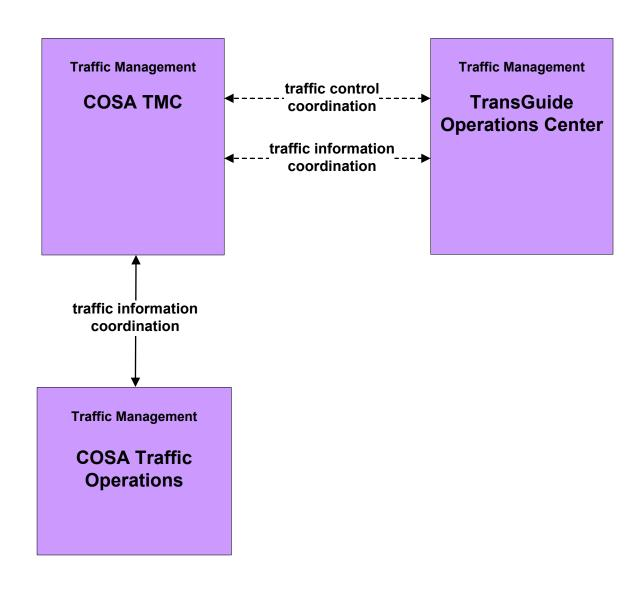




Note

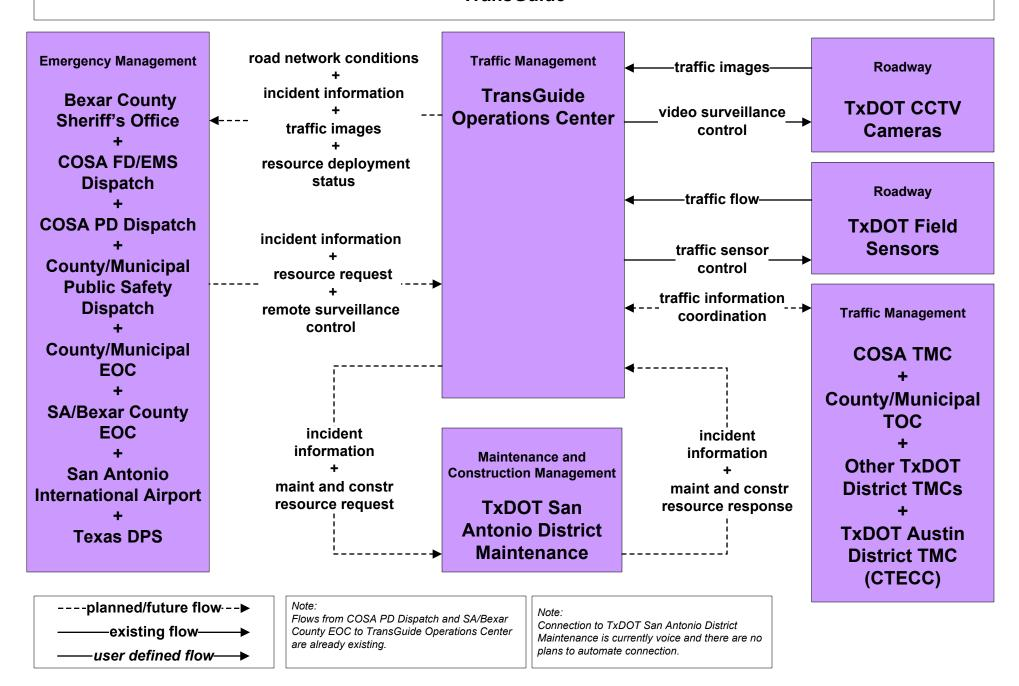
TransGuide is currently doing after hours control of TxDOT Corpus Christi DMS and TxDOT Laredo DMS for AMBER Alerts.

ATMS07-2 – Regional Traffic Control City of San Antonio TMC

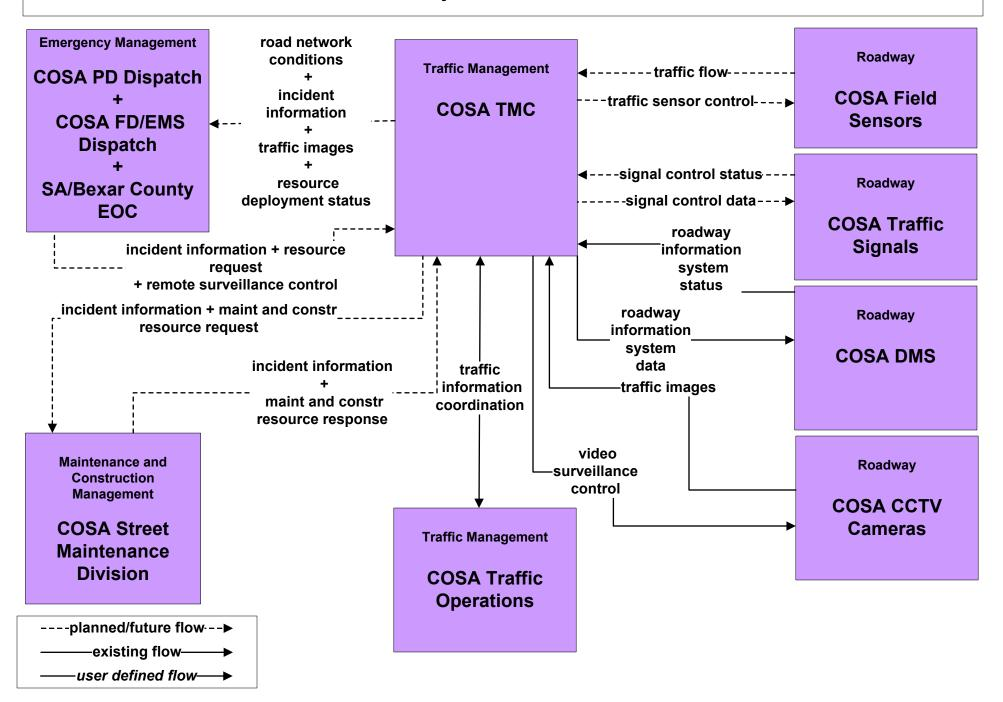


----planned/future flow---▶
-----existing flow---------user defined flow-----

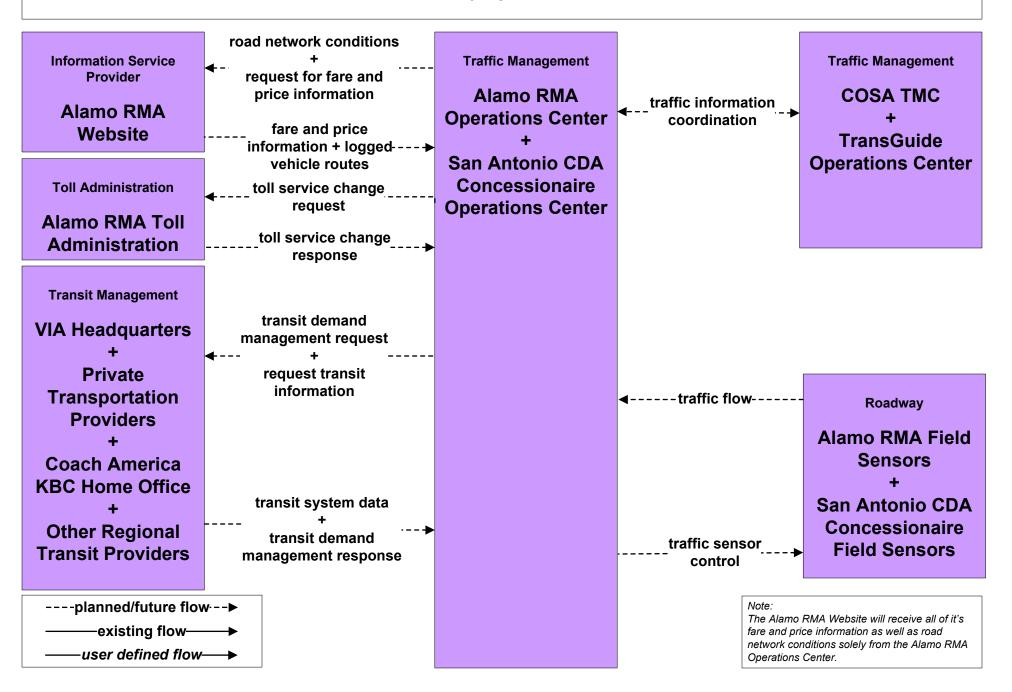
ATMS08-1 – Traffic Incident Management System TransGuide



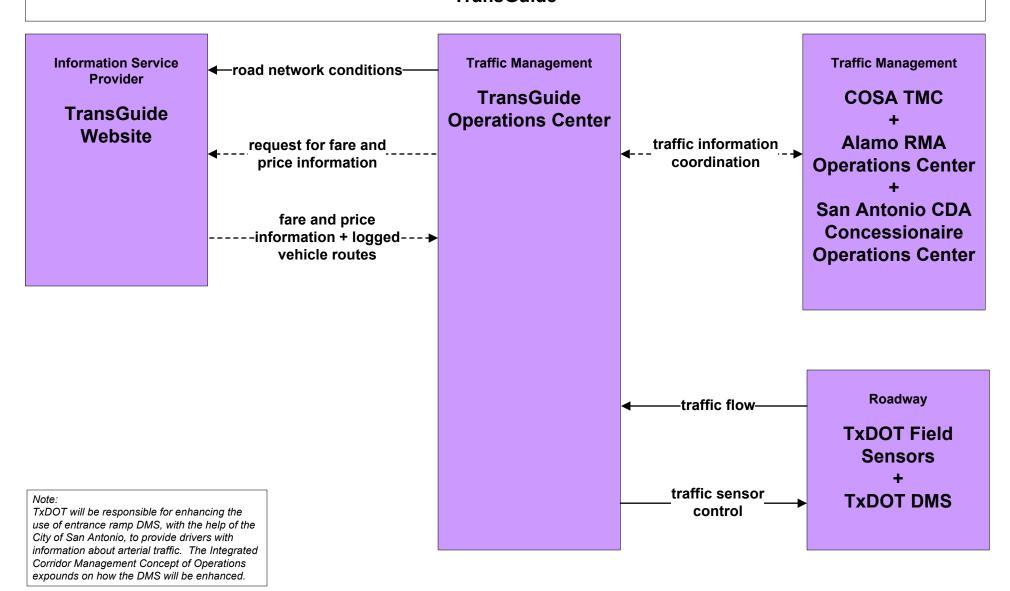
ATMS08-2 – Traffic Incident Management System City of San Antonio



ATMS09-1 – Traffic and Forecast Demand Management Alamo RMA



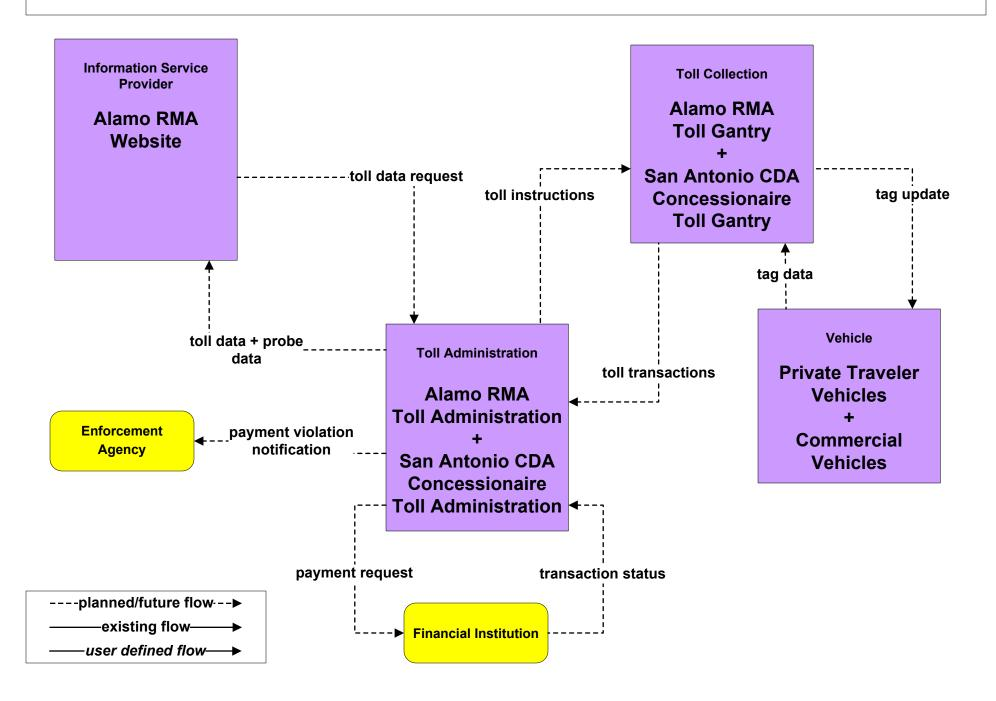
ATMS09-2 – Traffic and Forecast Demand Management TransGuide



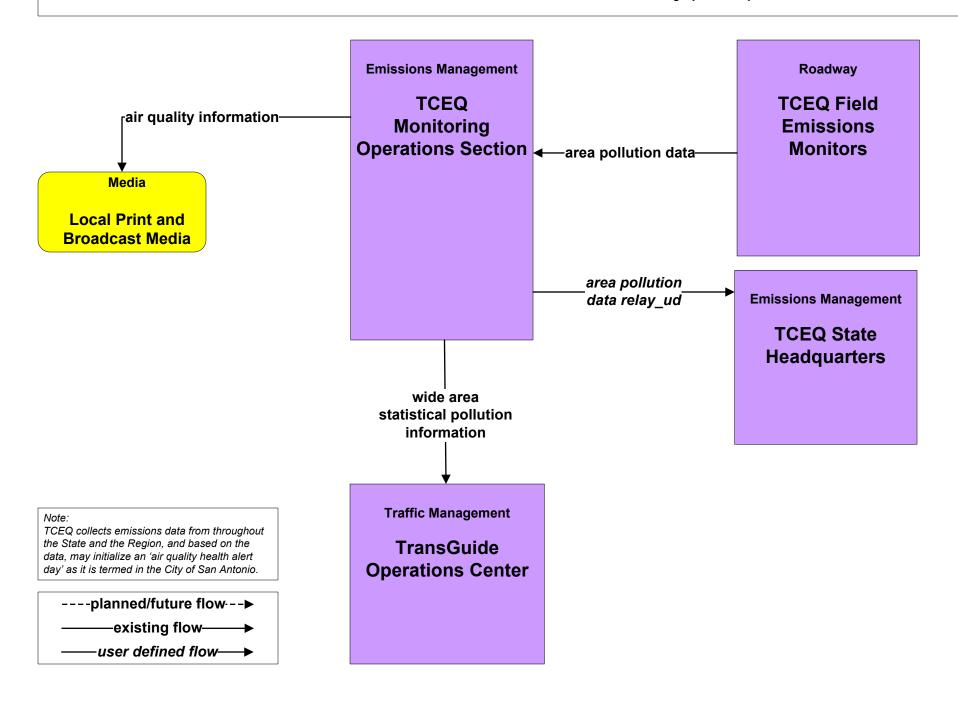
----planned/future flow--->
----existing flow--->

user defined flow-

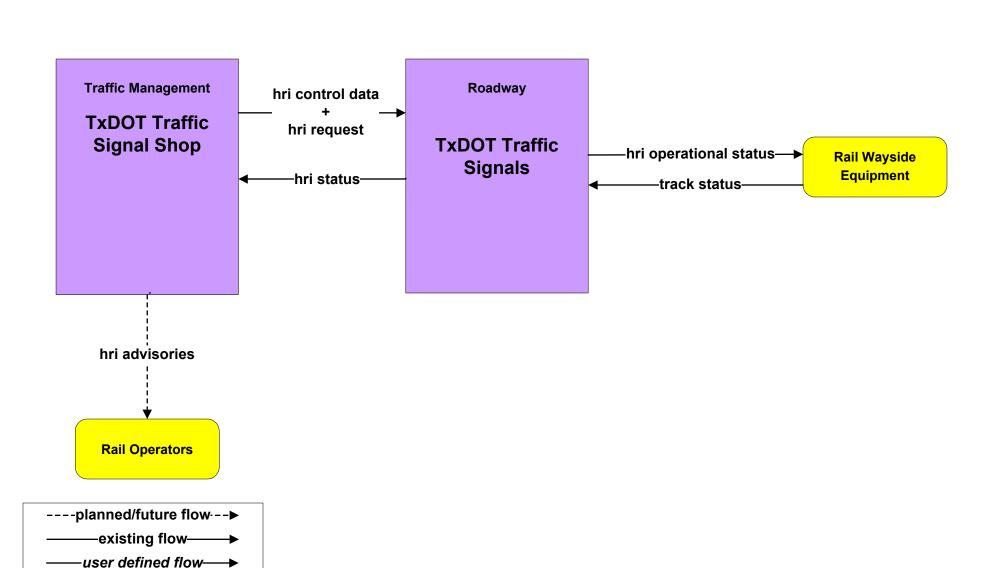
ATMS10-1 – Electronic Toll Collection Alamo RMA



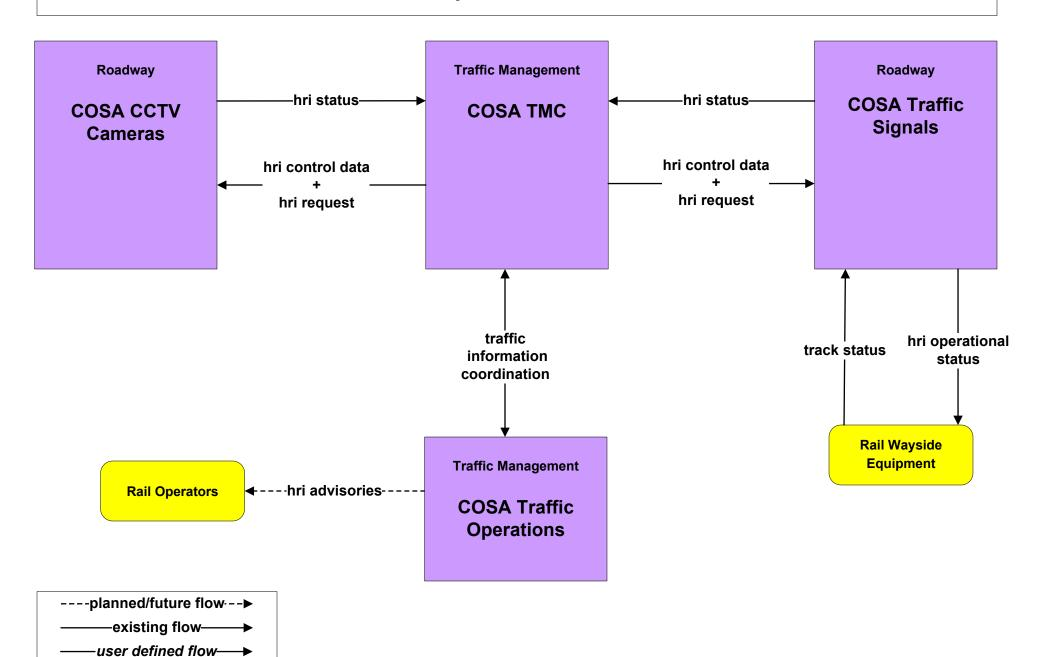
ATMS11-1 – Emissions Monitoring and Management Texas Commission on Environmental Quality (TCEQ)



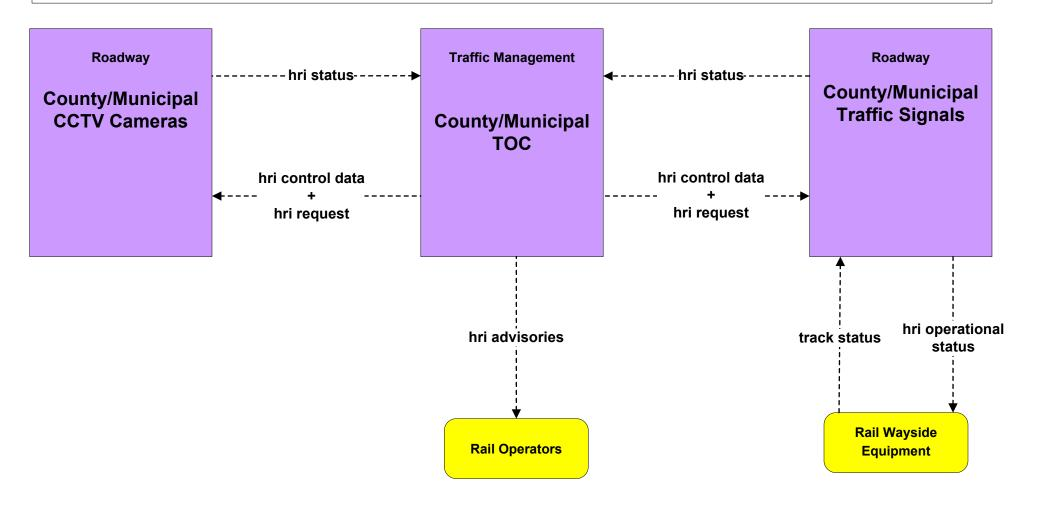
ATMS13-1 – Standard Railroad Grade Crossing TxDOT San Antonio District

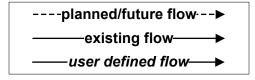


ATMS13-2 – Standard Railroad Grade Crossing City of San Antonio

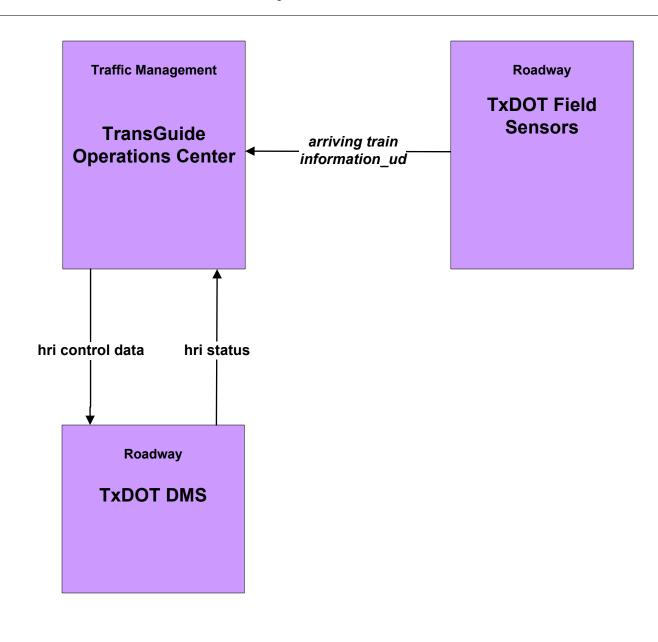


ATMS13-3 – Standard Railroad Grade Crossing County/Municipal



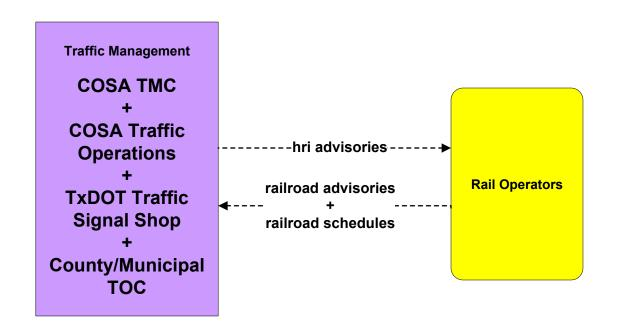


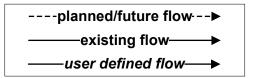
ATMS14-1 – Advanced Railroad Grade Crossing TxDOT AWARD System



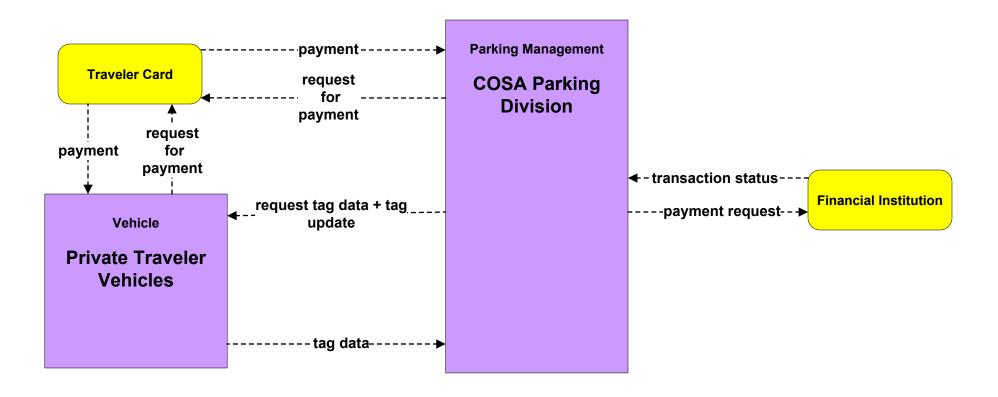
----planned/future flow---►
-----existing flow--------user defined flow-----

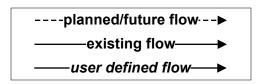
ATMS15-1 – Railroad Operations Coordination TxDOT San Antonio District & City of San Antonio & Municipal/County



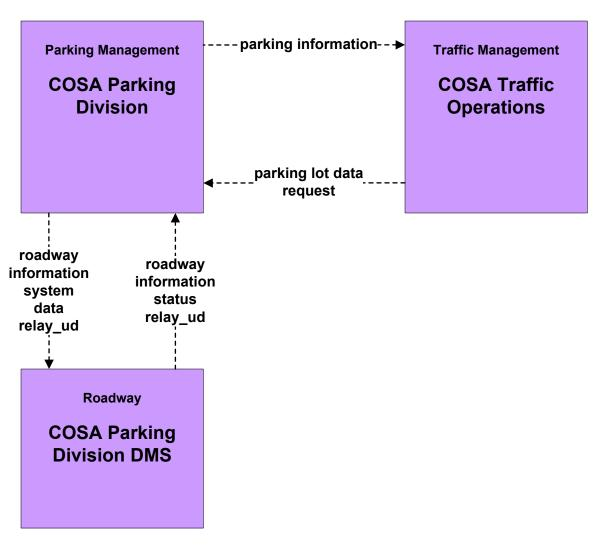


ATMS16-1 – Parking Facility Management City of San Antonio





ATMS17-1 – Regional Parking Management City of San Antonio



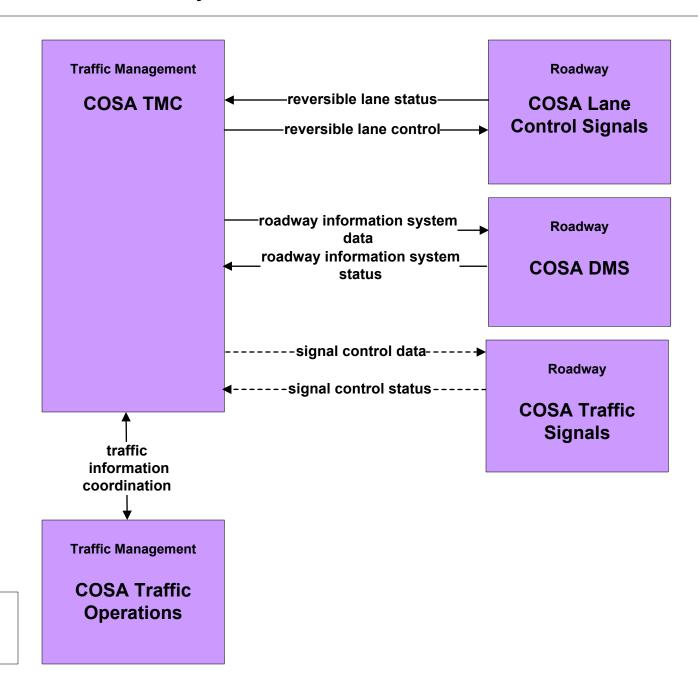
----planned/future flow---▶
----existing flow-------user defined flow-----

ATMS18-1 – Reversible Lane Management City of San Antonio

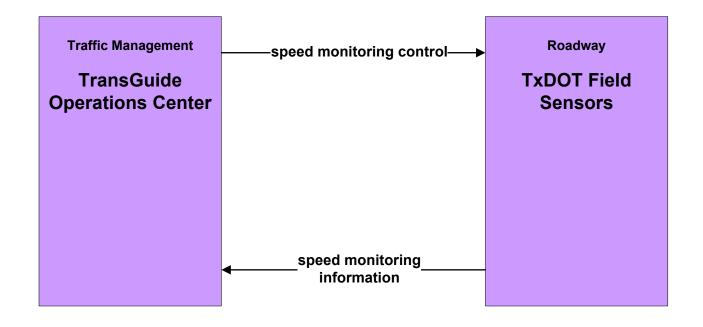
----planned/future flow---▶

existing flow-

user defined flow-



ATMS19-1 – Speed Monitoring TransGuide



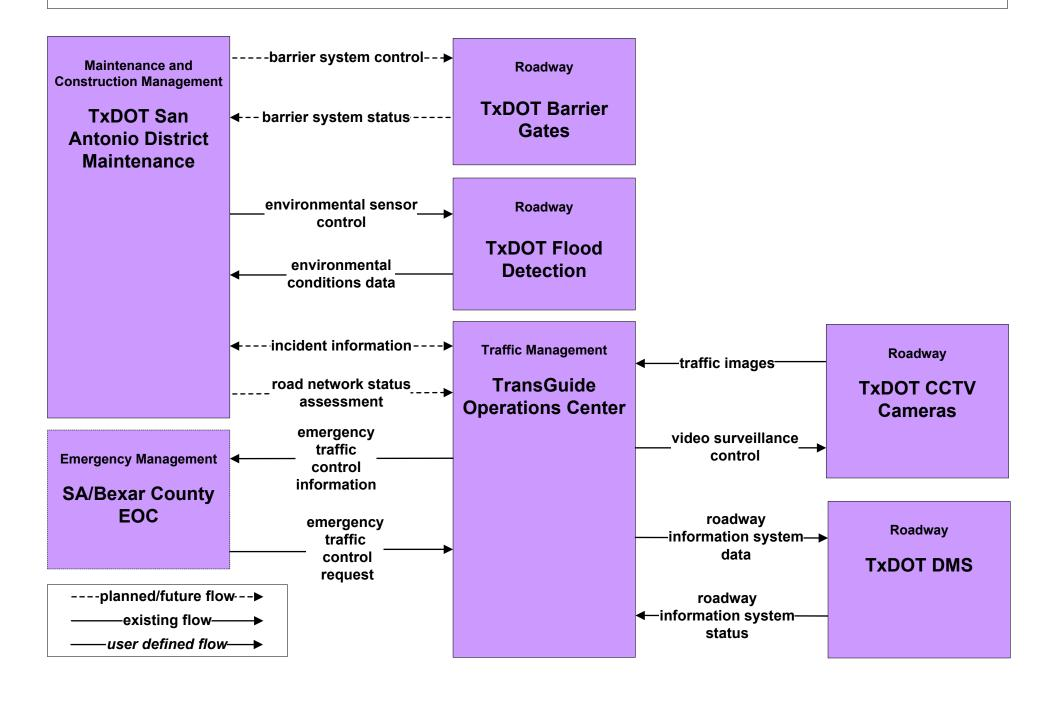
Note

TransGuide is currently posting travel times on DMS. The speed information flow could include existing or recommended travel speeds.

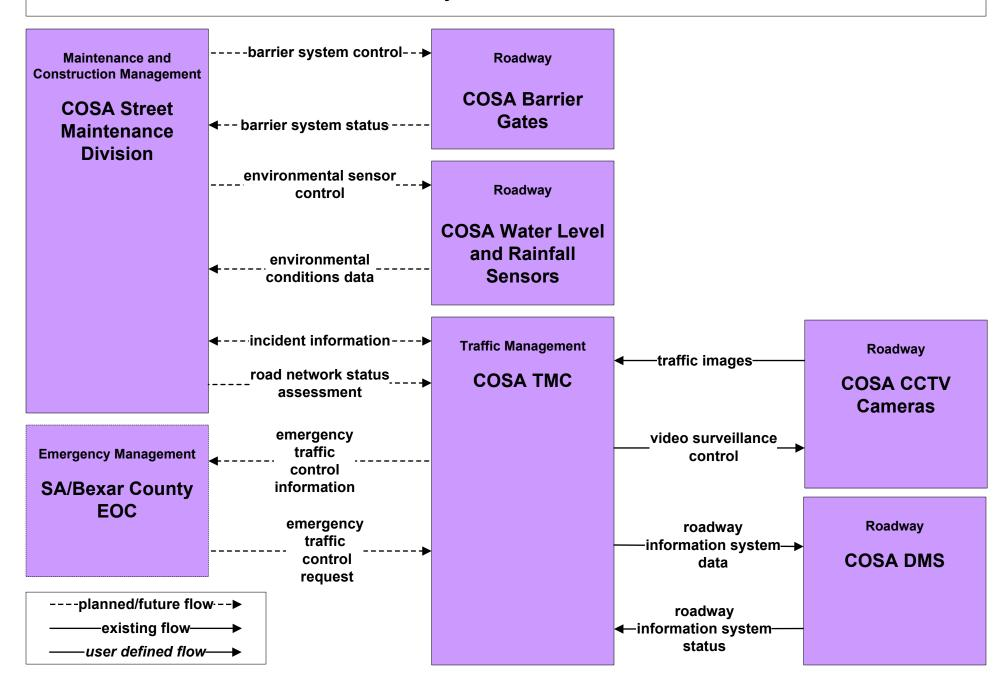
For Truck Roll-Over Warning Systems the field sensors could include an integrated visual warning system and speed detector which would warn drivers of excessive speeds.

----planned/future flow---▶
----existing flow---->
----user defined flow--->

ATMS21-1 – Roadway Closure Management TxDOT



ATMS21-2 - Roadway Closure Management City of San Antonio



ATMS21-3 – Roadway Closure Management County/Municipal

