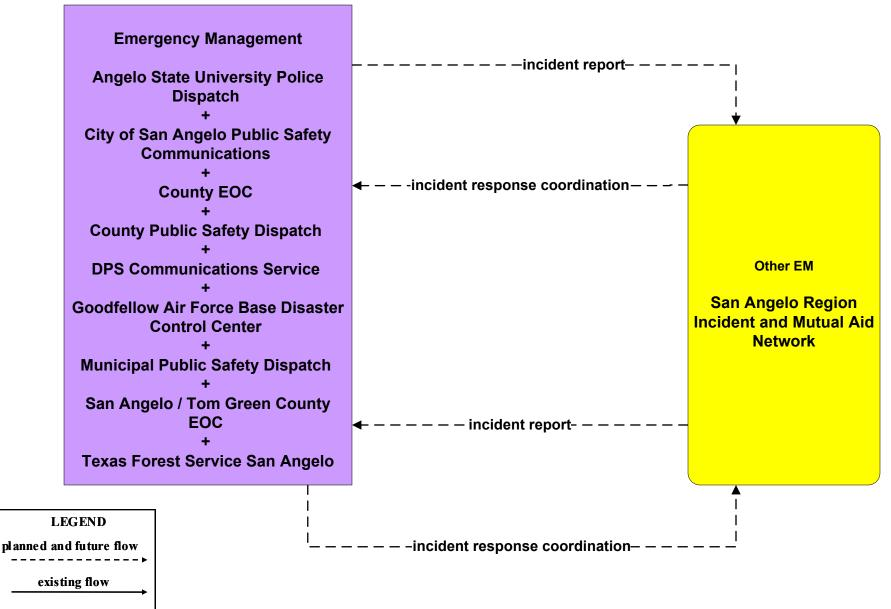
San Angelo Regional ITS Architecture

Customized Market Package Diagrams

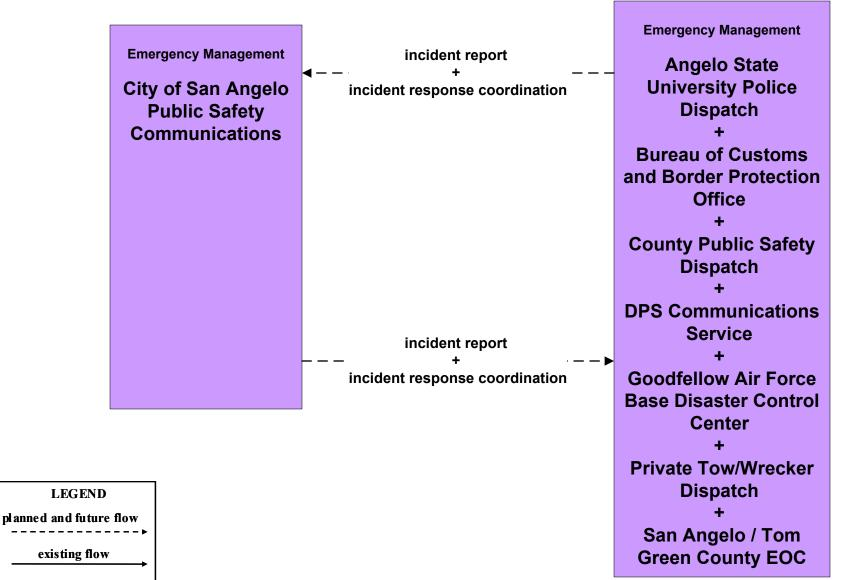
Emergency Management (EM)

EM1 - Emergency Response Coordination San Angelo Region Incident and Mutual Aid Network



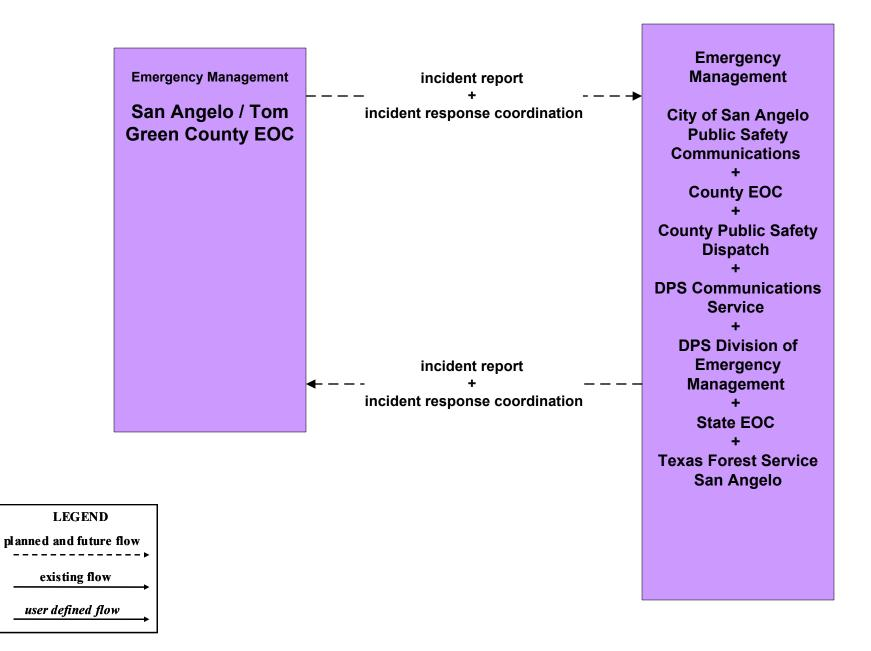
user defined flow

EM1 - Emergency Response City of San Angelo

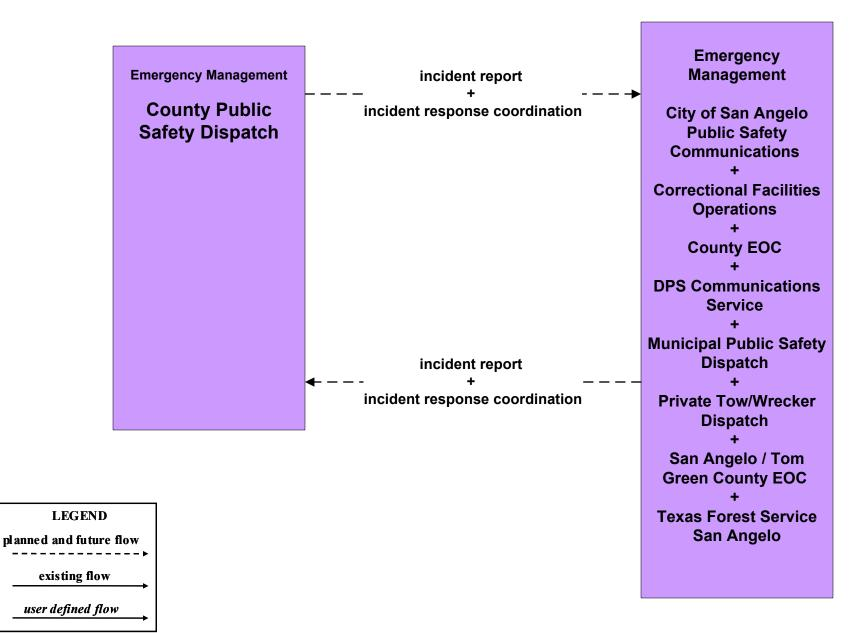


user defined flow

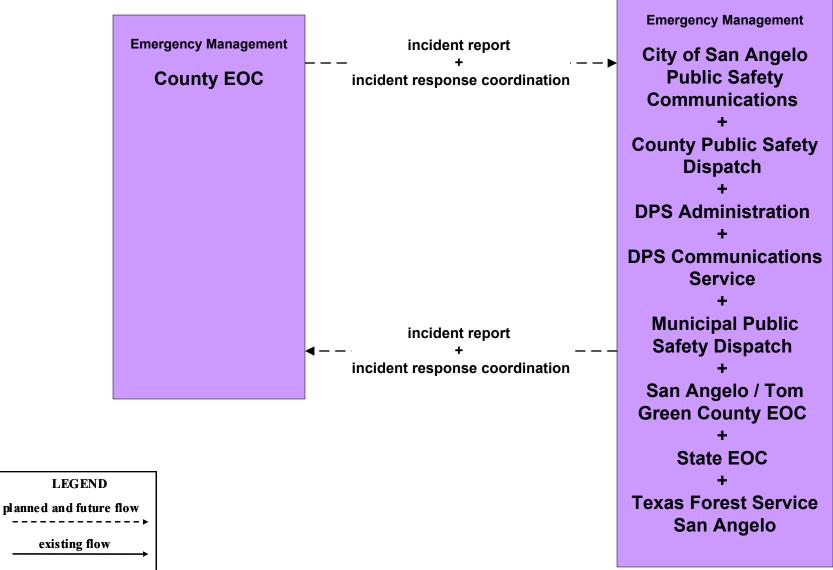
EM1 - Emergency Response City of San Angelo EOC



EM1 - Emergency Response County Public Safety

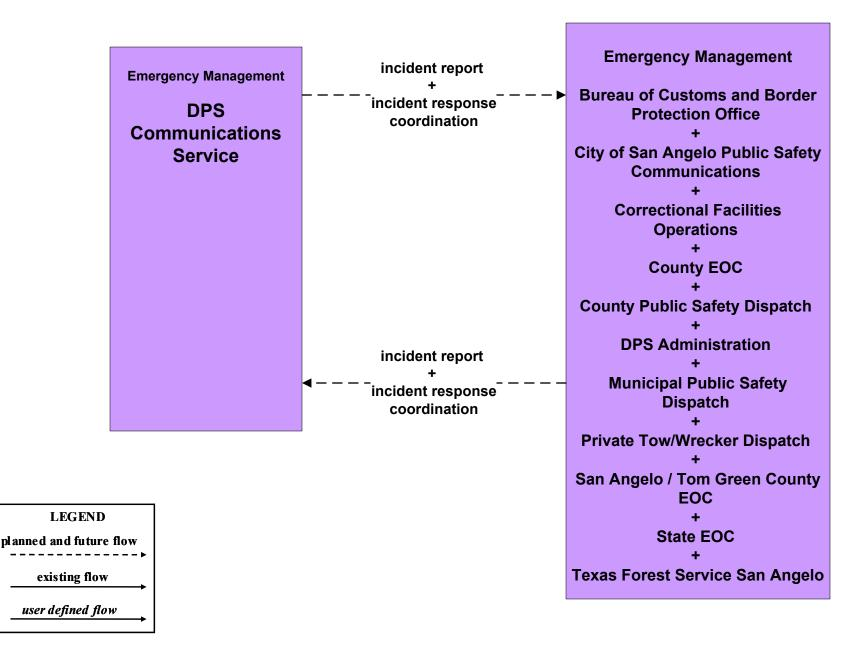


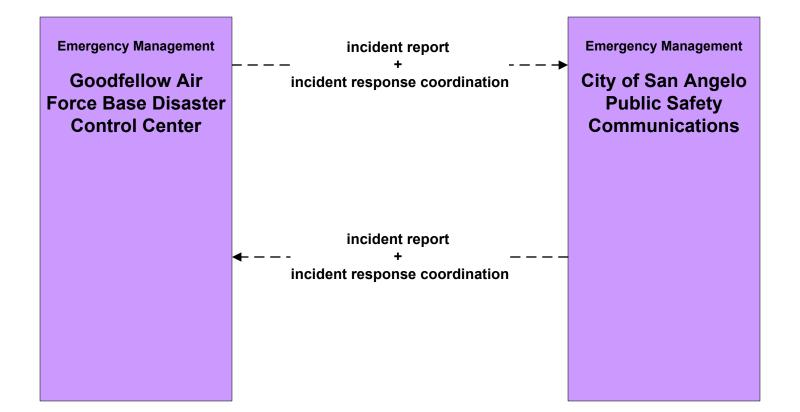
EM1 - Emergency Response County EOC

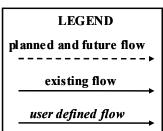


user defined flow

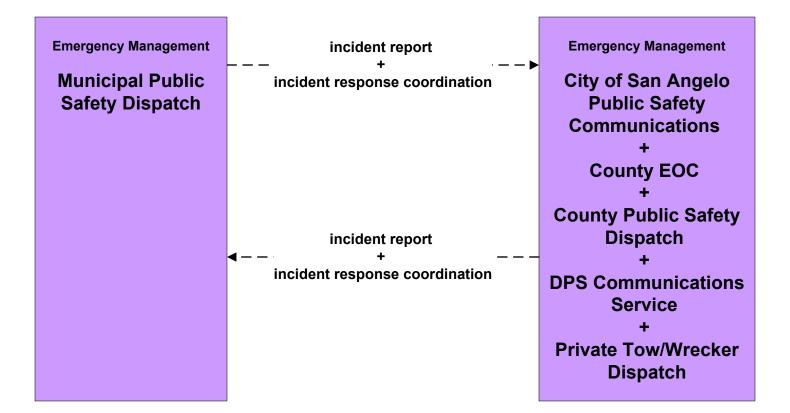
EM1 - Emergency Response DPS

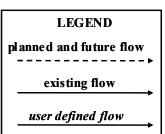




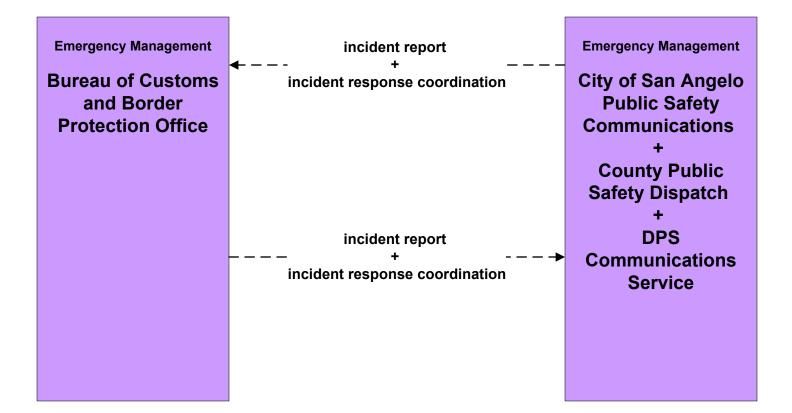


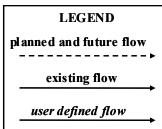
EM1 - Emergency Response Municipal Public Safety

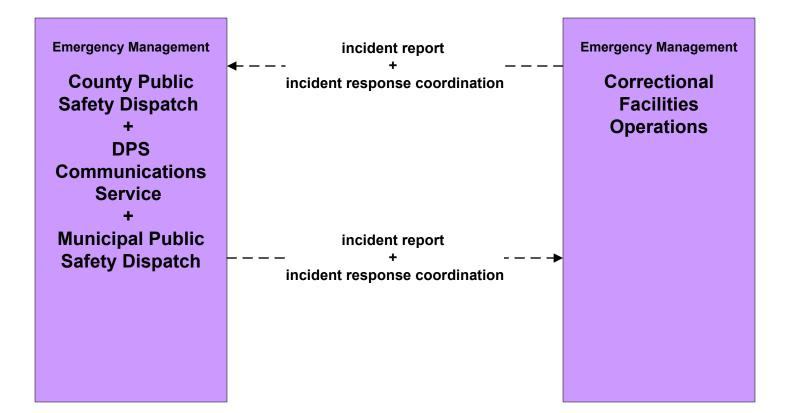


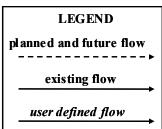


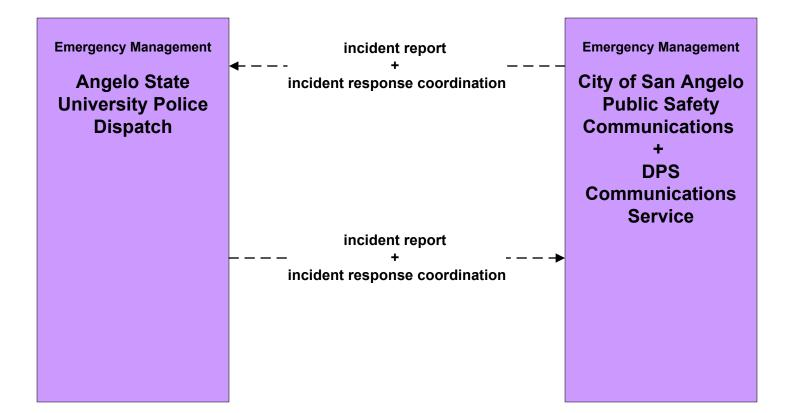
EM1 - Emergency Response BCBP Office

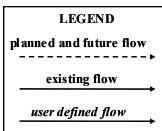




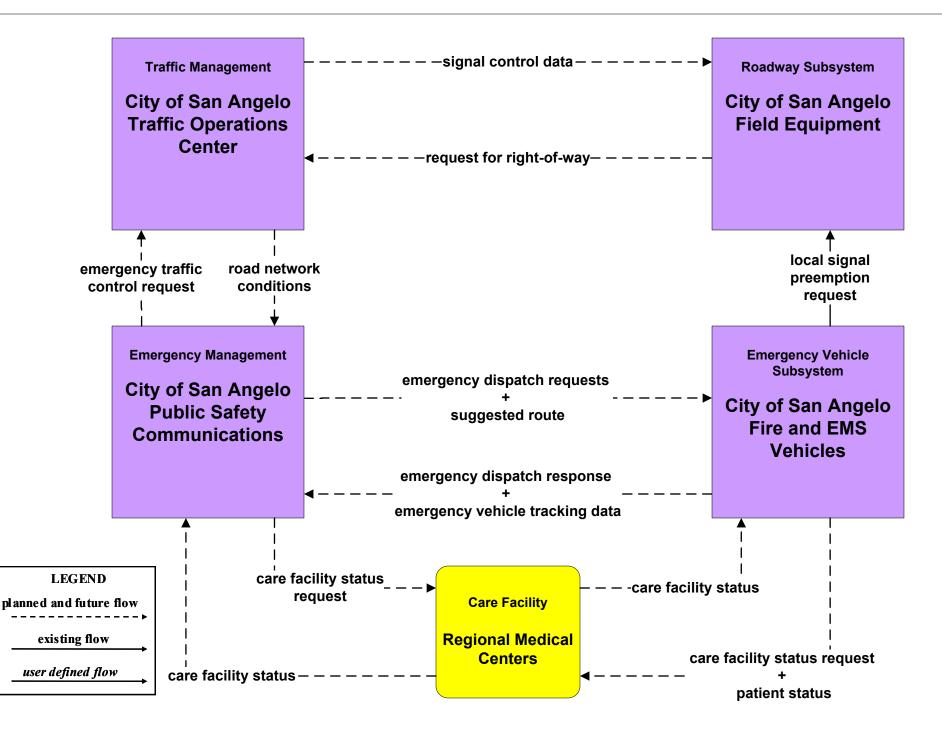




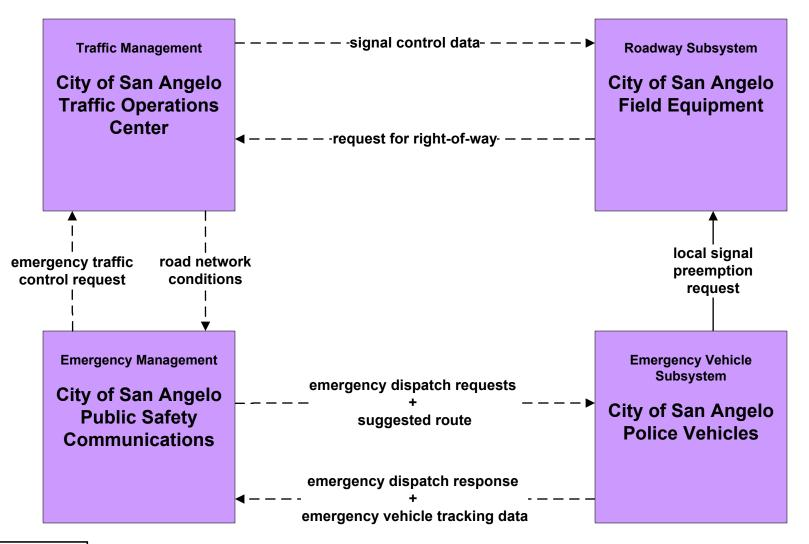


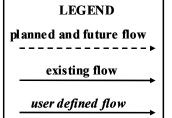


EM2 - Emergency Vehicle Routing City of San Angelo Fire Vehicles

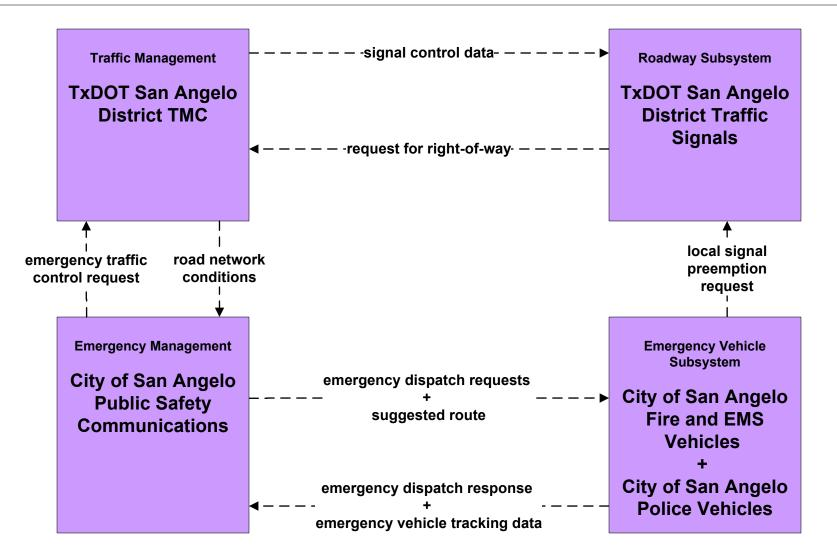


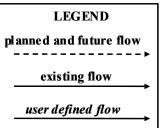
EM2 - Emergency Vehicle Routing City of San Angelo Police Vehicles

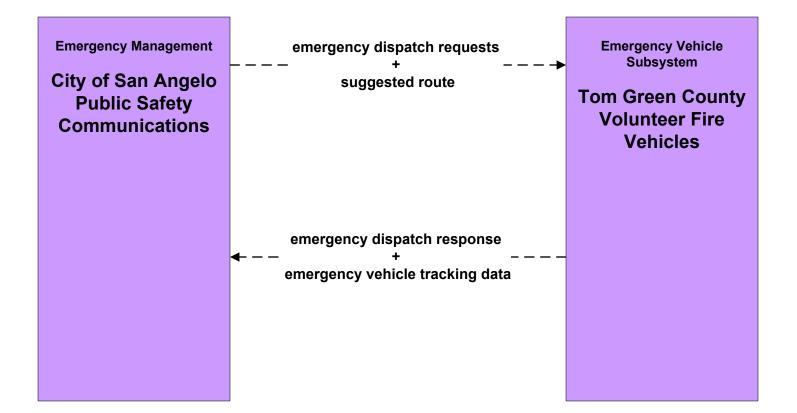


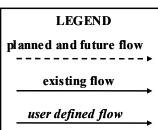


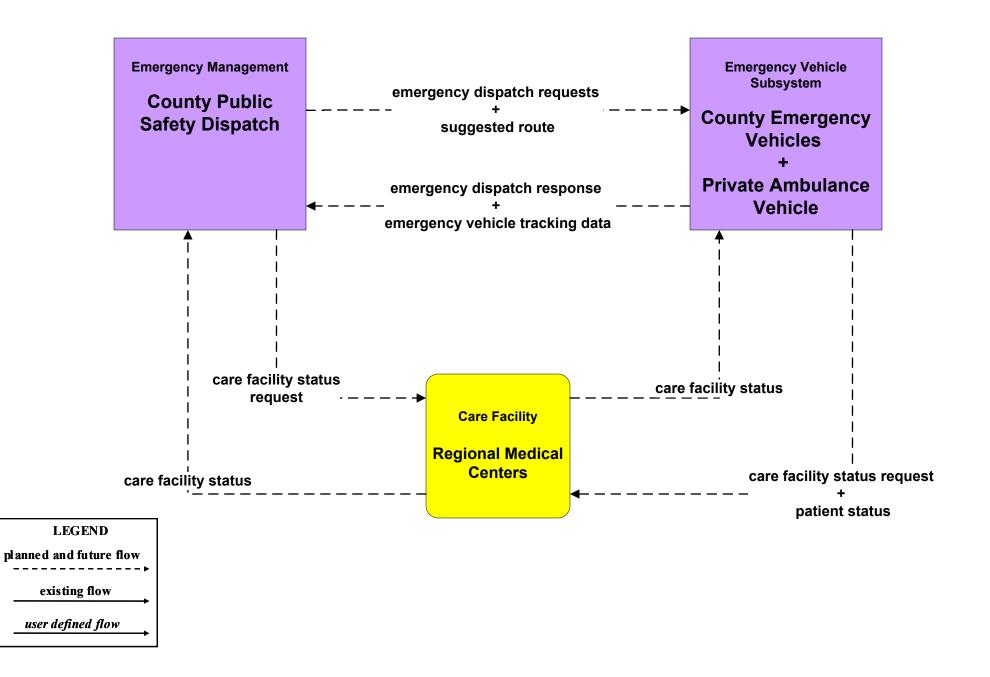
EM2 - Emergency Vehicle Routing City of San Angelo Police, Fire, and EMS Vehicles

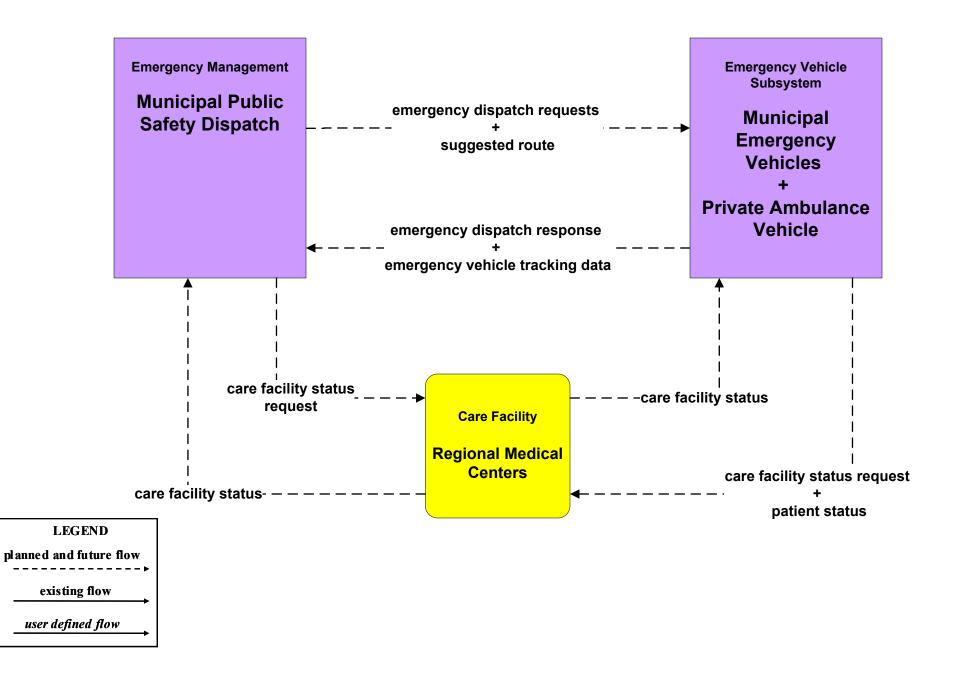












EM2 - Emergency Vehicle Routing DPS Vehicles

