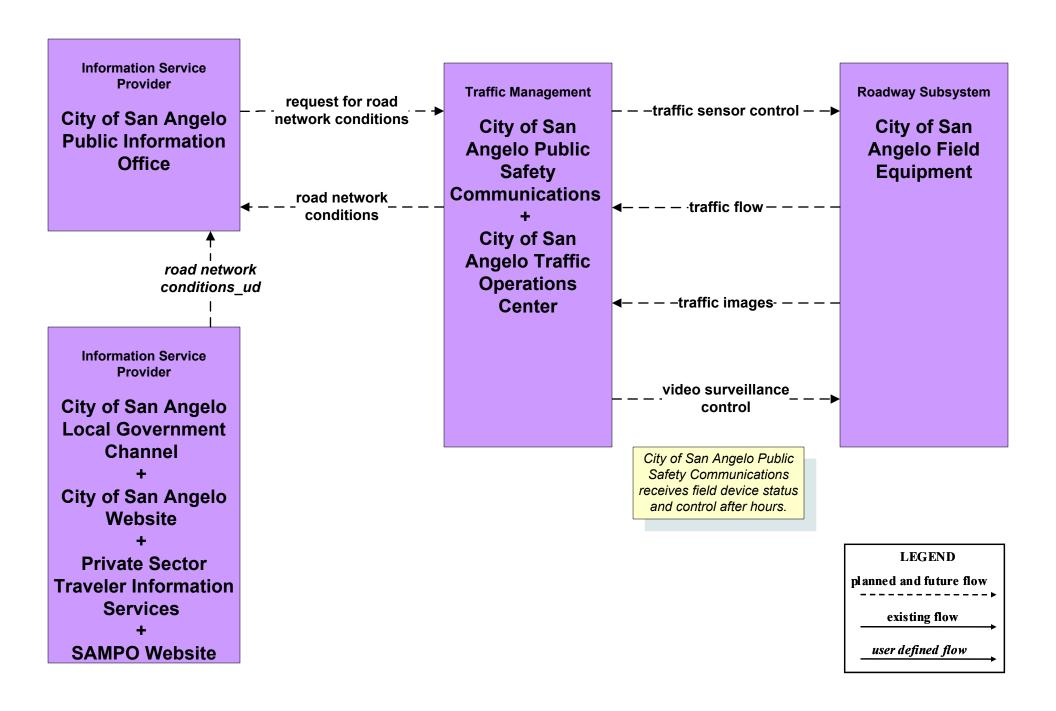
San Angelo Regional ITS Architecture

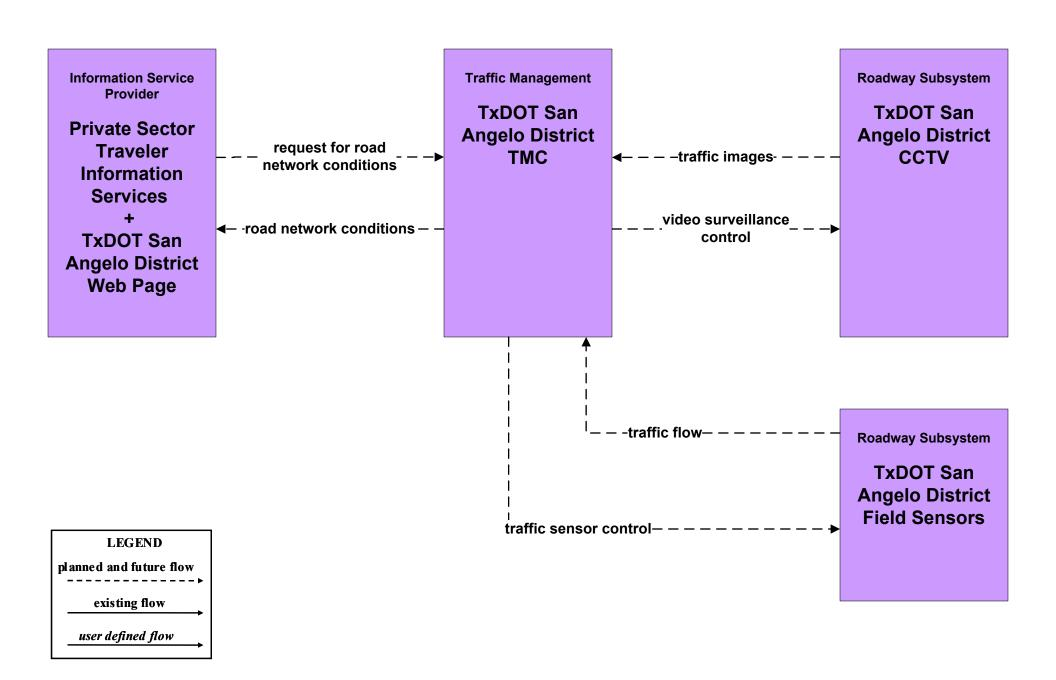
**Customized Market Package Diagrams** 

Advanced Traffic Management Systems (ATMS)

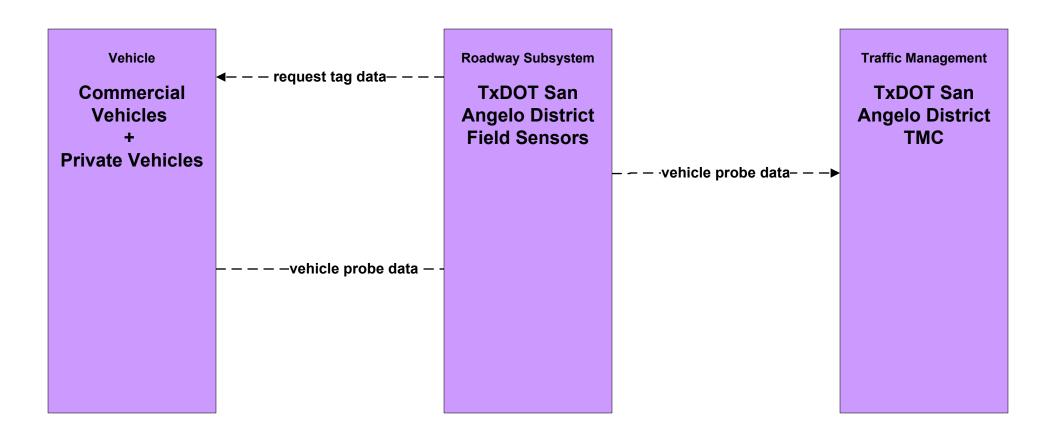
## ATMS01 - Network Surveillance City of San Angelo Traffic Operations Center

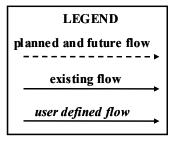


## **ATMS01 - Network Surveillance TxDOT San Angelo District TMC**

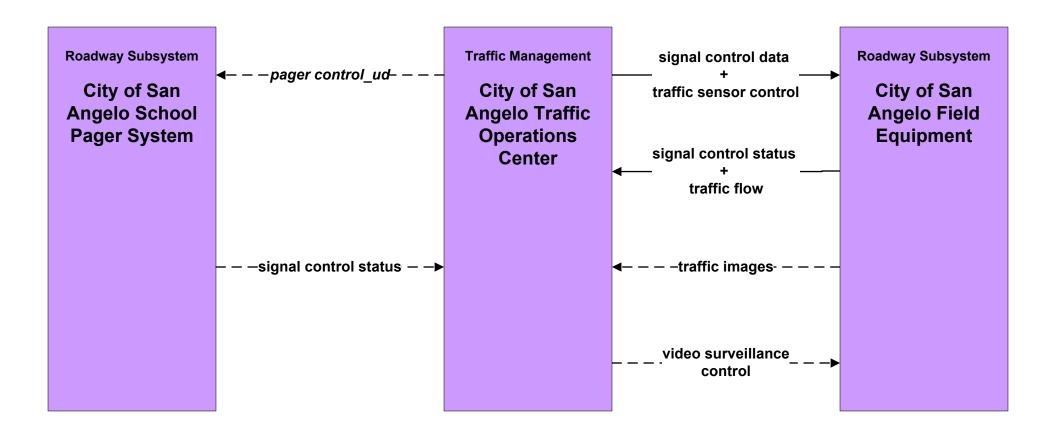


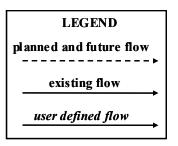
# ATMS02 - Probe Surveillance TxDOT San Angelo District



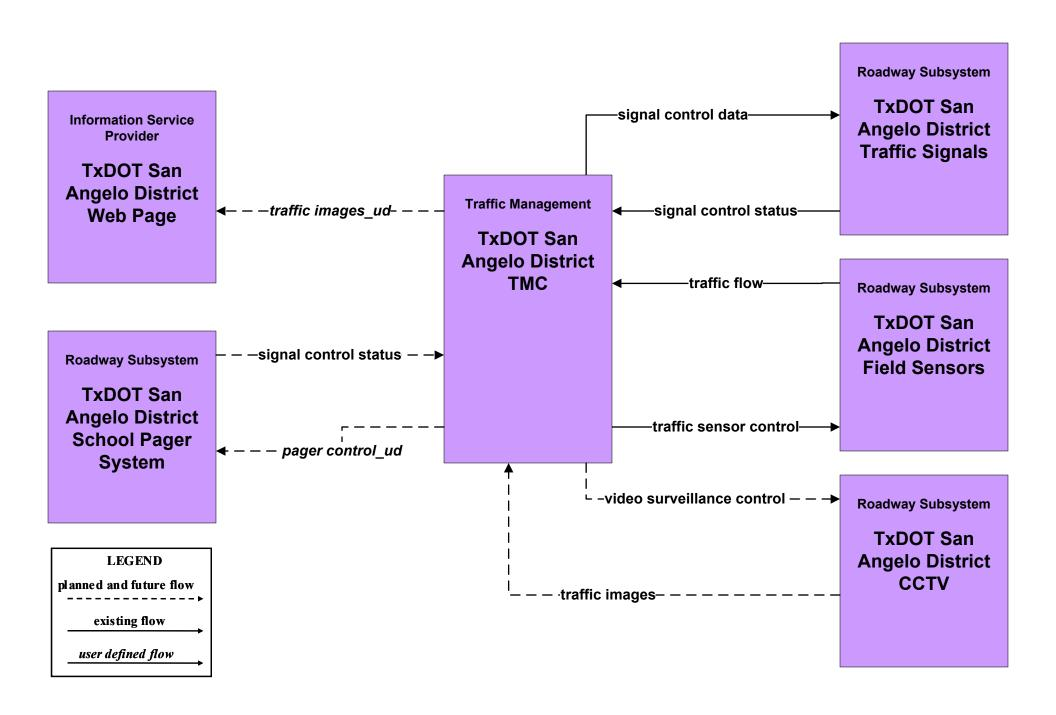


## ATMS03 - Surface Street Control City of San Angelo Traffic Operations Center

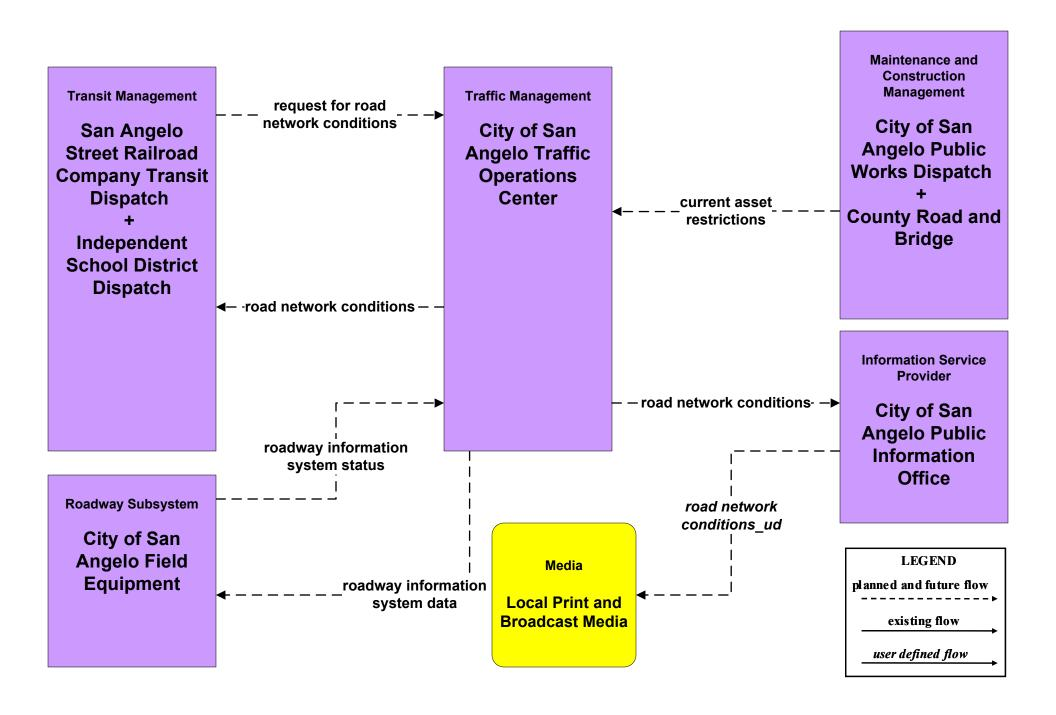




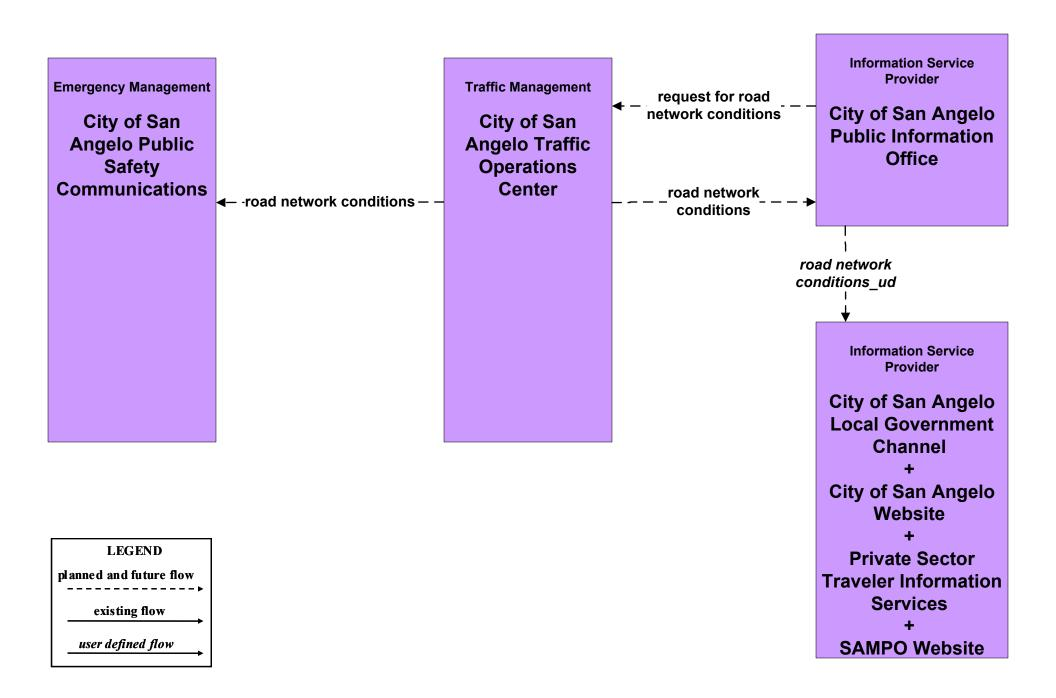
## ATMS03 - Surface Street Control TxDOT San Angelo District TMC



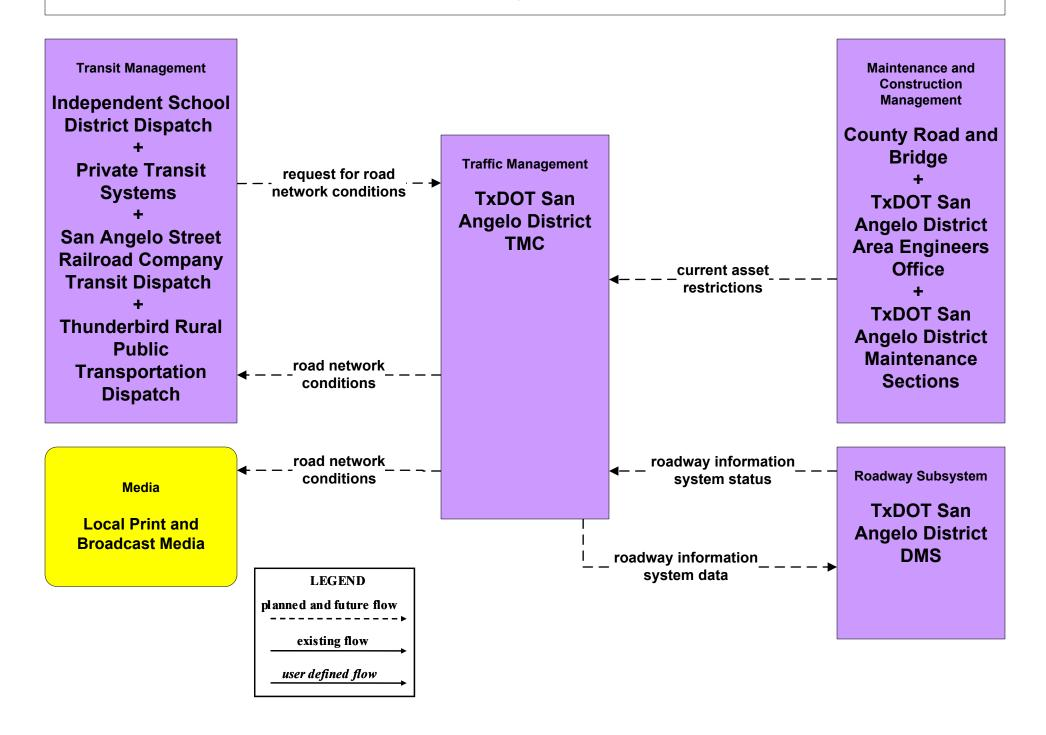
## ATMS06 - Traffic Information Dissemination City of San Angelo Traffic Operations Center



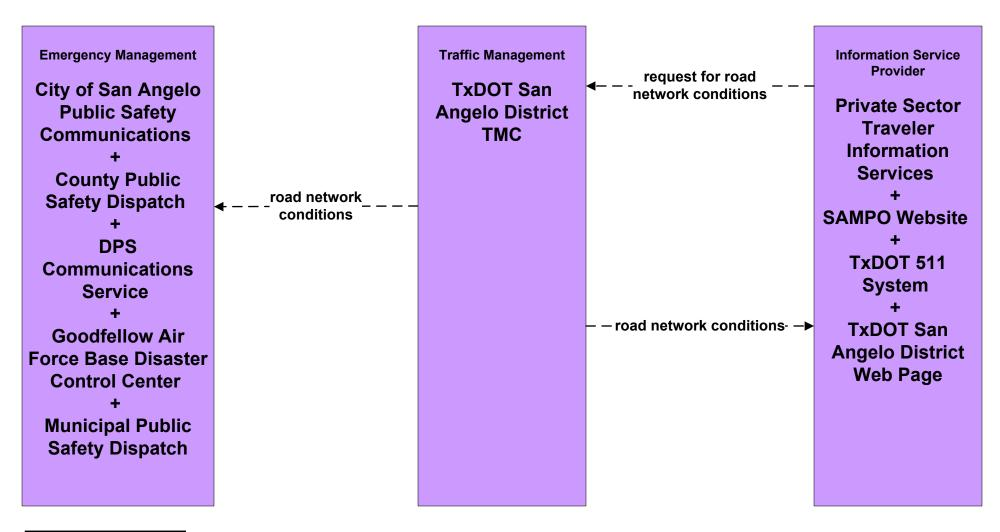
#### ATMS06 - Traffic Information Dissemination City of San Angelo Traffic Signal System (TM to EM / ISP)

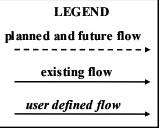


## ATMS06 - Traffic Information Dissemination TxDOT San Angelo District TMC

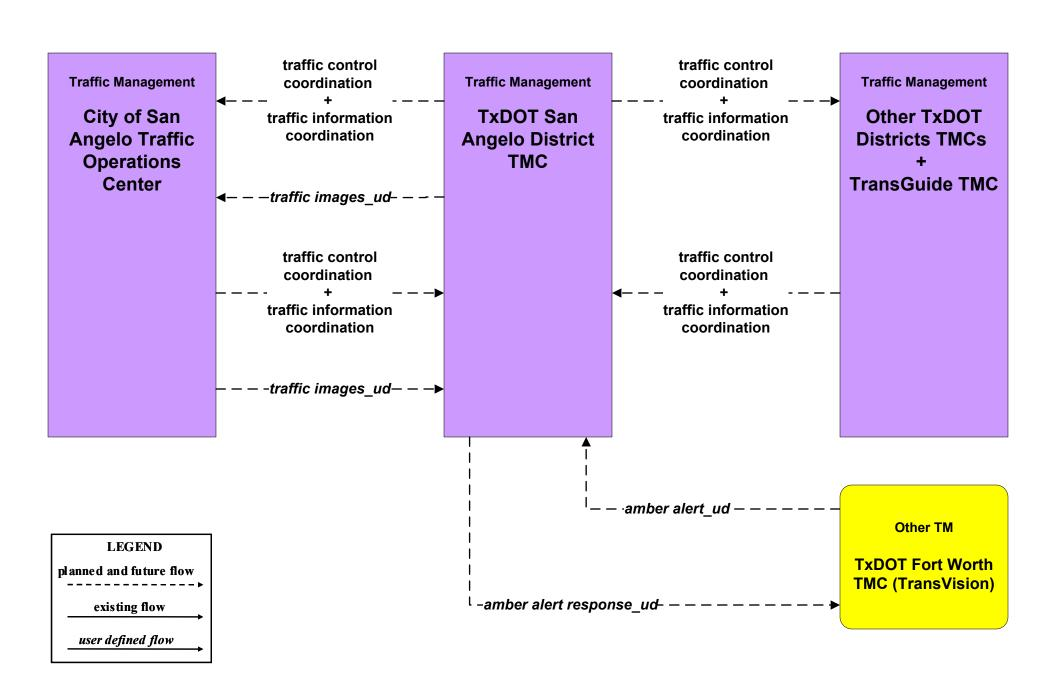


#### ATMS06 - Traffic Information Dissemination TxDOT San Angelo District Office (TM to EM / ISP)

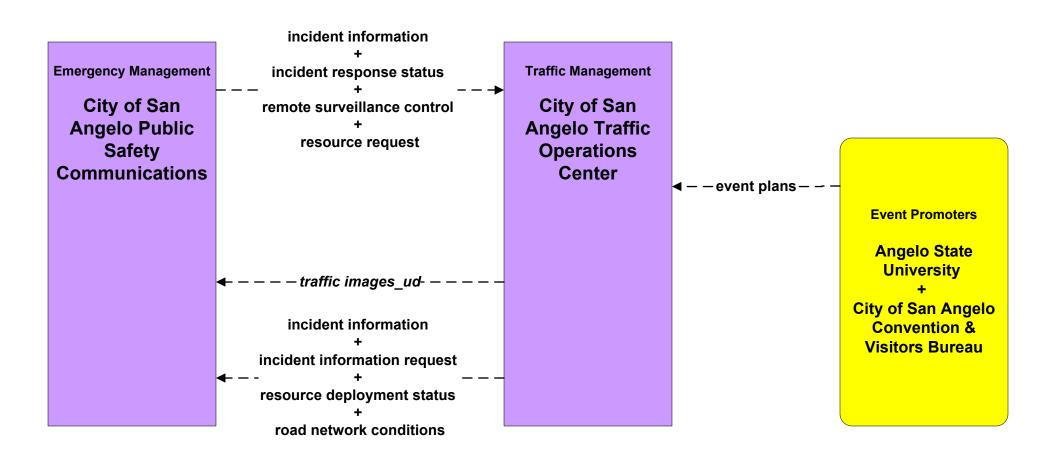


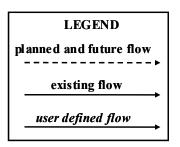


#### **ATMS07 - Regional Traffic Control**

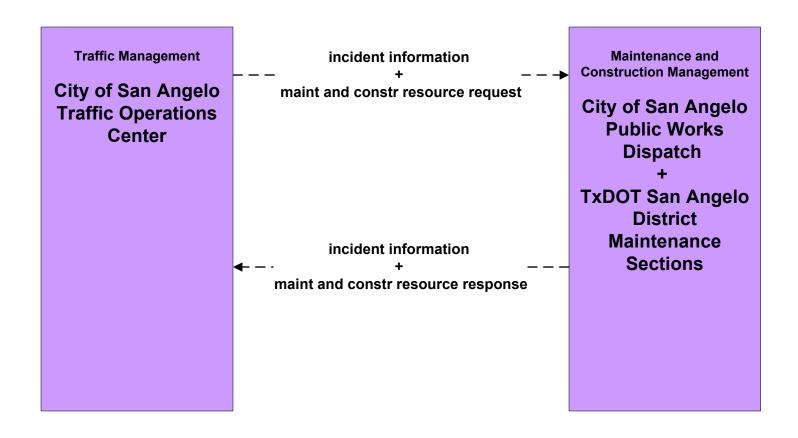


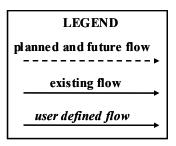
## ATMS08 - Incident Management City of San Angelo Traffic Operations Center (TM to EM)



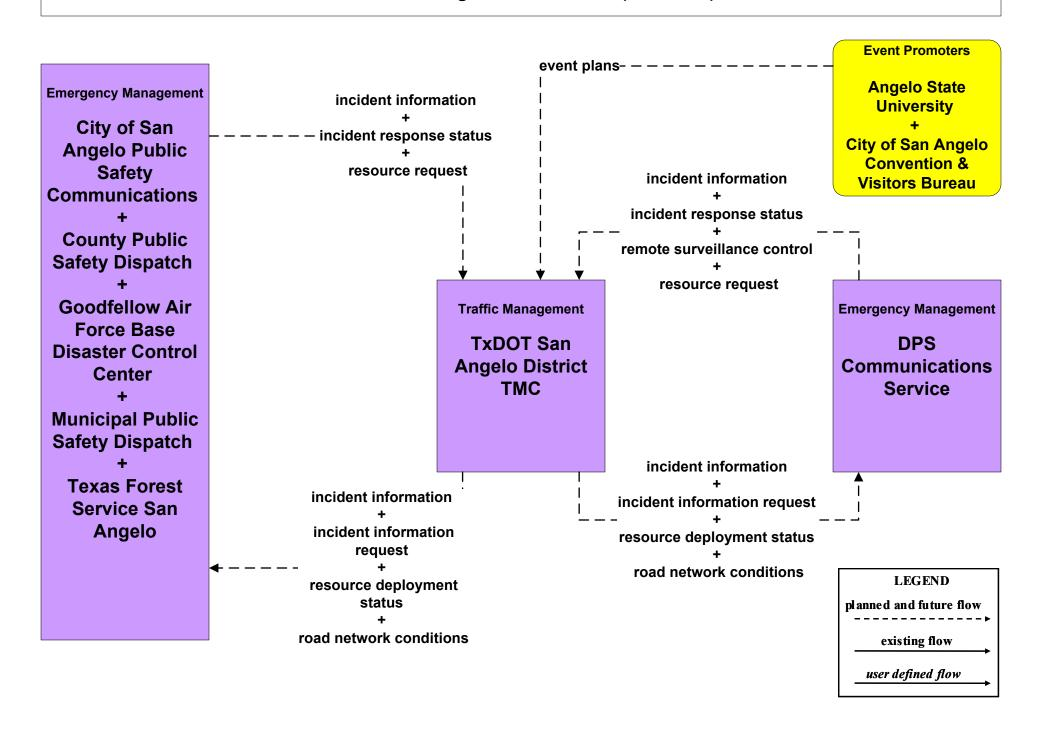


## ATMS08 - Incident Management City of San Angelo Traffic Operations Center (TM to MCM)

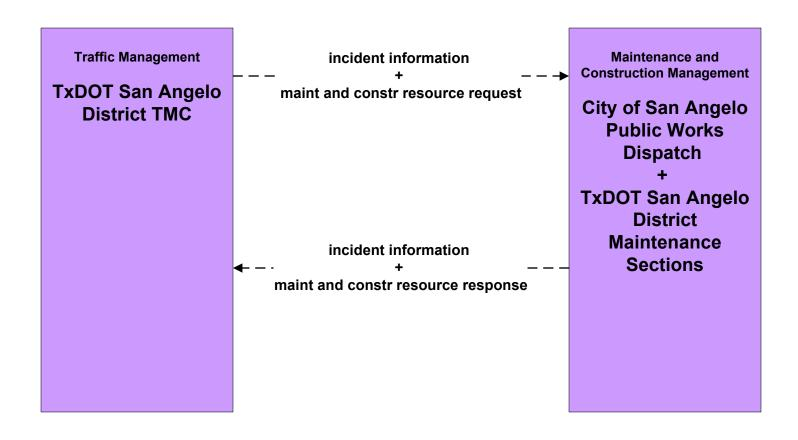


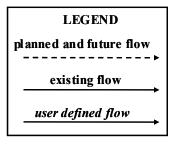


#### ATMS08 - Incident Management TxDOT San Angelo District TMC (TM to EM)

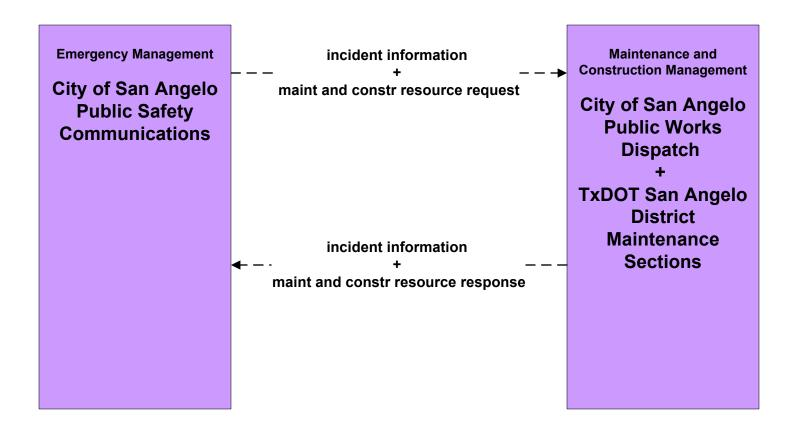


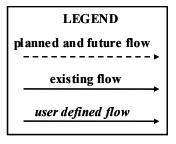
## ATMS08 - Incident Management TxDOT San Angelo District TMC (TM to MCM)



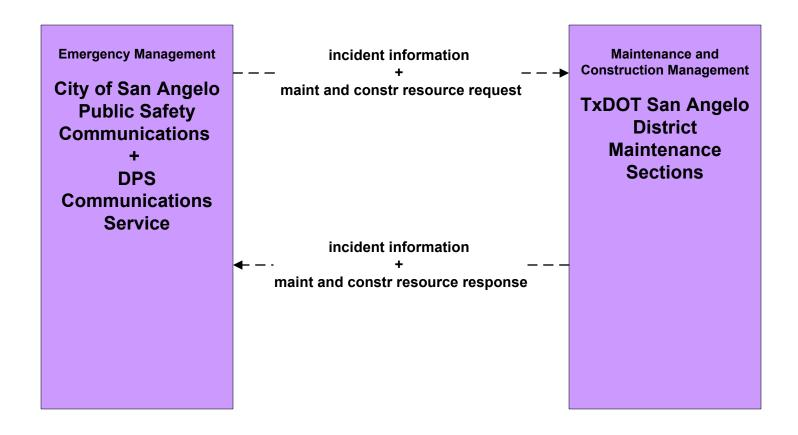


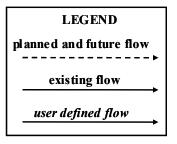
#### ATMS08 - Incident Management City of San Angelo PWD (MCM to EM)



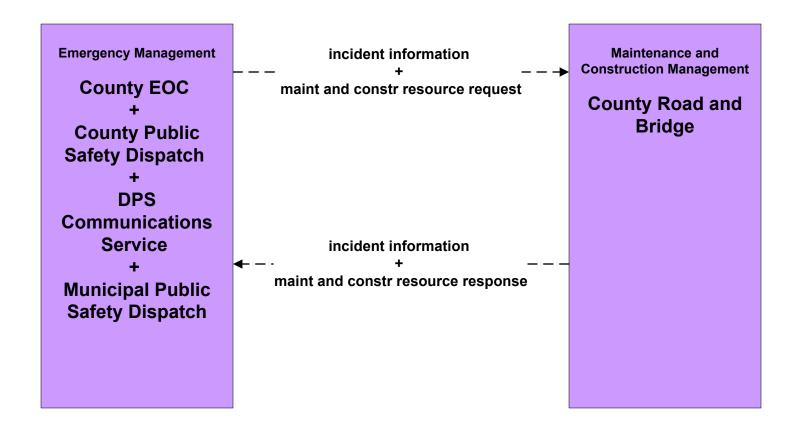


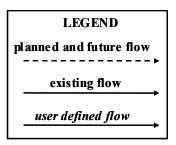
# ATMS08 - Incident Management TxDOT San Angelo District Maintenance Sections (MCM to EM)



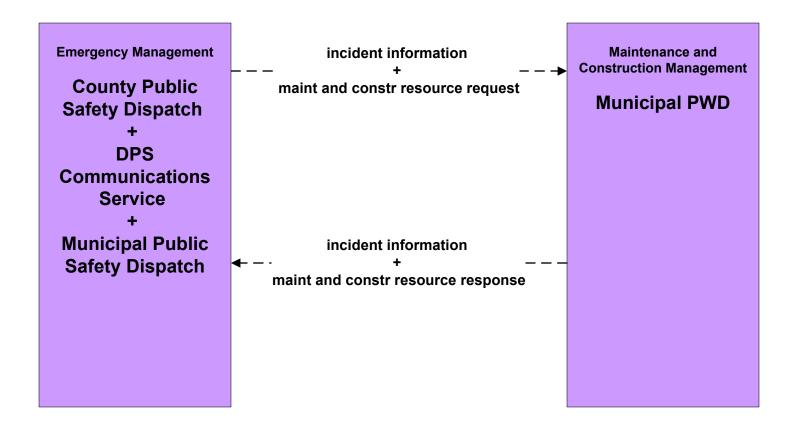


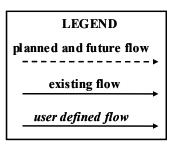
## ATMS08 - Incident Management County Road and Bridge (MCM to EM)



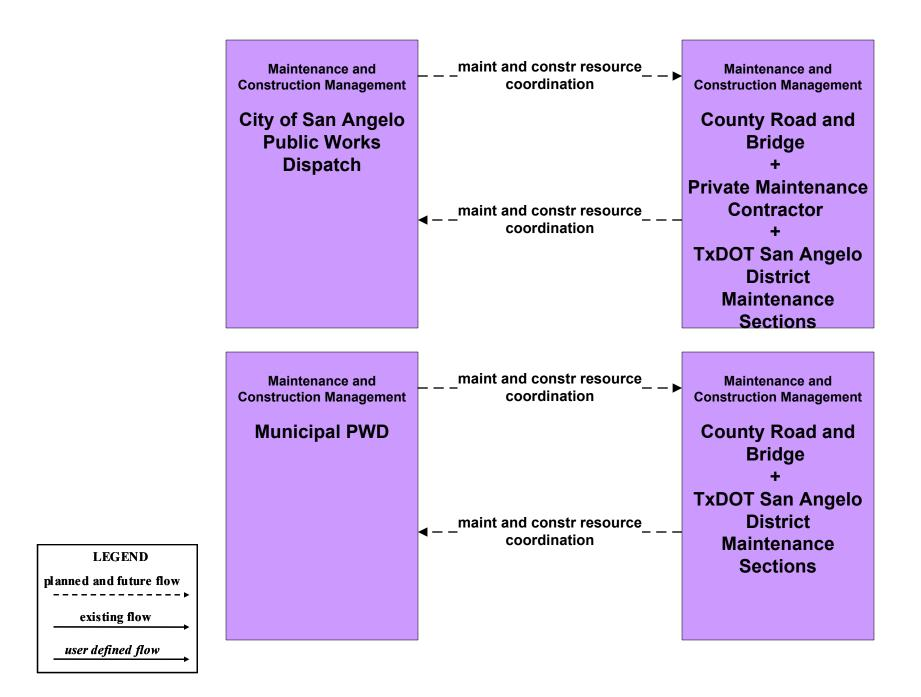


## ATMS08 - Incident Management Municipal PWD (MCM to EM)

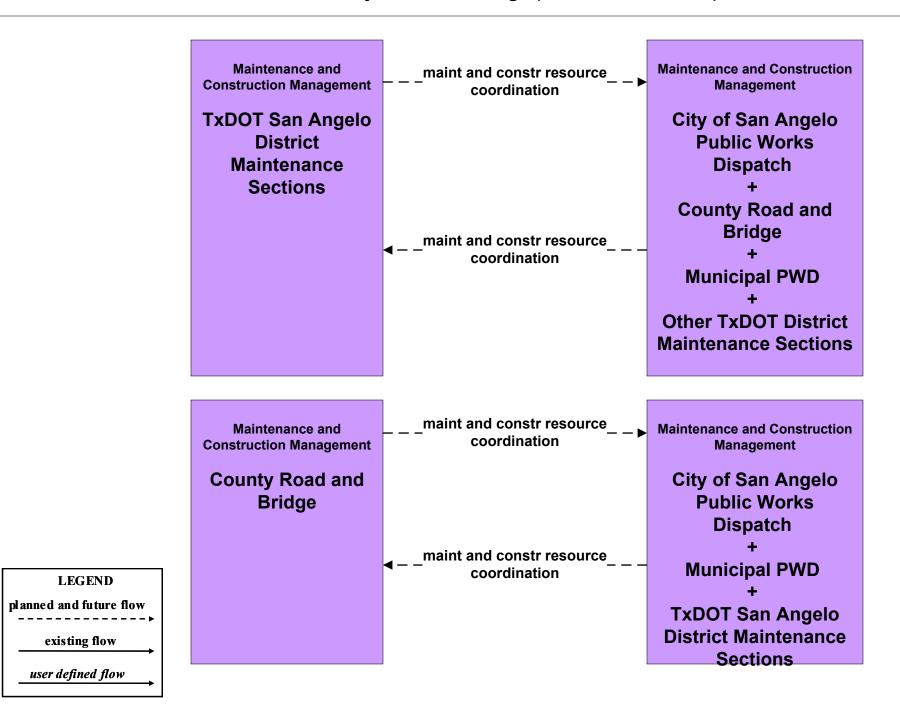




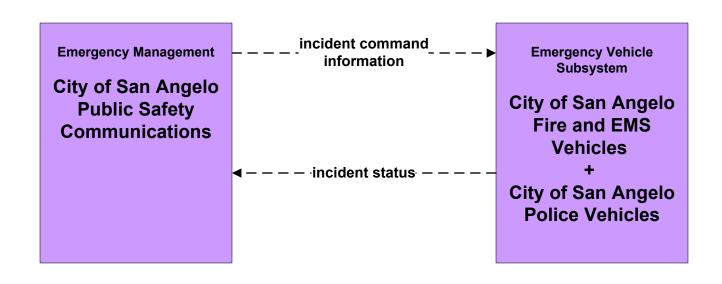
#### ATMS08 - Incident Management City of San Angelo / Municipal Maintenance (MCM to Other MCM)

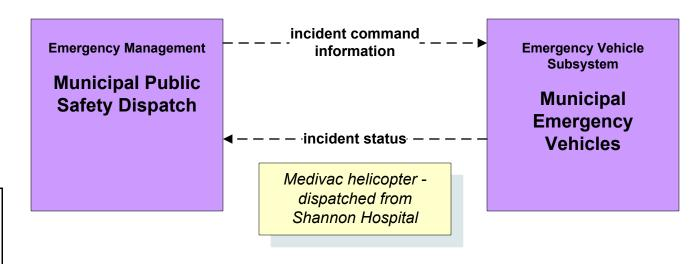


#### ATMS08 - Incident Management TxDOT/ County Road and Bridge (MCM to Other MCM)



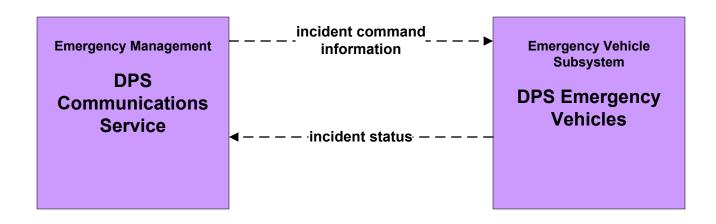
#### ATMS08 - Incident Management City of San Angelo/ Municipalities (EM to EVS)

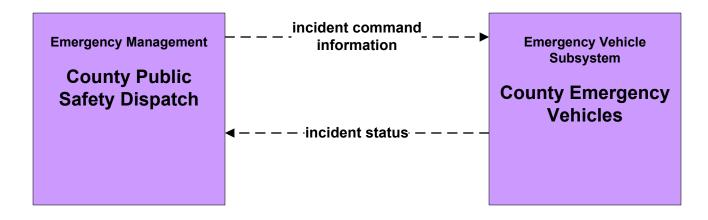


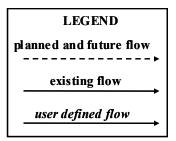


LEGEND
planned and future flow
existing flow
user defined flow

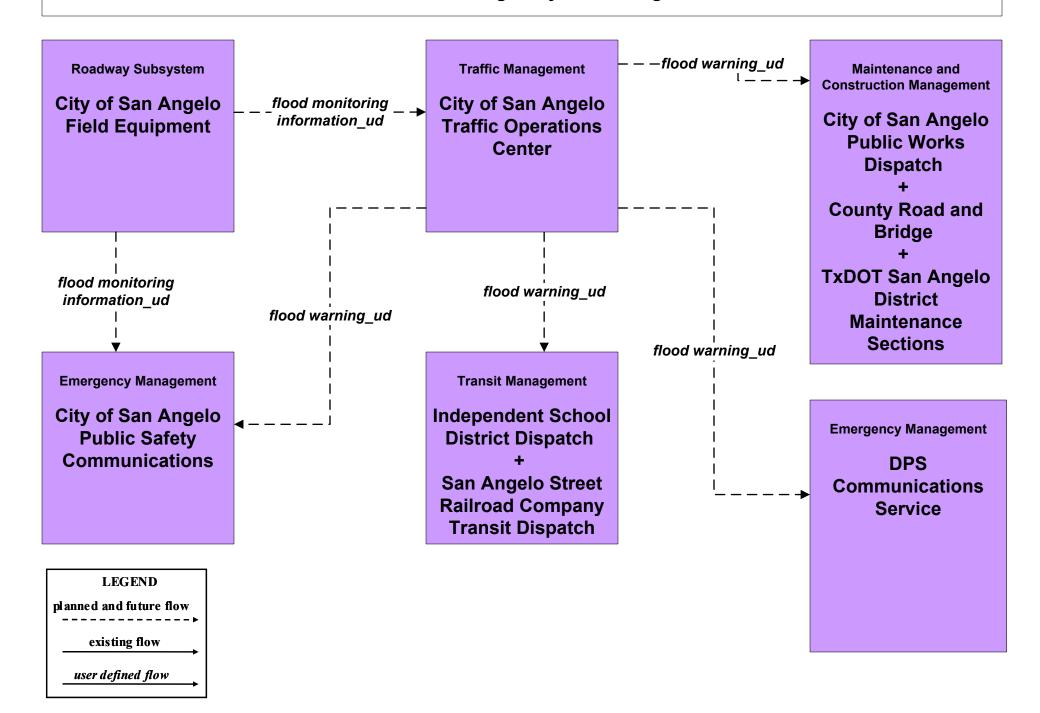
#### ATMS08 - Incident Management EM to EVS



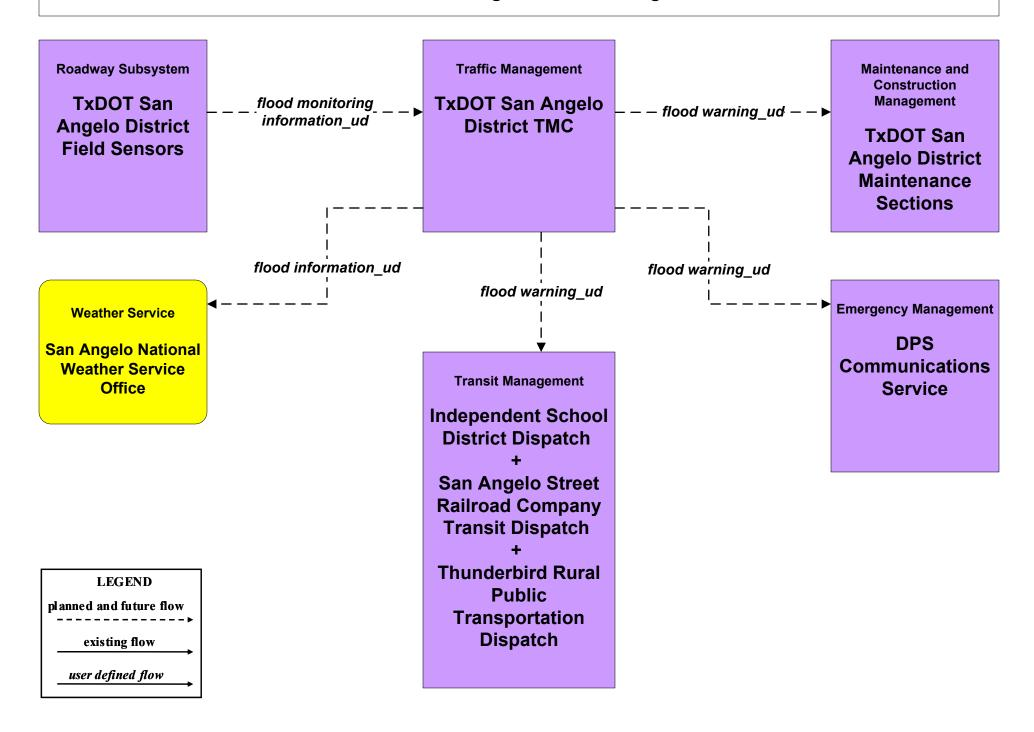




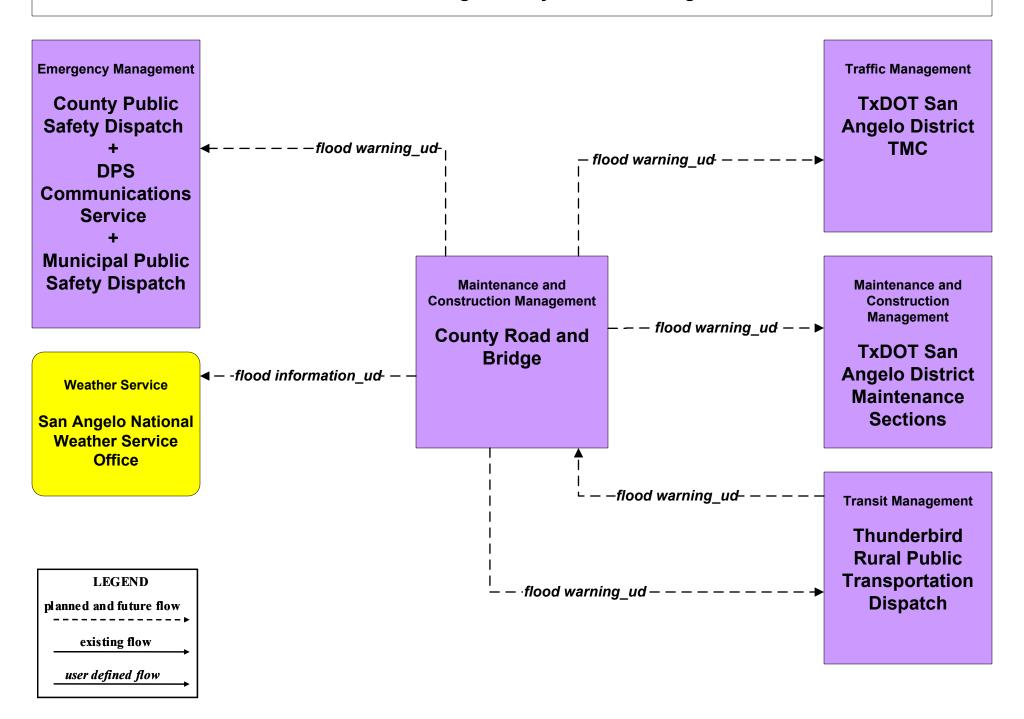
#### ATMS08 - Incident Management Flood Monitoring - City of San Angelo



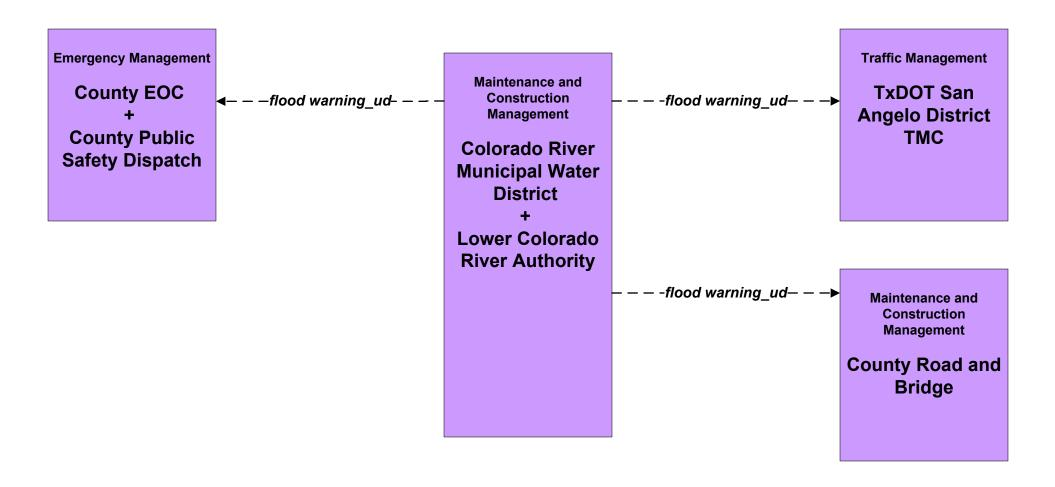
#### ATMS08 - Incident Management Flood Monitoring - TxDOT San Angelo

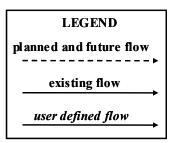


#### ATMS08 - Incident Management Flood Monitoring - County Road and Bridge

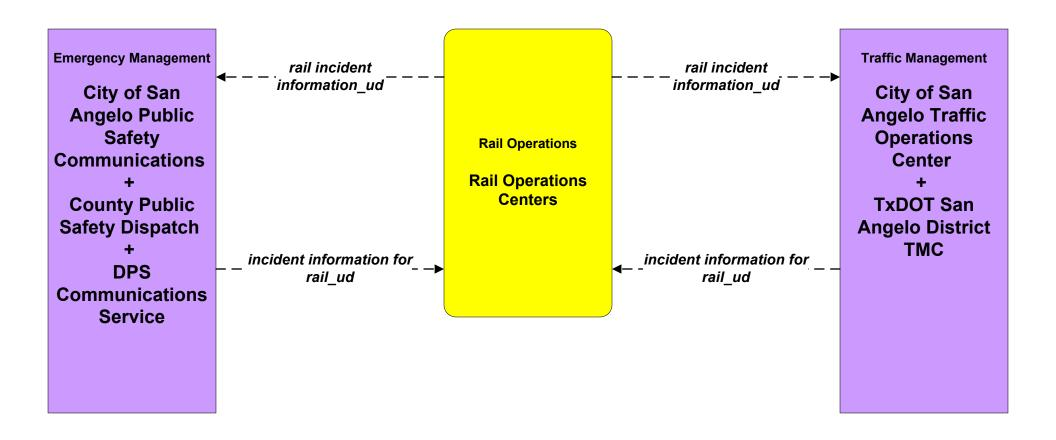


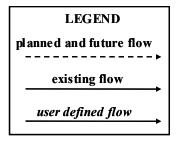
## ATMS08 - Incident Management Flood Monitoring - Colorado River Authority/ Water District



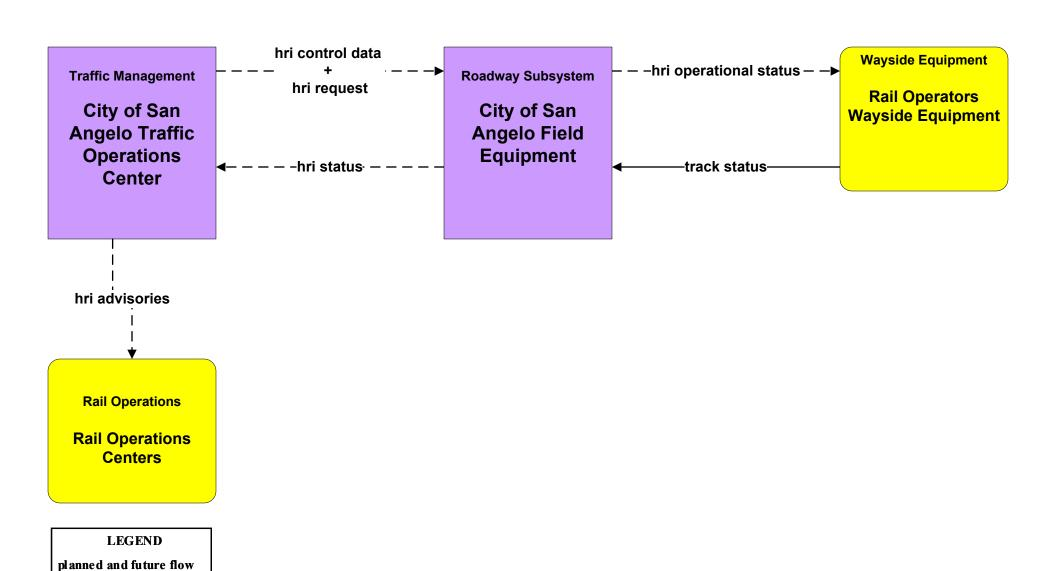


#### ATMS08 - Incident Management Rail Operations Coordination





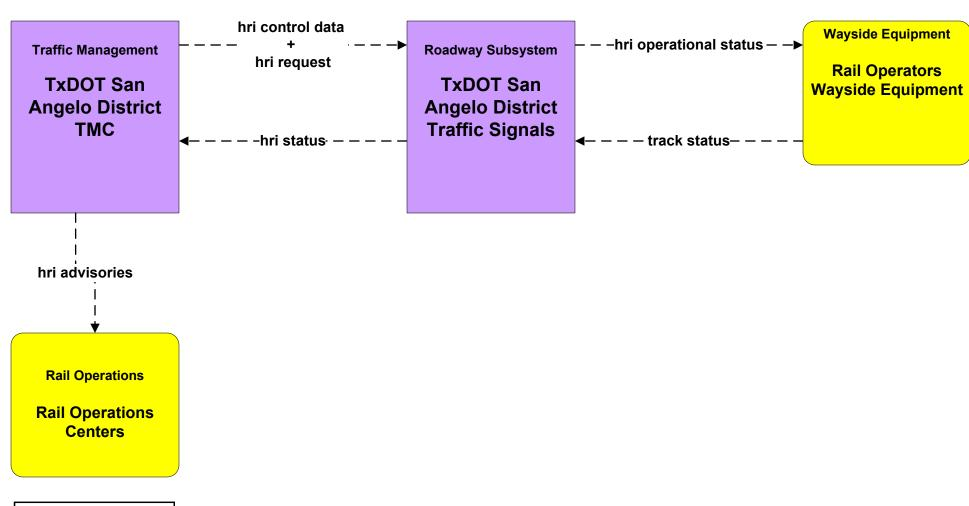
## ATMS13 - Standard Railroad Crossing City of San Angelo Traffic Operations Center



existing flow

user defined flow

## ATMS13 - Standard Railroad Crossing TxDOT San Angelo District TMC



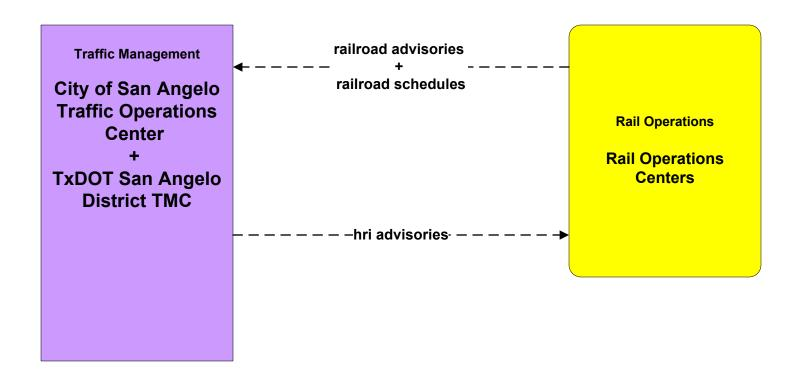
LEGEND

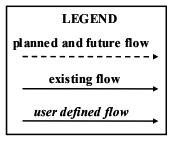
planned and future flow

existing flow

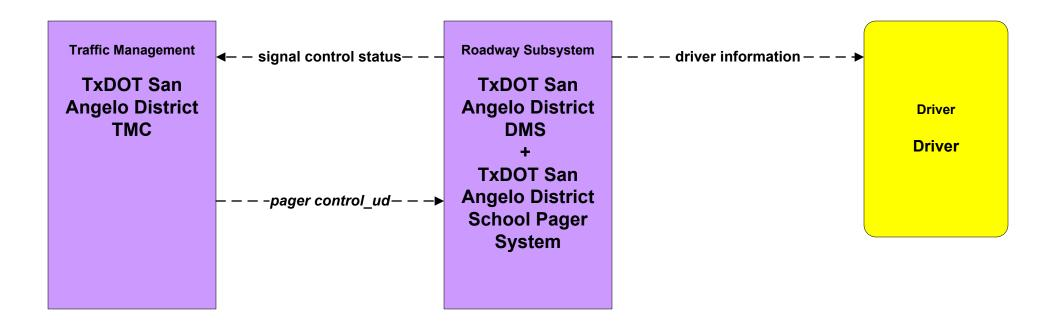
user defined flow

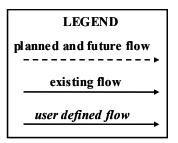
#### ATMS15 - Railroad Operations Coordination City of San Angelo Traffic Operations Center





## ATMS19 - Speed Monitoring TxDOT San Angelo District





#### ATMS22 - Red Light Running City of San Angelo

