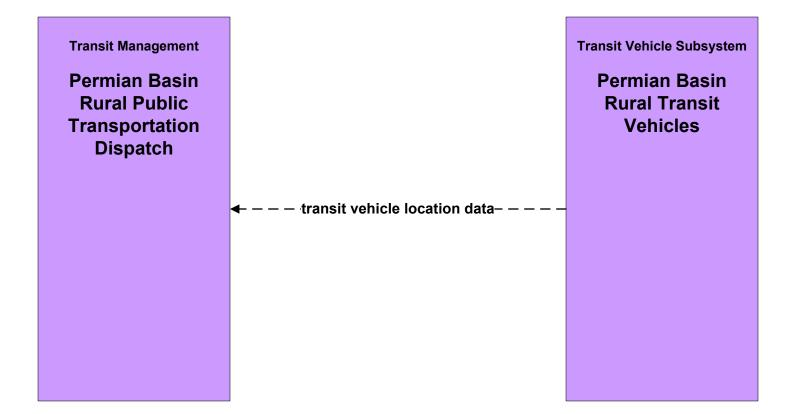
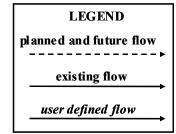
Permian Basin Regional ITS Architecture

Customized Market Package Diagrams

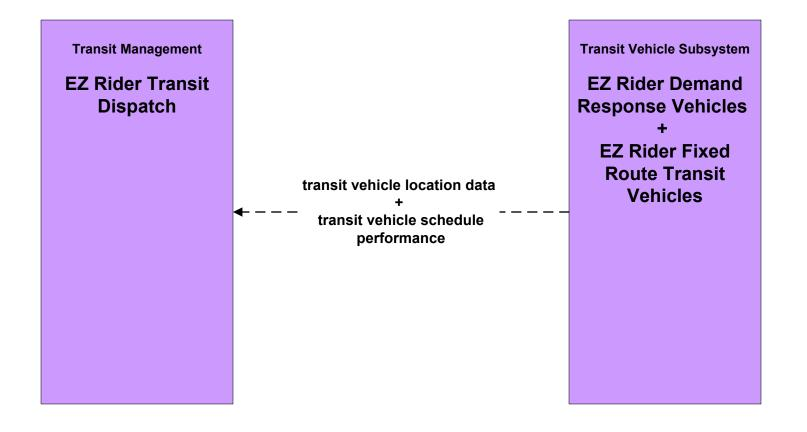
Advanced Public Transportation Systems (APTS)

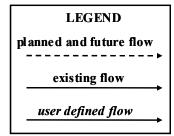
APTS1 - Transit Vehicle Tracking Permian Basin Rural Public Transportation



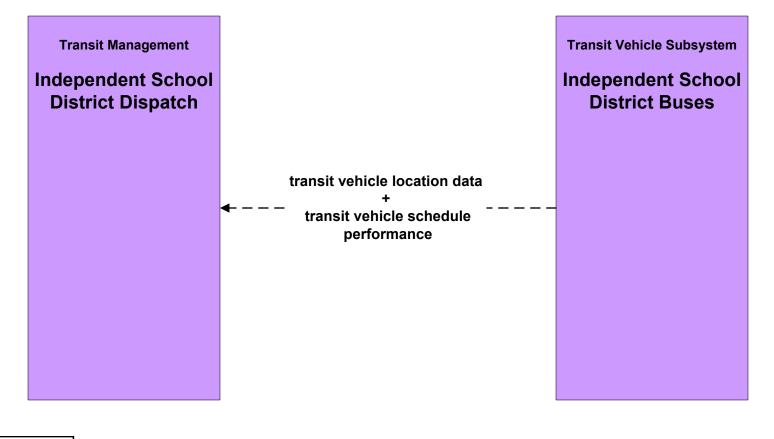


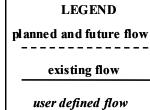
APTS1 - Transit Vehicle Tracking EZ Rider



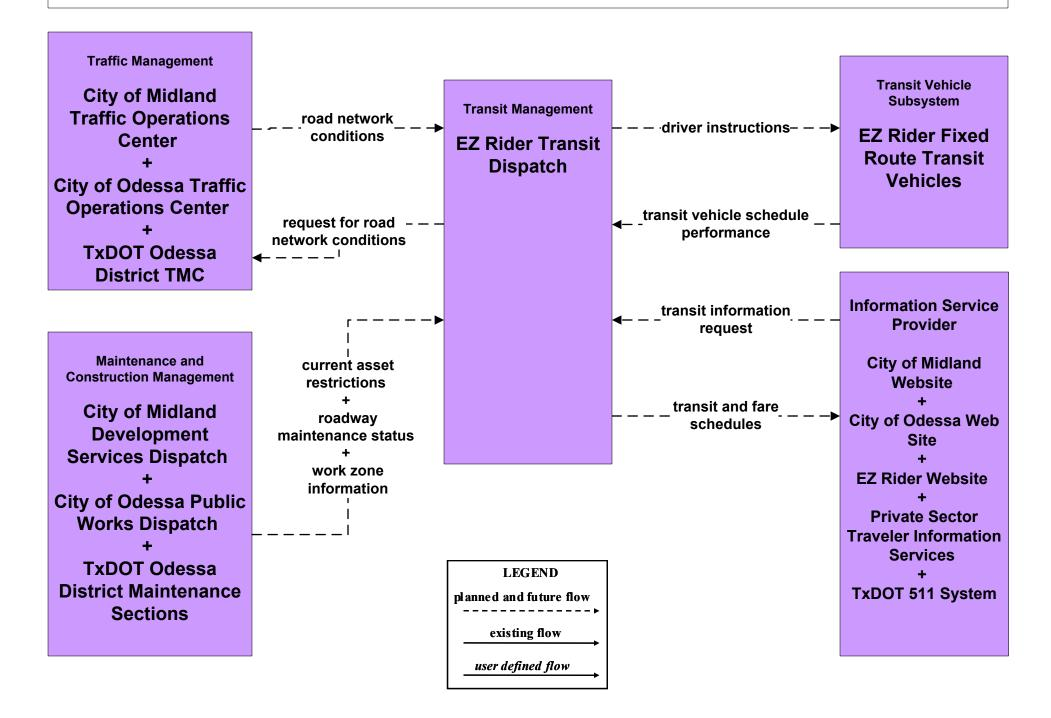


APTS1 - Transit Vehicle Tracking Independent School Districts

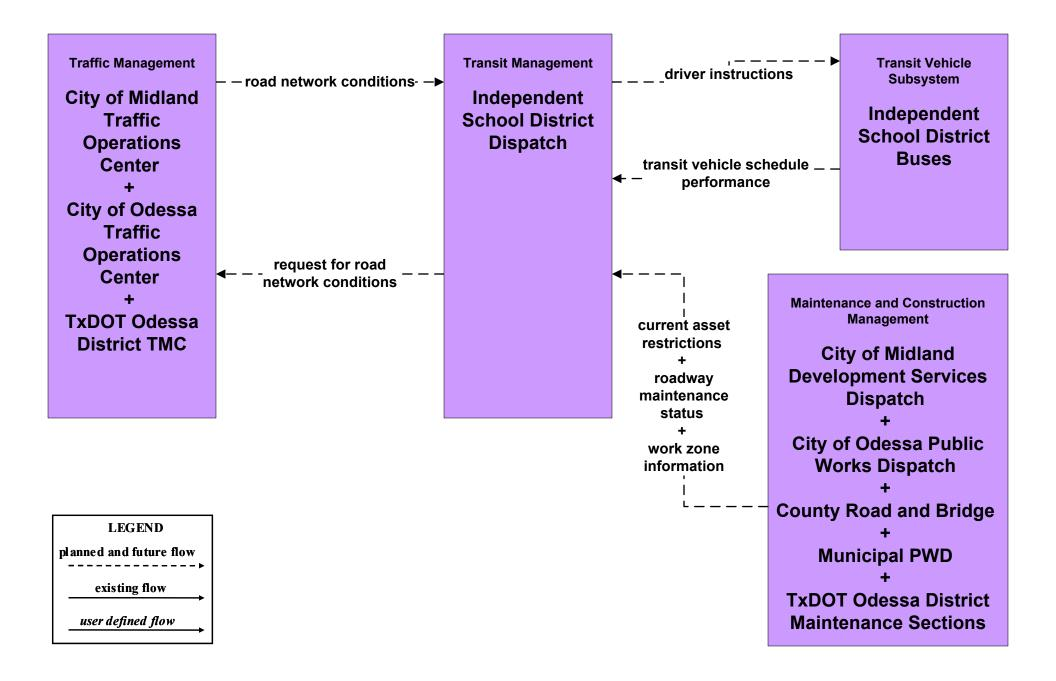




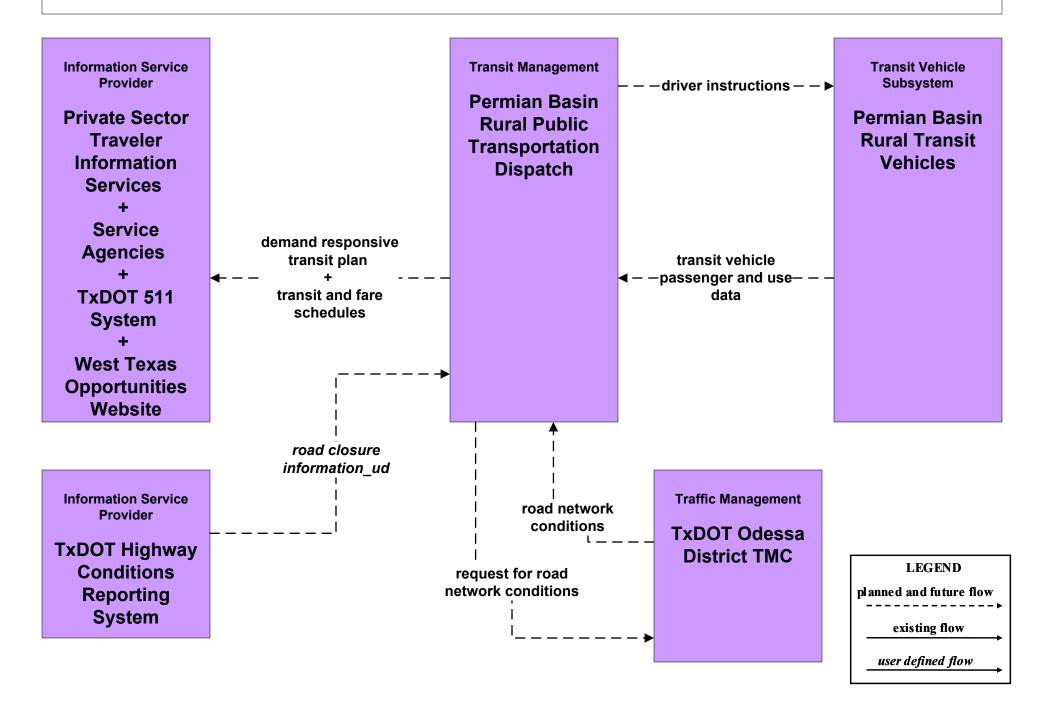
APTS2 - Transit Fixed-Route Operations EZ Rider



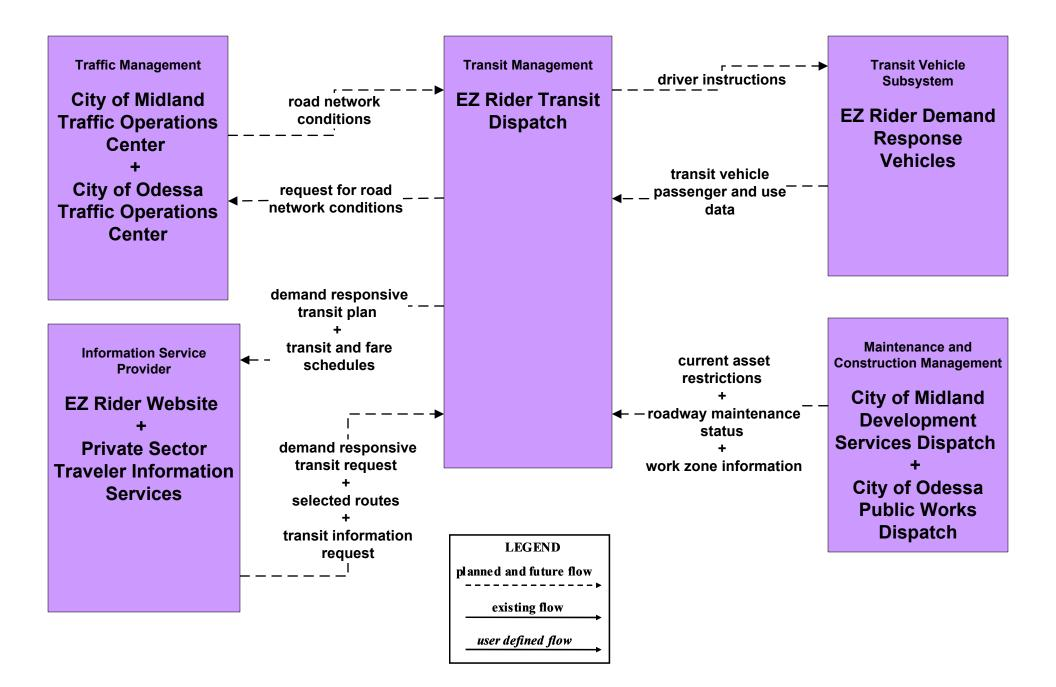
APTS2 - Transit Fixed-Route Operations Independent School Districts



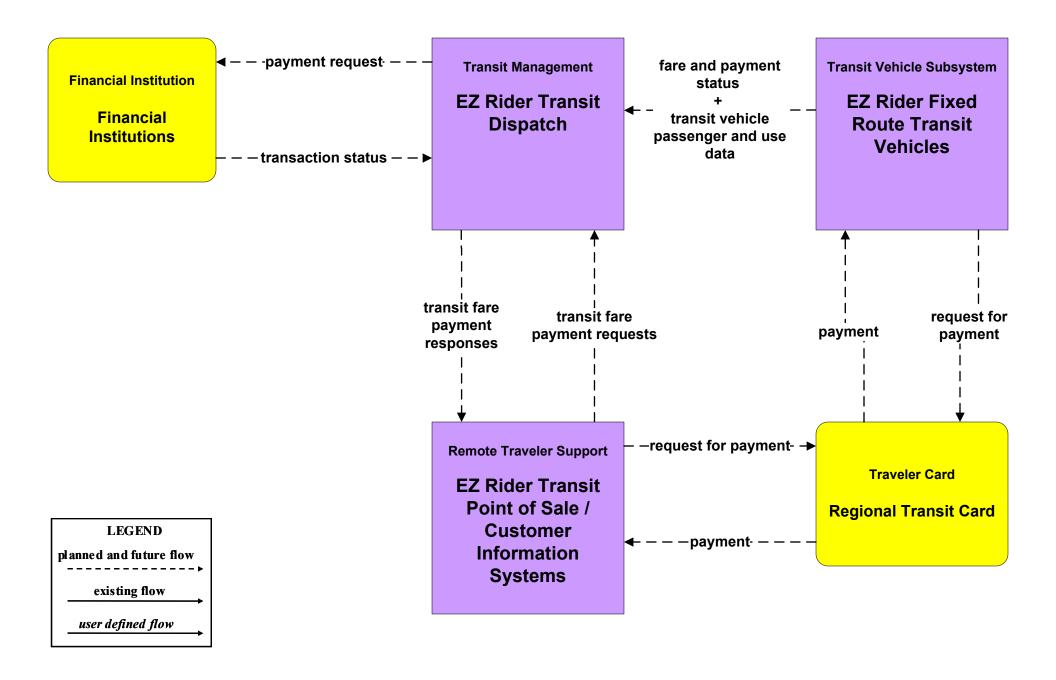
APTS3 - Demand Response Operations Permian Basin Rural Public Transportation



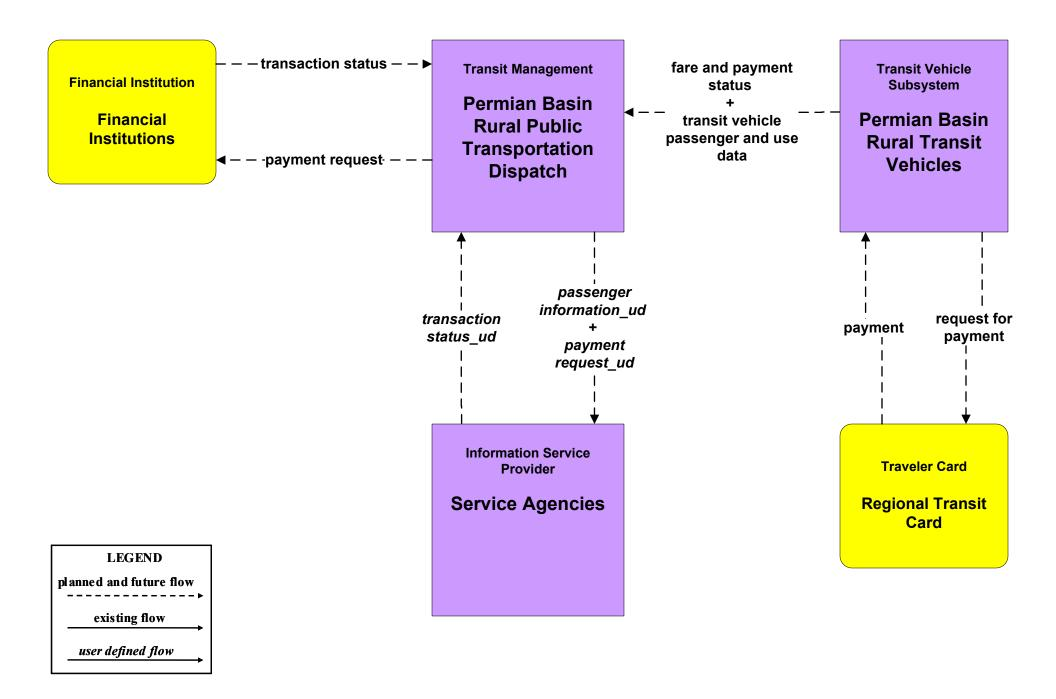
APTS3 - Demand Response Operations EZ Rider Demand Response



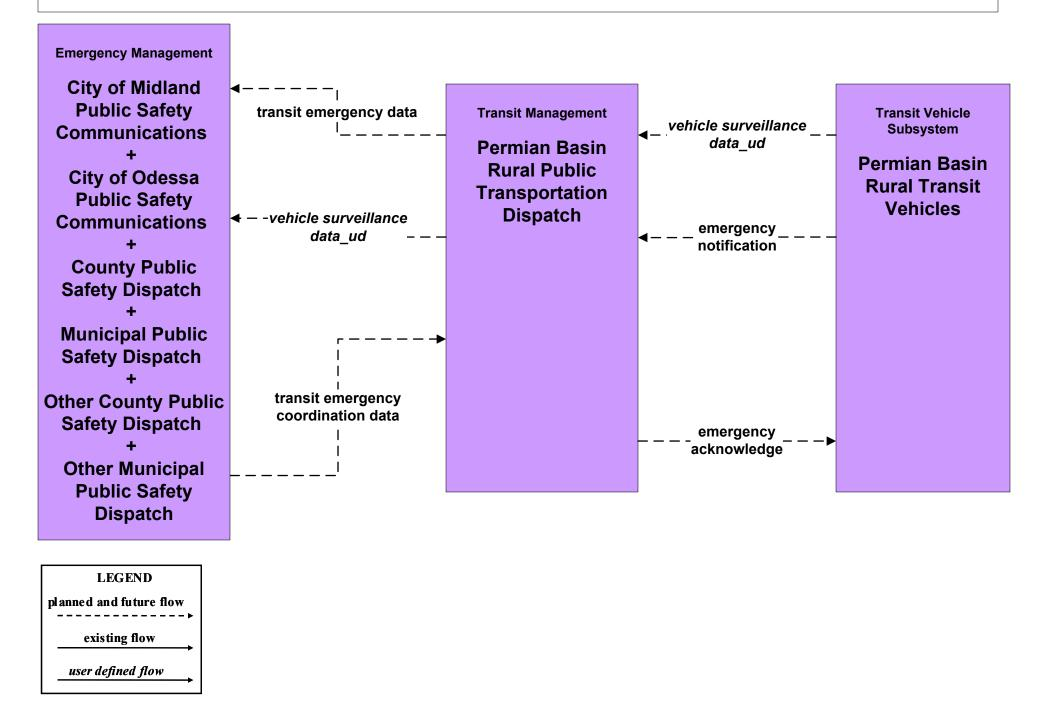
APTS4 - Transit Passenger and Fare Payment EZ Rider



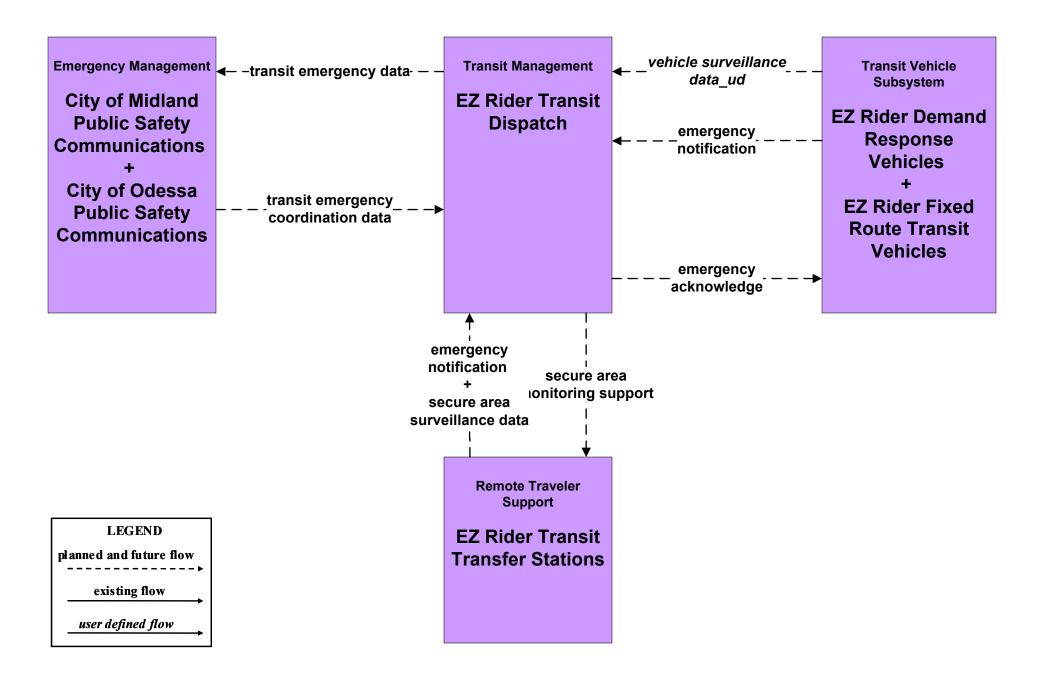
APTS4 - Transit Passenger and Fare Payment Permian Basin Rural Transit



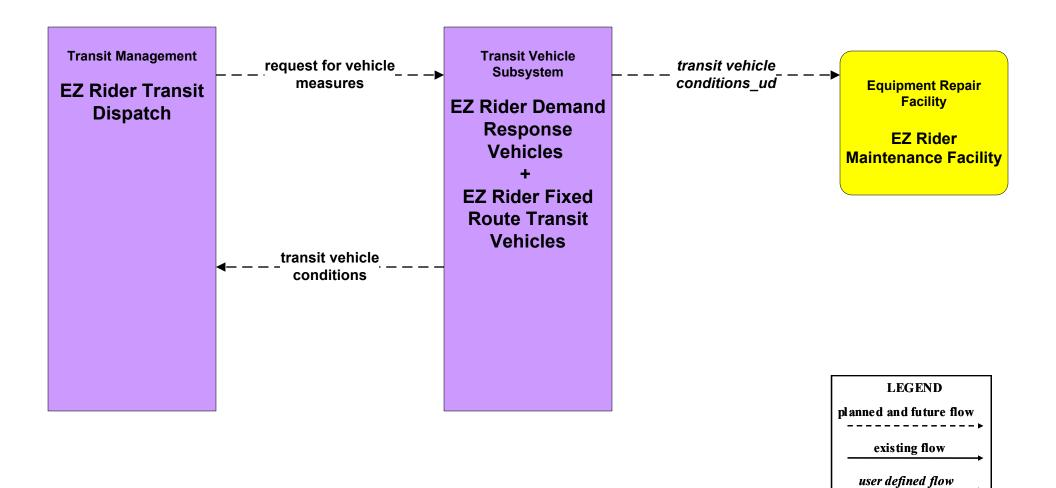
APTS5 - Transit Security Permian Basin Rural Transit



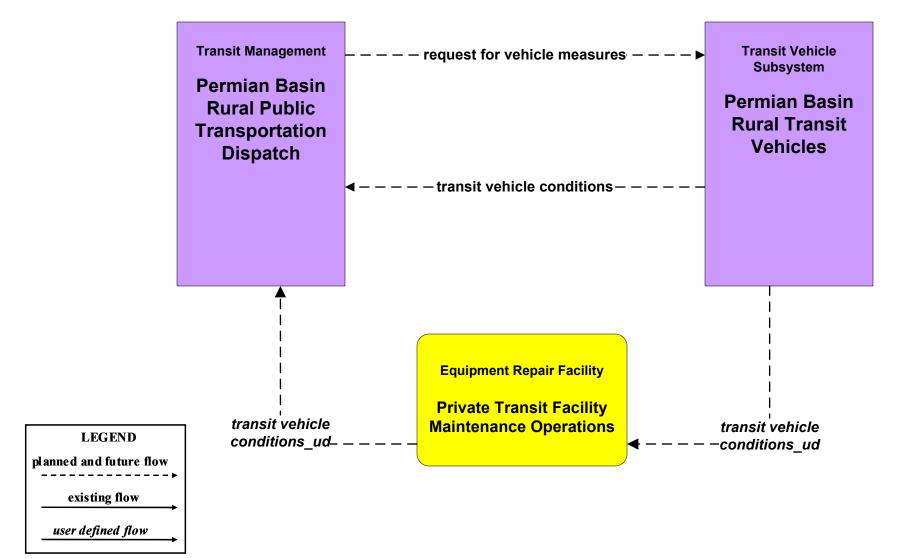
APTS5 - Transit Security EZ Rider



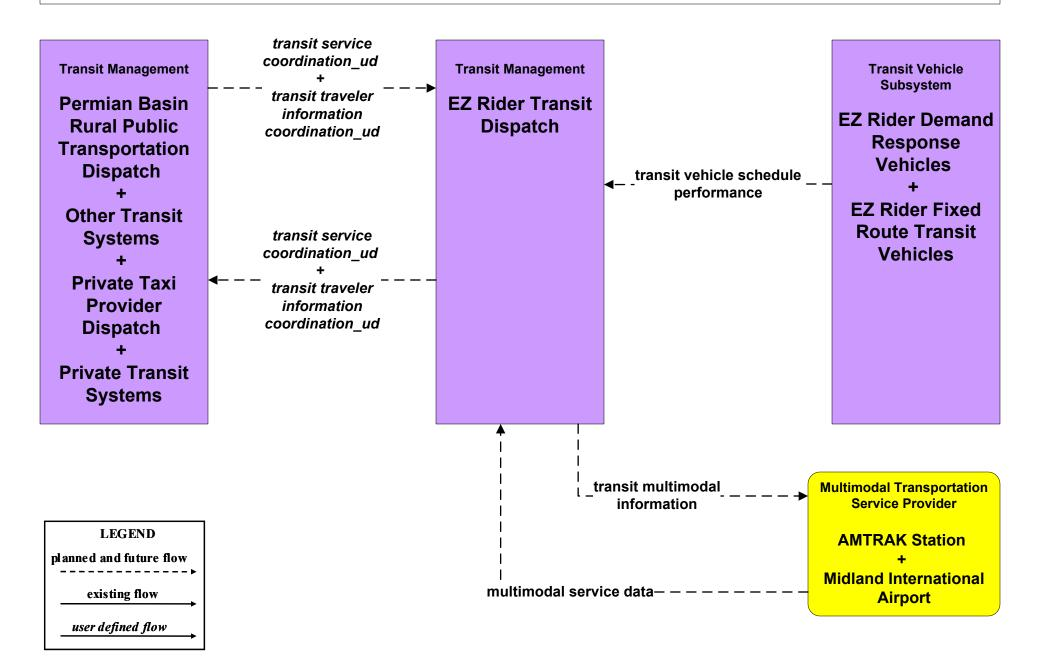
APTS6 - Transit Vehicle Maintenance EZ Rider



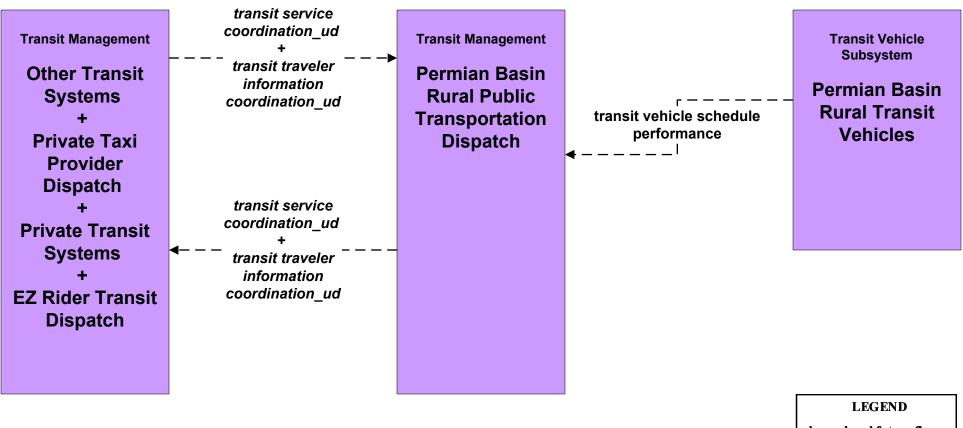
APTS6 - Transit Vehicle Maintenance Permian Basin Rural Transit

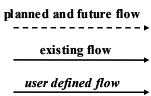


APTS7 - Multimodal Coordination EZ Rider

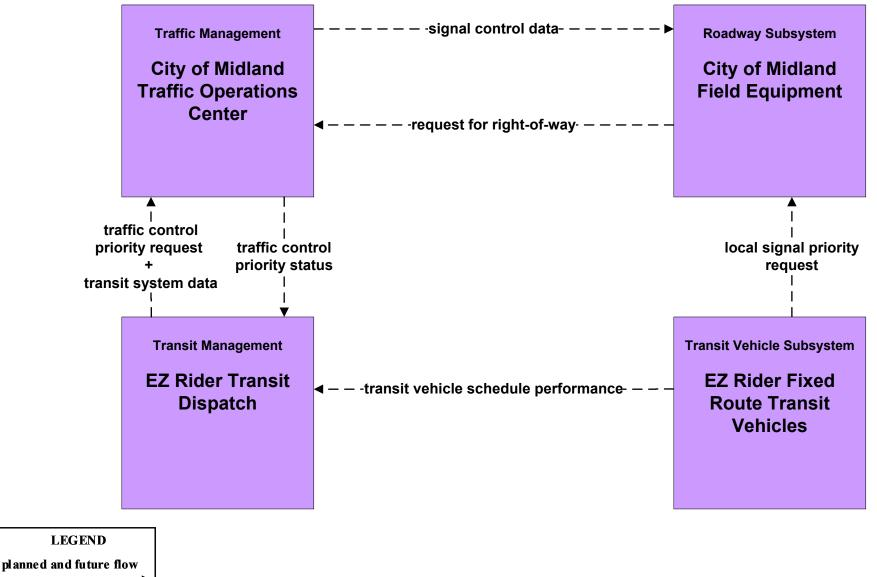


APTS7 - Multimodal Coordination Permian Basin Rural Transit





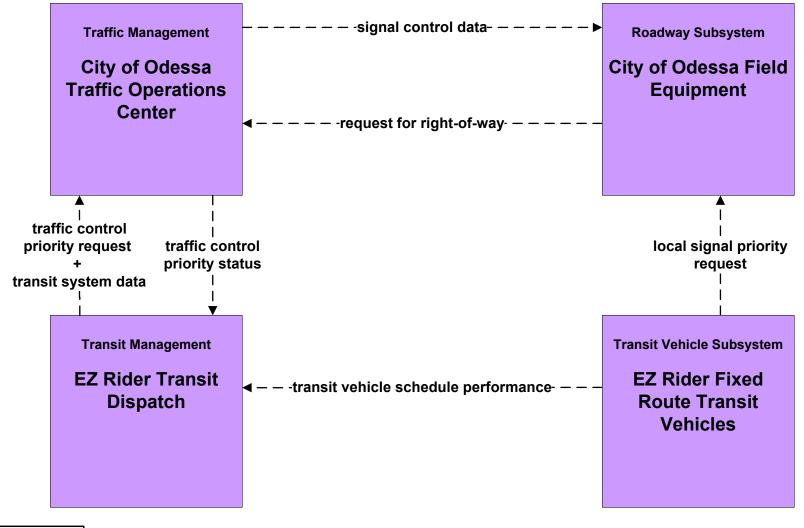
APTS7 - Multimodal Coordination EZ Rider

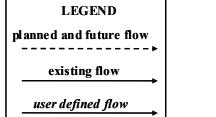


existing flow

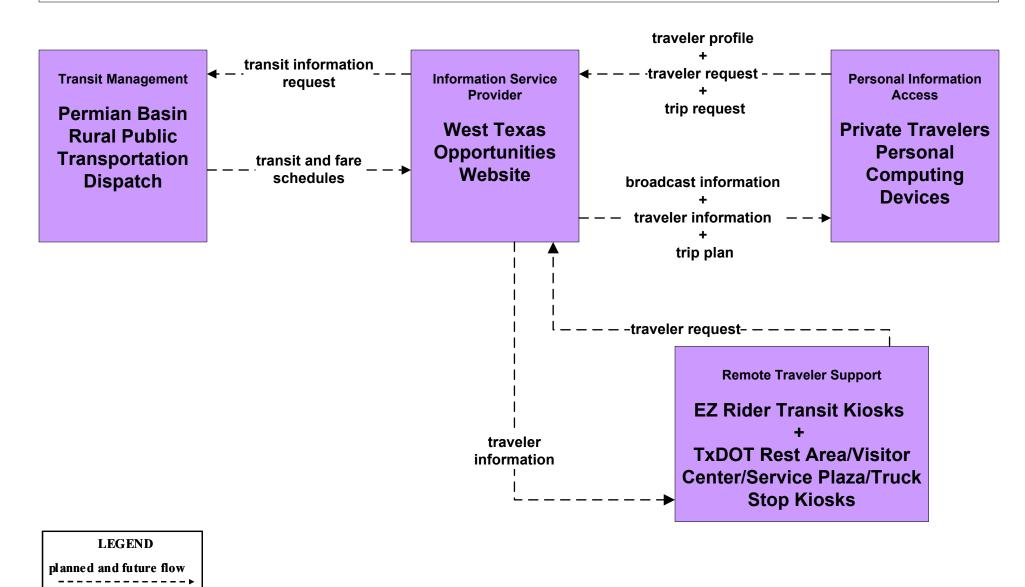
user defined flow

APTS7 - Multimodal Coordination EZ Rider





APTS8 - Transit Traveler Information Permian Basin Rural Transit



ariating flore

existing flow

user defined flow

