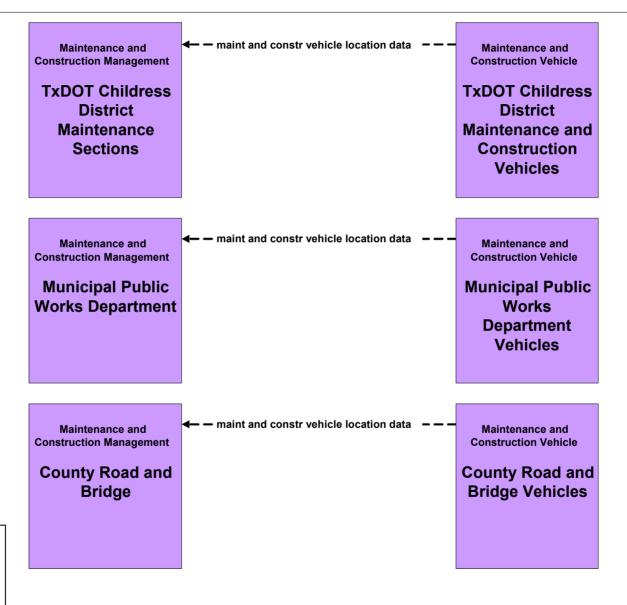
# Childress, TX Regional ITS Architecture Customized Market Package Diagrams Maintenance and Construction (MC)

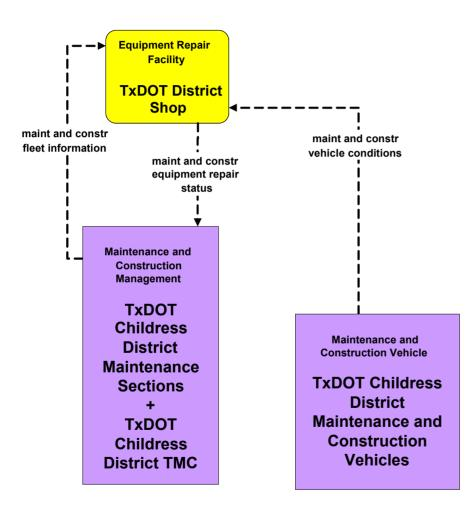
### MC01 - Maintenance and Construction Vehicle Tracking TxDOT Childress District Maintenance Sections



planned/future flow

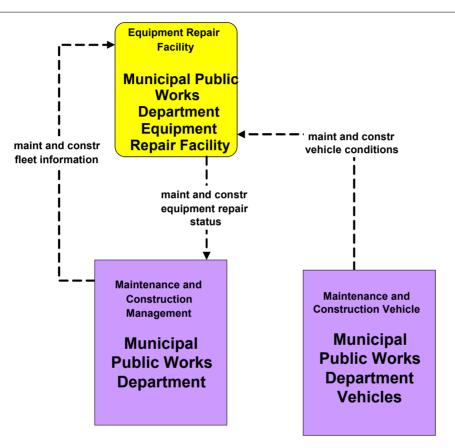
existing flow user defined flow

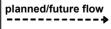
# MC02 - Maintenance and Construction Vehicle Maintenance TxDOT Childress District TMC & Maintenance Sections



existing flow

# MC02 - Maintenance and Construction Vehicle Maintenance Municipal Public Works Department

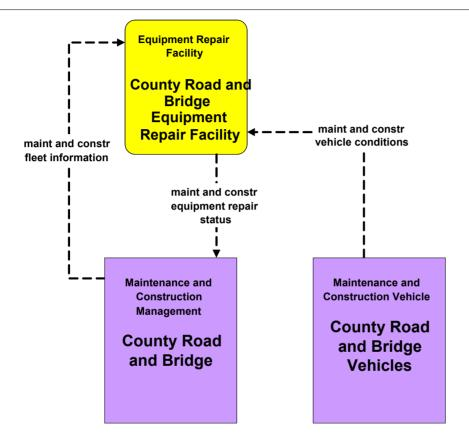


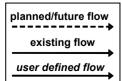


existing flow

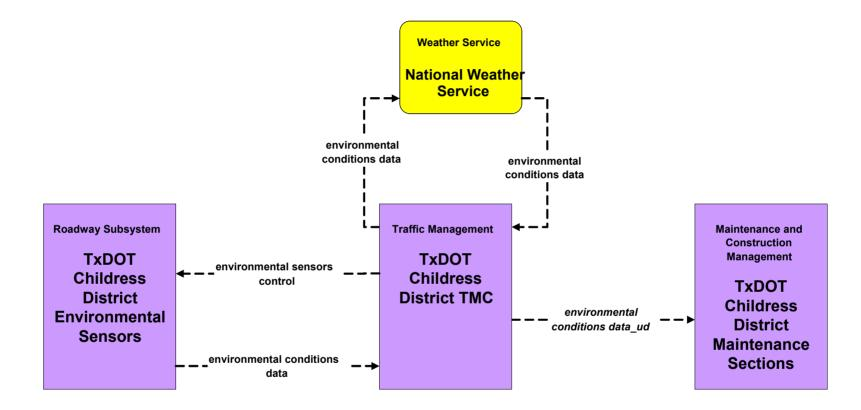
user defined flow

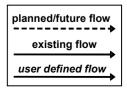
#### MC02 - Maintenance and Construction Vehicle Maintenance County Road and Bridge

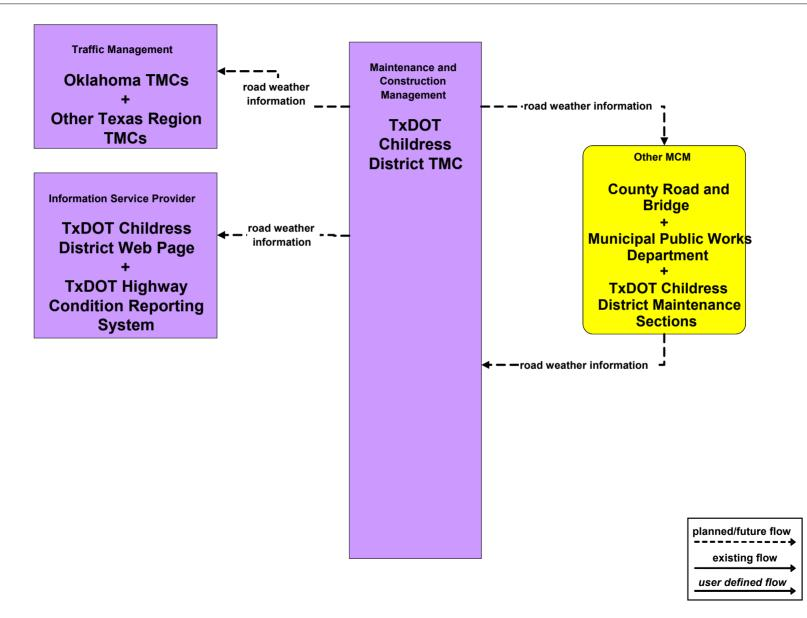




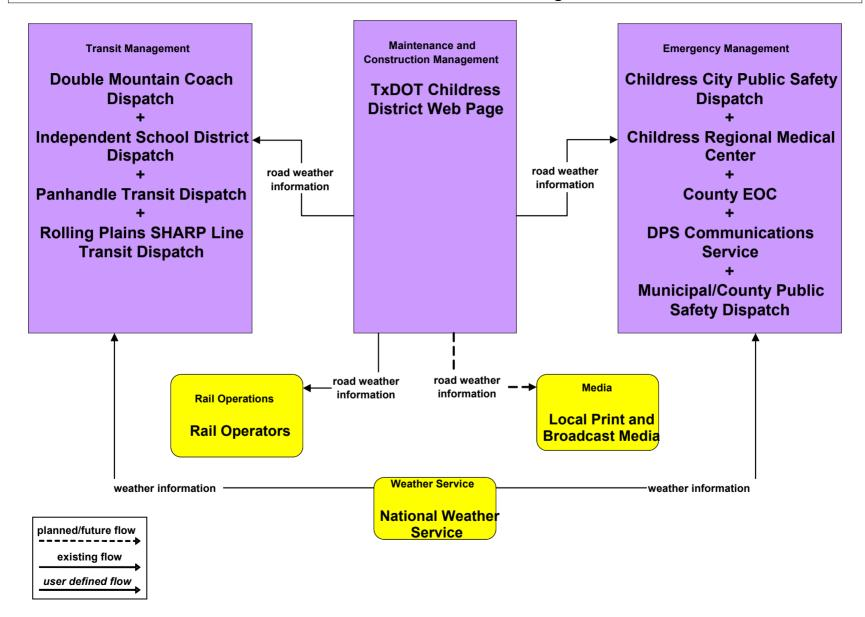
## MC03 - Road Weather Data Collection TxDOT Childress District TMC



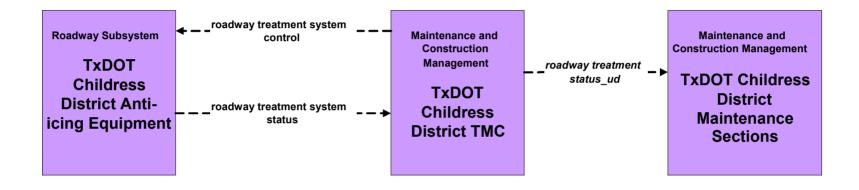


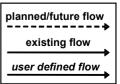


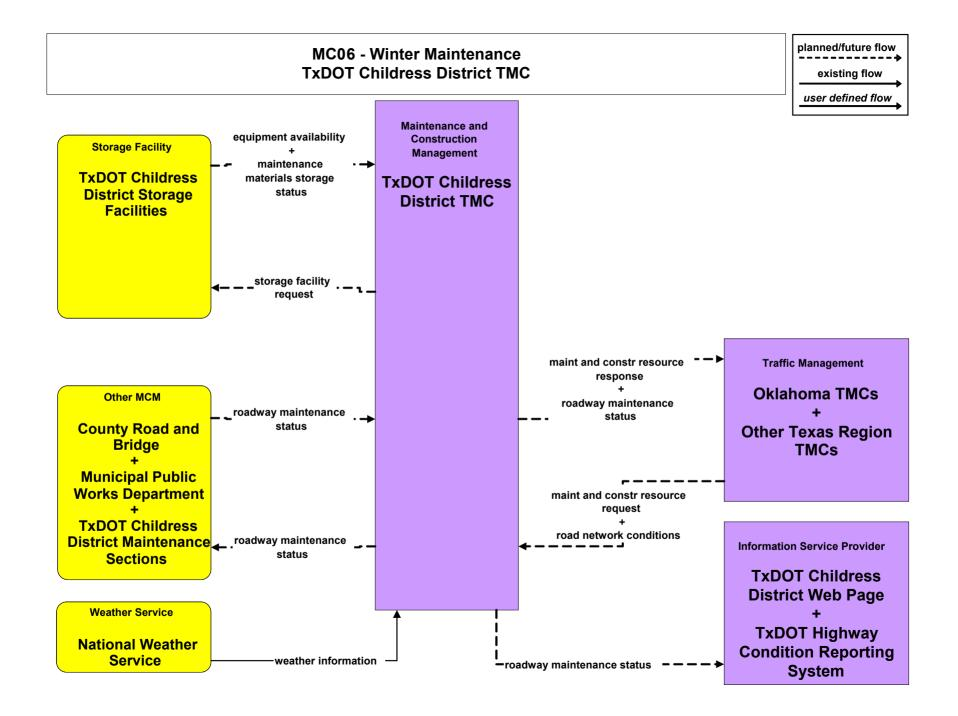
#### MC04 - Weather Information Processing and Distribution TxDOT Childress District Web Page



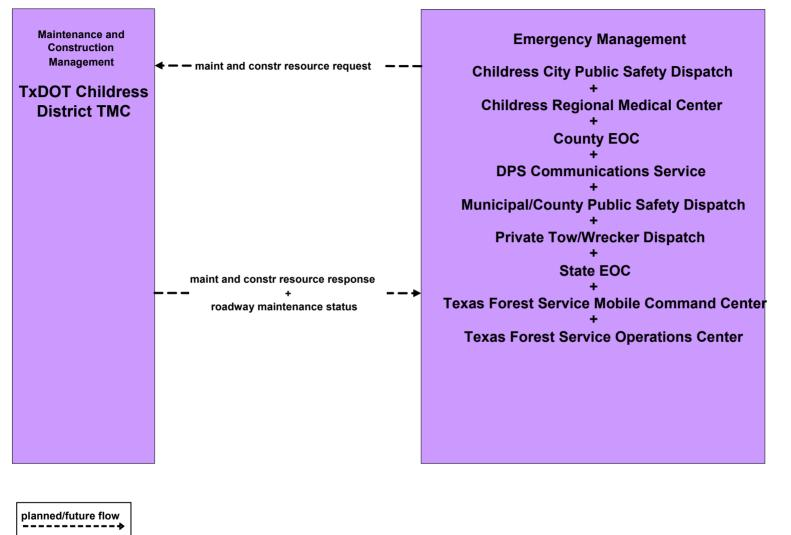
## MC05 - Roadway Automated Treatment TxDOT Childress District TMC







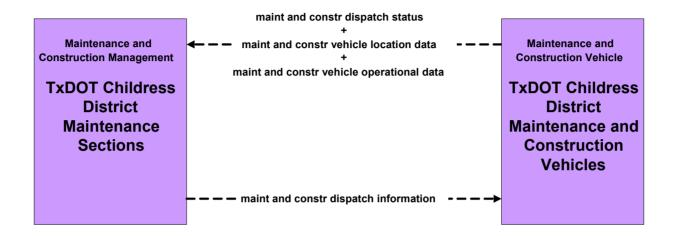
# MC06 - Winter Maintenance TxDOT Childress District TMC

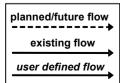


existing flow

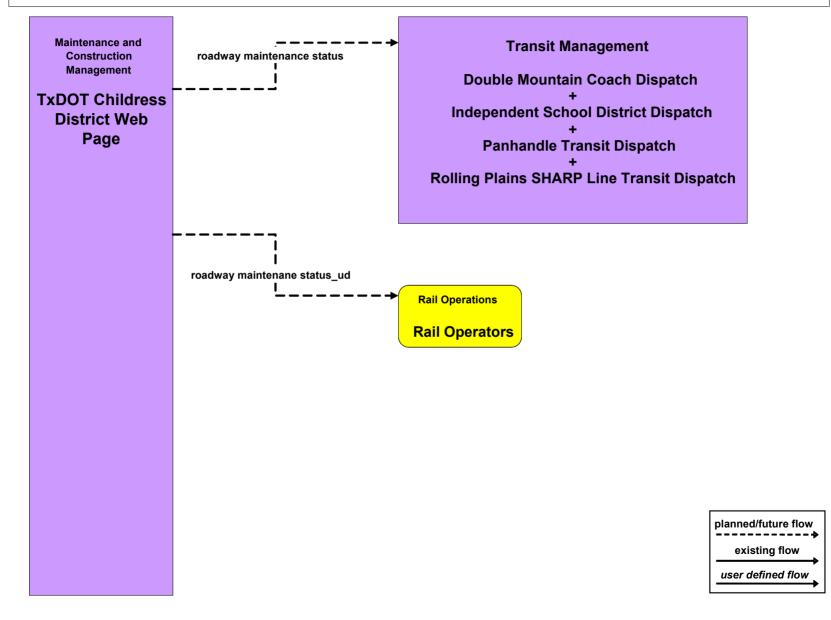
user defined flow

### MC06 - Winter Maintenance TxDOT Childress District TMC

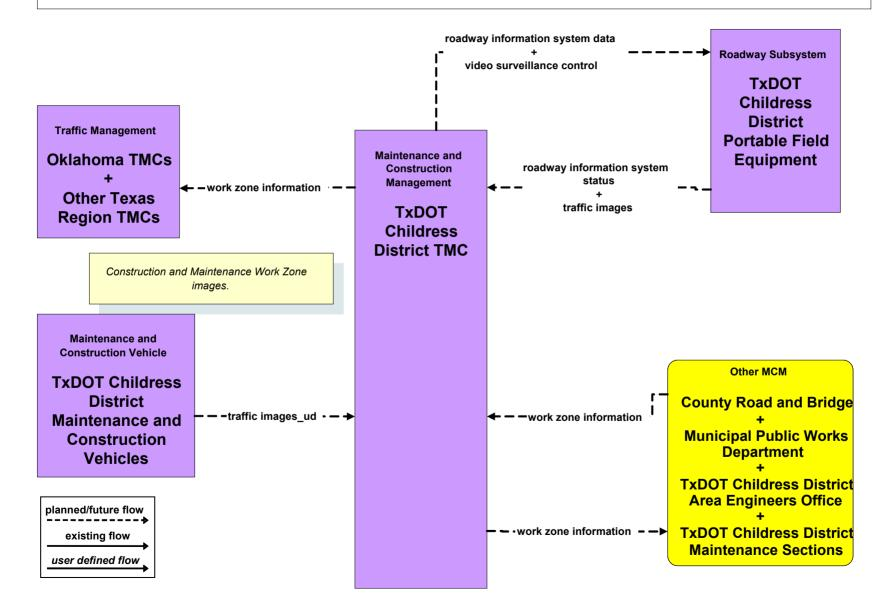


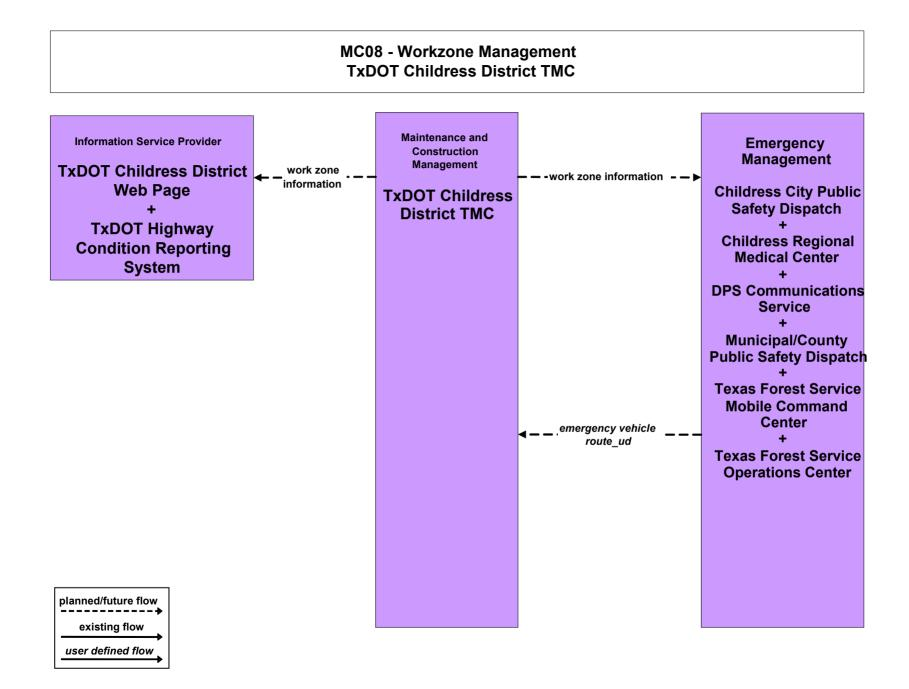


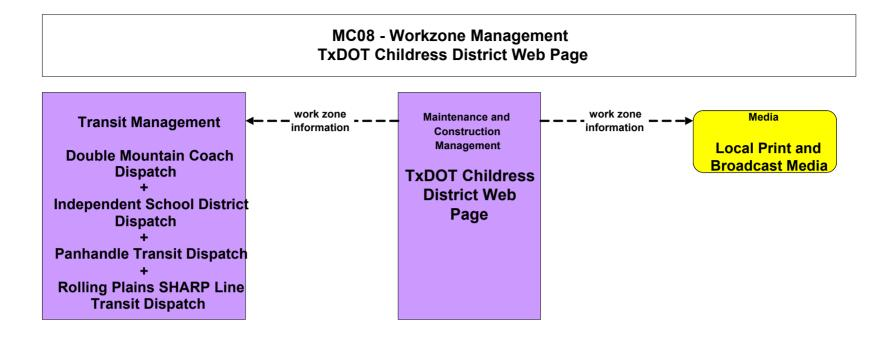
# MC06 - Winter Maintenance TxDOT Childress District Web Page

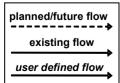


# MC08 - Workzone Management Construction and Maintenance Work Zones: TxDOT Childress District

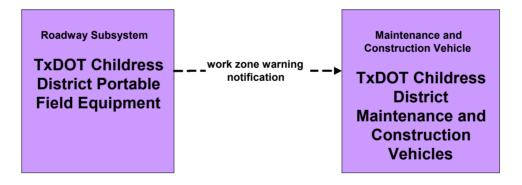








#### MC09 - Workzone Safety Monitoring TxDOT Childress District Portable Field Equipment



## MC10 - Maintenance and Construction Activity Coordination TxDOT Childress District TMC

