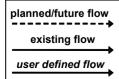
Childress, TX Regional ITS Architecture

Customized Market Package Diagrams

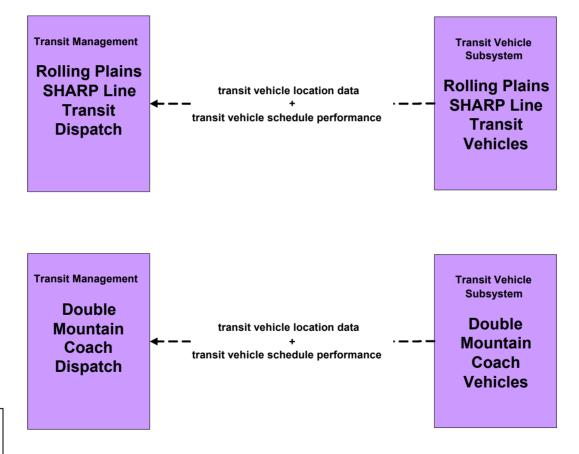
Advanced Public Transportation Systems (APTS)

APTS1 - Transit Vehicle Tracking Independent School District Dispatch





APTS1 - Transit Vehicle Tracking Rolling Plains SHARP Line and Double Mountain Coach



existing flow

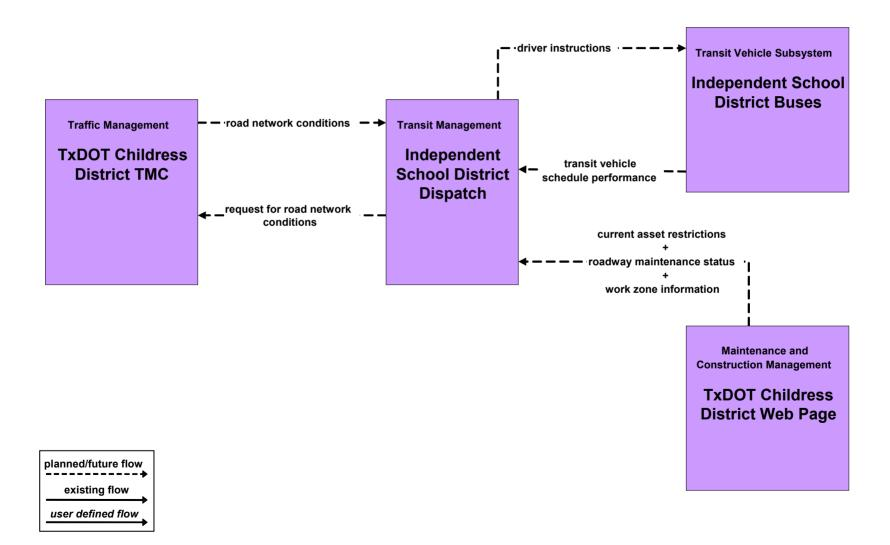
APTS1 - Transit Vehicle Tracking Panhandle Transit



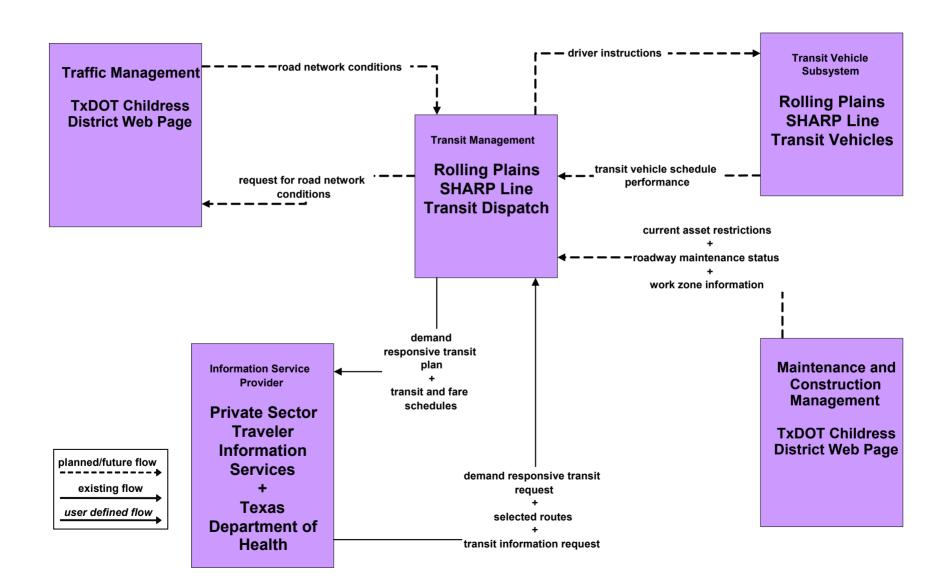
planned/future flow -----→ existing flow

user defined flow

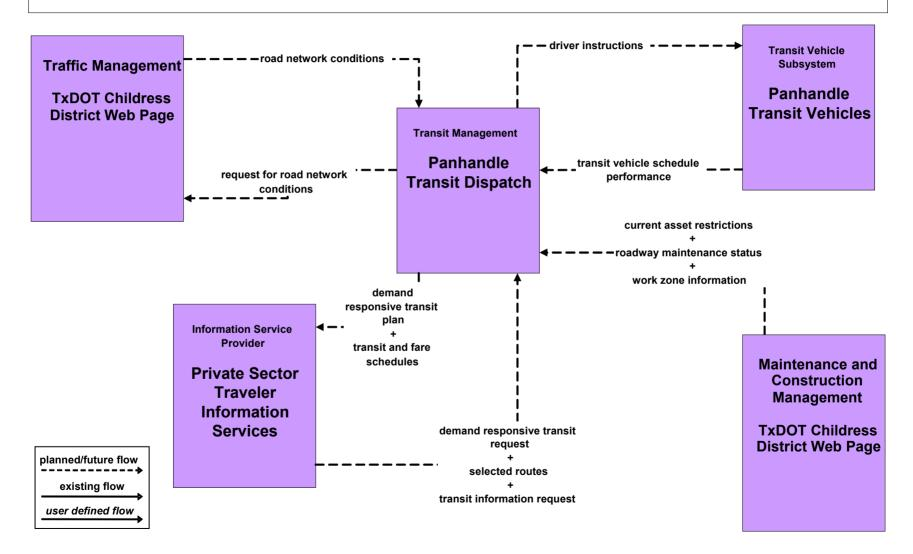
APTS2 - Transit Fixed-Route Operations Independent School Districts



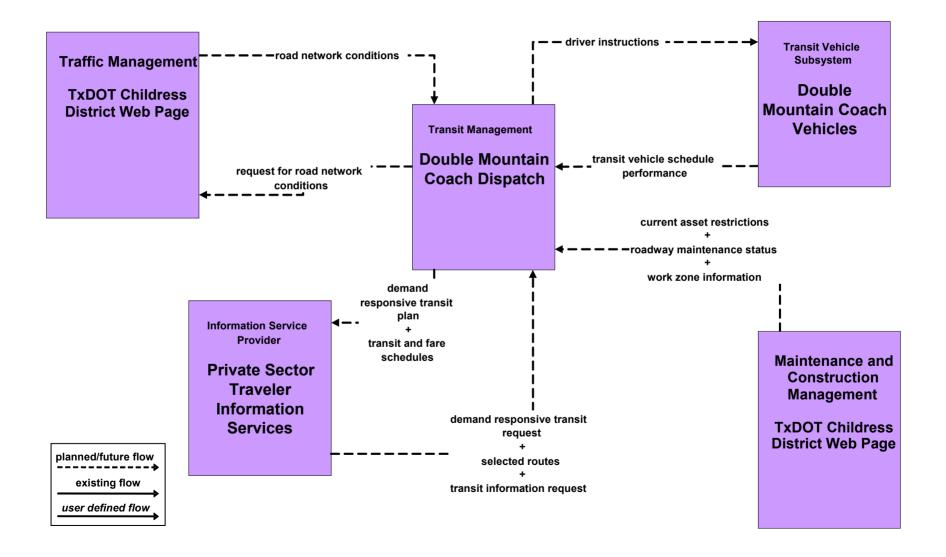
APTS3 - Demand Response Transit Operations Rolling Plains SHARP Line



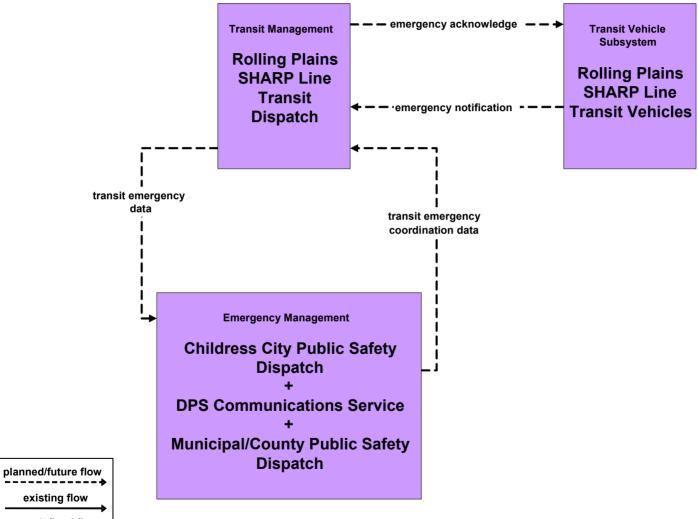
APTS3 - Demand Response Transit Operations Panhandle Transit



APTS3 - Demand Response Transit Operations Double Mountain Coach

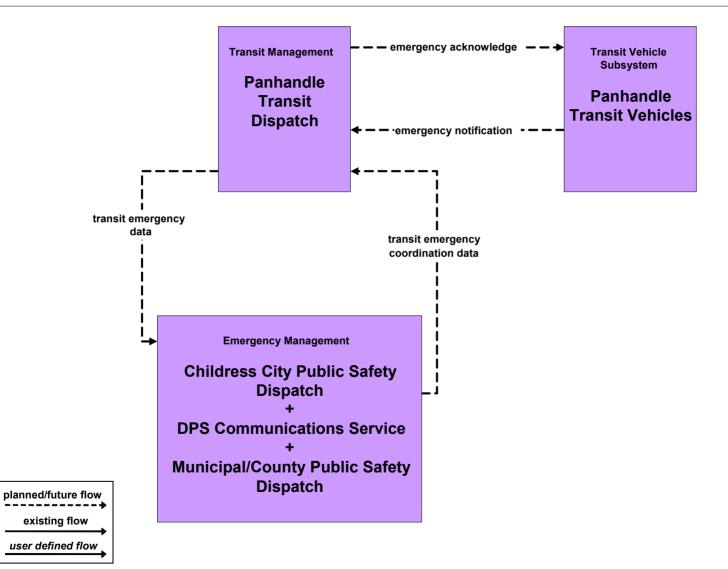


APTS5 - Transit Security Rolling Plains SHARP Line

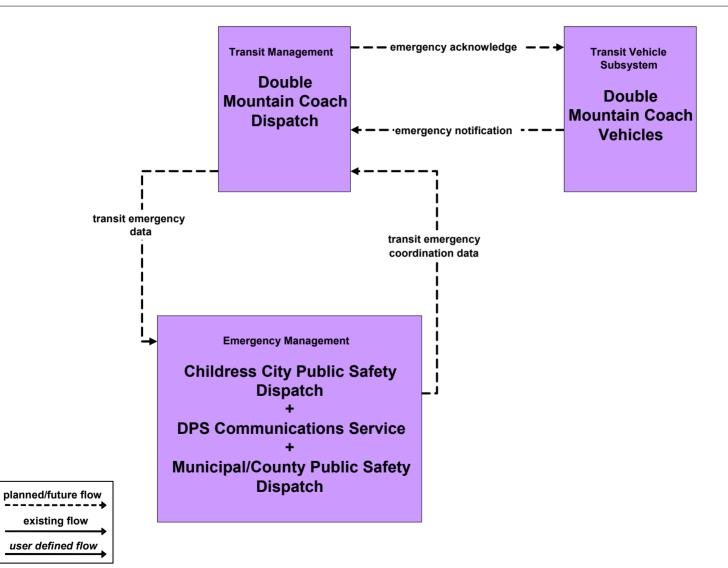


user defined flow

APTS5 - Transit Security Panhandle Transit



APTS5 - Transit Security Double Mountain Coach



APTS8 - Transit Traveler Information Brokerage Project Public Transportation Telephone System/ Rolling Plains SHARP Line

