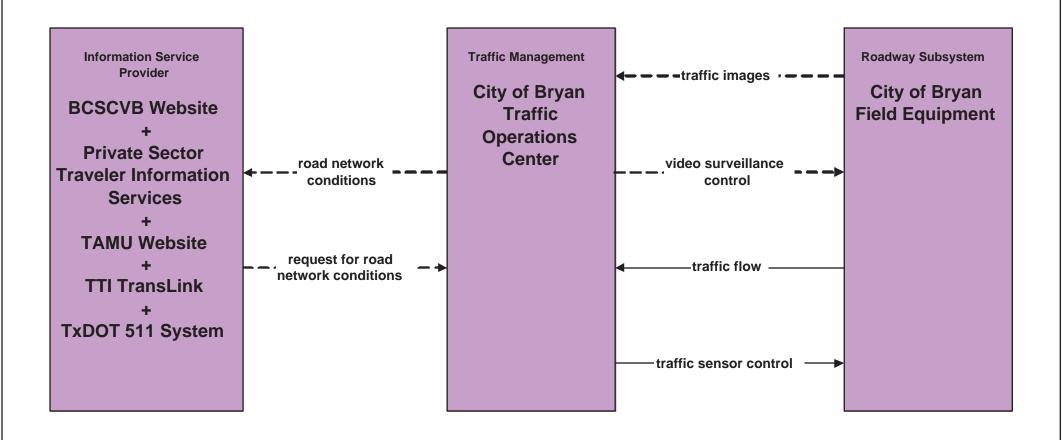
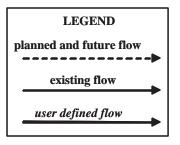
Brazos Valley Regional ITS Architecture

Customized Market Package Diagrams

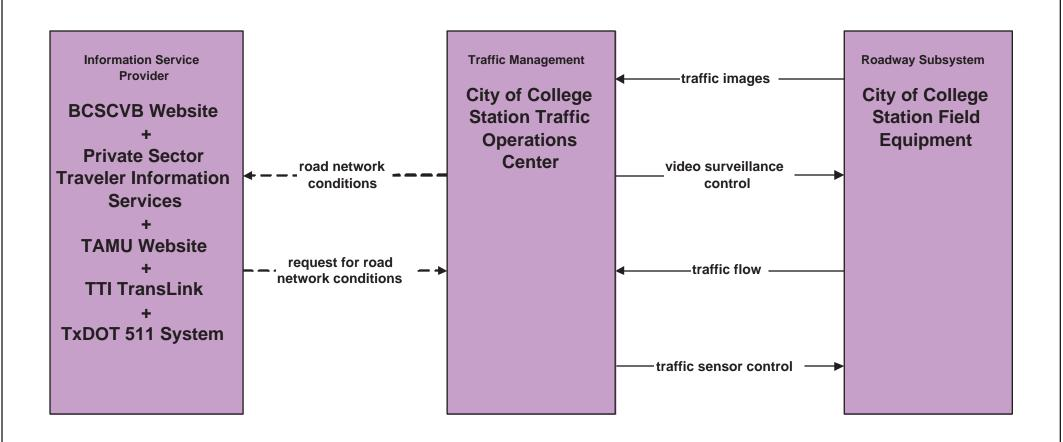
Advanced Traffic Management Systems (ATMS)

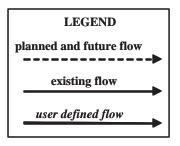
ATMS01 - Network Surveillance City of Bryan Traffic Operations Center



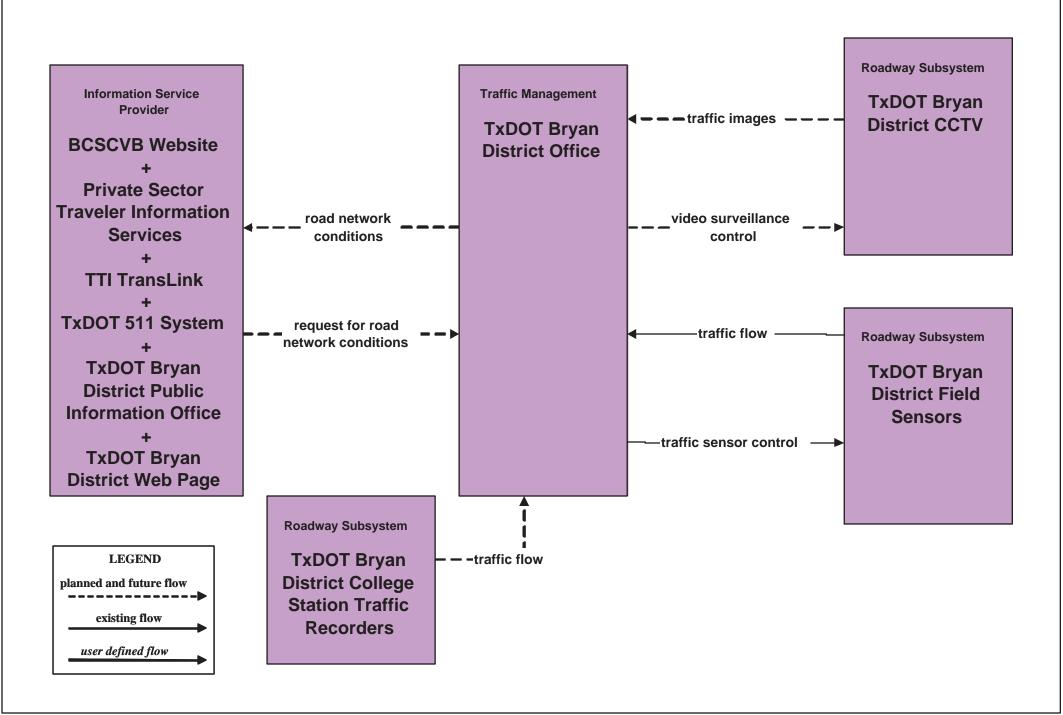


ATMS01 - Network Surveillance City of College Station Traffic Operations Center

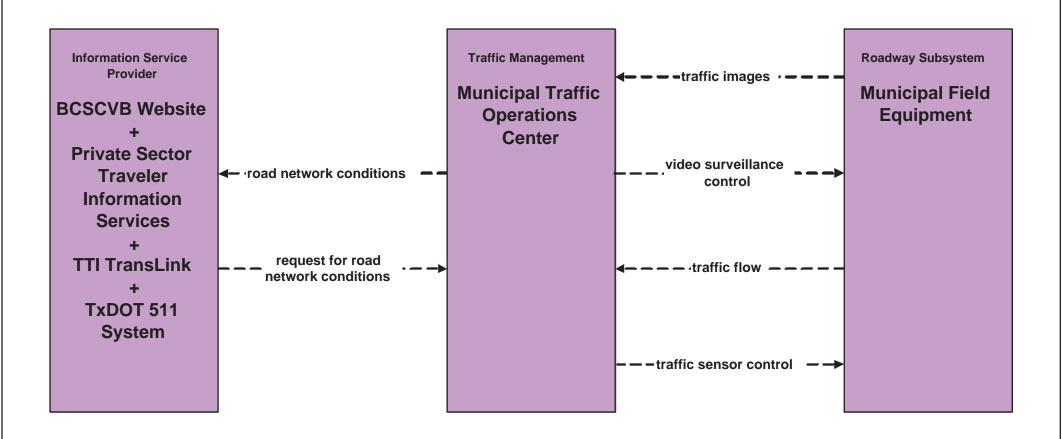


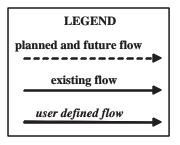


ATMS01 - Network Surveillance TxDOT Bryan District Office

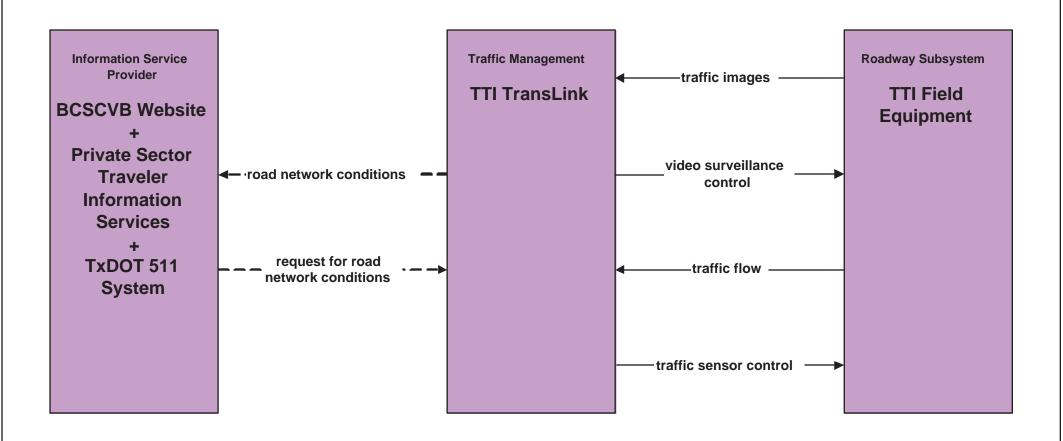


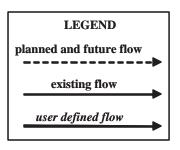
ATMS01 - Network Surveillance Municipal Traffic Operations Center



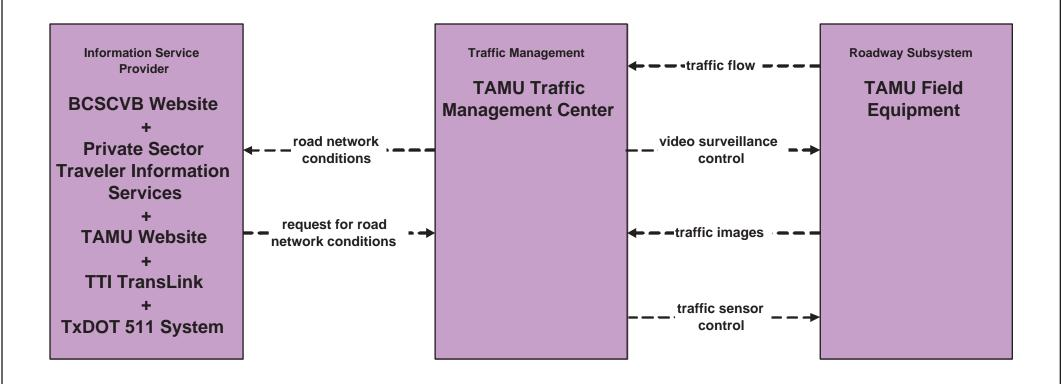


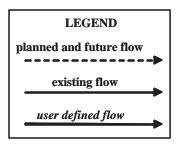
ATMS01 - Network Surveillance TTI TransLink



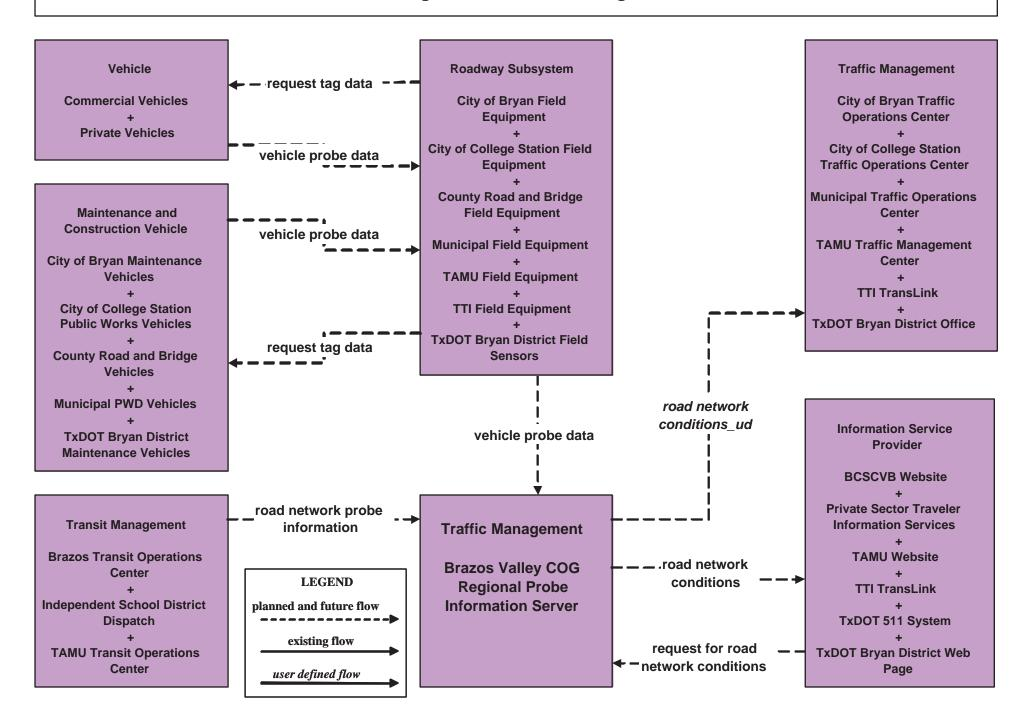


ATMS01 - Network Surveillance TAMU Traffic Management Center

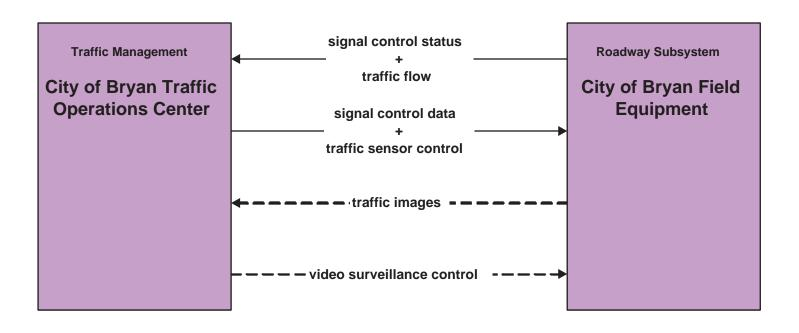


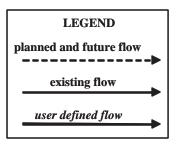


ATMS02 - Probe Surveillance Regional Probe Monitoring

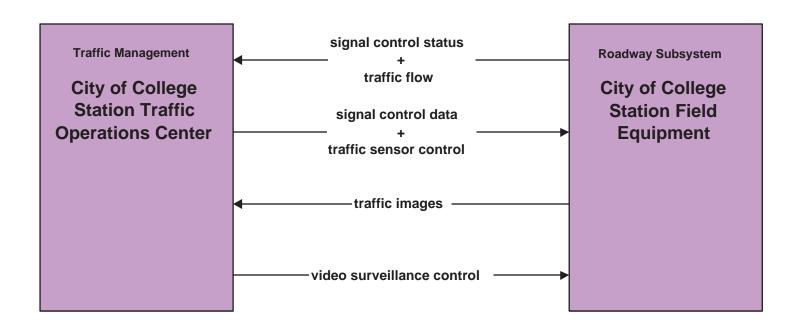


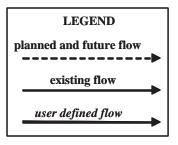
ATMS 03 - Surface Street Control City of Bryan Traffic Signal System



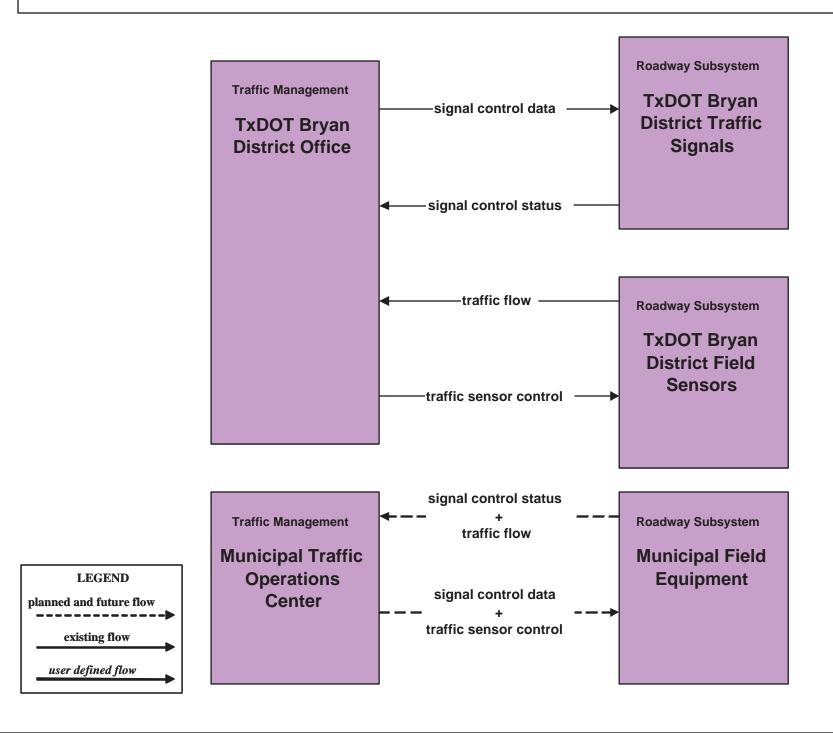


ATMS 03 - Surface Street Control City of College Station Traffic Signal System

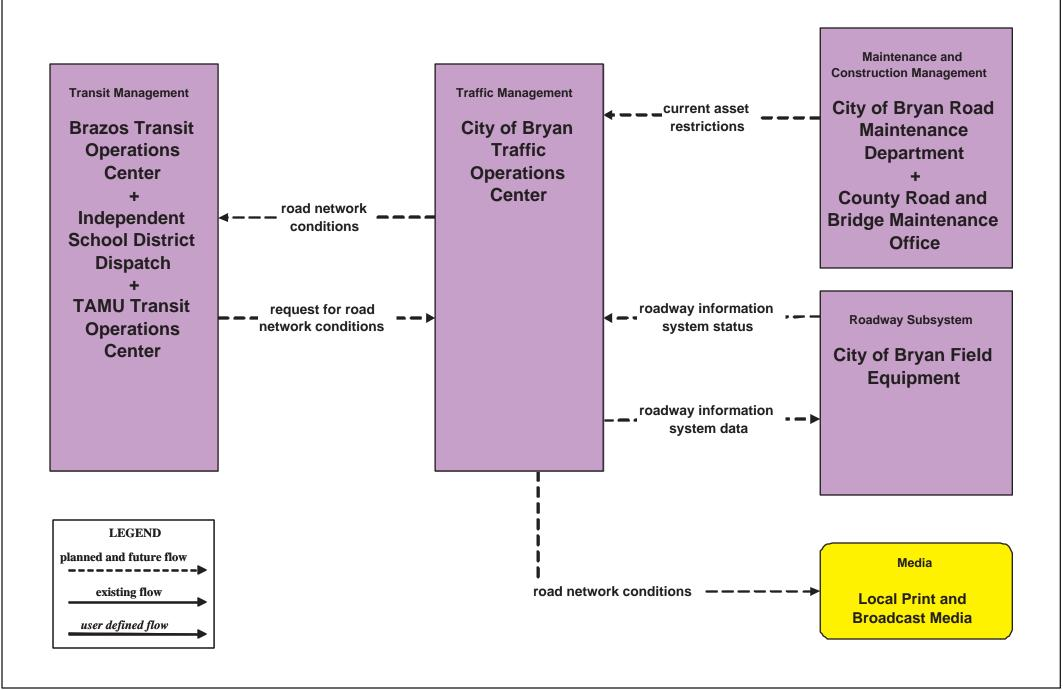




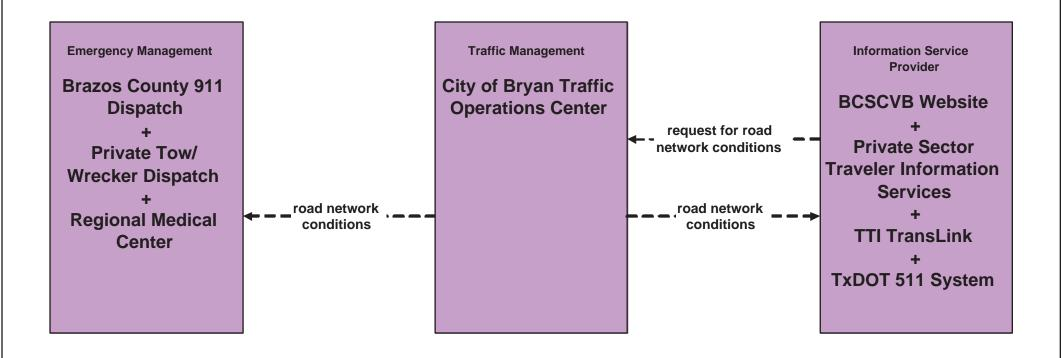
ATMS 03 - Surface Street Control TxDOT Bryan District and Municipal Signal Systems

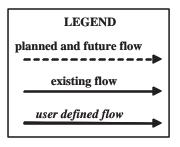


ATMS06 - Traffic Information Dissemination City of Bryan Traffic Operations Center

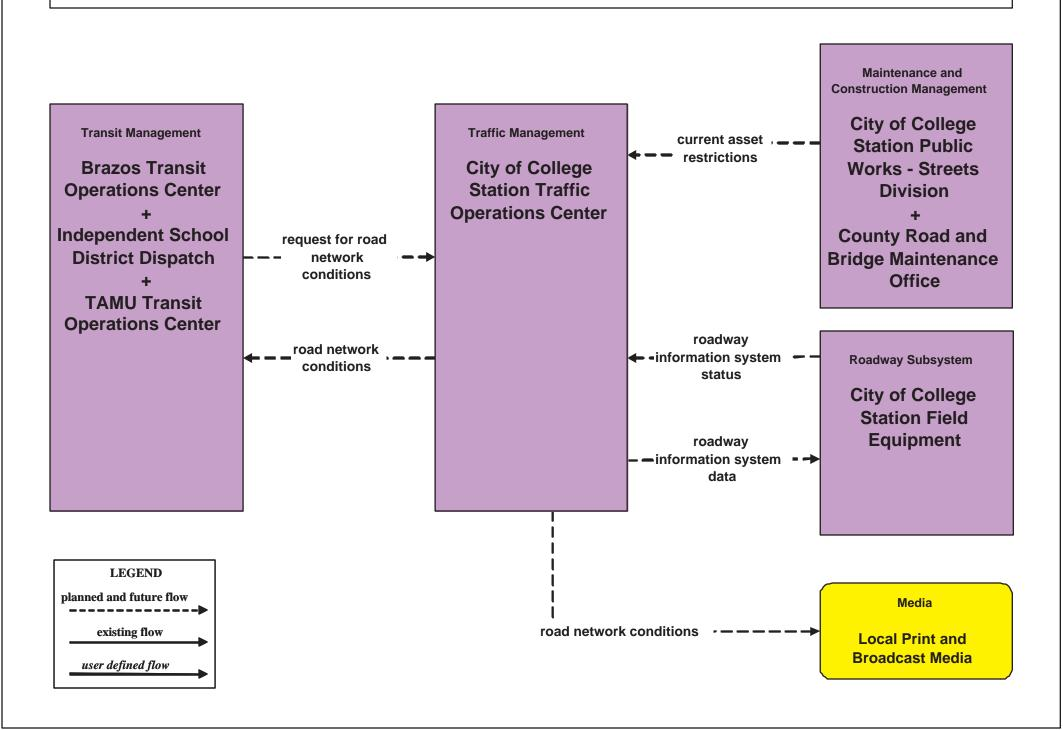


ATMS06 - Traffic Information Dissemination City of Bryan Traffic Operations Center (TM to EM / ISP)

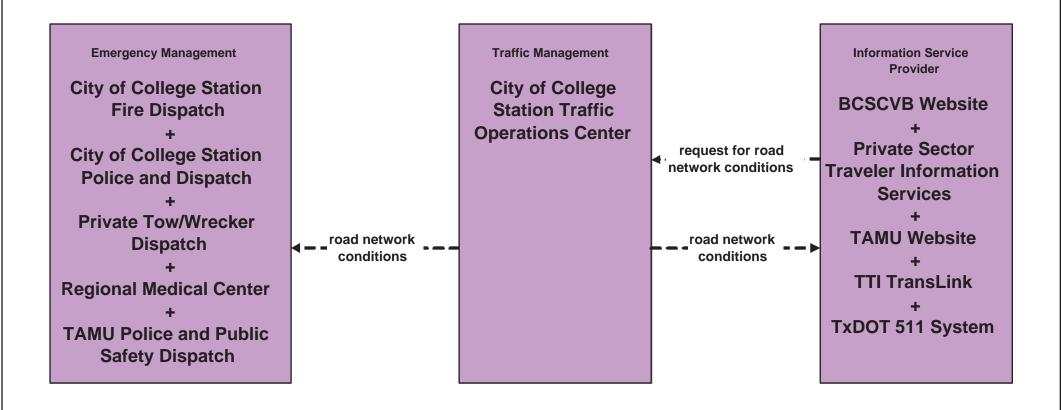


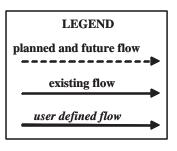


ATMS06 - Traffic Information Dissemination City of College Station Traffic Operations Center

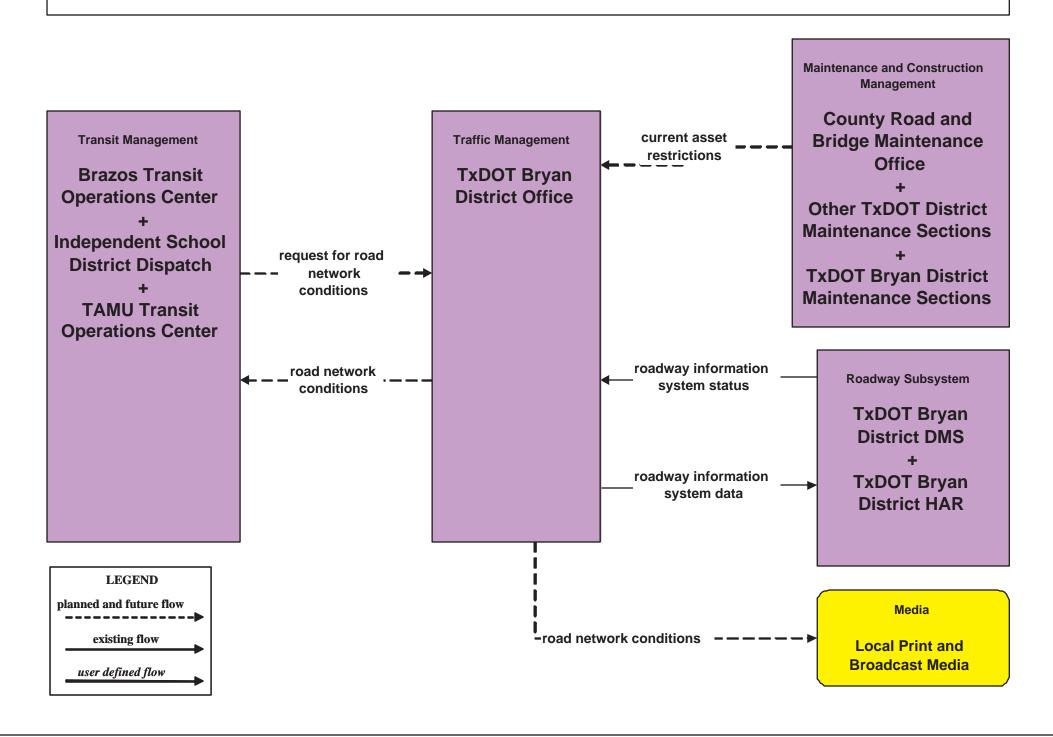


ATMS06 - Traffic Information Dissemination City of College Station Traffic Operations Center (TM to EM / ISP)

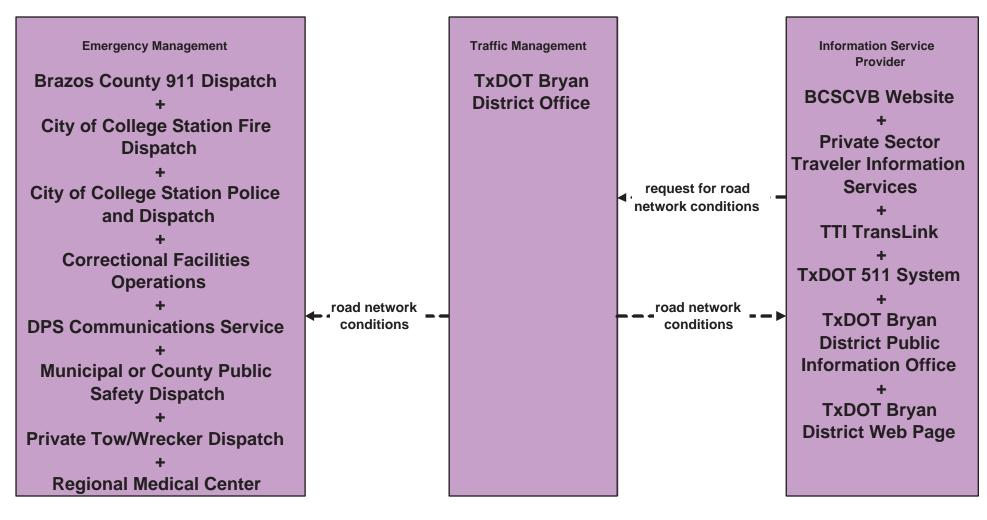


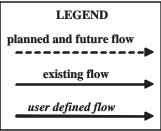


ATMS06 - Traffic Information Dissemination TxDOT Bryan District Office

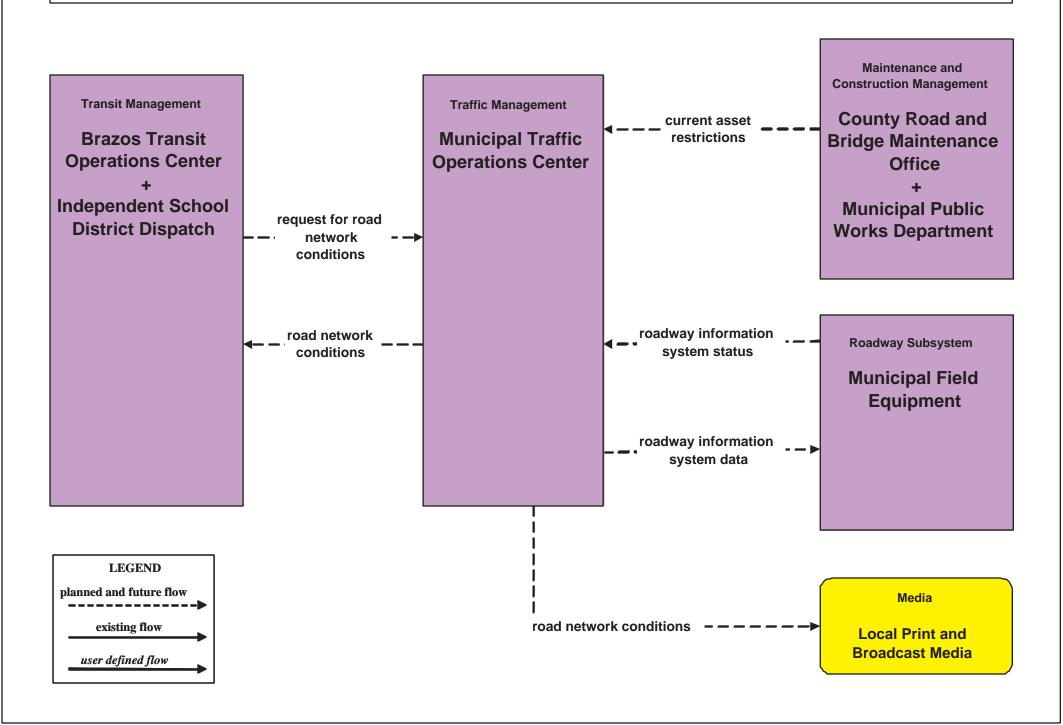


ATMS06 - Traffic Information Dissemination TxDOT Bryan District Office (TM to EM / ISP)

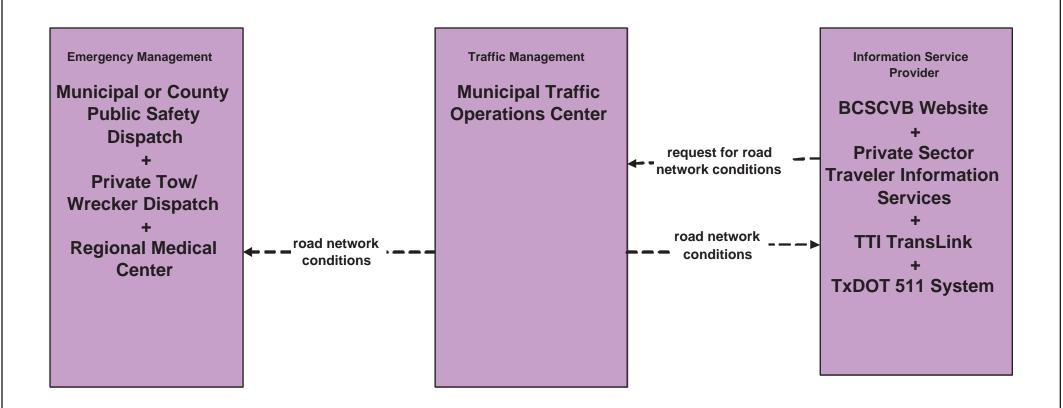


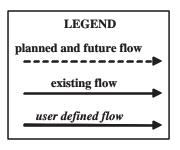


ATMS06 - Traffic Information Dissemination Municipal Traffic Operations Center

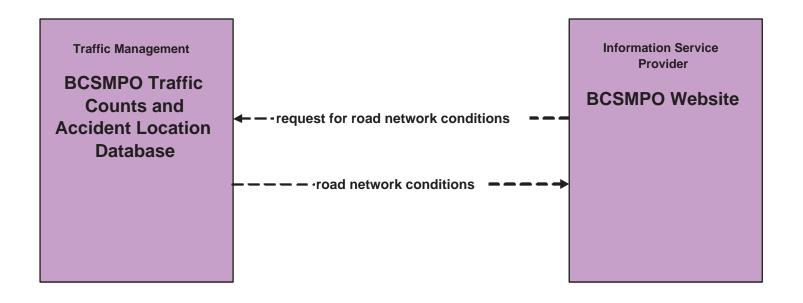


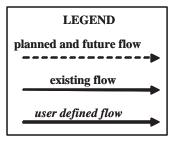
ATMS06 - Traffic Information Dissemination Municipal Traffic Operations Center (TM to EM / ISP)



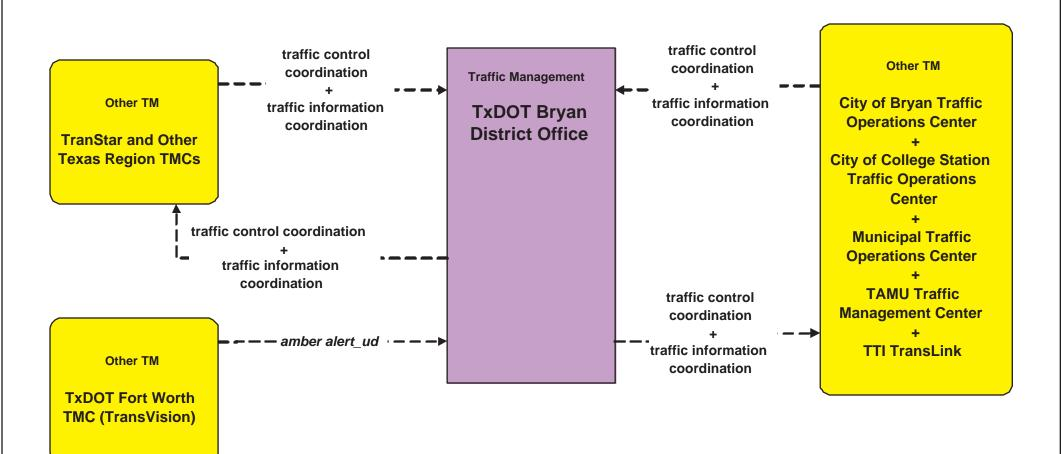


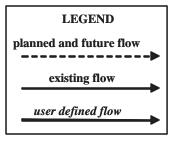
ATMS06 - Traffic Information Dissemination BCSMPO Traffic Count and Accident Location Database



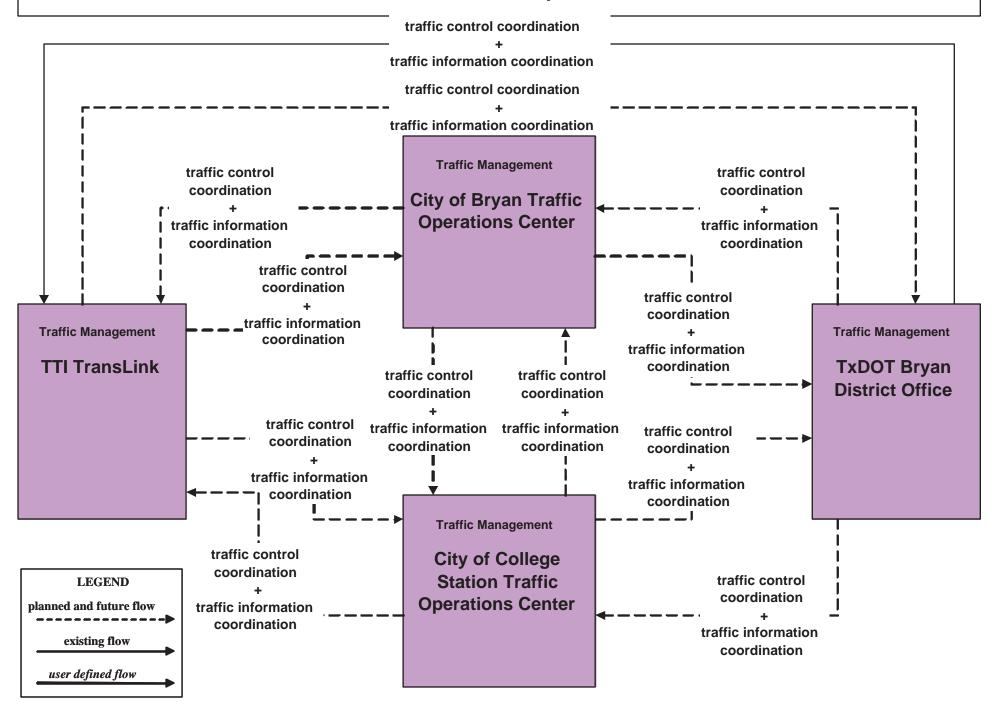


ATMS07 - Regional Traffic Control TxDOT Bryan District

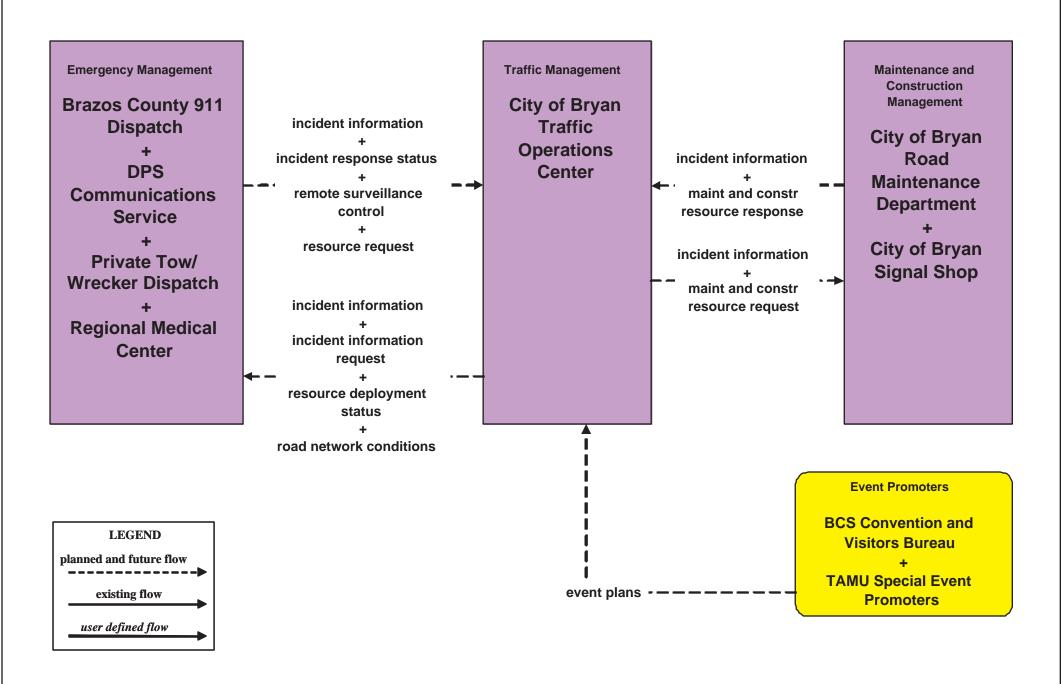




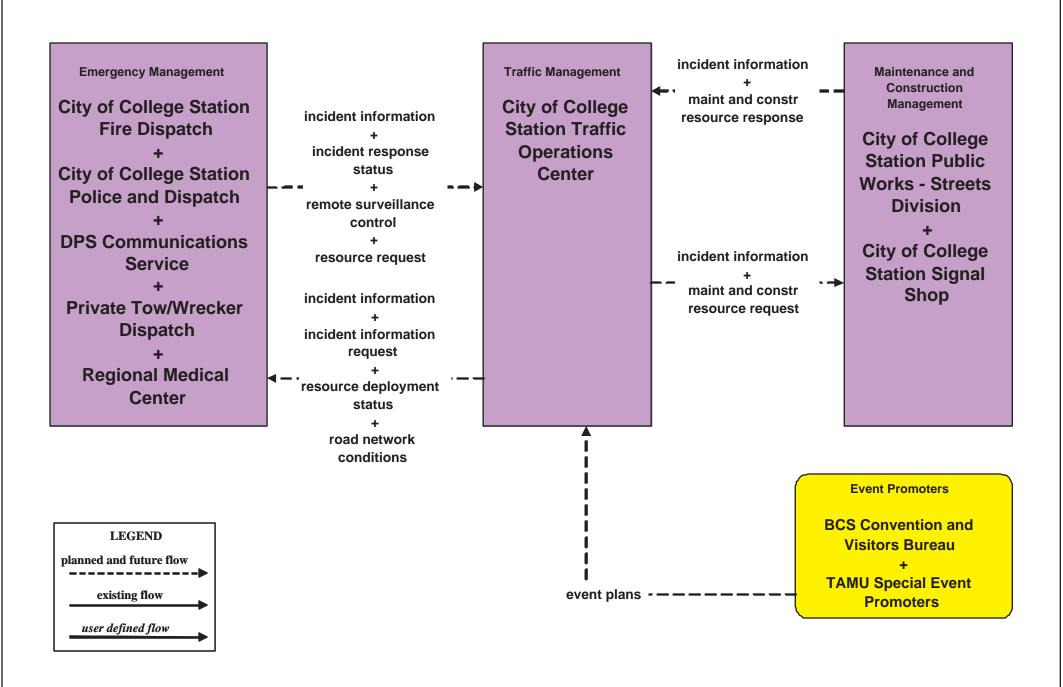
ATMS07 - Regional Traffic Control Brazos Valley



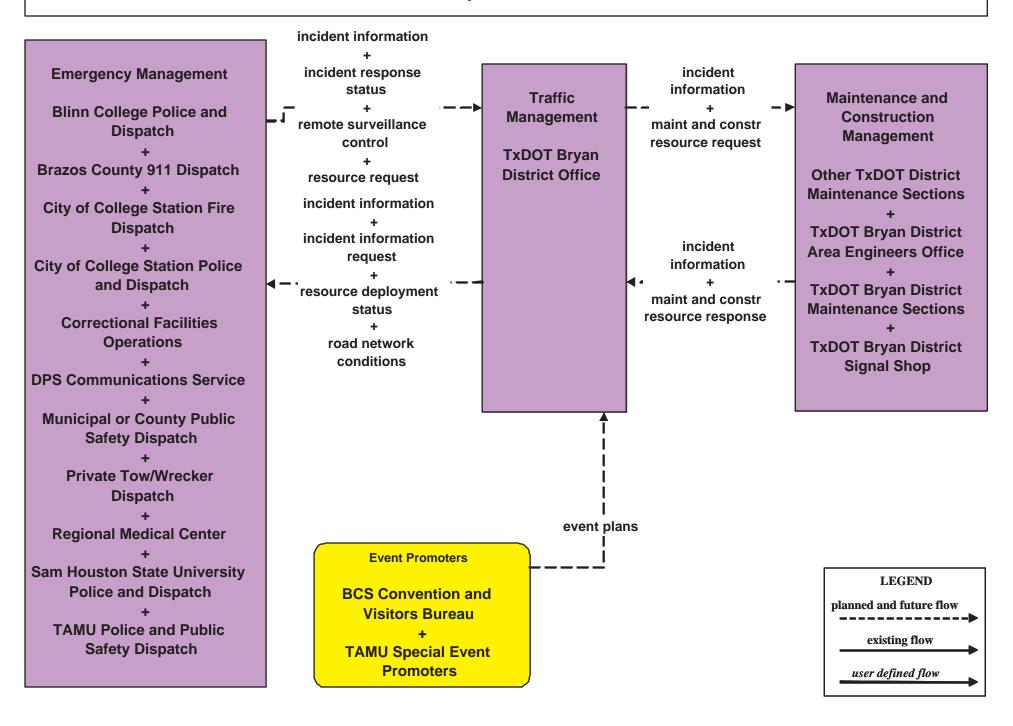
ATMS 08 - Incident Management City of Bryan Traffic Operations Center



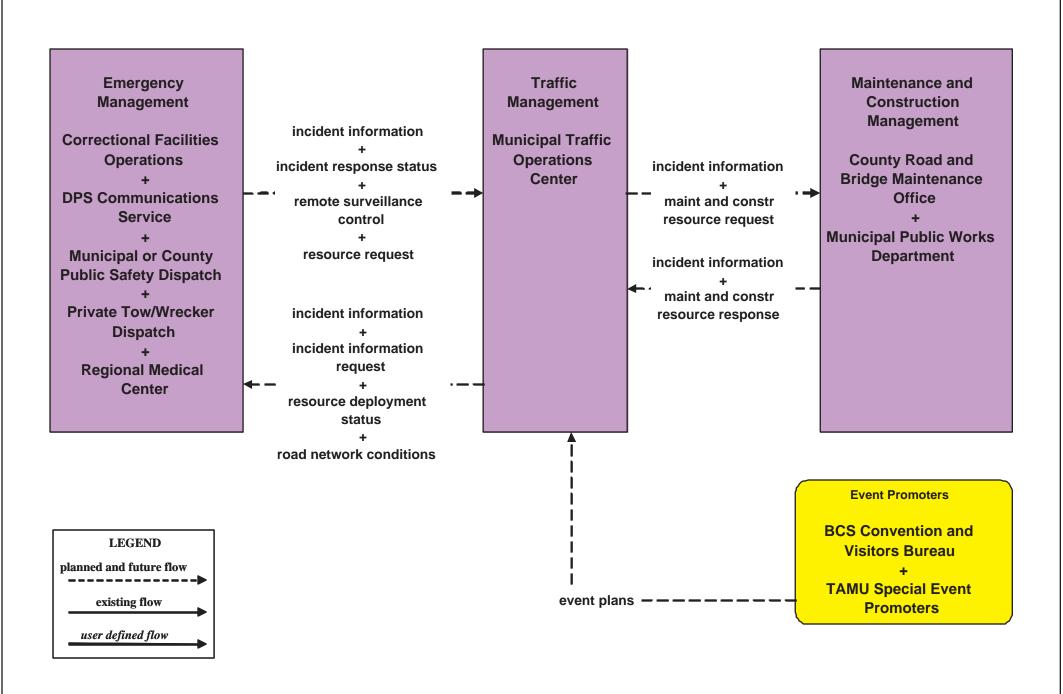
ATMS 08 - Incident Management City of College Station Traffic Operations Center



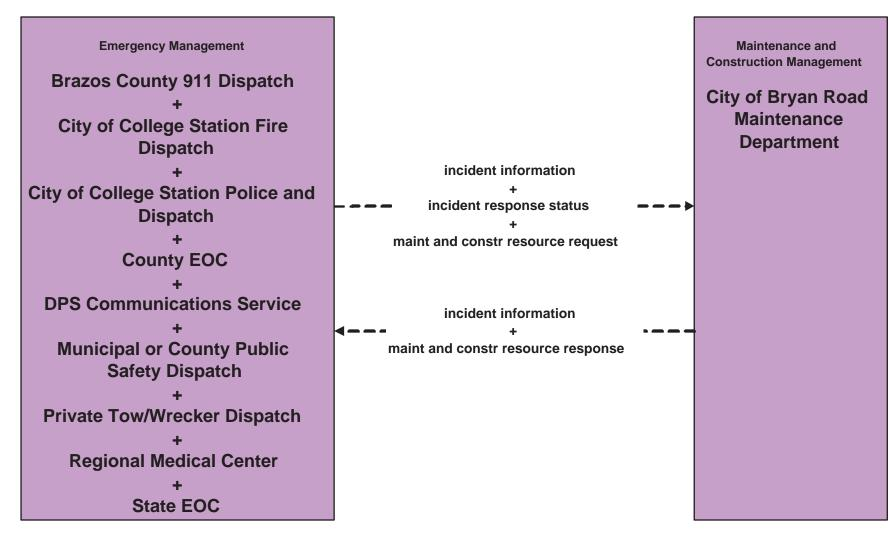
ATMS 08 - Incident Management TxDOT Bryan District Office

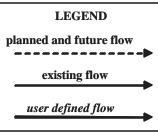


ATMS 08 - Incident Management Municipal Traffic Operations Center

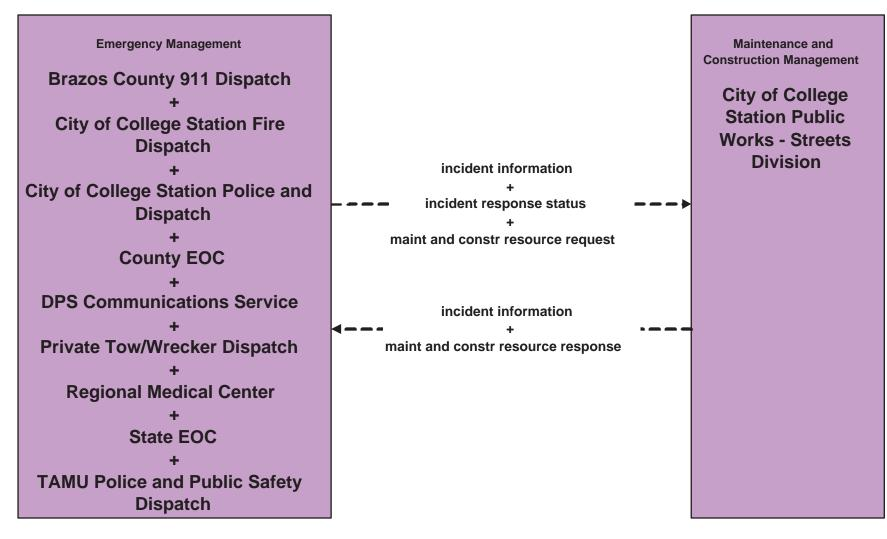


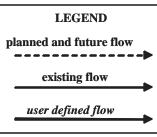
ATMS 08 - Incident Management City of Bryan Maintenance (MCM to EM)



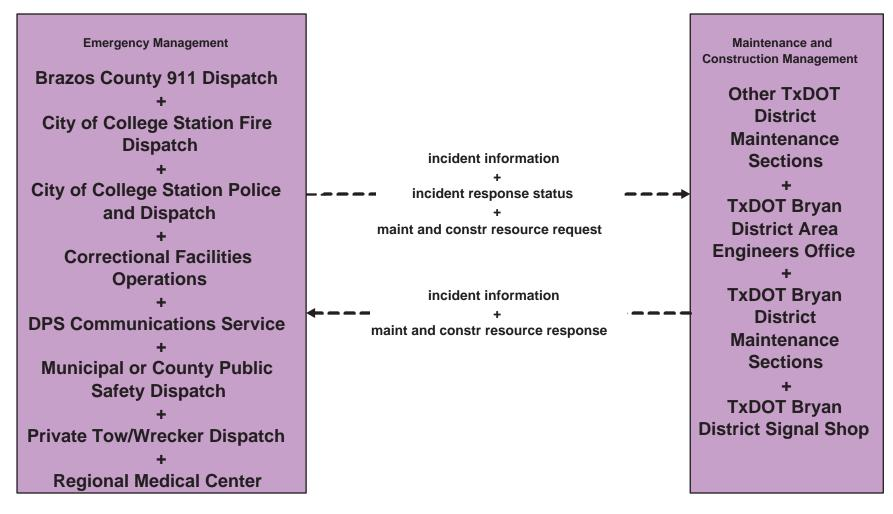


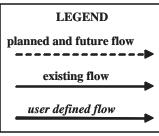
ATMS 08 - Incident Management City of College Station Maintenance (MCM to EM)



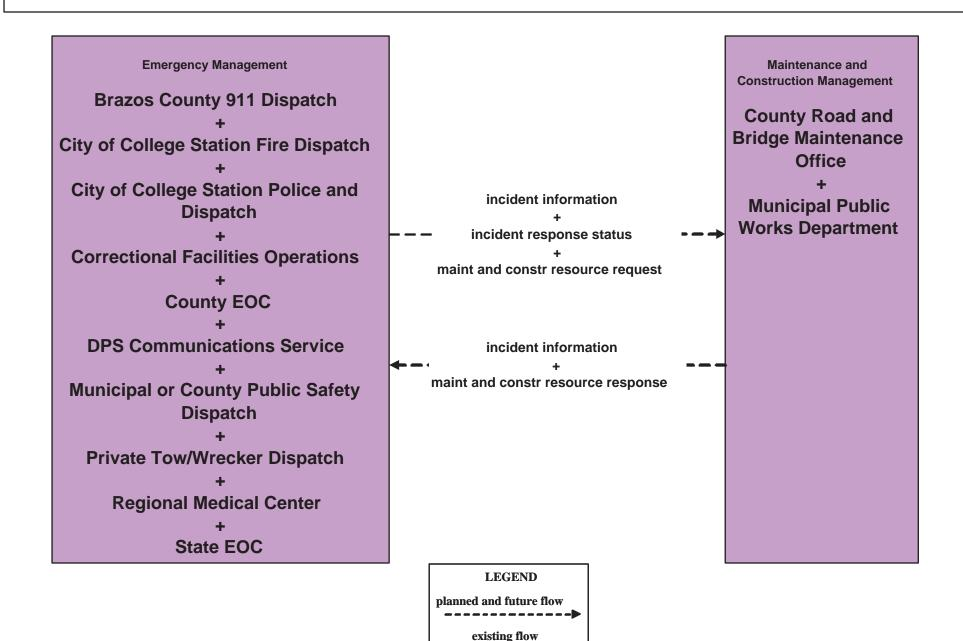


ATMS 08 - Incident Management TxDOT Bryan District Maintenance Sections (MCM to EM)



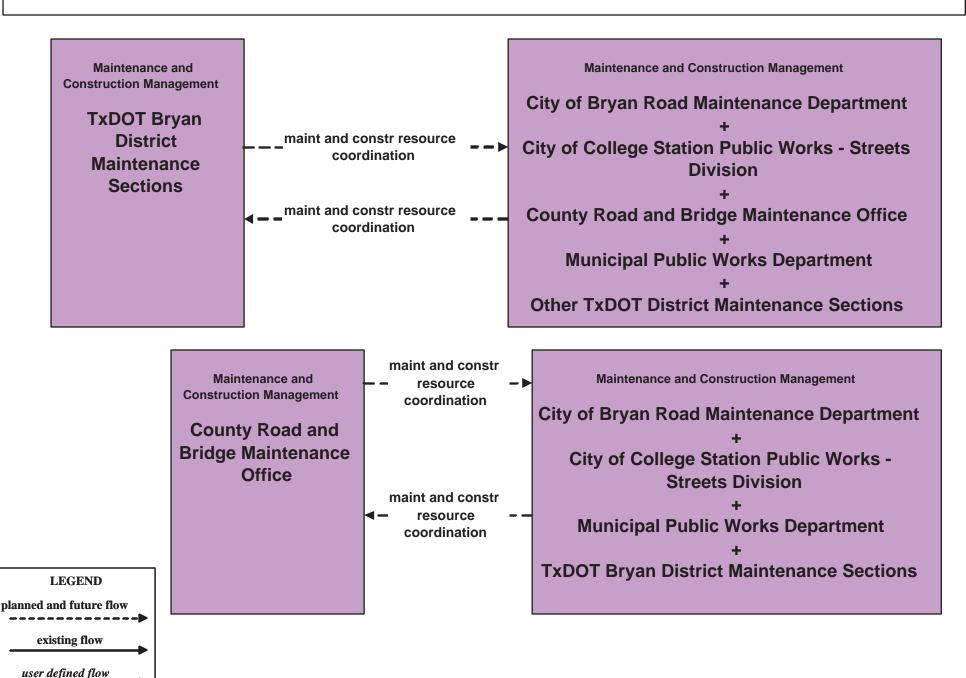


ATMS 08 - Incident Management County and Municipal Road and Bridge Maintenance (MCM to EM)

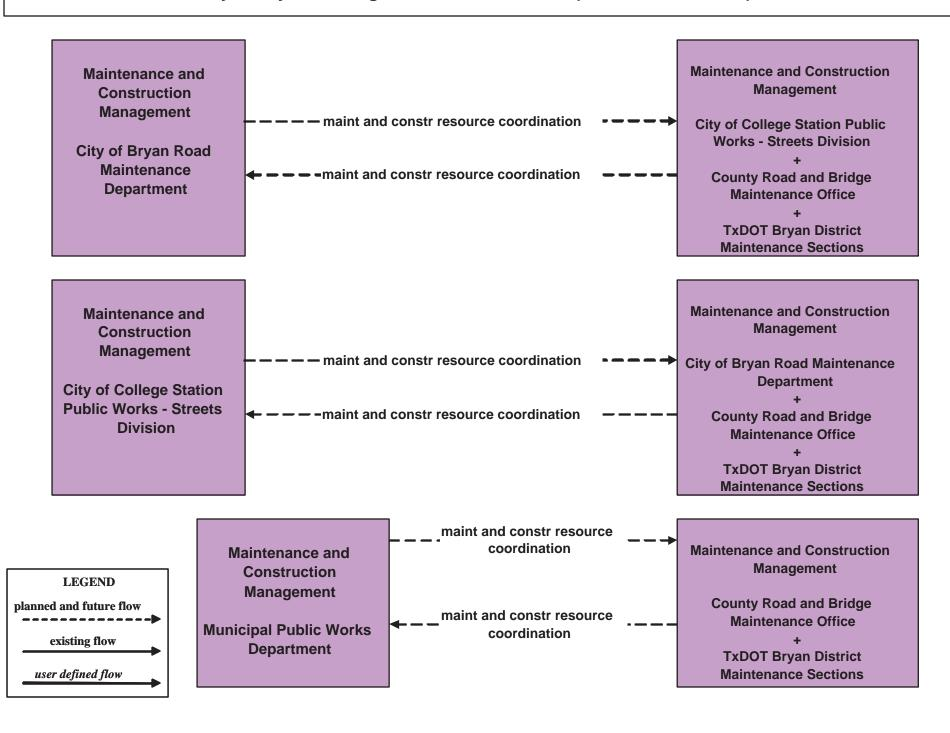


user defined flow

ATMS 08 - Incident Management TxDOT/County Road and Bridge Maintenance (MCM to Other MCM)



ATMS 08 - Incident Management City of Bryan / College Station Maintenance (MCM to Other MCM)



ATMS08 - Incident Management Flood Monitoring-TxDOT

Transit Management

Brazos Transit Operations Center Independent School District Dispatch

TAMU Transit Operations Center

Emergency Management

Automated Call Out System

Brazos County 911 Dispatch

City of College Station Fire Dispatch

City of College Station Police and Dispatch

Correctional Facilities Operations

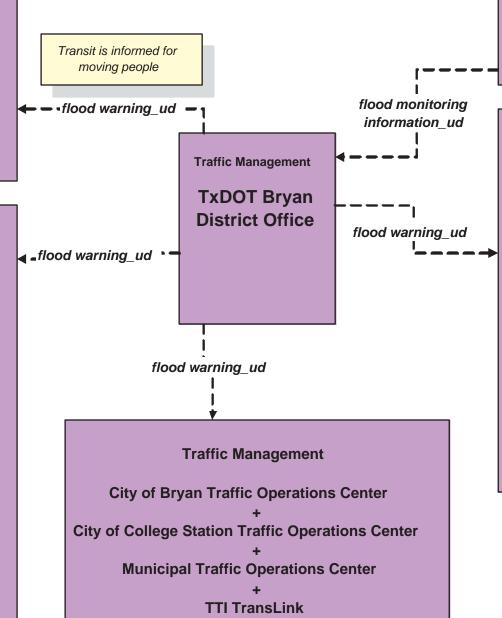
DPS Communications Service

Municipal or County Public Safety

Dispatch

Private Tow/Wrecker Dispatch

Regional Medical Center



Roadway Subsystem

TxDOT Bryan District Flood Detection

Maintenance and **Construction Management**

City of Bryan Road **Maintenance Department**

City of College Station Public Works - Streets Division

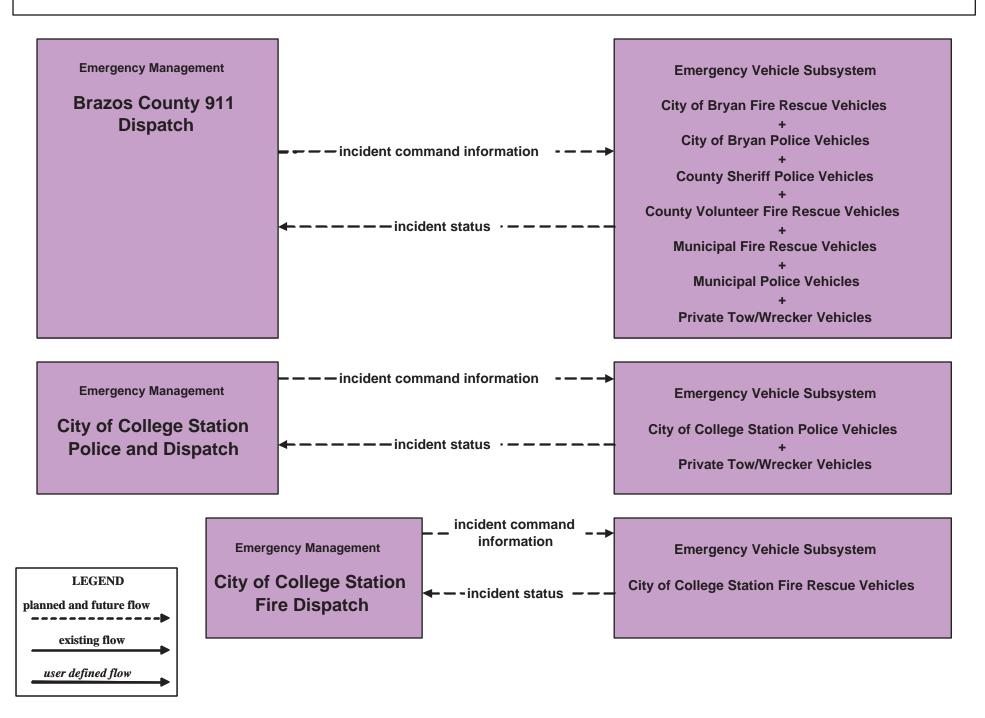
County Road and Bridge Maintenance Office

Municipal Public Works Department

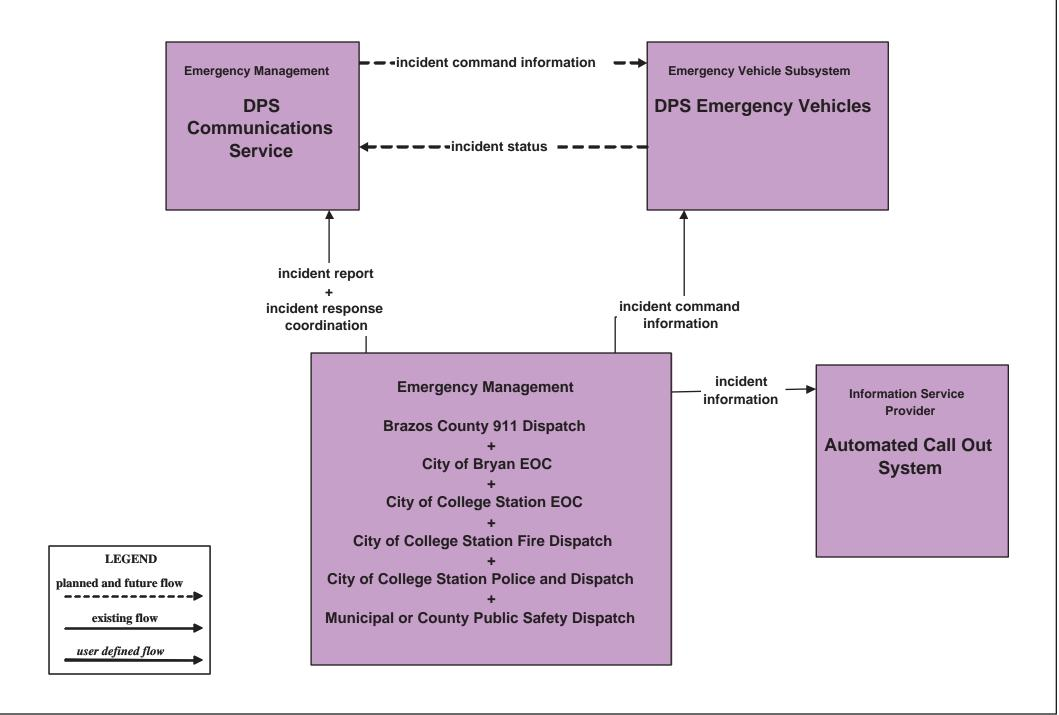
TxDOT Bryan District Maintenance Sections

LEGEND planned and future flow existing flow user defined flow

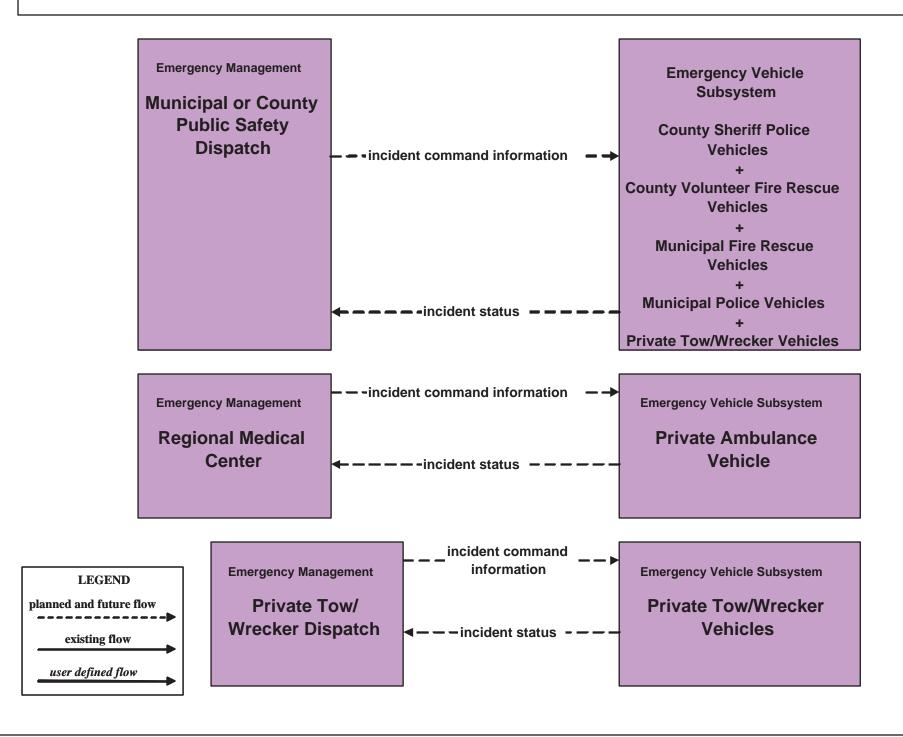
ATMS 08 - Incident Management (EM to EVS)



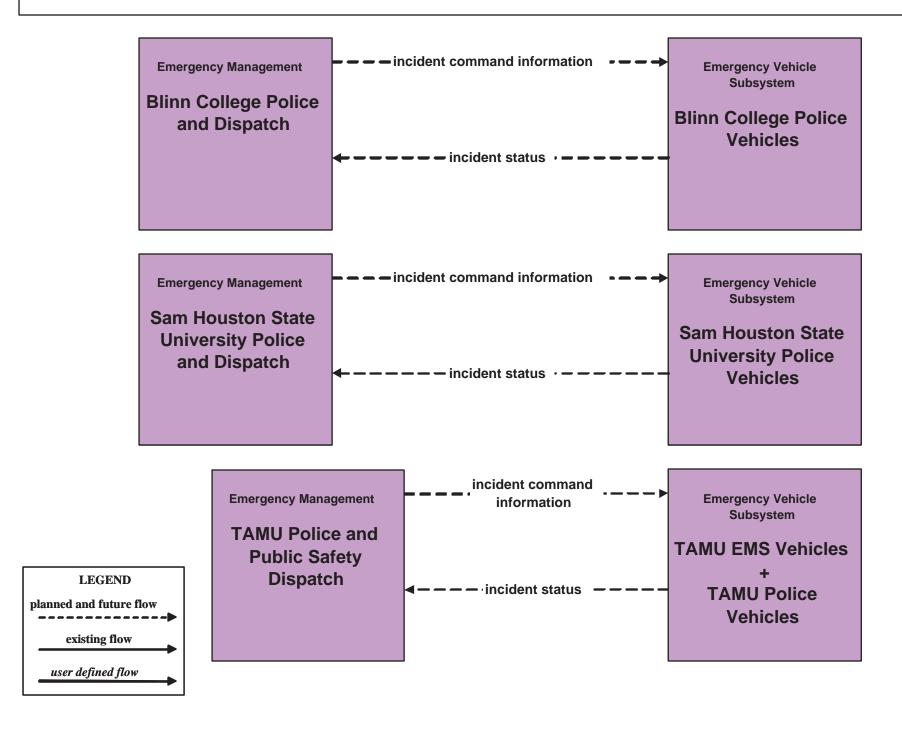
ATMS 08 - Incident Management EM to EVS plus Automated Calling System



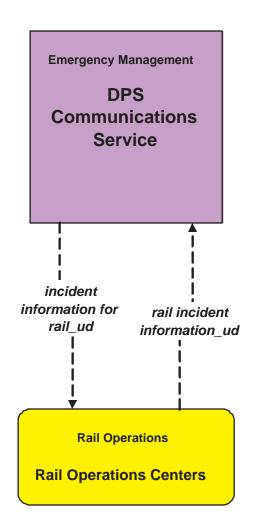
ATMS 08 - Incident Management (EM to EVS)

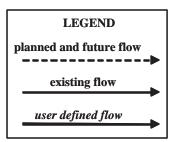


ATMS 08 - Incident Management (EM to EVS)

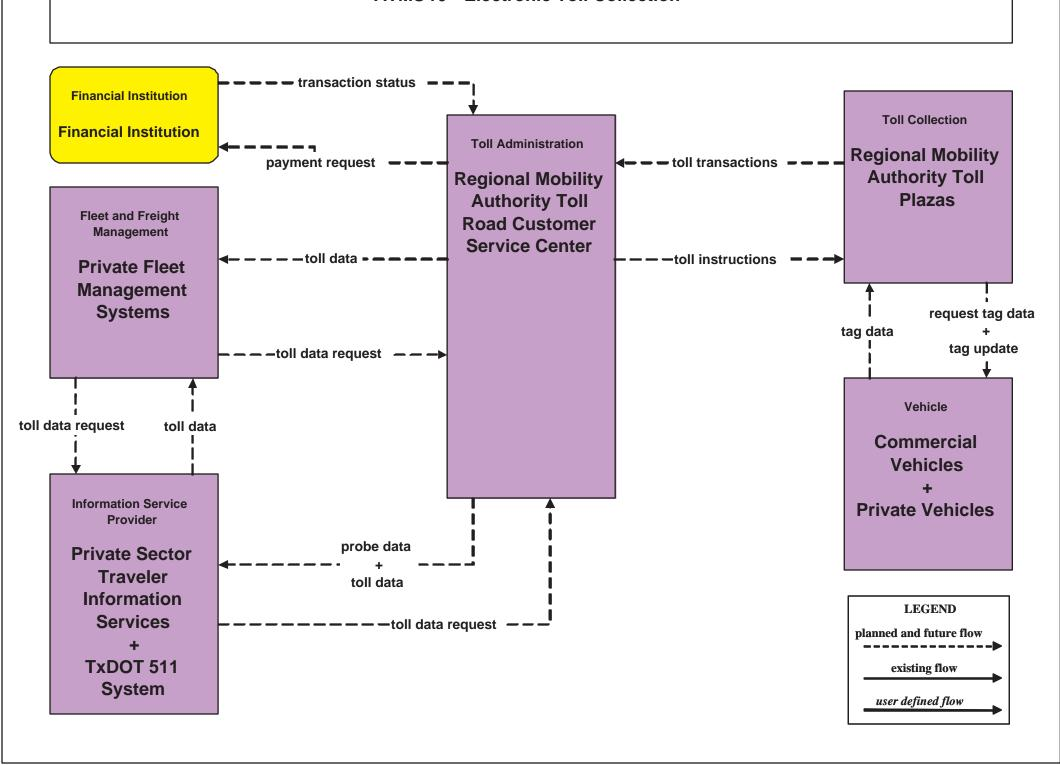


ATMS 08 - Incident Management Rail Operations Coordination

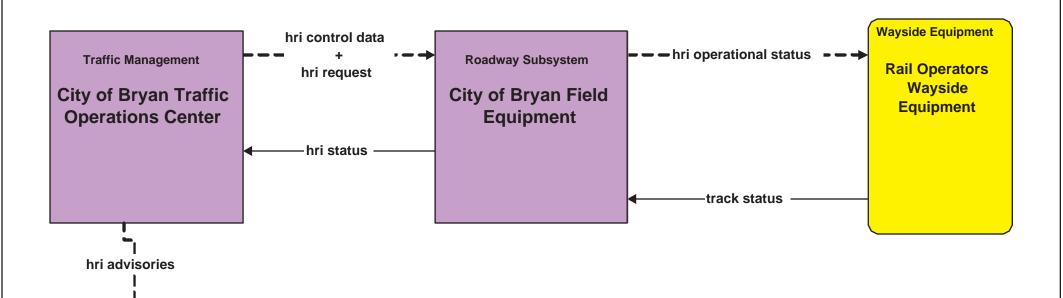




ATMS 10 - Electronic Toll Collection

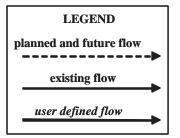


ATMS13 - Standard Railroad Crossing City of Bryan Traffic Signal System

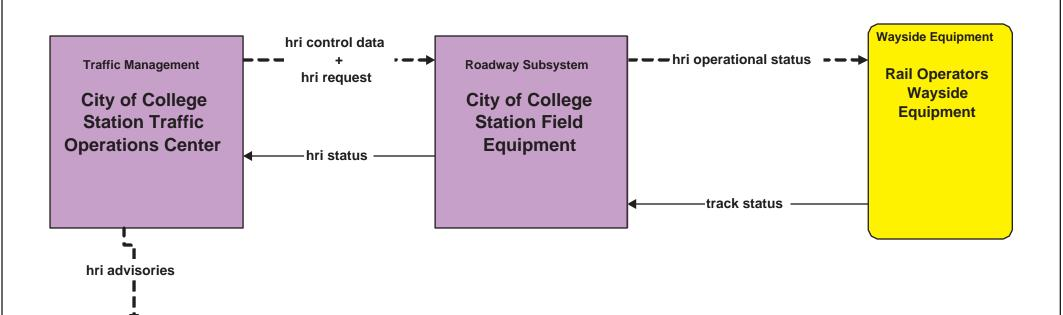


Rail Operations

Rail Operations
Centers

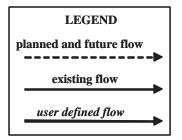


ATMS13 - Standard Railroad Crossing City of College Station Traffic Signal System

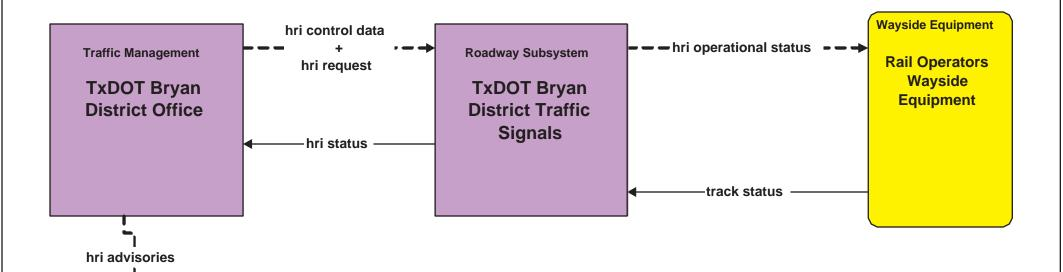


Rail Operations

Rail Operations
Centers

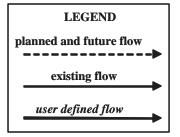


ATMS13 - Standard Railroad Crossing TxDOT Bryan District Office

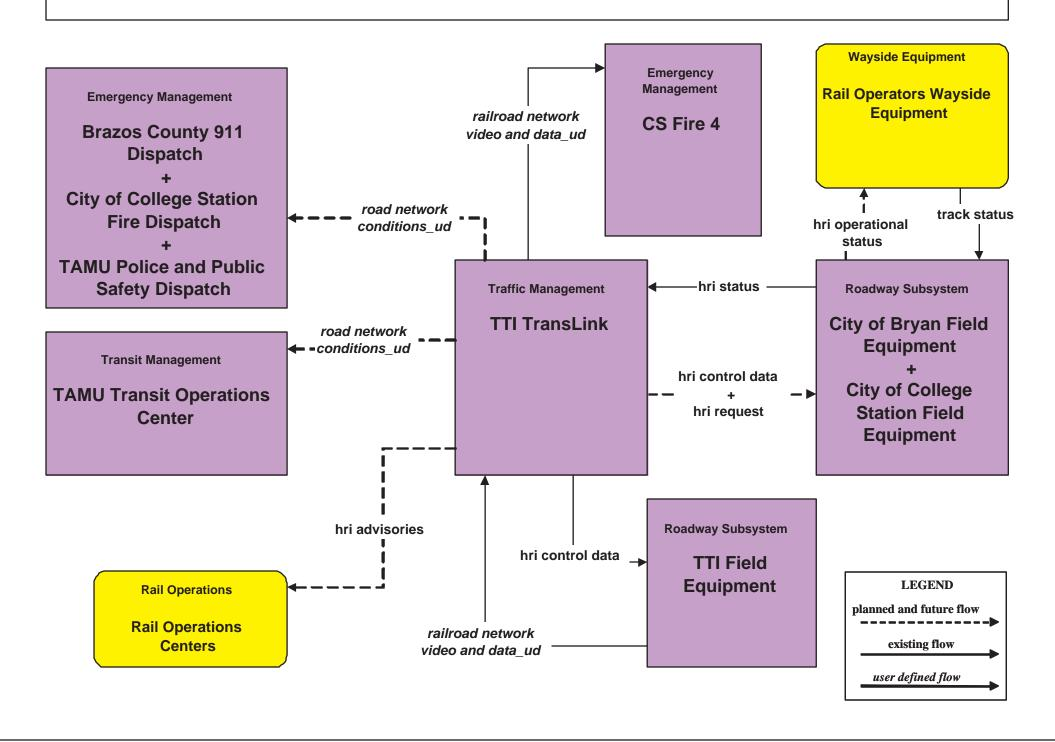


Rail Operations

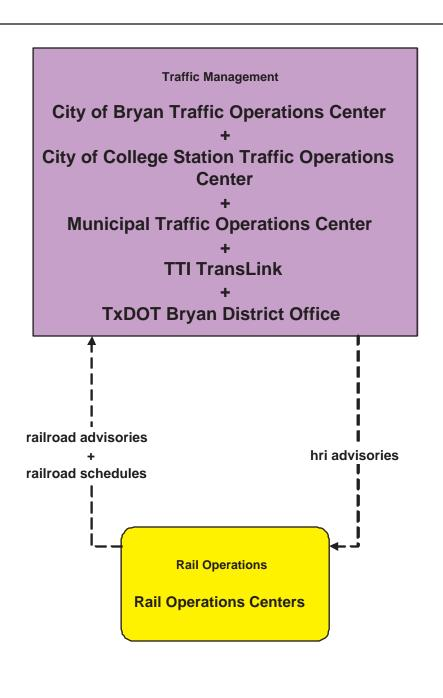
Rail Operations
Centers



ATMS13 - Standard Railroad Crossing TTI Advanced Railroad Surveillance System



ATMS15 - Railroad Operations Coordination Regional Rail Operations Coordination

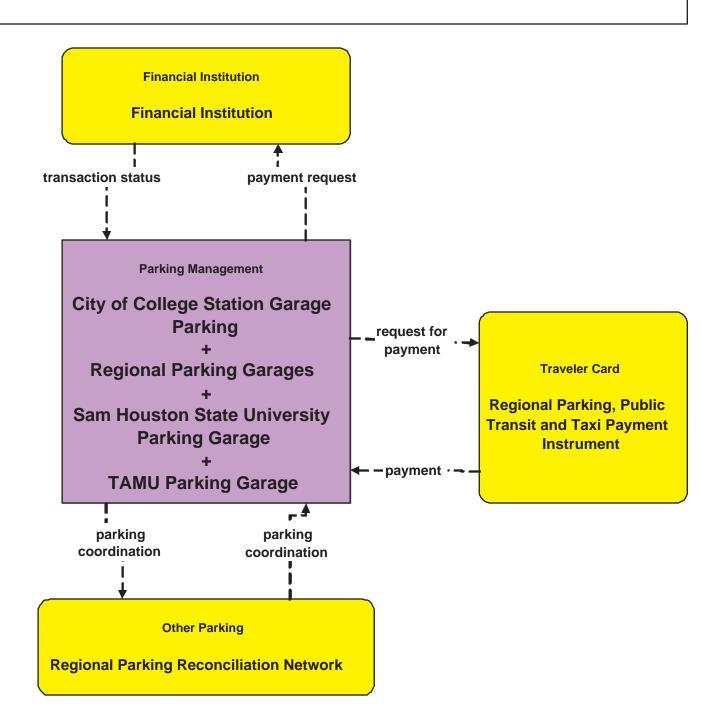


planned and future flow

existing flow

user defined flow

ATMS16 - Parking Facility Management Parking Garages

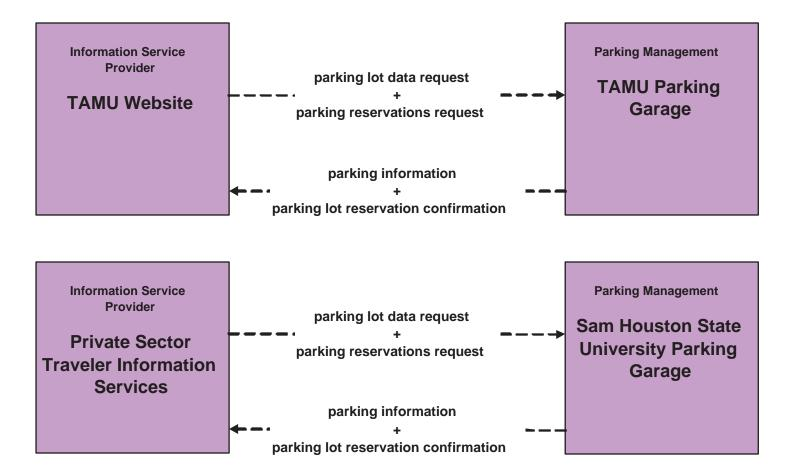


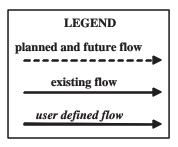
planned and future flow

existing flow

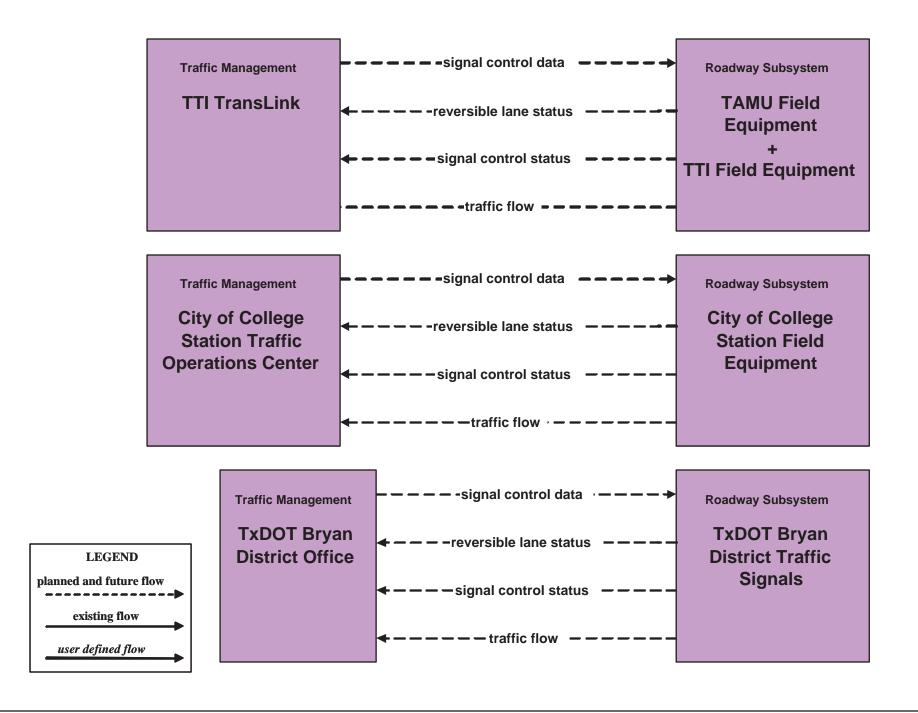
user defined flow

ATMS16 - Parking Facility Management TAMU Parking Garage Information Dissemination

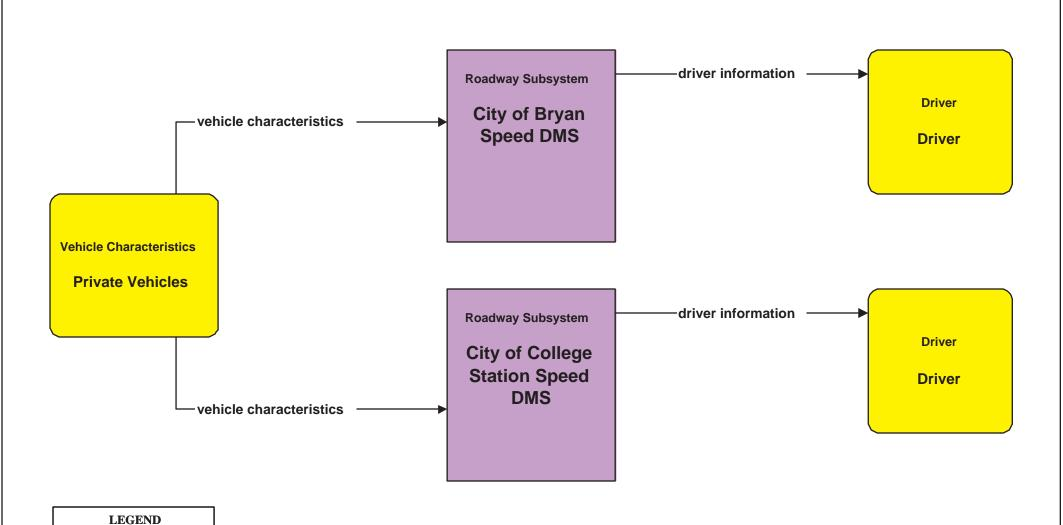




ATMS18 - Reversible Lane Management



ATMS19 - Speed Monitoring Municipal Speed Indicator Systems



planned and future flow

existing flow

user defined flow