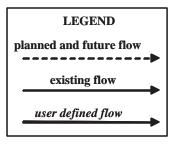
Brazos Valley Regional ITS Architecture

Customized Market Package Diagrams

Advanced Public Transportation Systems (APTS)

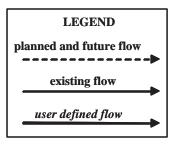
APTS1 - Transit Vehicle Tracking Brazos Transit





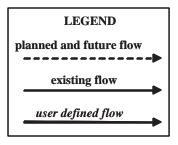
APTS1 - Transit Vehicle Tracking Texas A&M Transportation Services



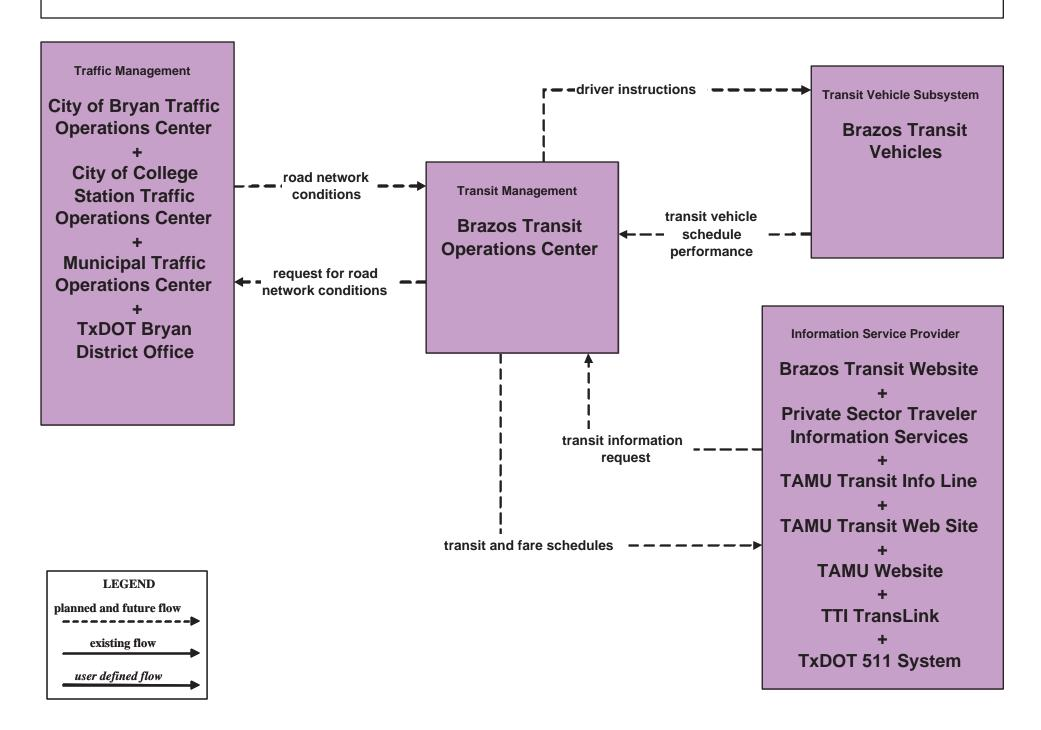


APTS1 - Transit Vehicle Tracking Independent School District

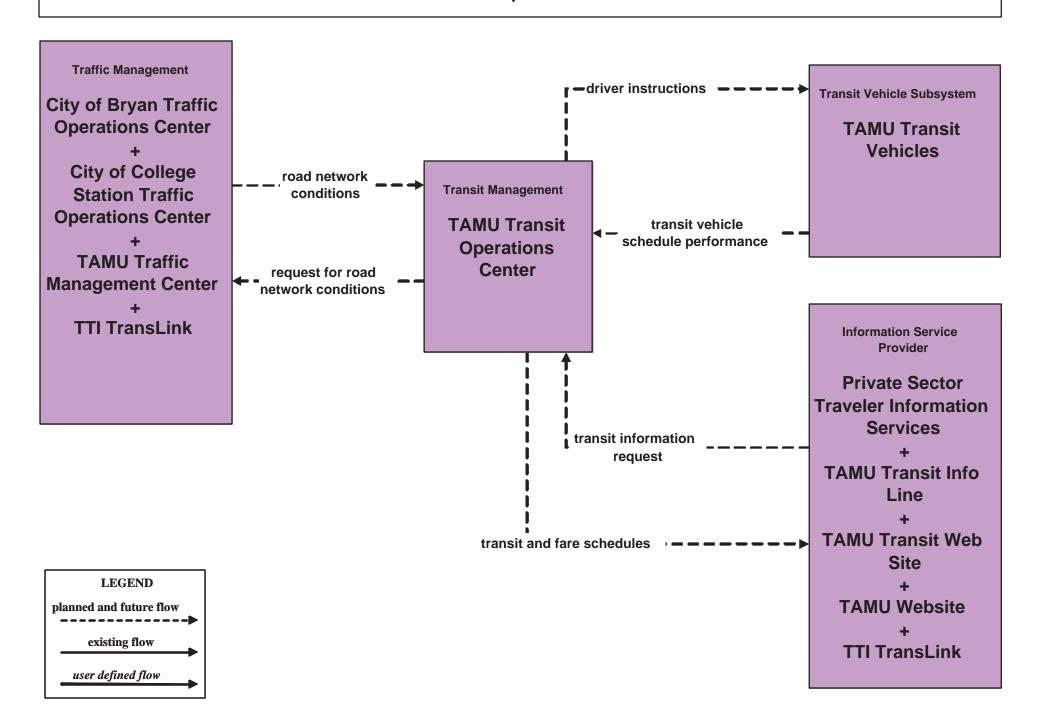




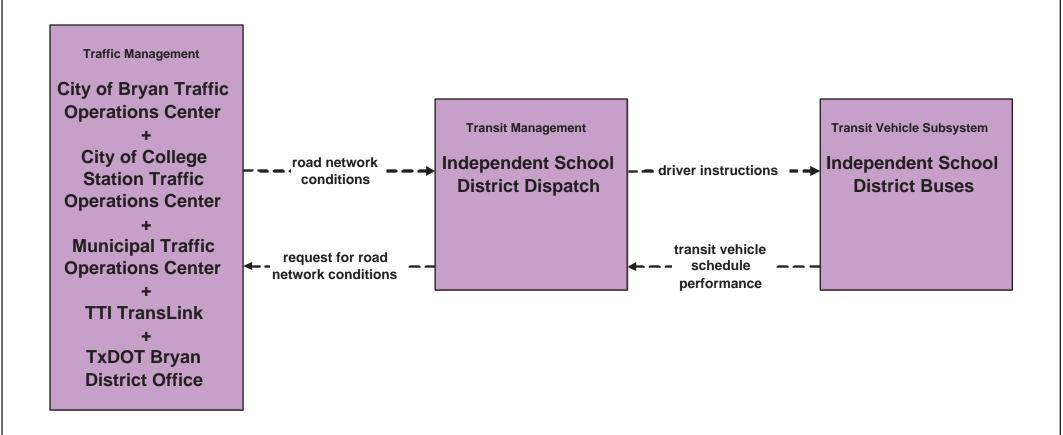
APTS2 - Transit Fixed-Route Operations Brazos Transit

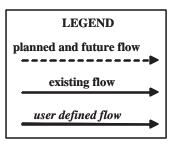


APTS2 - Transit Fixed-Route Operations Texas A&M Transportation Services

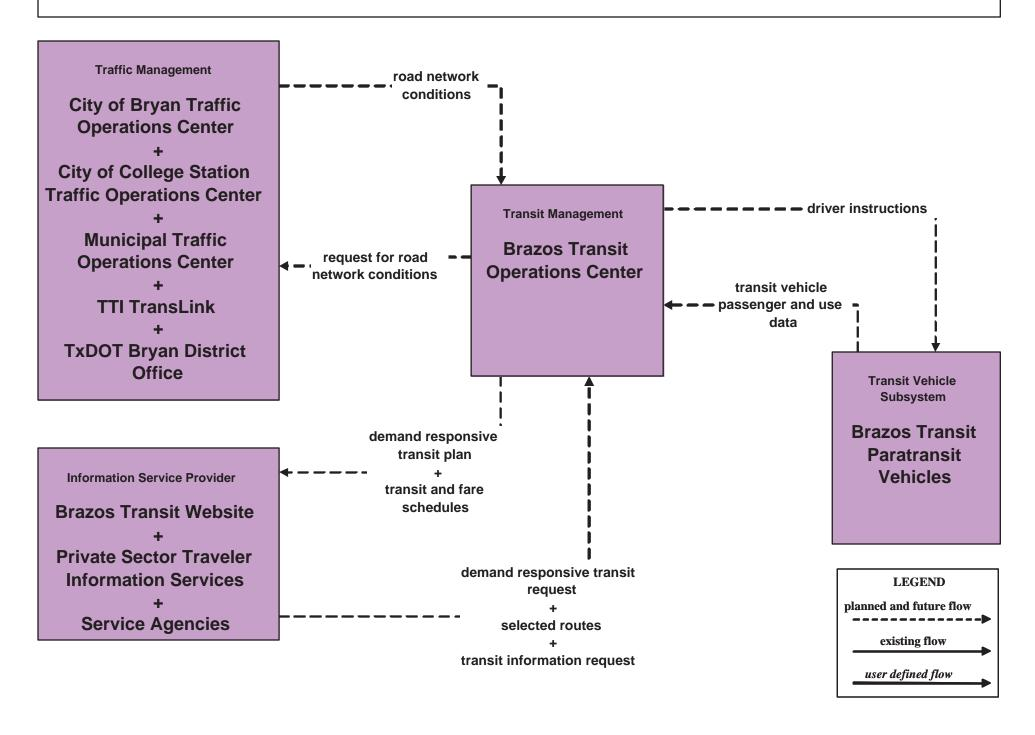


APTS2 - Transit Fixed-Route Operations Independent School Districts

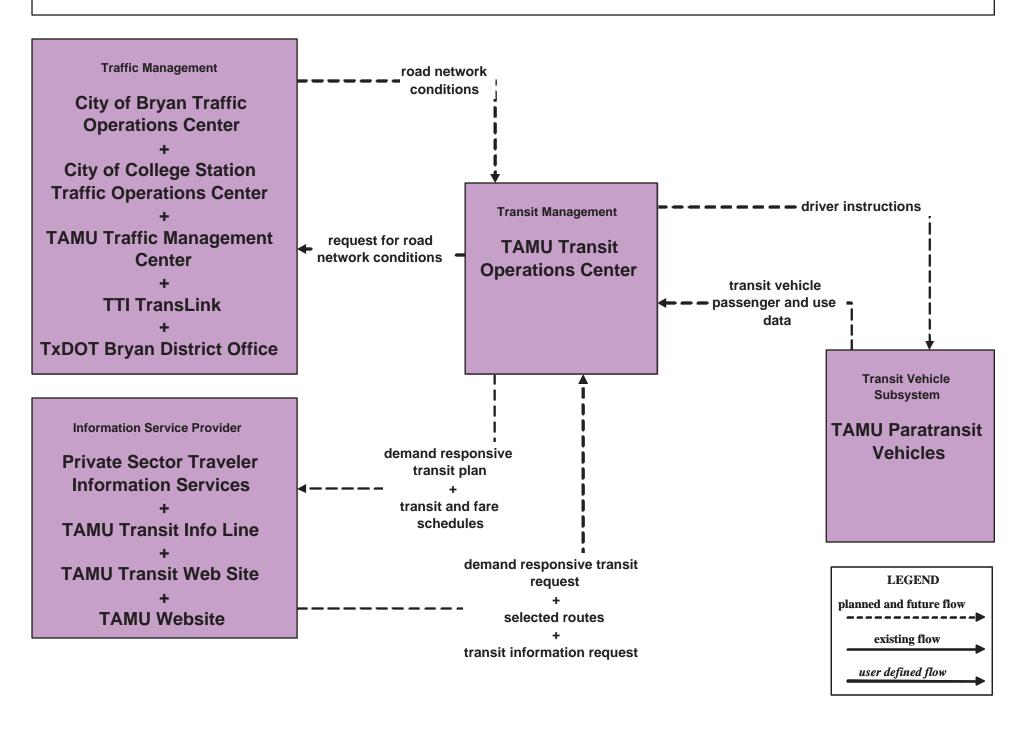




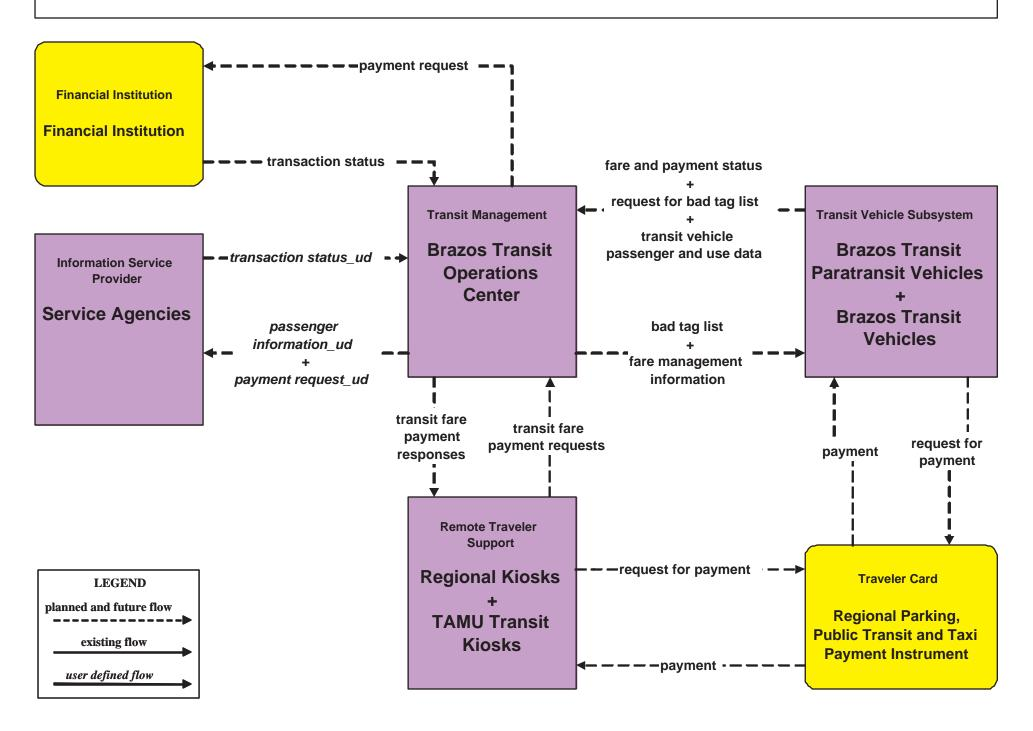
APTS3 - Demand Response Transit Operations Brazos Transit



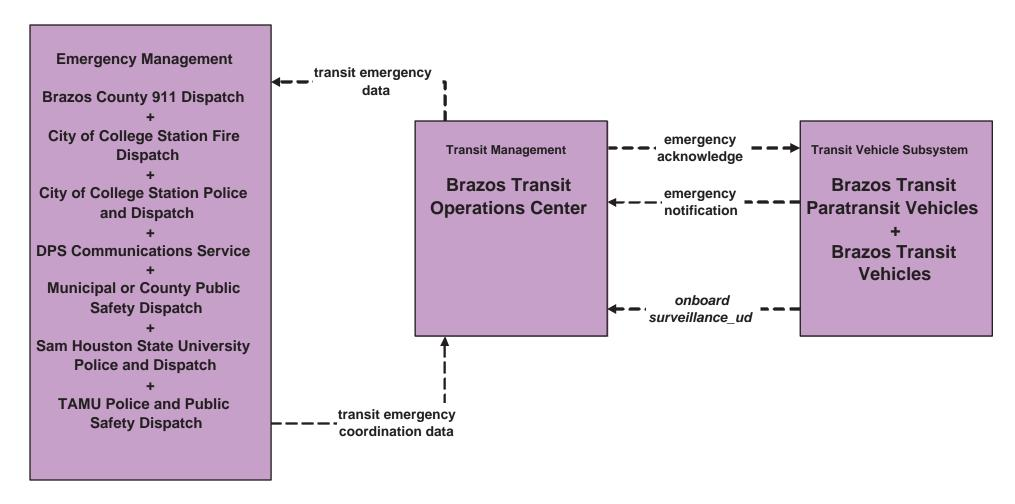
APTS3 - Demand Response Transit Operations Texas A&M Transportation Services

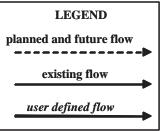


APTS4 - Transit Passenger and Fare Payment Brazos Transit

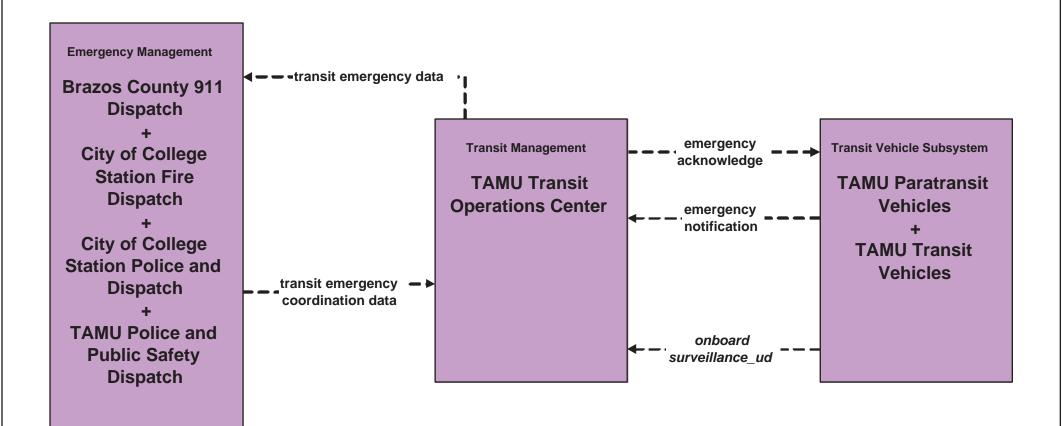


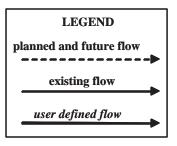
APTS5 - Transit Security Brazos Transit



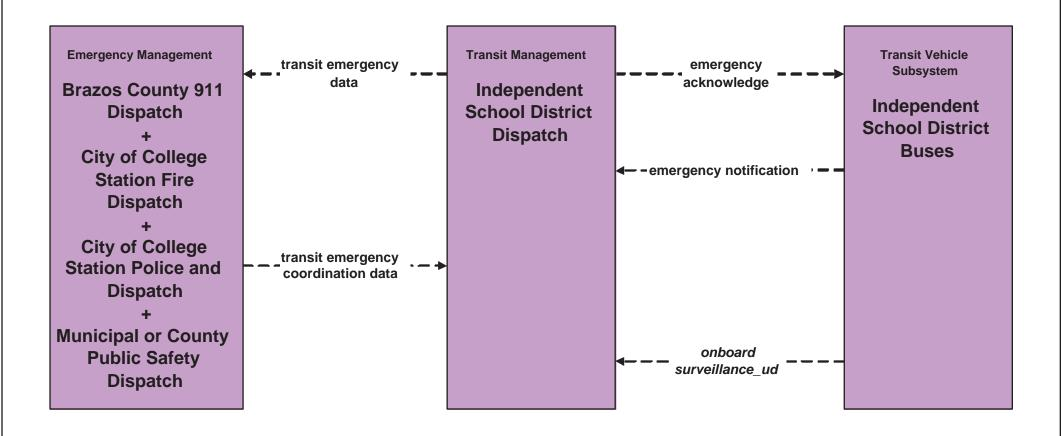


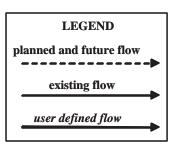
APTS5 - Transit Security Texas A&M Transportation Services



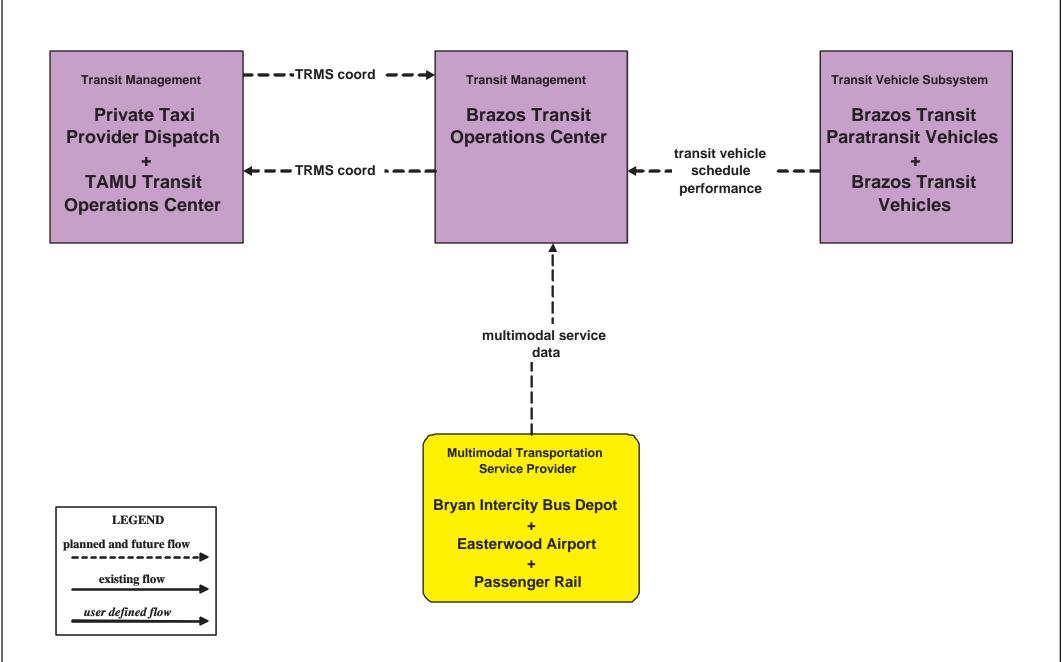


APTS5 - Transit Security Independent School Districts

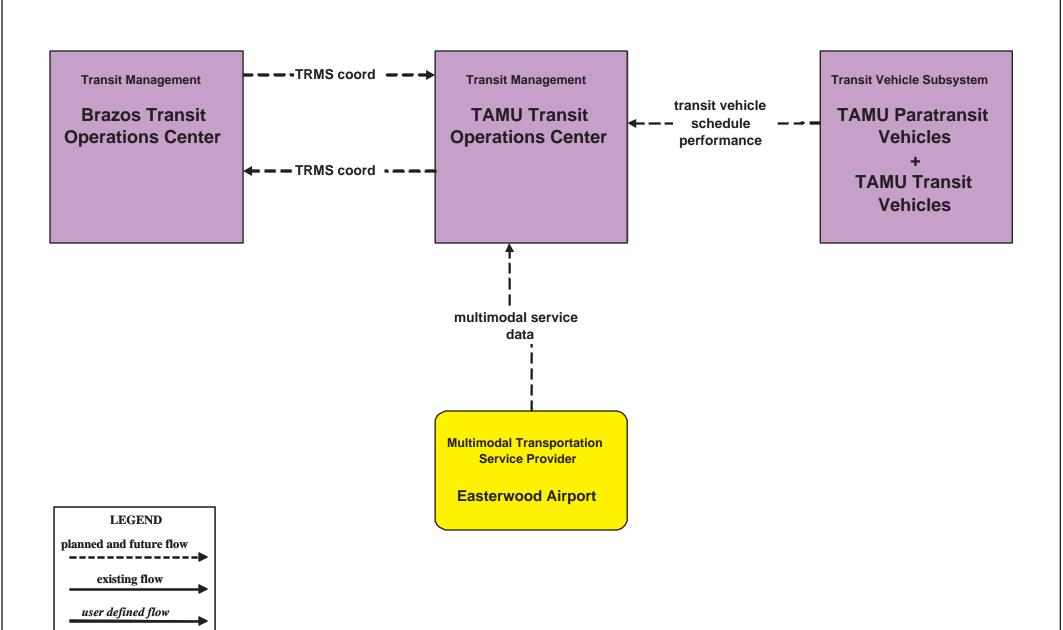




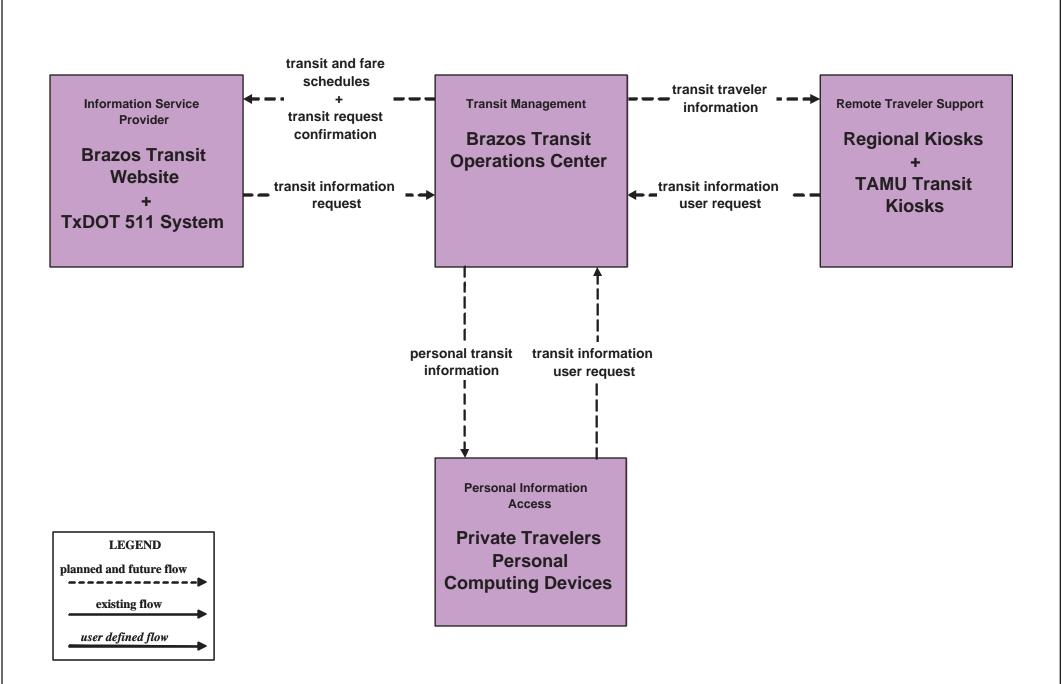
APTS7 - Multimodal Coordination Brazos Transit



APTS7 - Multimodal Coordination Texas A&M Transportation Services



APTS8 - Transit Traveler Information Brazos Transit



APTS8 - Transit Traveler Information Texas A&M Transportation Services

