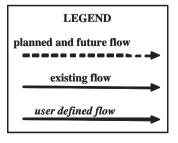
Beaumont Regional ITS Architecture

Customized Market Package Diagrams

Advanced Public Transportation Systems (APTS)

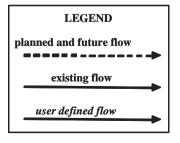
APTS1 - Transit Vehicle Tracking City of Beaumont Transit



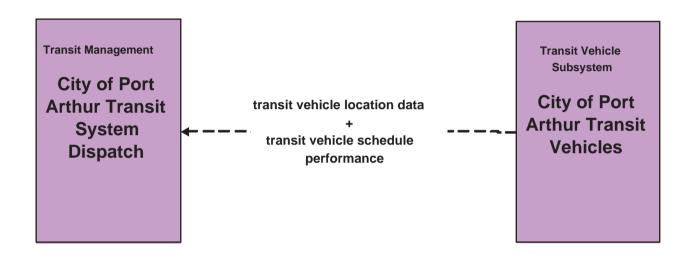


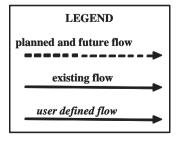
APTS1 - Transit Vehicle Tracking Southeast Texas Transit



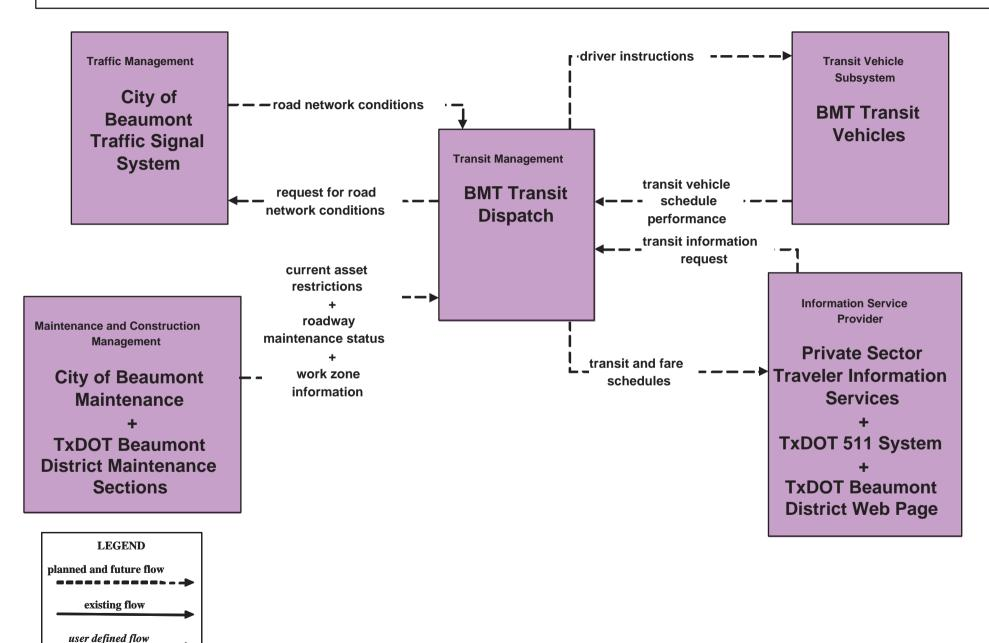


APTS1 - Transit Vehicle Tracking Port Arthur Transit

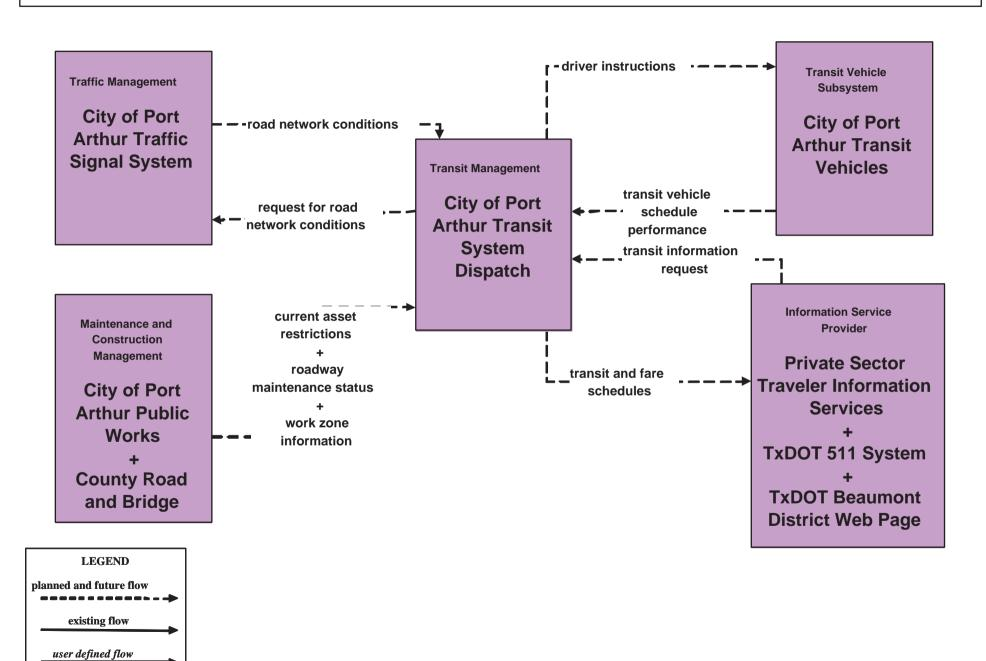




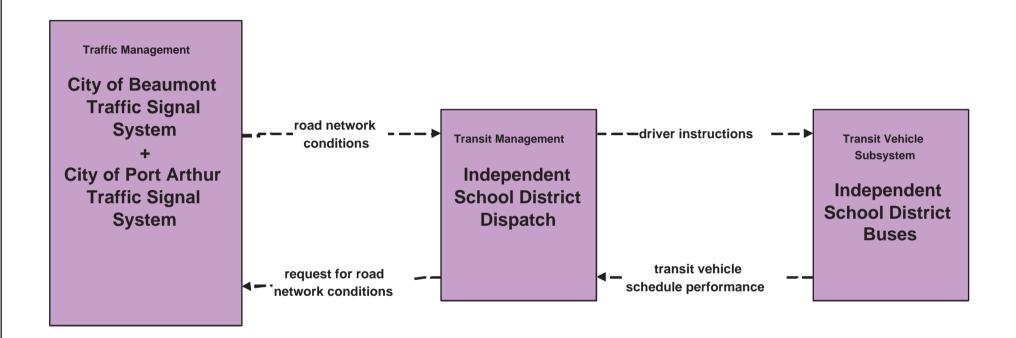
APTS2 - Transit Fixed-Route Operations City of Beaumont Transit

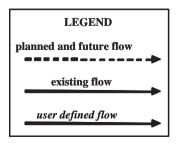


APTS 2 - Transit Fixed-Route Operations Port Arthur Transit

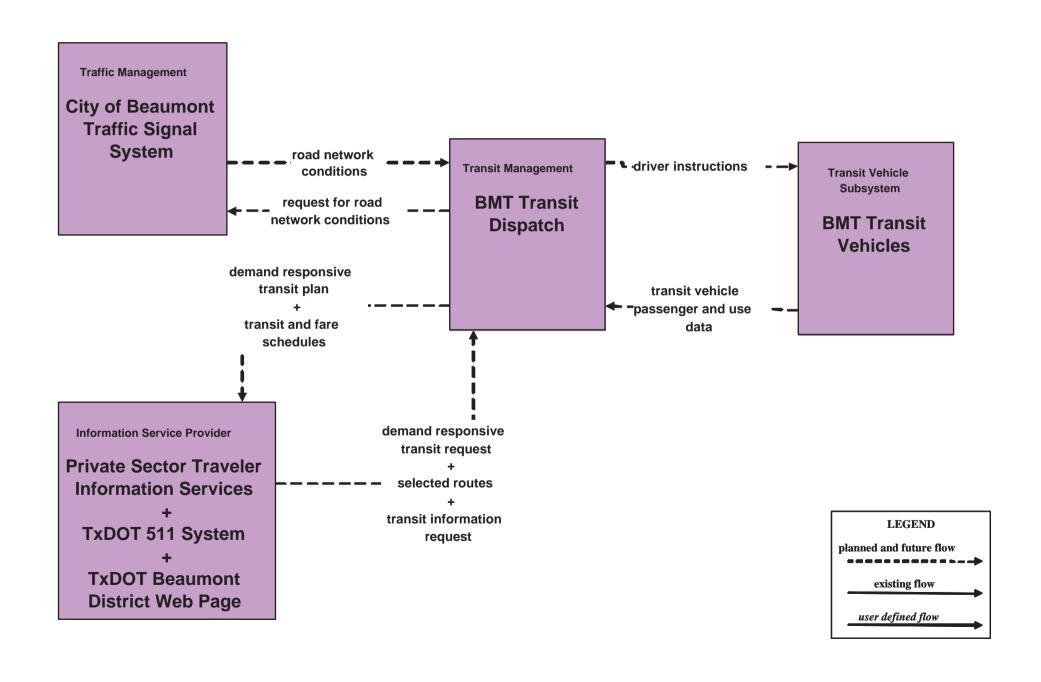


APTS 2 - Transit Fixed-Route Operations Independent School Districts

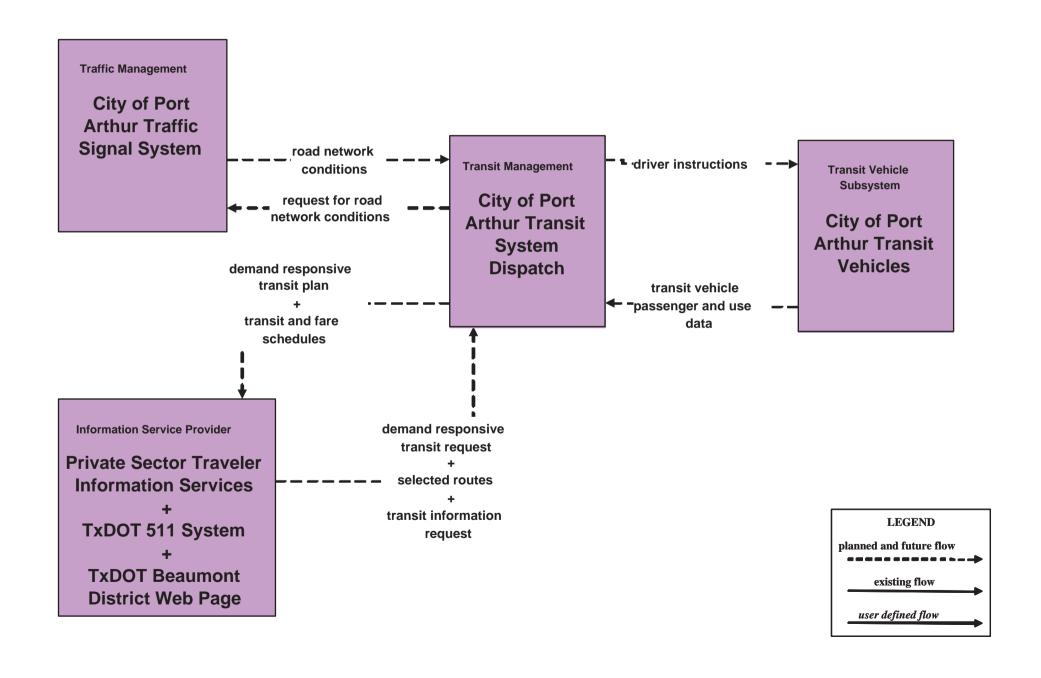




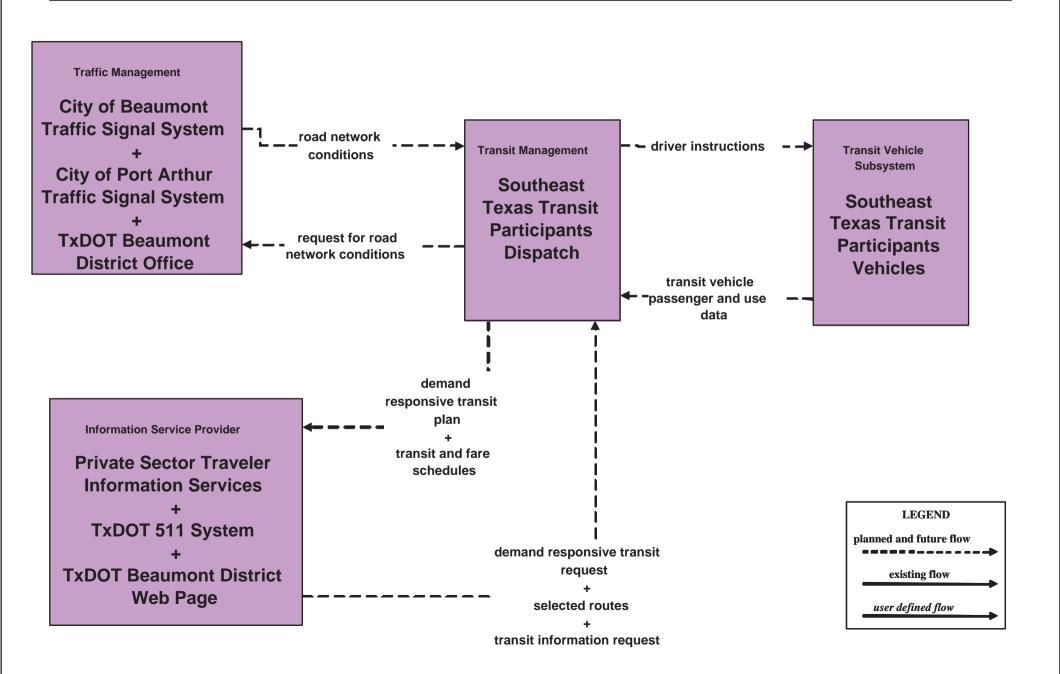
APTS 3 - Demand Response Transit Operations City of Beaumont Transit



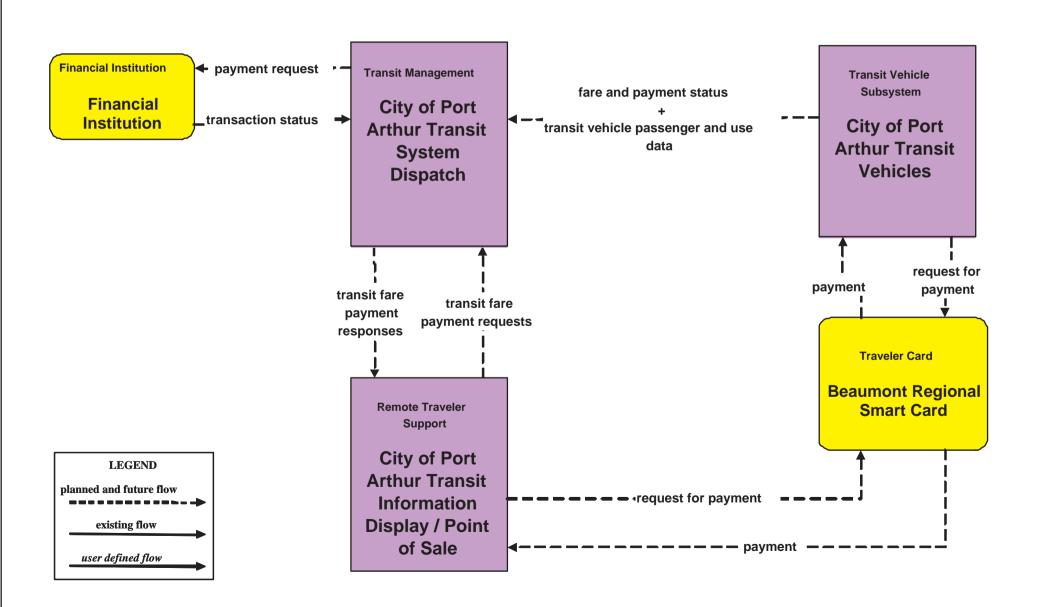
APTS 3 - Demand Response Transit Operations City of Port Arthur Transit



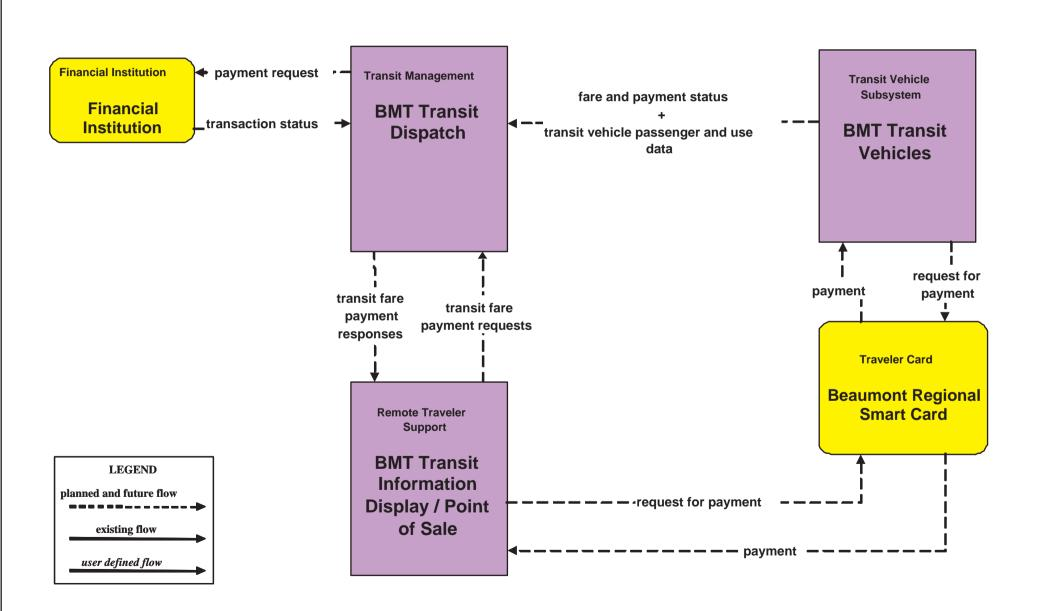
APTS3 - Demand Response Transit Operations Southeast Texas Transit



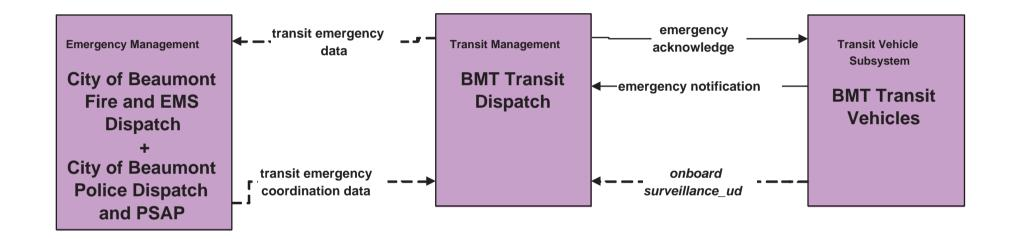
APTS4 - Transit Passenger and Fare Payment City of Port Arthur Transit

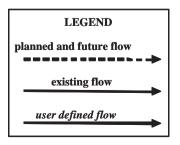


APTS4 - Transit Passenger and Fare Payment BMT Transit

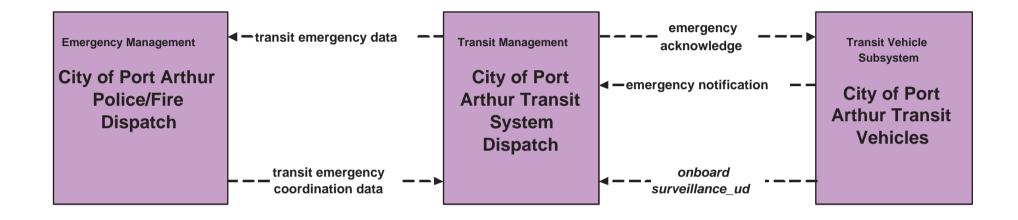


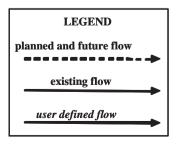
APTS5 - Transit Security City of Beaumont Transit



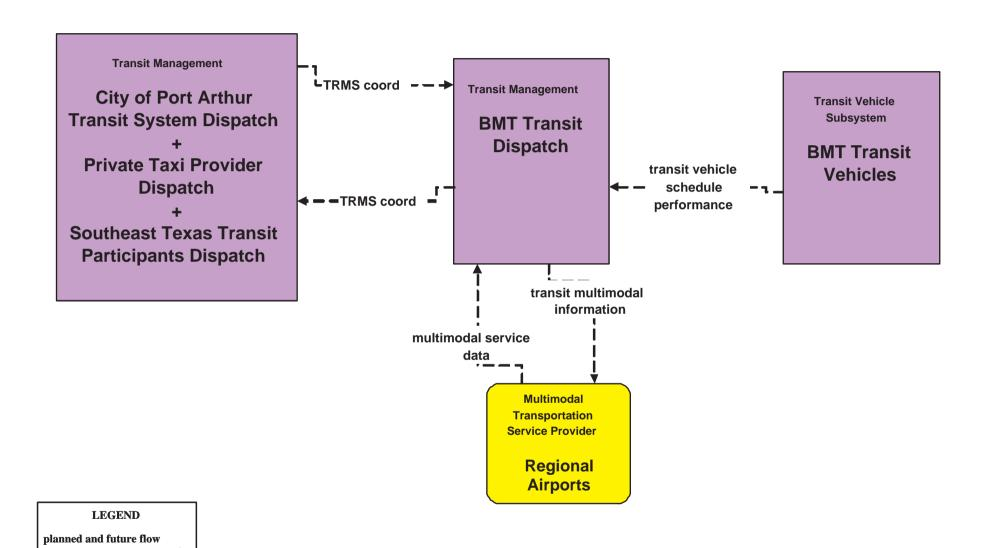


APTS 5 - Transit Security Port Arthur Transit Systems





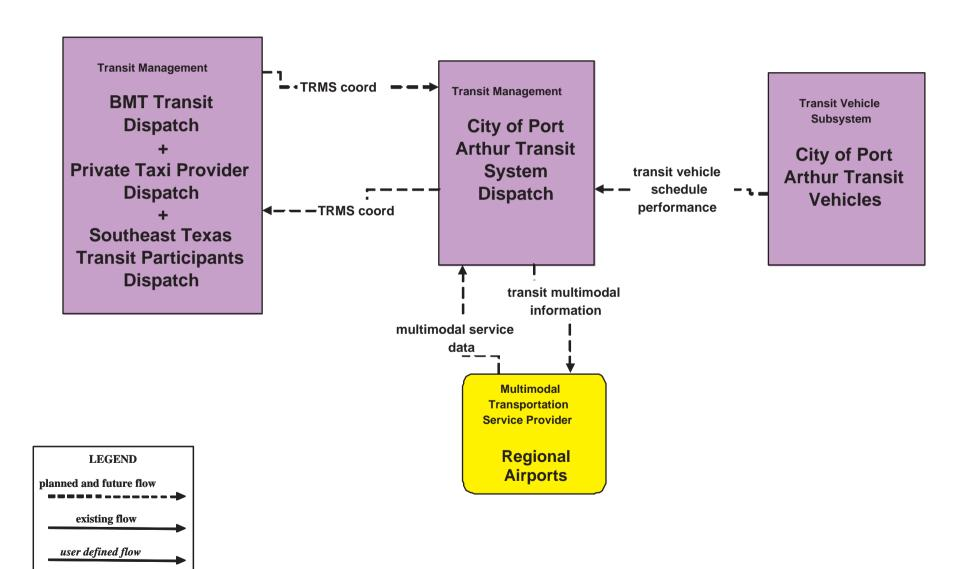
APTS7 - Multimodal Coordination City of Beaumont Transit



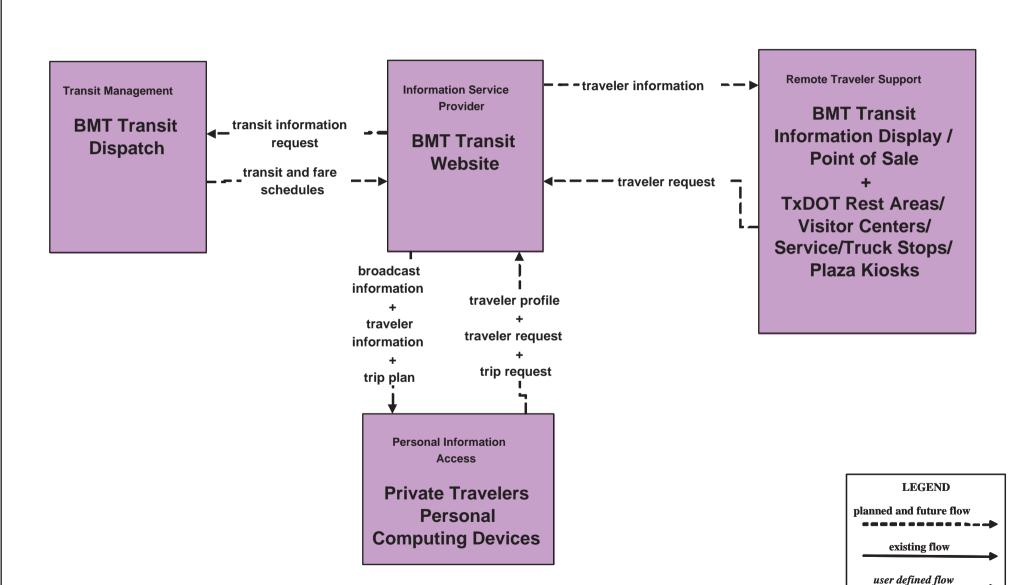
existing flow

user defined flow

APTS7 - Multimodal Coordination Port Arthur Transit



APTS8 - Transit Traveler Information City of Beaumont Transit



APTS8 - Transit Traveler Information City of Port Arthur Transit

