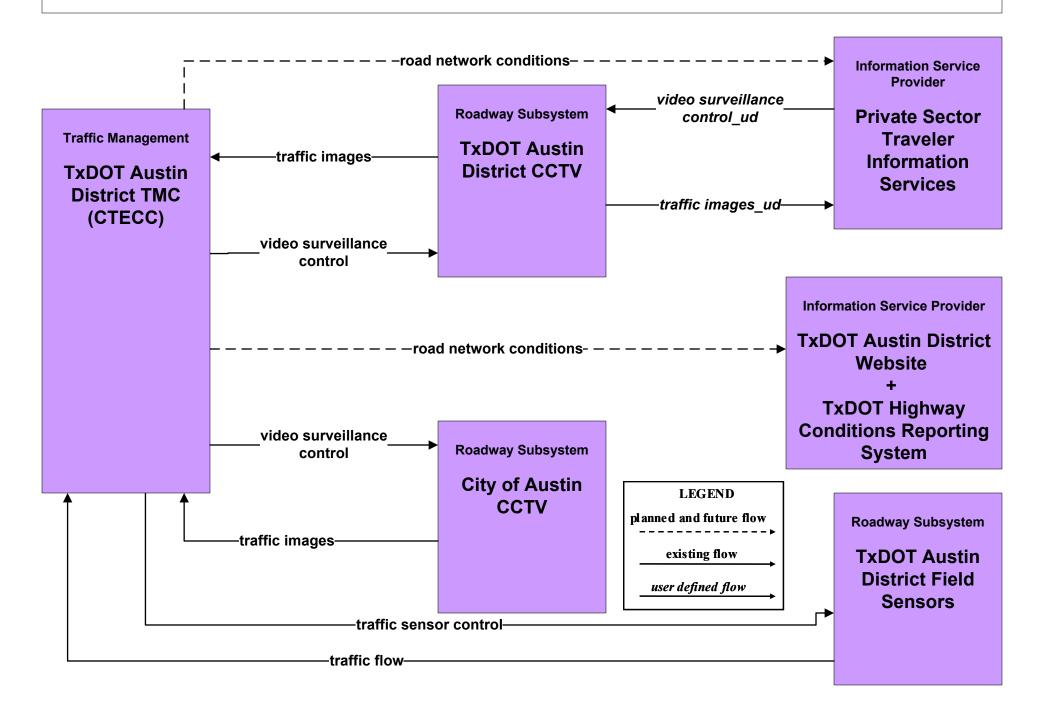
Austin Regional ITS Architecture

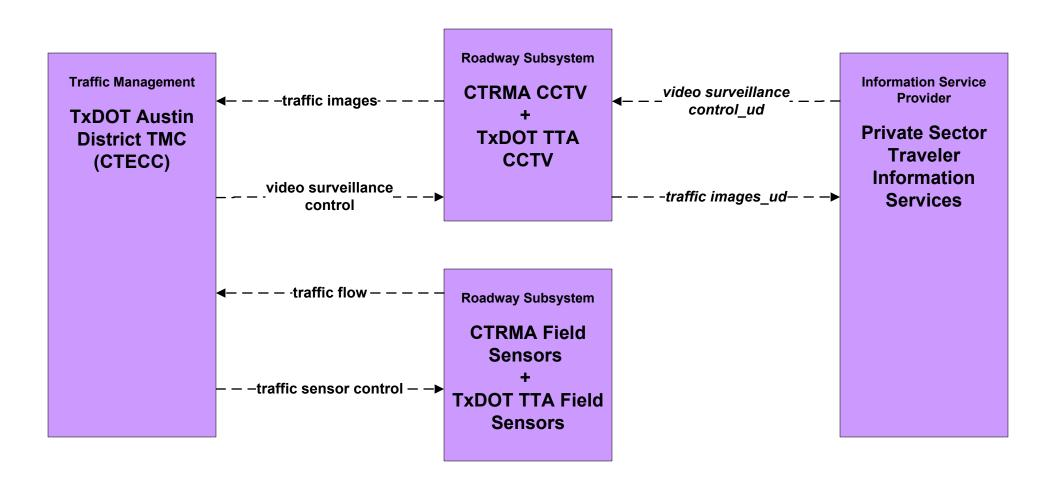
Customized Market Package Diagrams

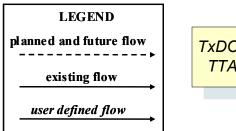
Advanced Traffic Management Systems (ATMS)

ATMS01 - Network Surveillance TxDOT Austin District TMC (CTECC) (1 of 2)



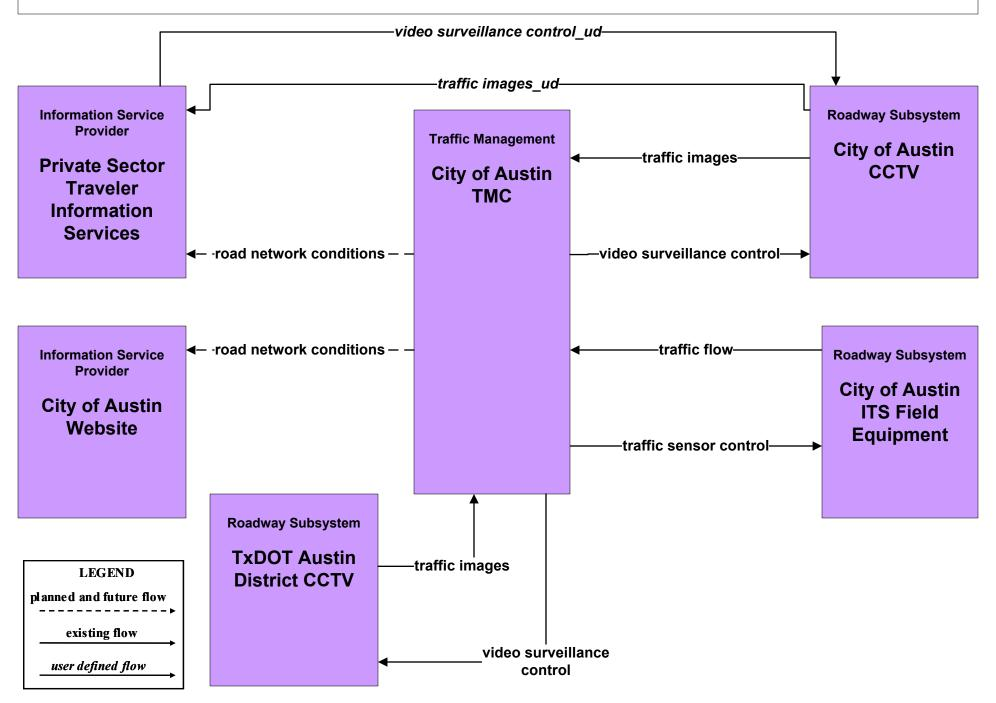
ATMS01 - Network Surveillance TxDOT Austin District TMC (CTECC) (2 of 2)



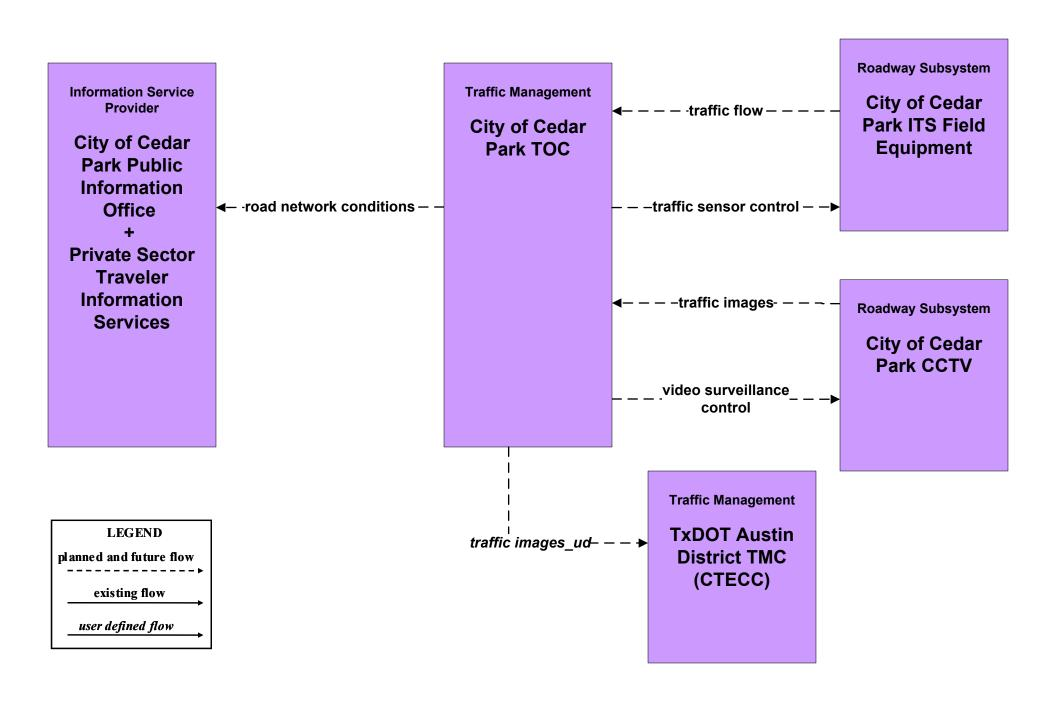


TxDOT will control CTRMA and TTA CCTV and field sensors

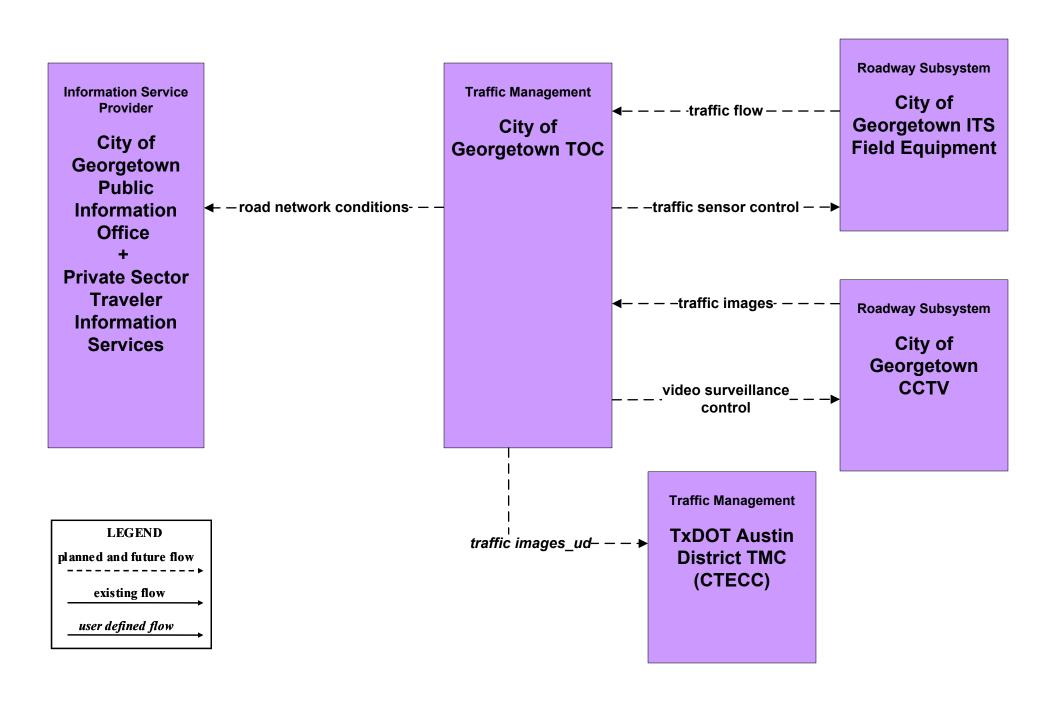
ATMS01 - Network Surveillance City of Austin Traffic Management Center



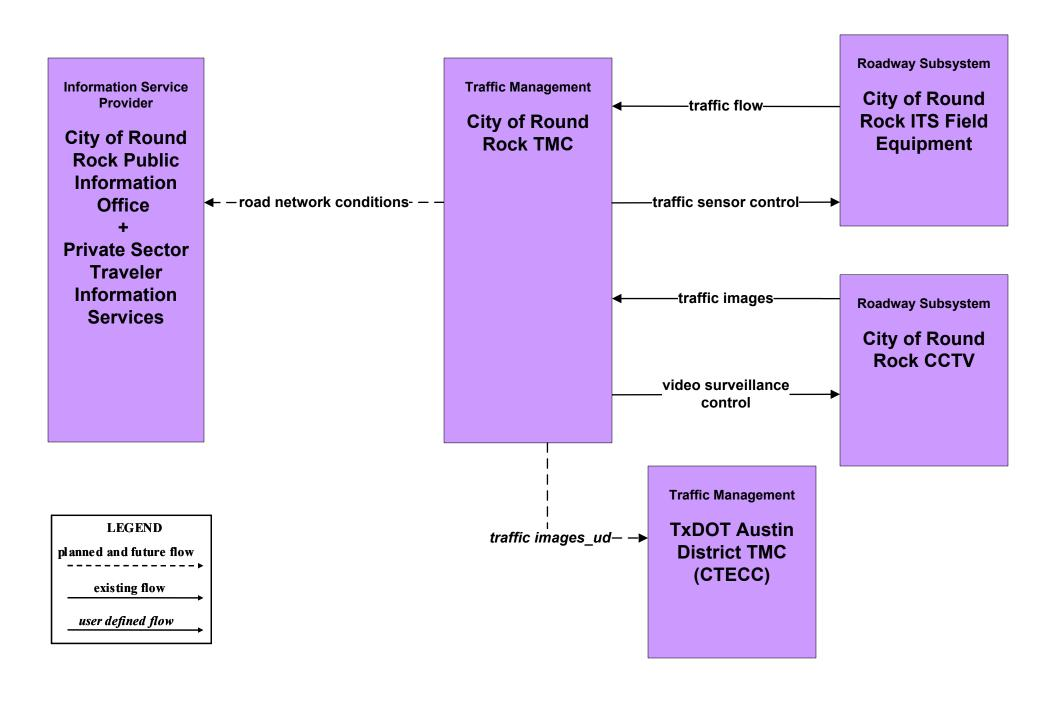
ATMS01 - Network Surveillance City of Cedar Park Traffic Management Center



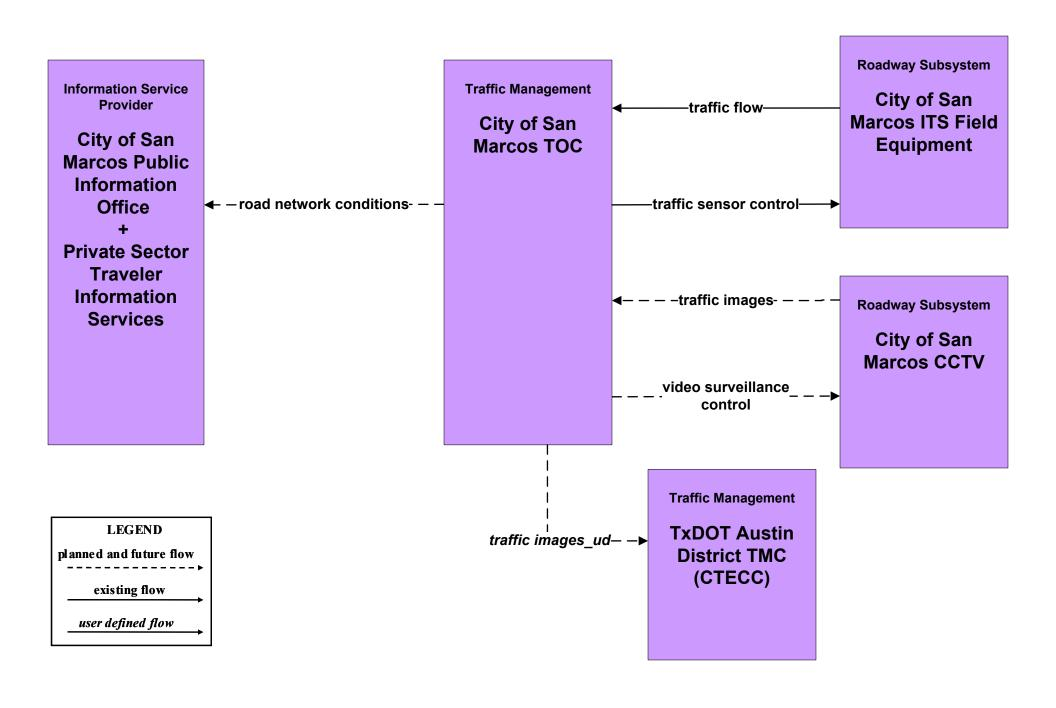
ATMS01 - Network Surveillance City of Georgetown Traffic Management Center



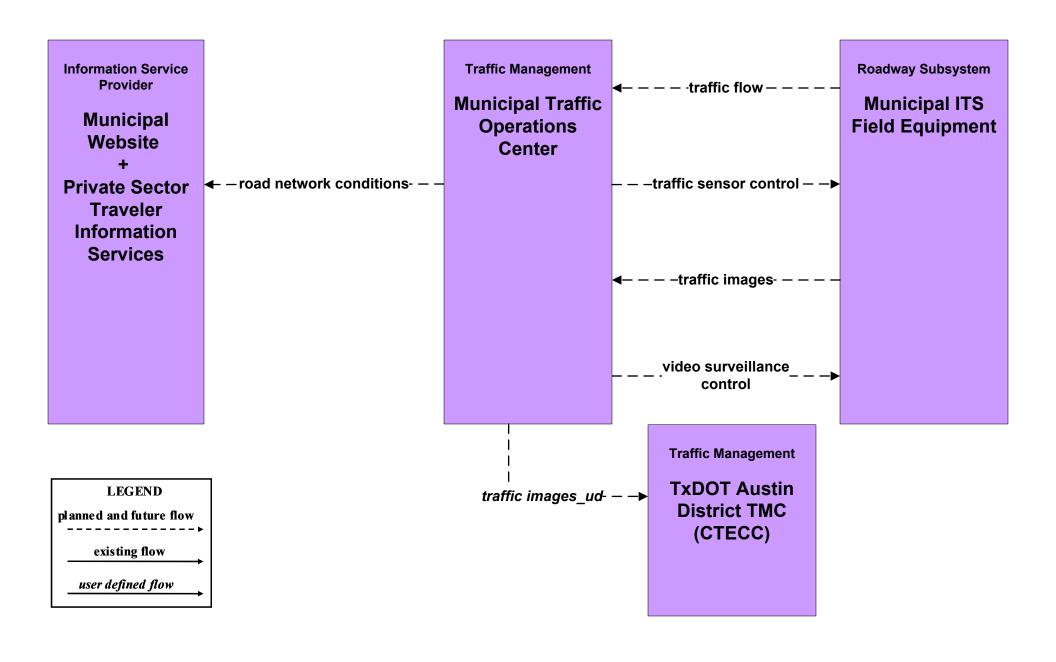
ATMS01 - Network Surveillance City of Round Rock Traffic Management Center



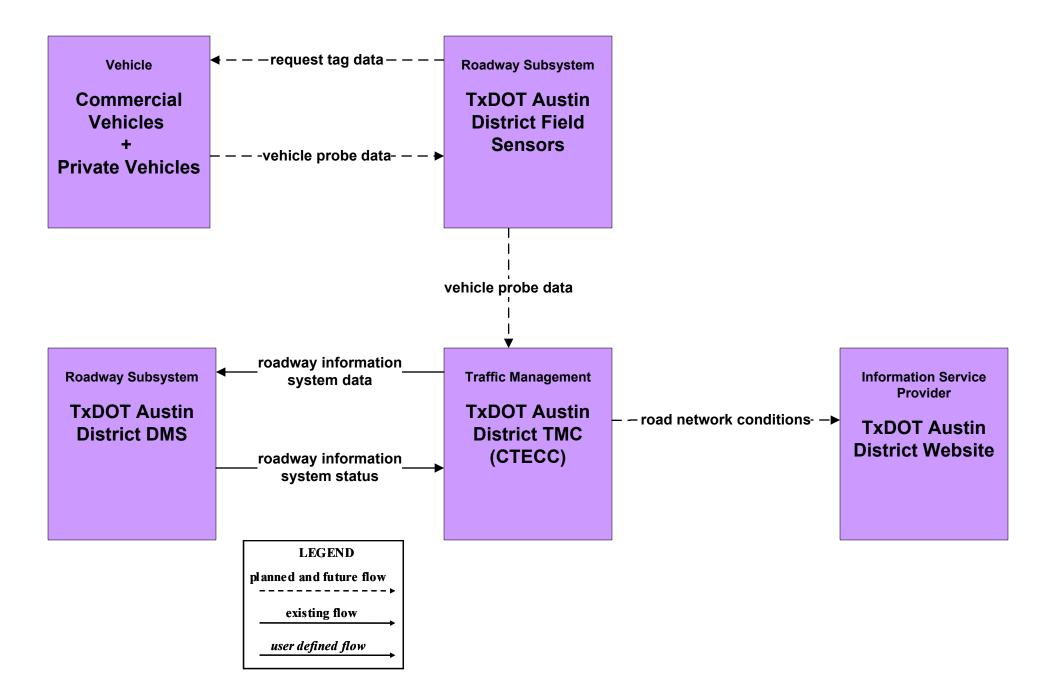
ATMS01 - Network Surveillance City of San Marcos Rock Traffic Management Center



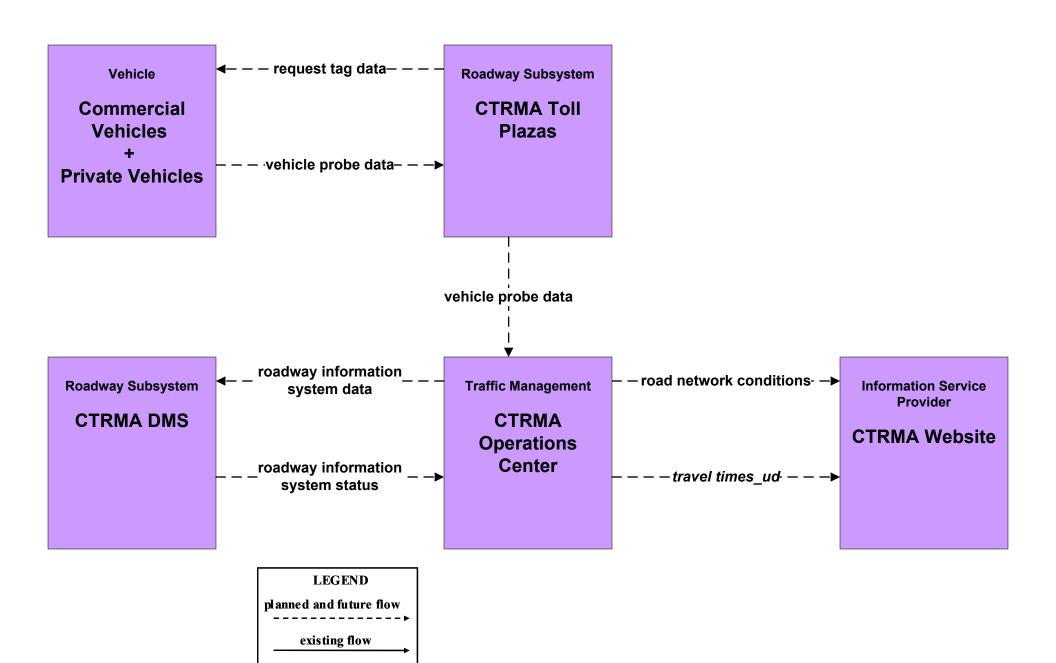
ATMS01 - Network Surveillance Municipal Traffic Operations Center



ATMS02 - Probe Surveillance TxDOT Austin District TMC (CTECC)

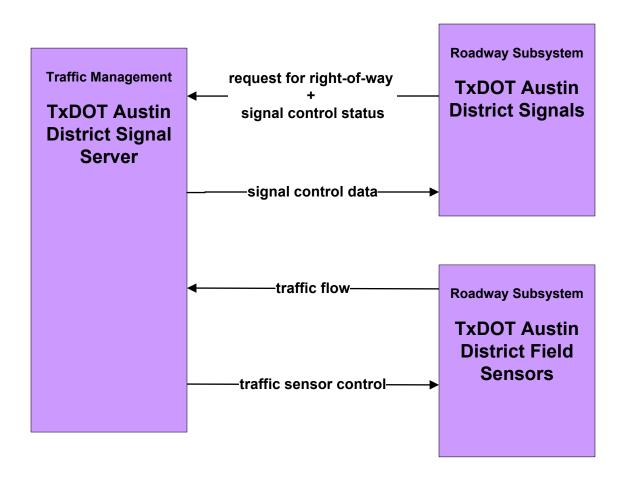


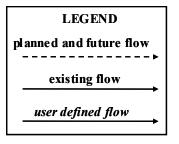
ATMS02 - Probe Surveillance CTRMA



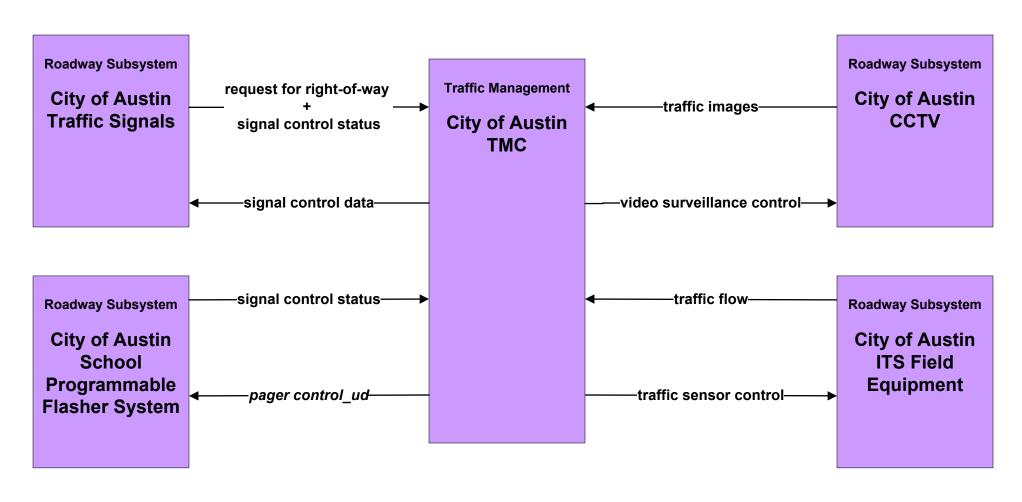
user defined flow

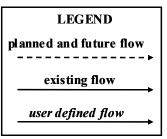
ATMS03 - Surface Street Control TxDOT Austin District Signal Server



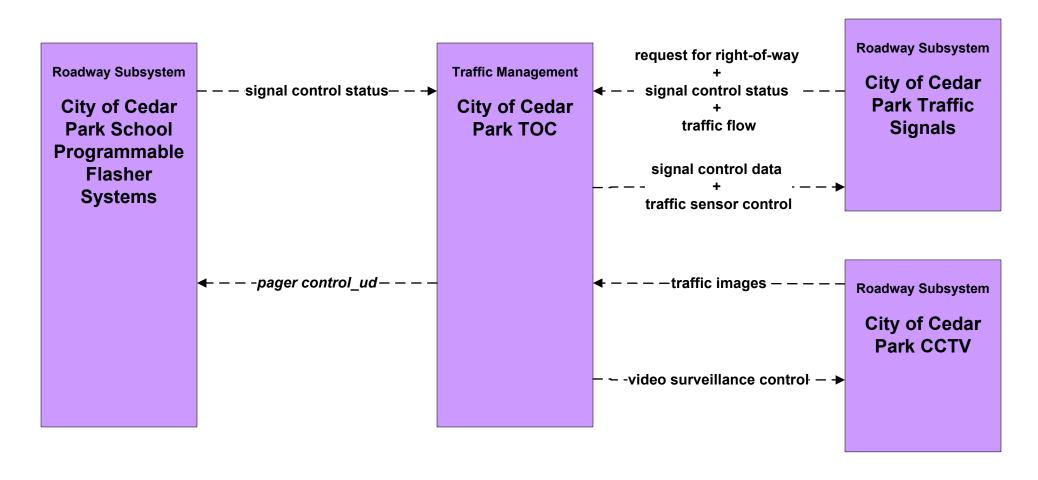


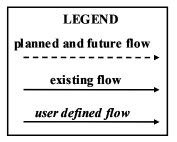
ATMS03 - Surface Street Control City of Austin Traffic Management Center



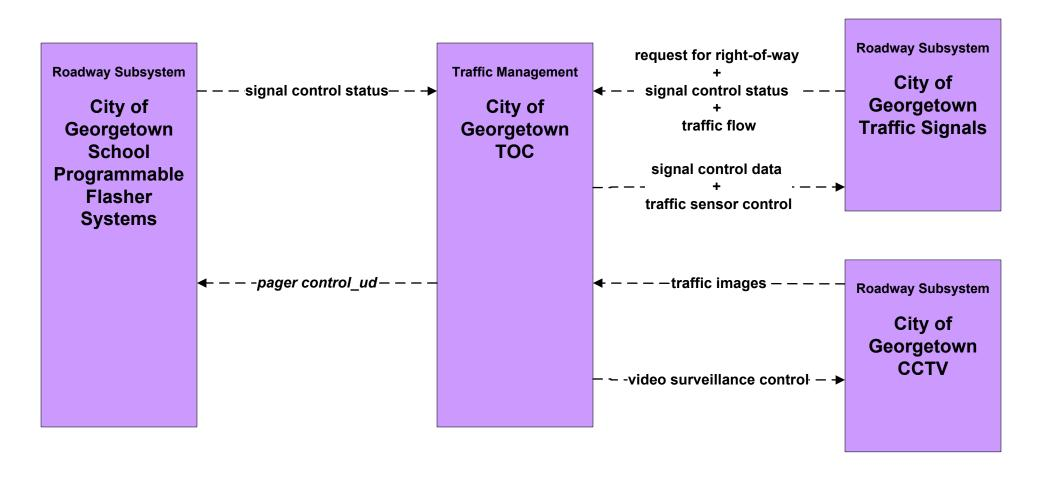


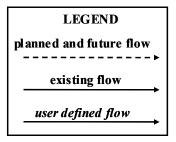
ATMS03 - Surface Street Control City of Cedar Park Traffic Operations Center



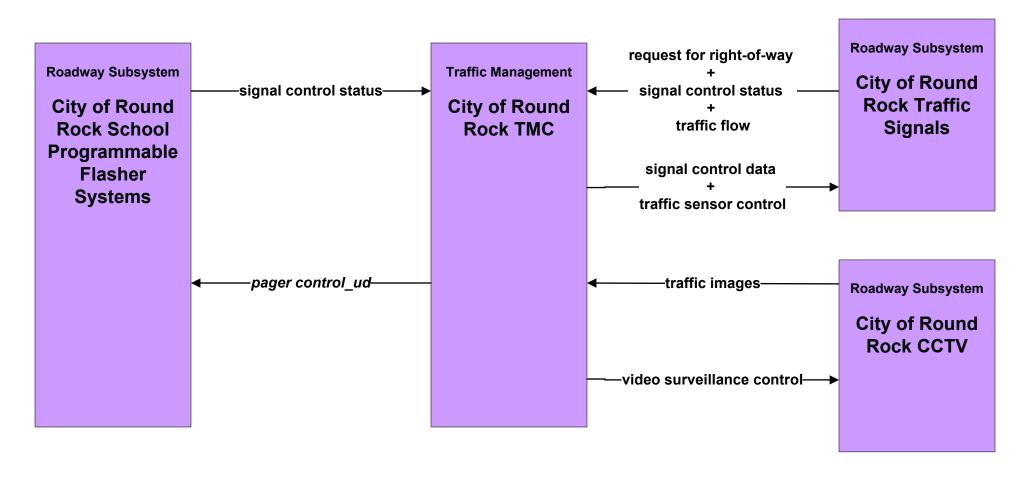


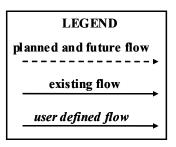
ATMS03 - Surface Street Control City of Georgetown Traffic Operations Center



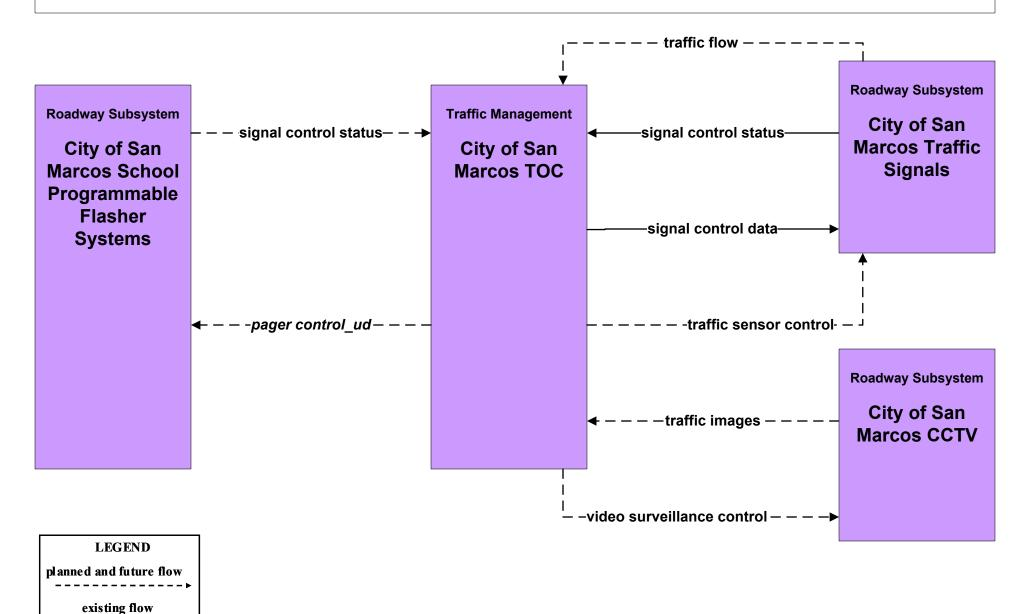


ATMS03 - Surface Street Control City of Round Rock Traffic Management Center



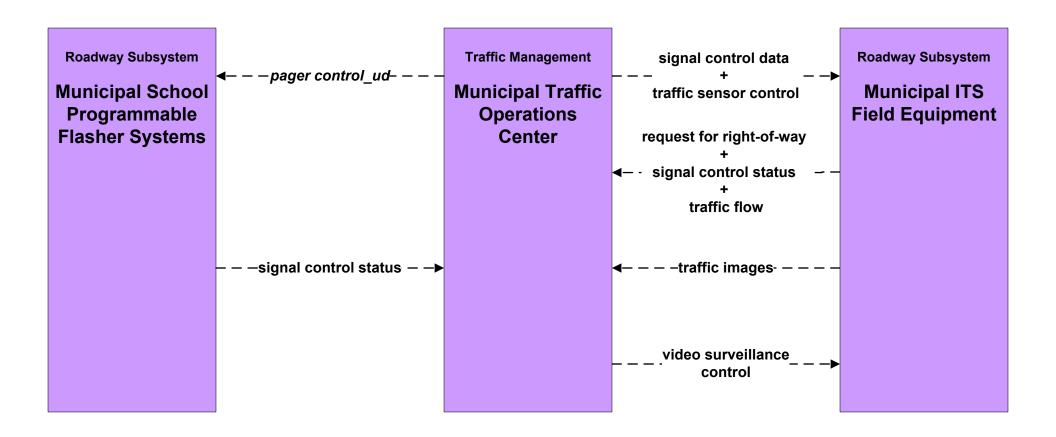


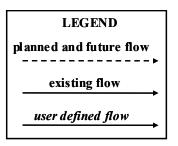
ATMS03 - Surface Street Control City of San Marcos Traffic Operations Center



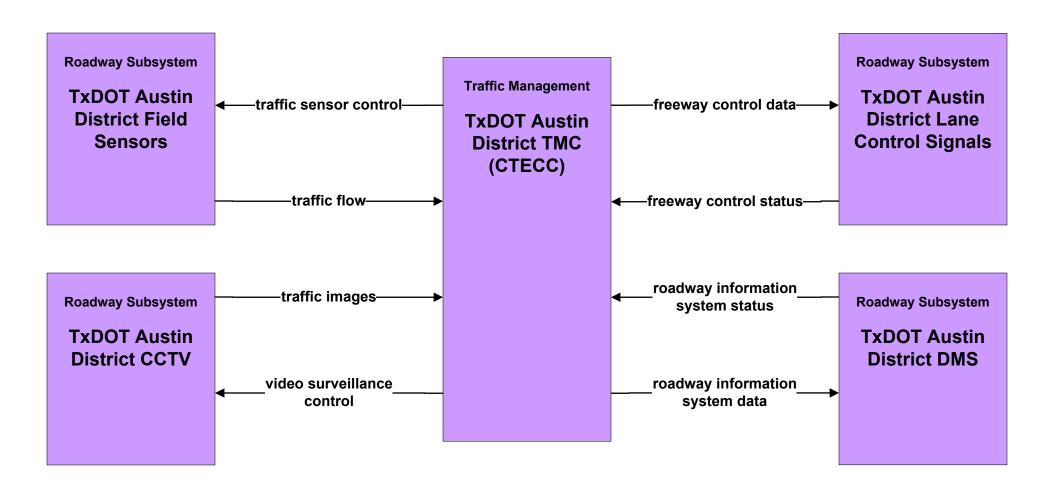
user defined flow

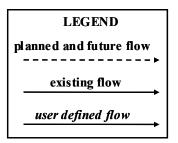
ATMS03 - Surface Street Control Municipal Traffic Operations Center



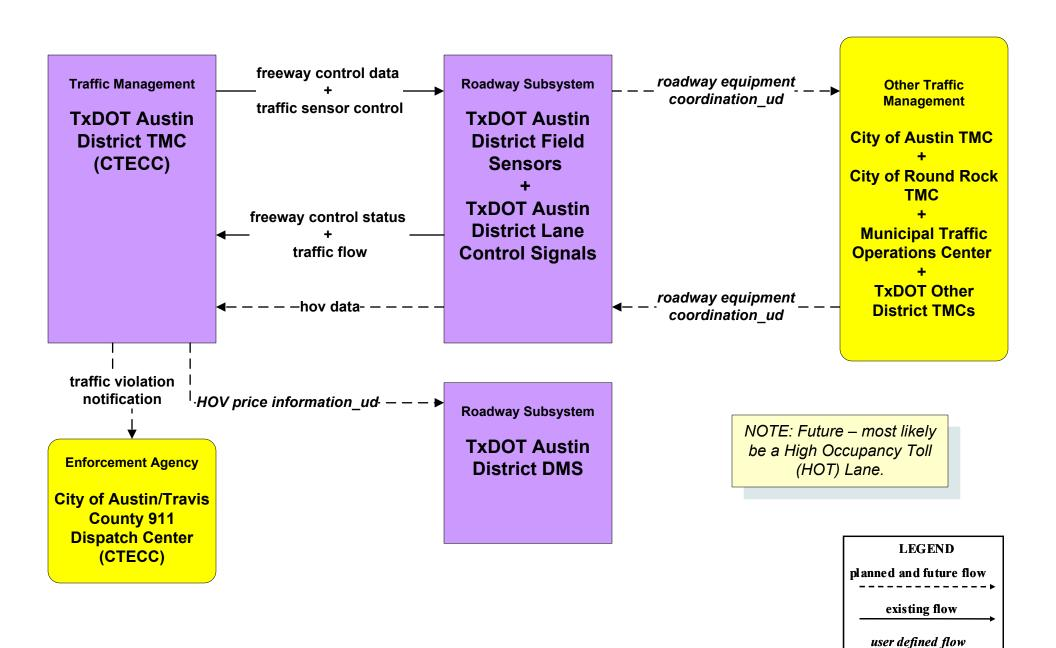


ATMS04 - Freeway Control TxDOT Austin District TMC (CTECC)

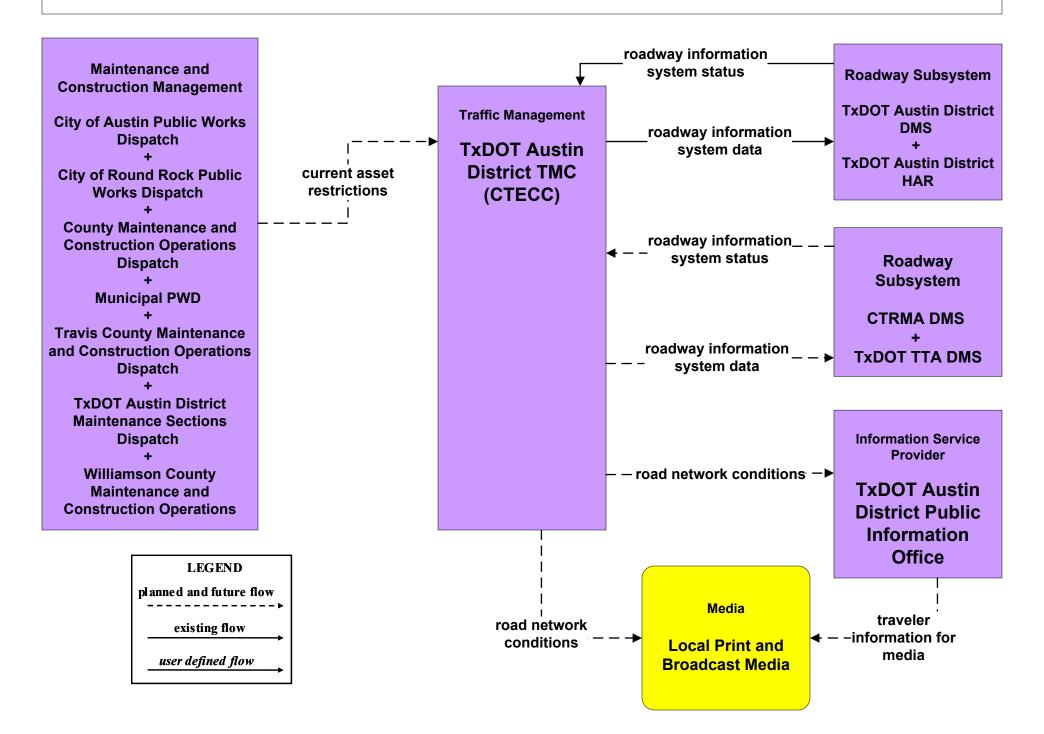




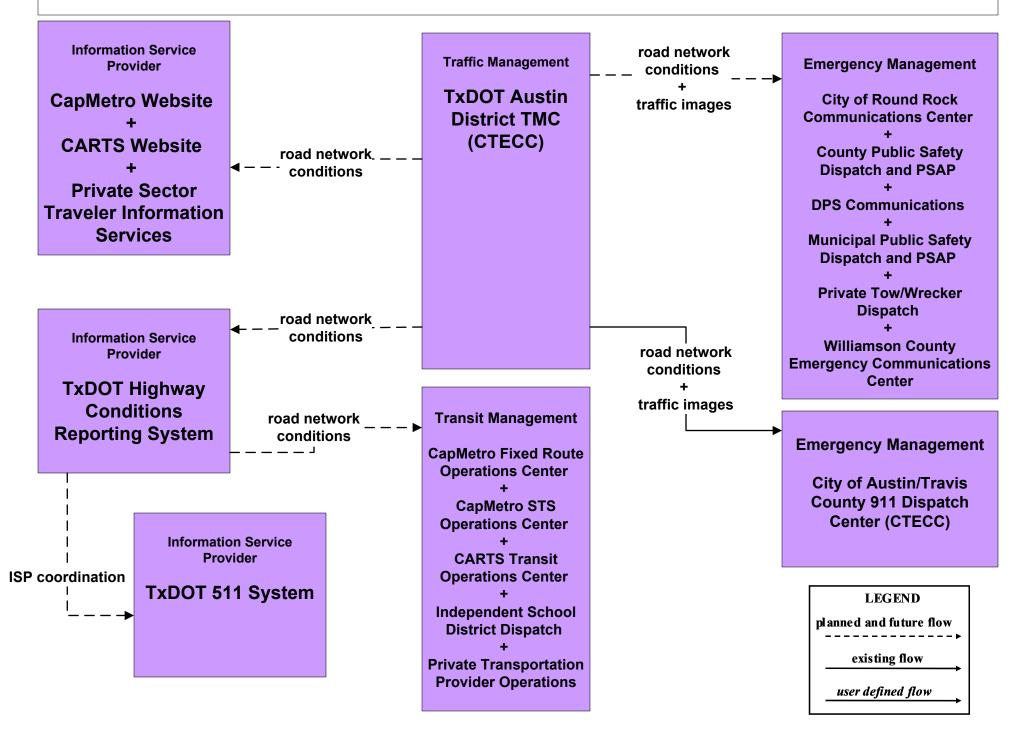
ATMS05 - HOV Lane Management TxDOT Austin District TMC (CTECC)



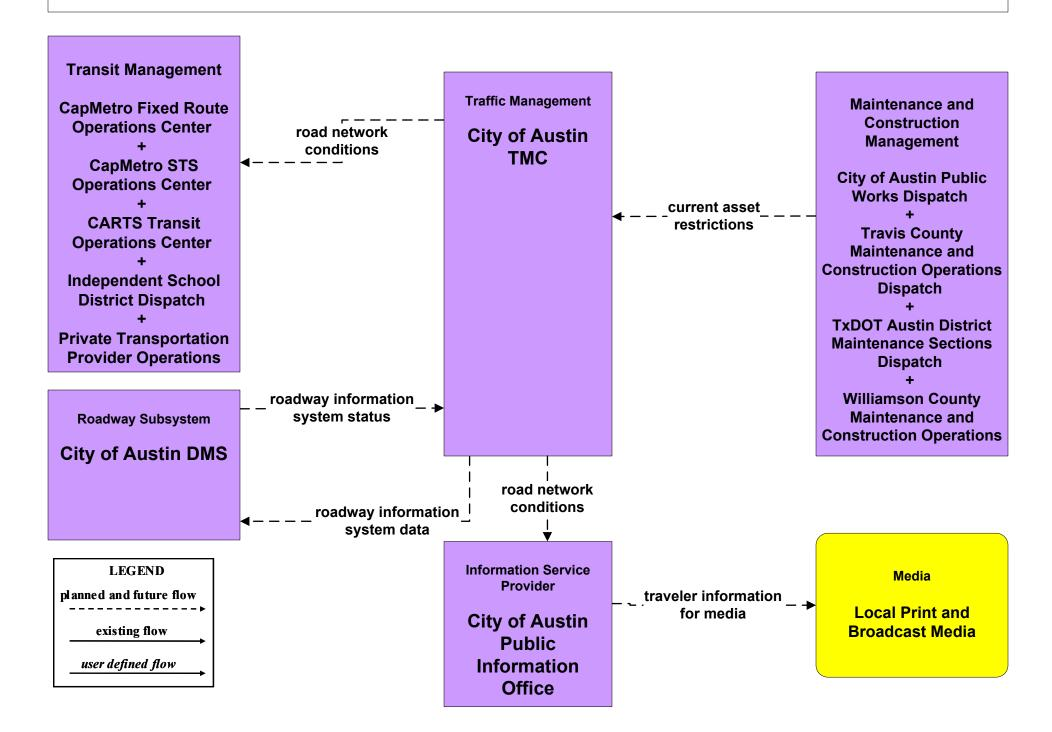
ATMS06 - Traffic Information Dissemination TxDOT Austin District TMC (CTECC) (1 of 2)



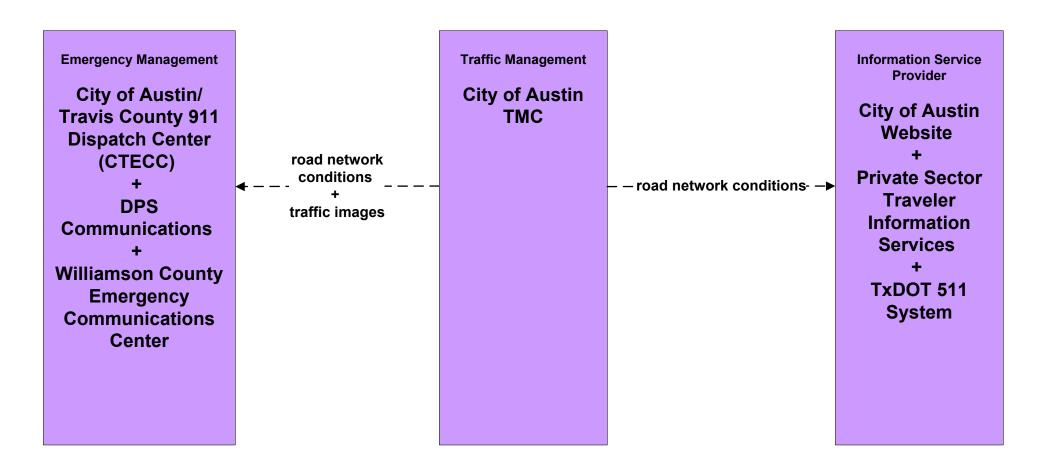
ATMS06 - Traffic Information Dissemination TxDOT Austin District TMC (CTECC) (2 of 2)

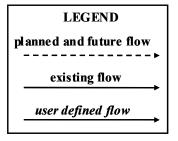


ATMS06 - Traffic Information Dissemination City of Austin Traffic Management Center (1 of 2)

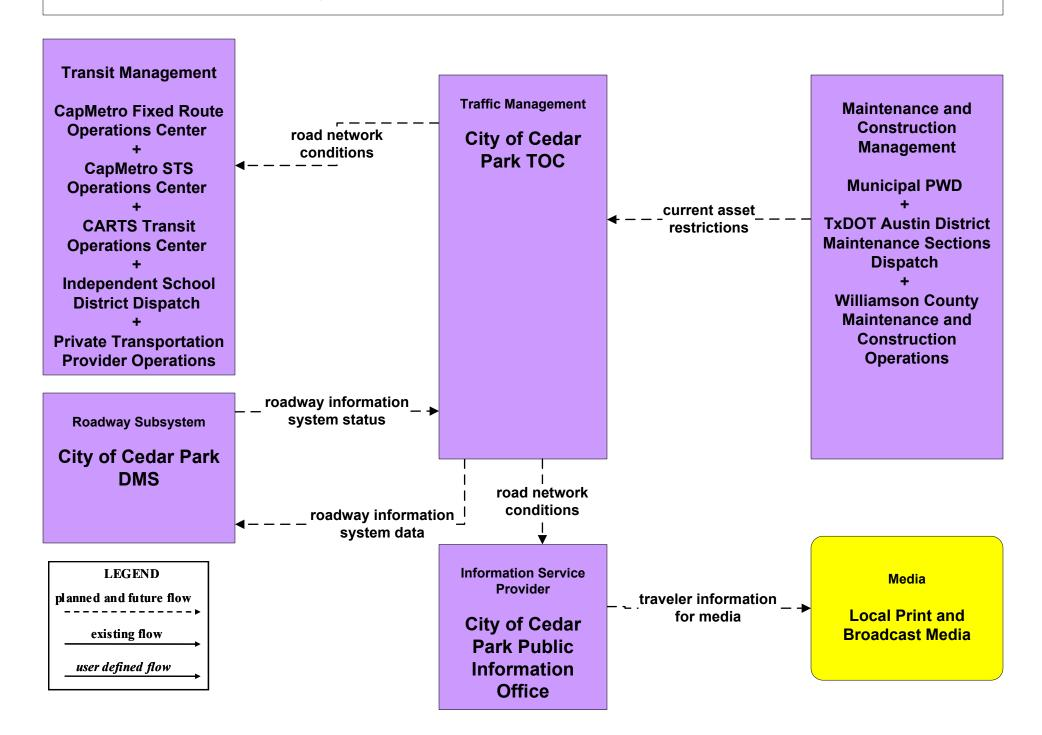


ATMS06 - Traffic Information Dissemination City of Austin Traffic Management Center (2 of 2)

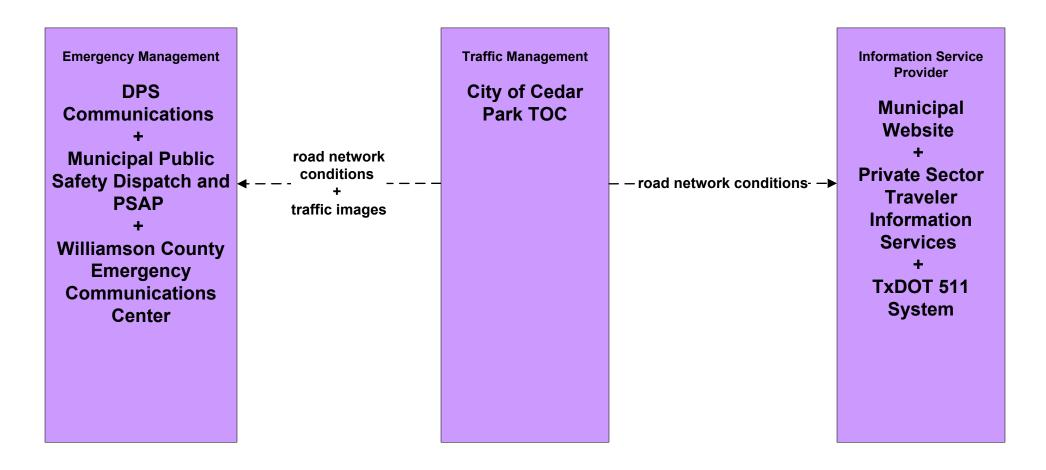


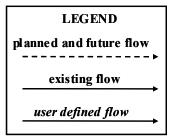


ATMS06 - Traffic Information Dissemination City of Cedar Park Traffic Operations Center (1 of 2)

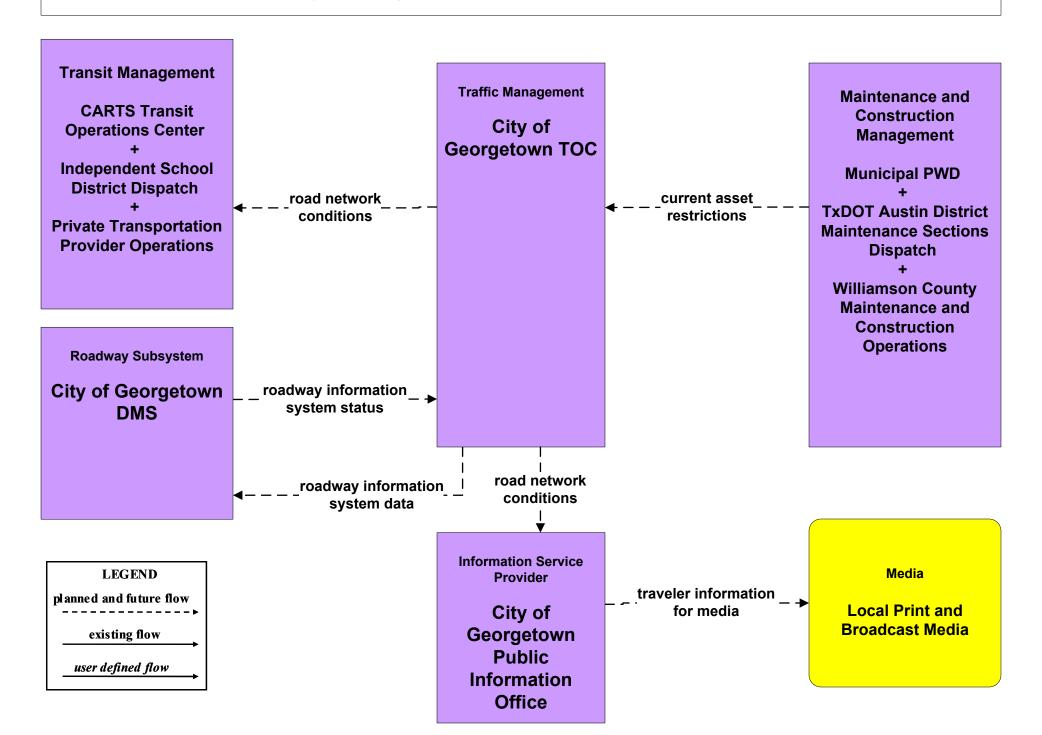


ATMS06 - Traffic Information Dissemination City of Cedar Park Traffic Operations Center (2 of 2)

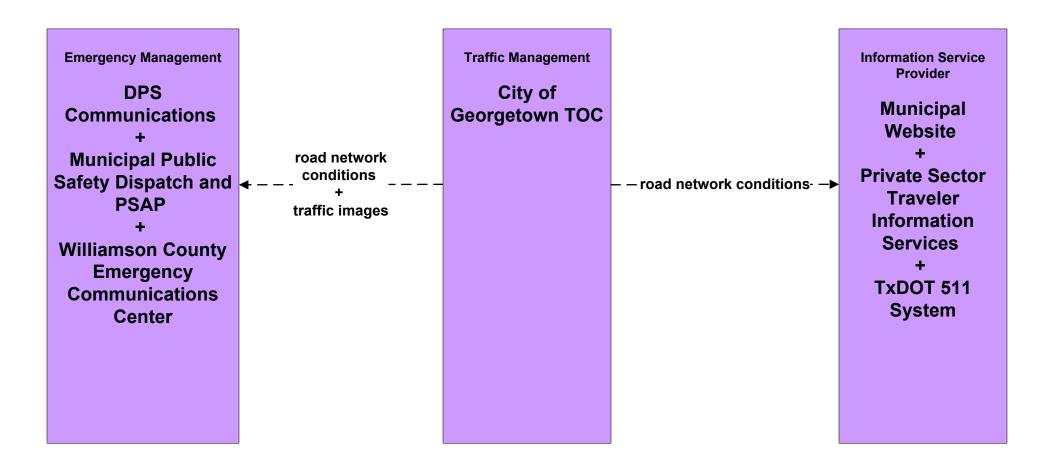


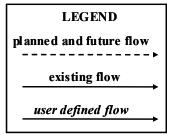


ATMS06 - Traffic Information Dissemination City of Georgetown Traffic Operations Center (1 of 2)

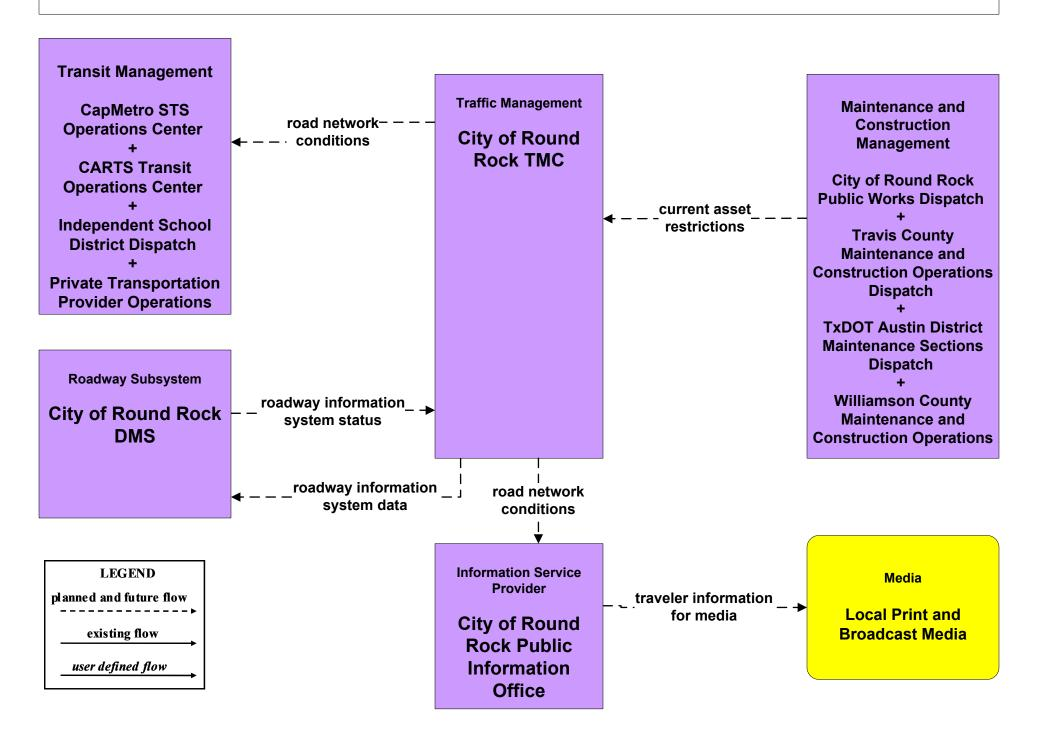


ATMS06 - Traffic Information Dissemination City of Georgetown Traffic Operations Center (2 of 2)

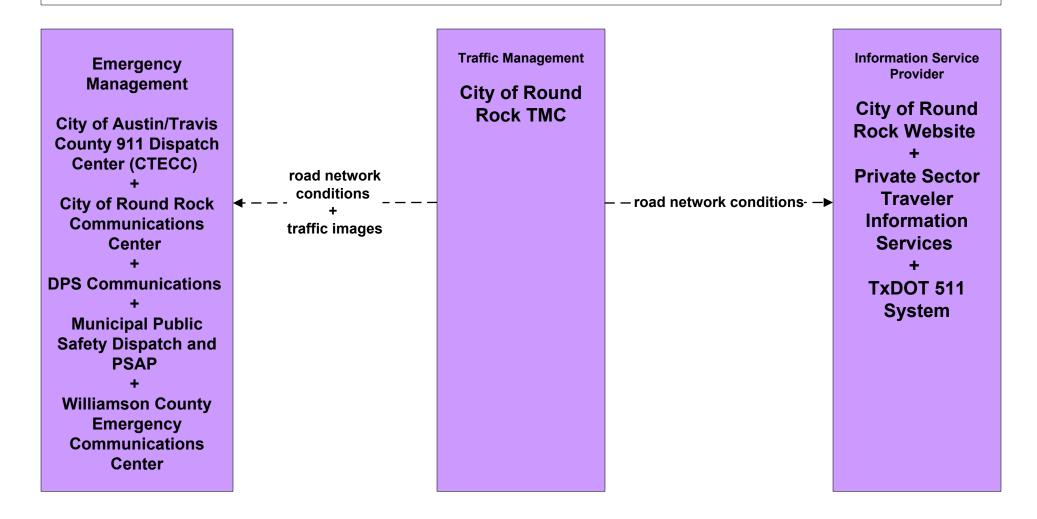


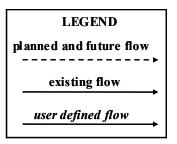


ATMS06 - Traffic Information Dissemination City of Round Rock Traffic Management Center (1 of 2)

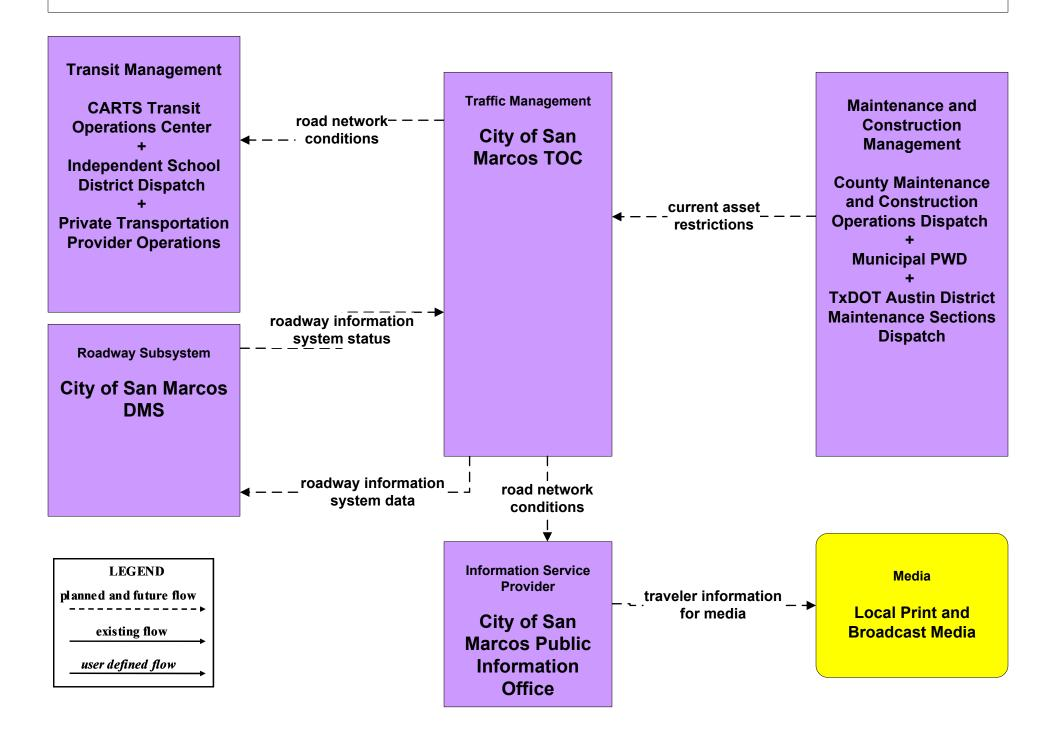


ATMS06 - Traffic Information Dissemination City of Round Rock Traffic Management Center (2 of 2)

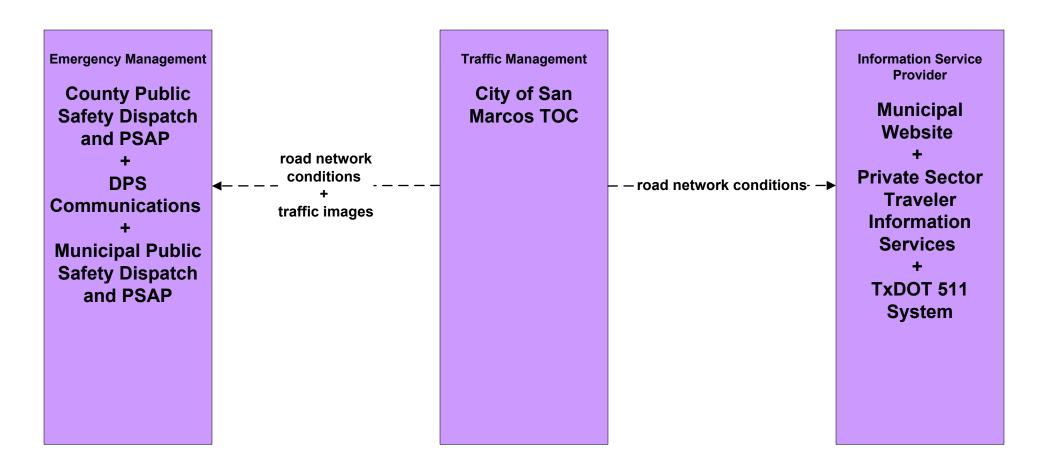


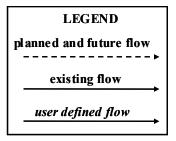


ATMS06 - Traffic Information Dissemination City of San Marcos Traffic Operations Center (1 of 2)

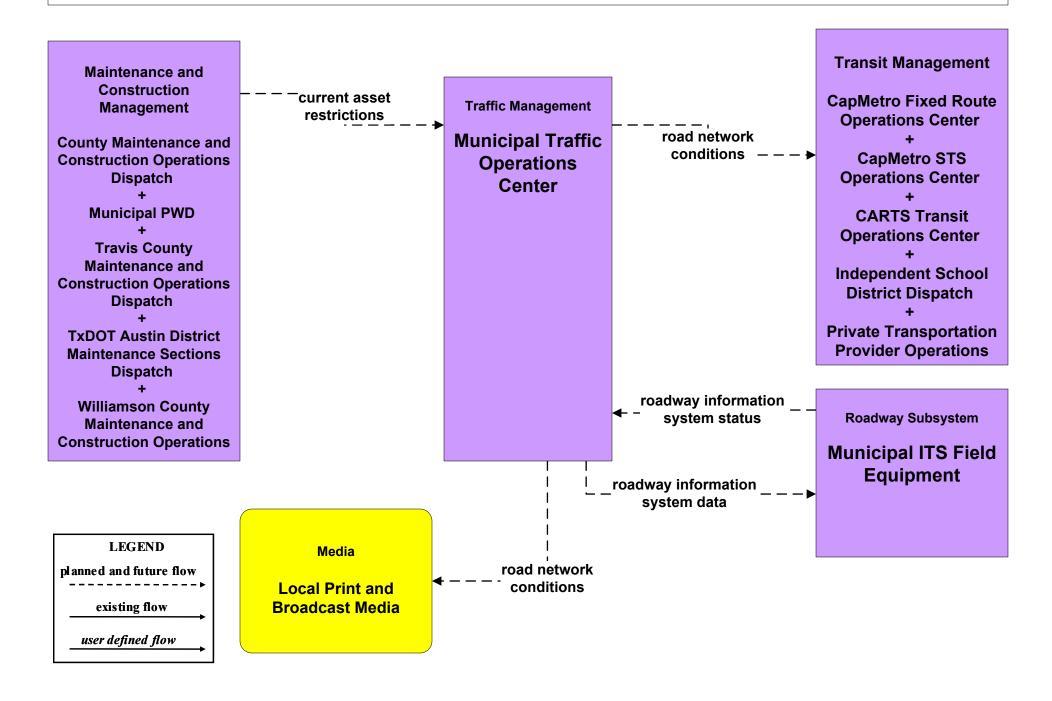


ATMS06 - Traffic Information Dissemination City of San Marcos Traffic Operations Center (2 of 2)

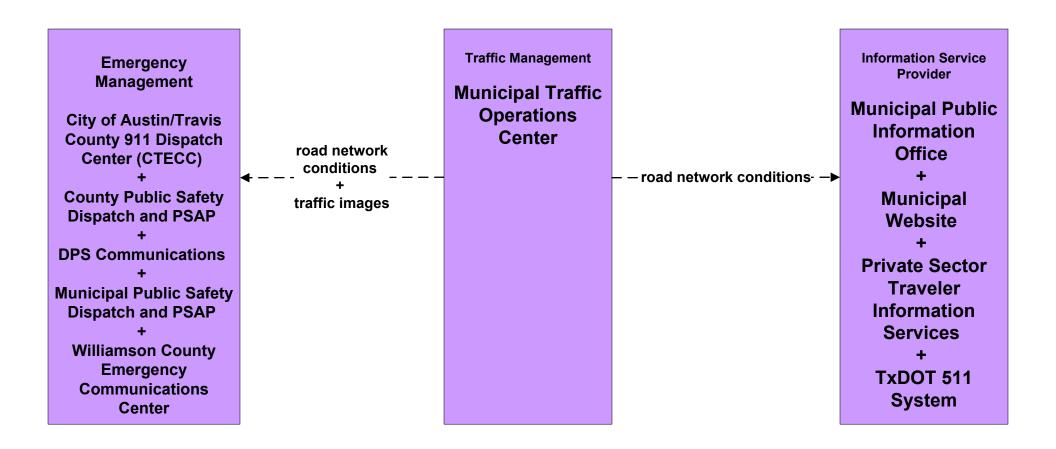


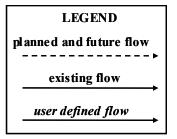


ATMS06 - Traffic Information Dissemination Municipal Traffic Operations Center (1 of 2)

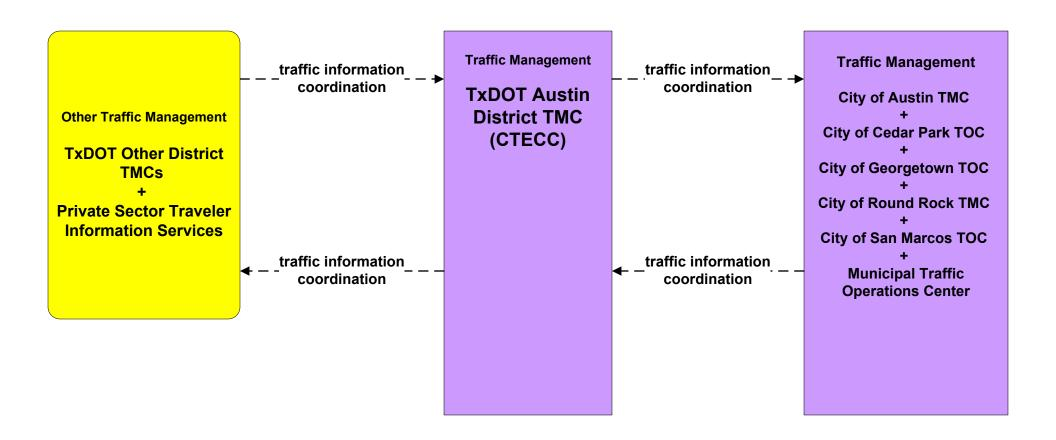


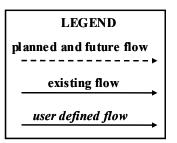
ATMS06 - Traffic Information Dissemination Municipal Traffic Operations Center (2 of 2)



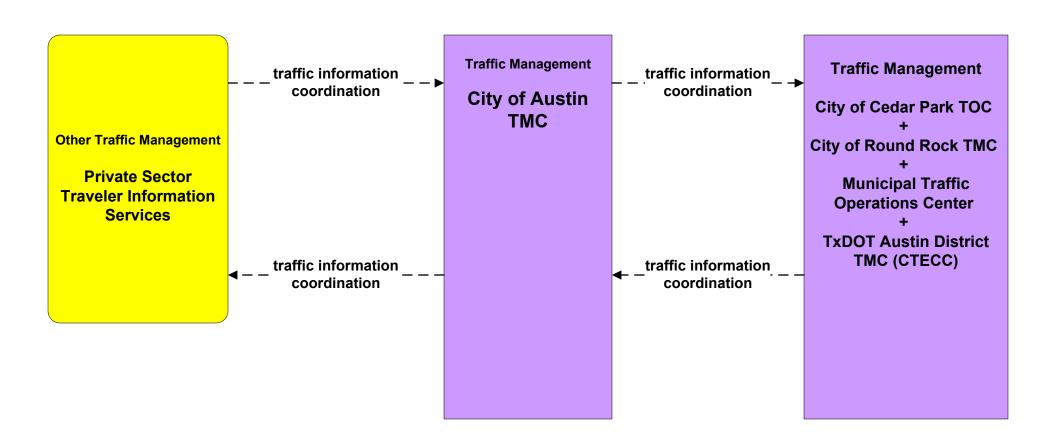


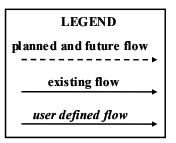
ATMS07 - Regional Traffic Control TxDOT Austin District TMC (CTECC)



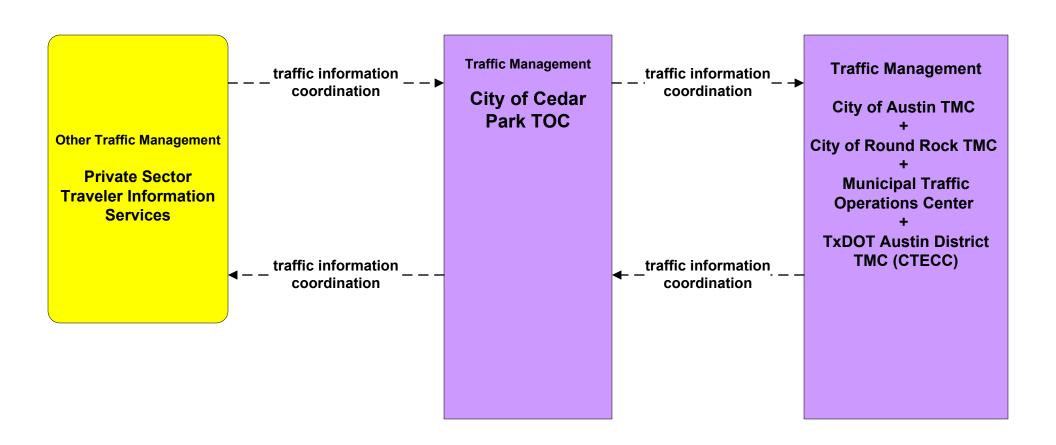


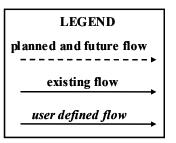
ATMS07 - Regional Traffic Control City of Austin TMC



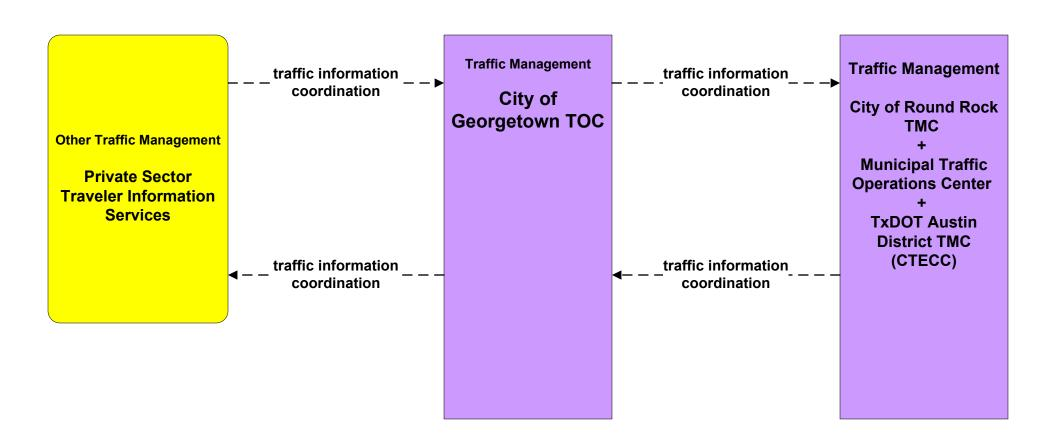


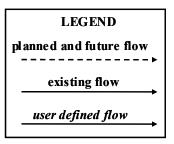
ATMS07 - Regional Traffic Control City of Cedar Park TOC



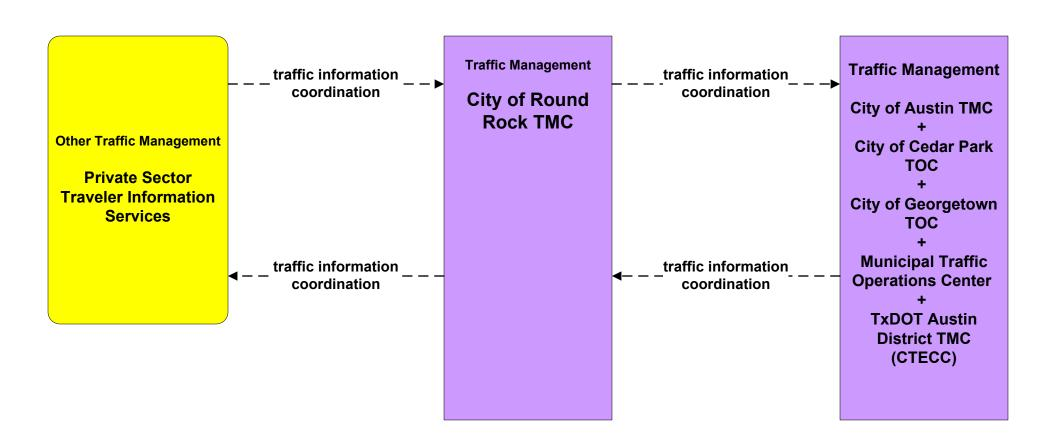


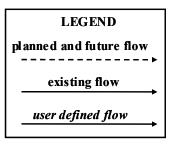
ATMS07 - Regional Traffic Control City of Georgetown TOC



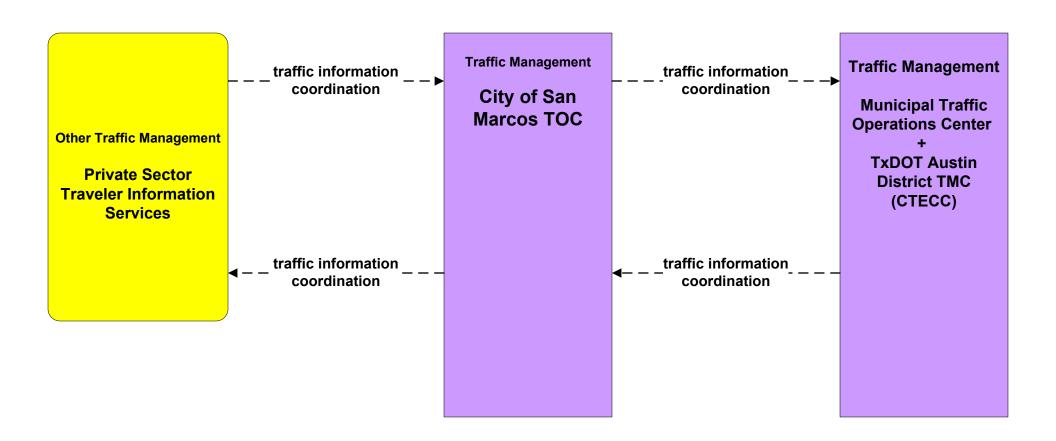


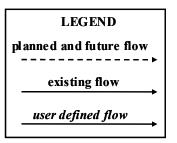
ATMS07 - Regional Traffic Control City of Round Rock TMC



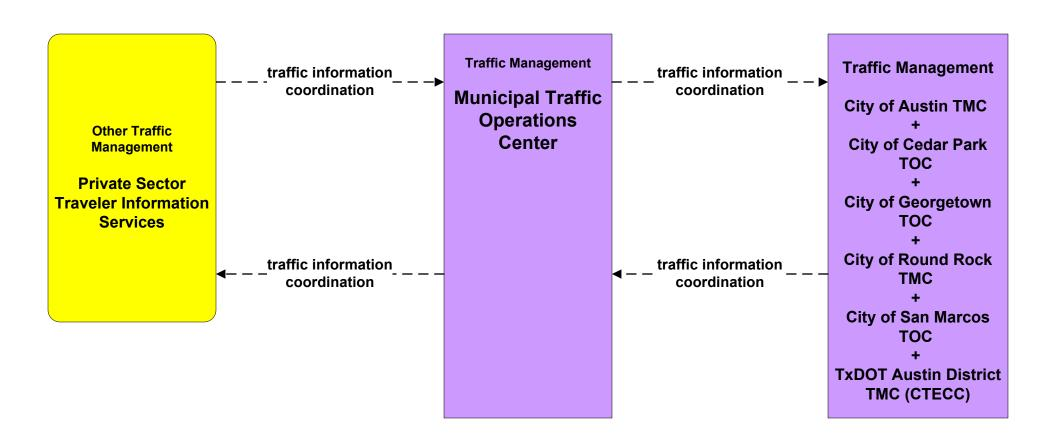


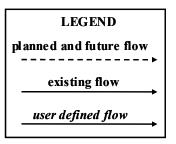
ATMS07 - Regional Traffic Control City of San Marcos TOC





ATMS07 - Regional Traffic Control Municipal TOC





Incident Management Overview

ATMS08 Covered

Emergency Management ←→ Traffic Management
Emergency Management ←→ Maintenance and Construction
Traffic Management ←→ Maintenance and Construction
Maintenance and Construction ←→ Maintenance and Construction
Event Plans and Weather ←→ Traffic Management & Emergency
Management (see MCs for M&C)

ATMS06, 03, 04, etc. Covered

Traffic Management ←→ Roadway

ATMS07 Covered

Traffic Management ←→ Traffic Management

EM1 Covered

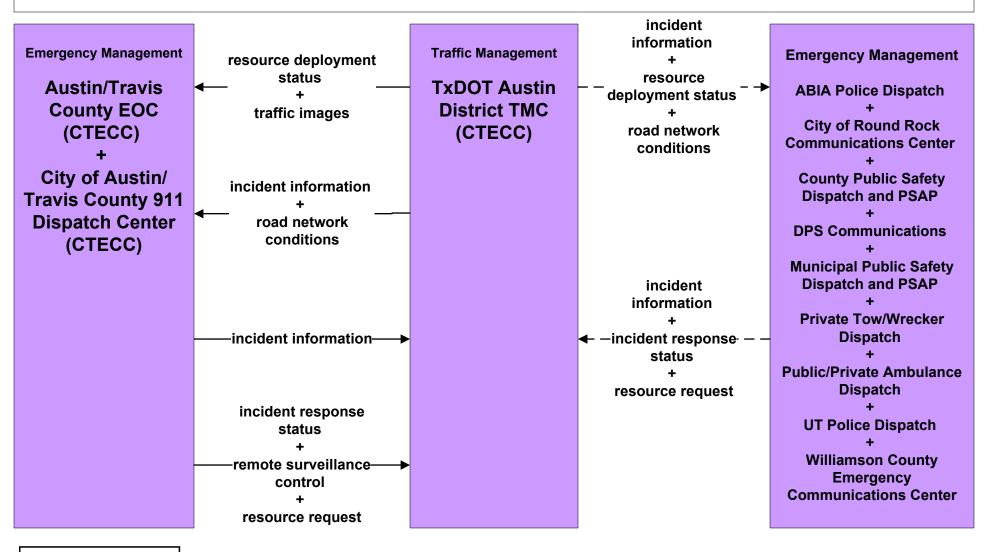
Emergency Management ←→ Emergency Management

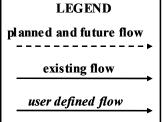
<u>EM2 Covered</u> Emergency Vehicle Preemption

ATMS08 - Incident Management

Traffic Management ←→ Emergency Management

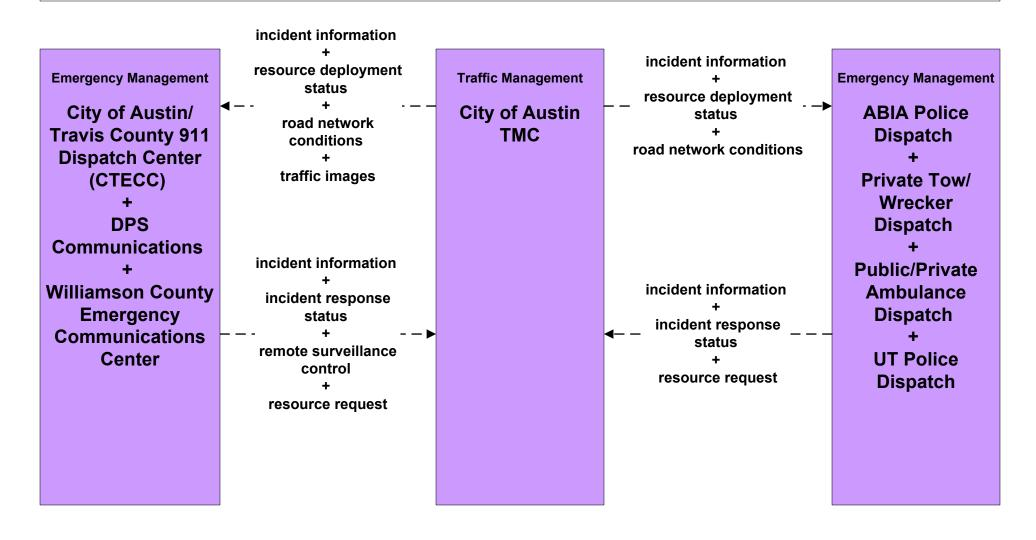
ATMS08 - Incident Management TxDOT Austin District TMC - (TM to EM)

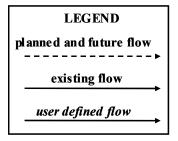




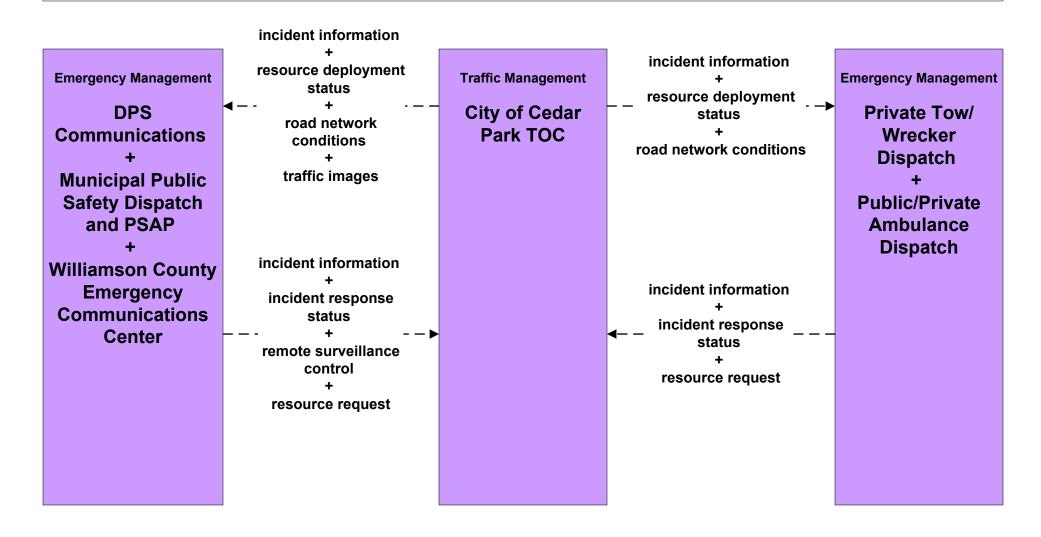
Transit providers get "road network conditions" (for incident information) directly from CTECC (see APTS2 and APTS3).

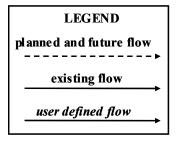
ATMS08 - Incident Management City of Austin TMC - (TM to EM)



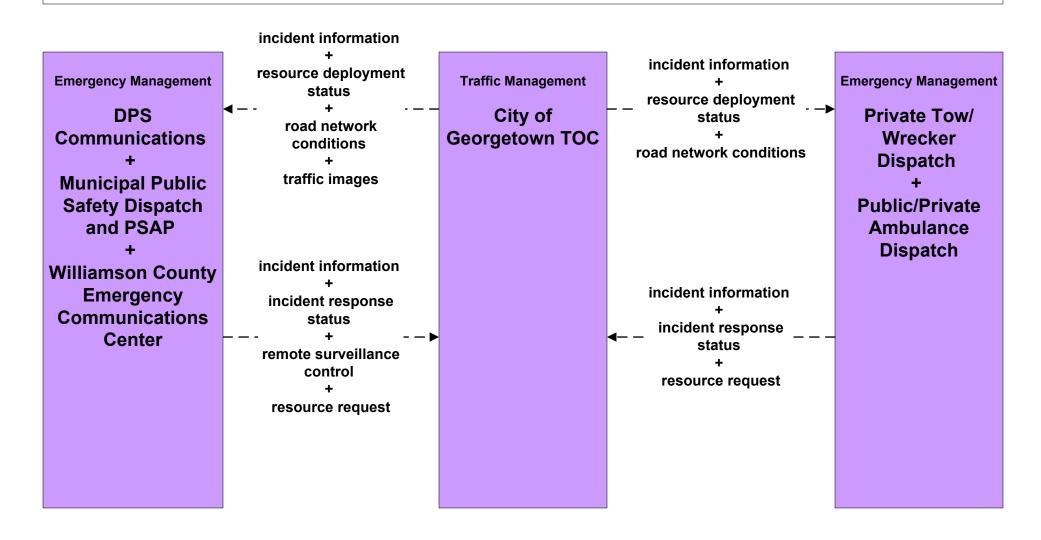


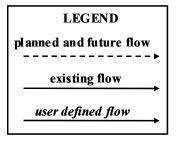
ATMS08 - Incident Management City of Cedar Park TOC - (TM to EM)



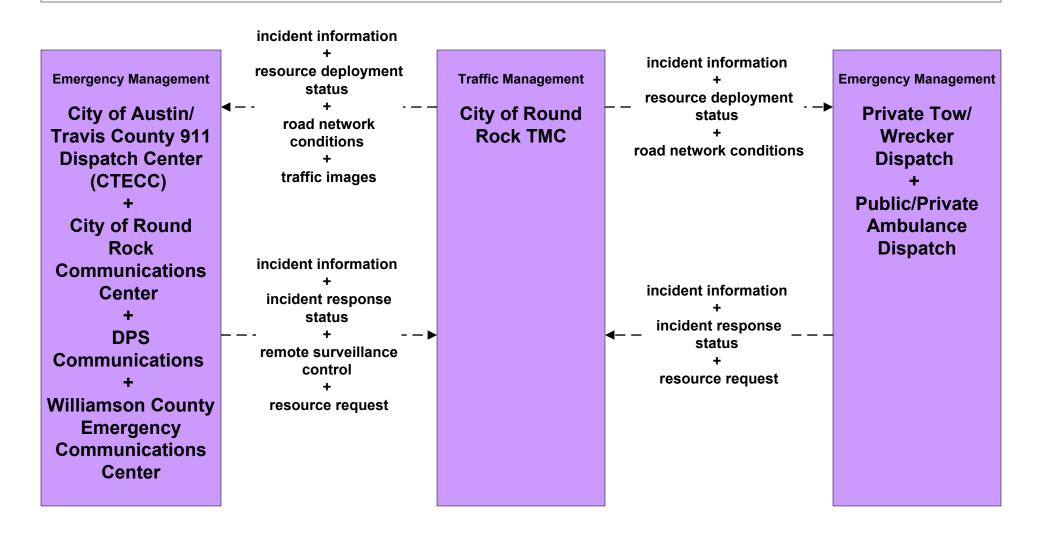


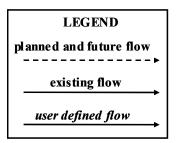
ATMS08 - Incident Management City of Georgetown TOC - (TM to EM)



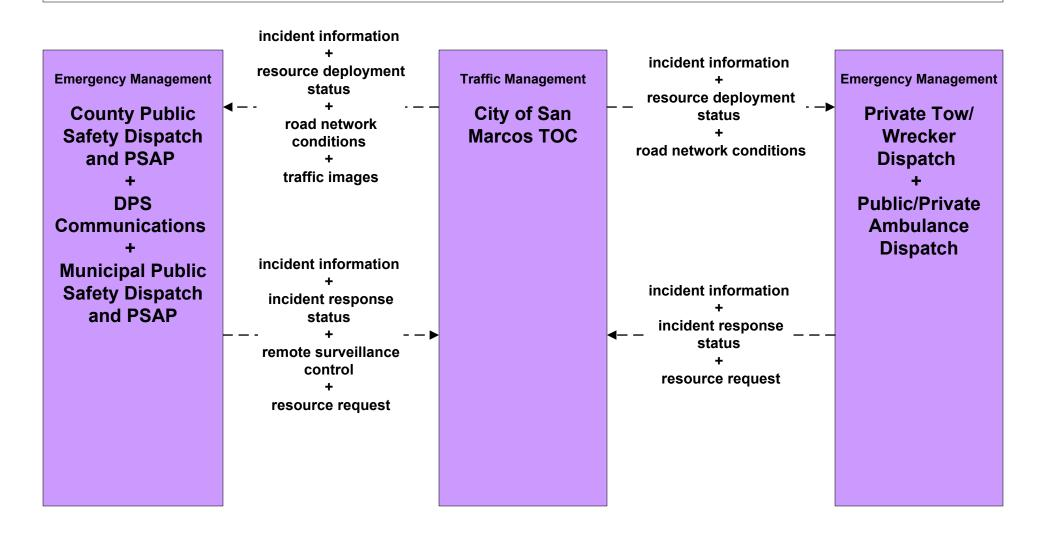


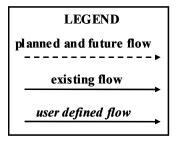
ATMS08 - Incident Management City of Round Rock TMC - (TM to EM)



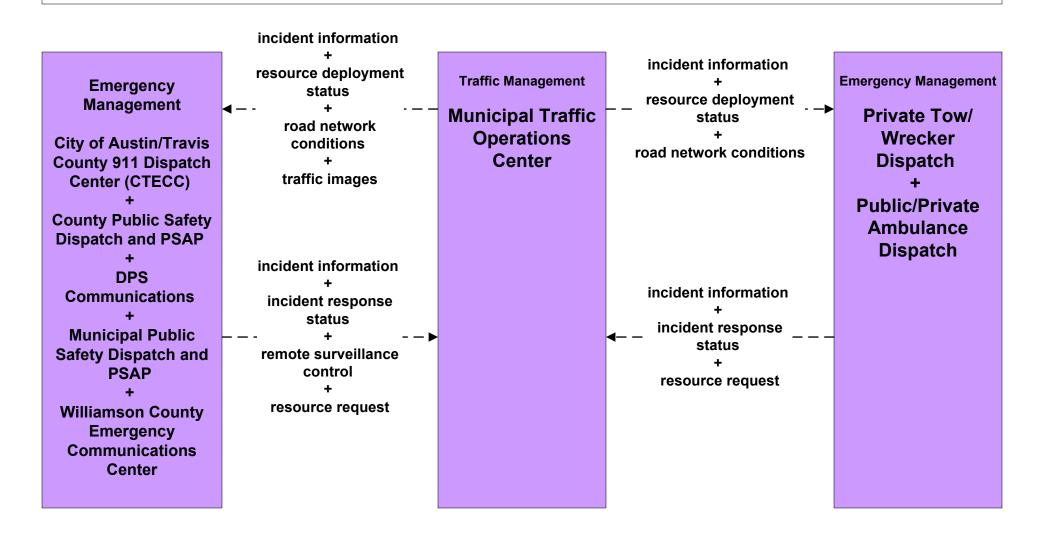



ATMS08 - Incident Management City of San Marcos TMC - (TM to EM)





ATMS08 - Incident Management Municipal Traffic Operations Center – (TM to EM)

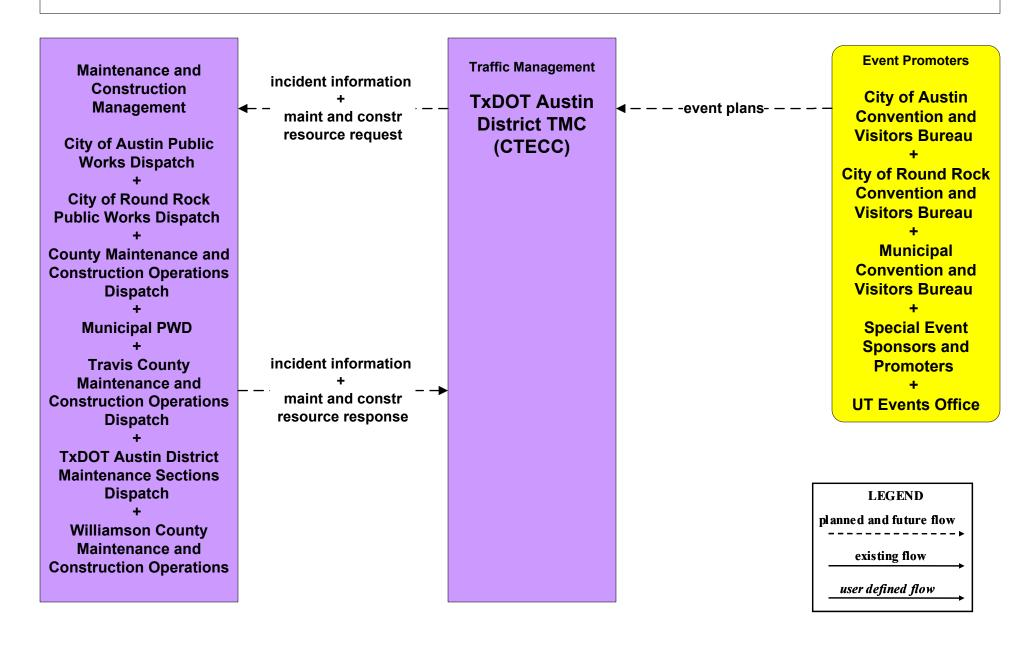




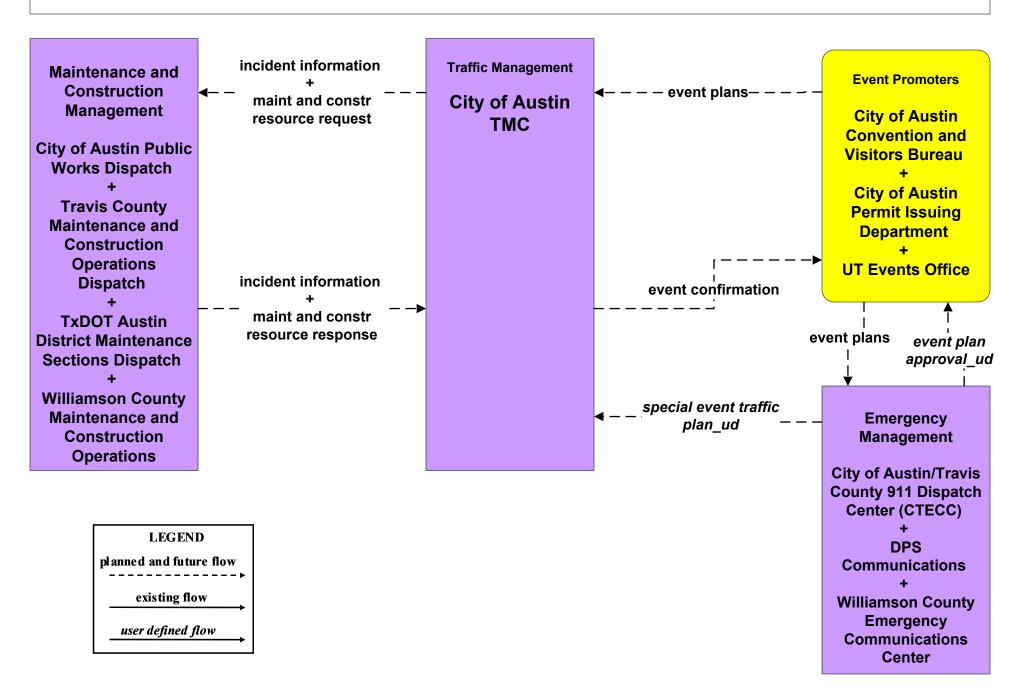
ATMS08 - Incident Management

Traffic Management ←→ Maintenance and Construction Management

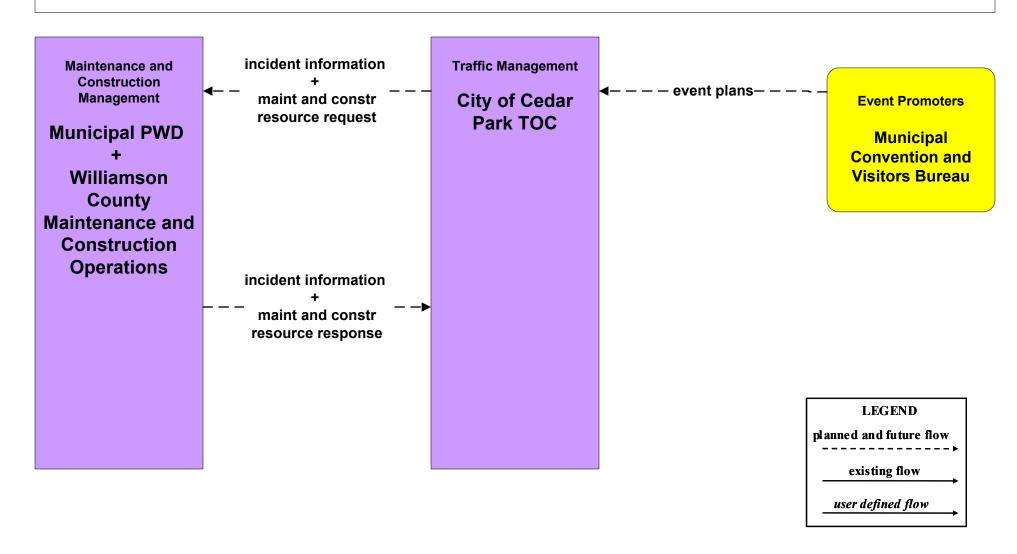
ATMS08 - Incident Management TxDOT Austin Traffic Management Center – (TM to MCM)



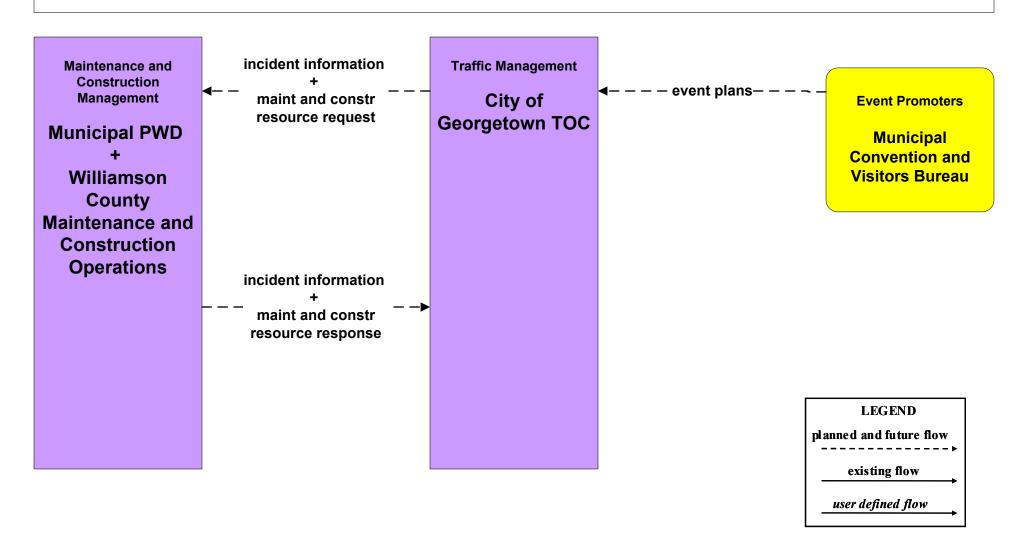
ATMS08 - Incident Management City of Austin Traffic Management Center – (TM to MCM)



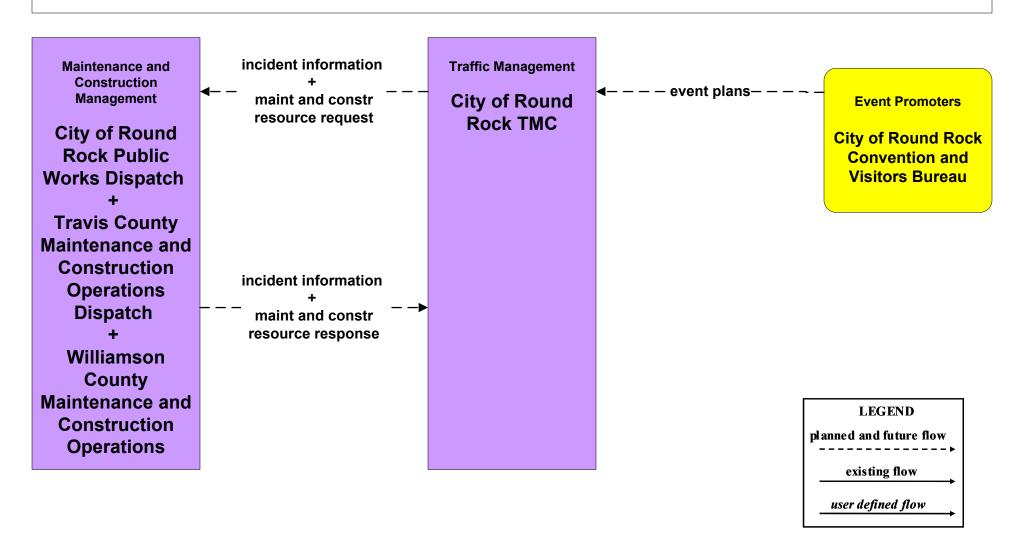
ATMS08 - Incident Management City of Cedar Park Traffic Operations Center – (TM to MCM)



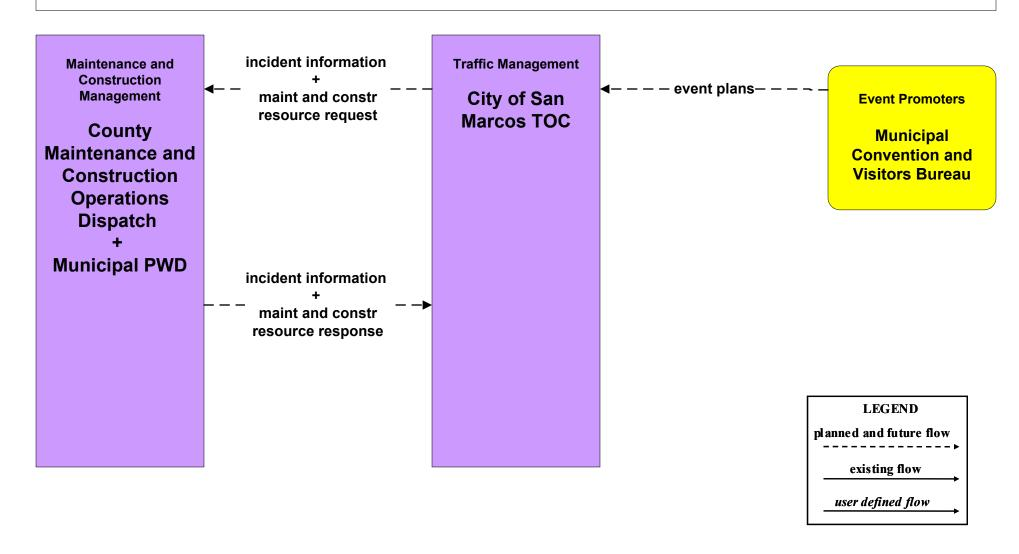
ATMS08 - Incident Management City of Georgetown Traffic Operations Center – (TM to MCM)



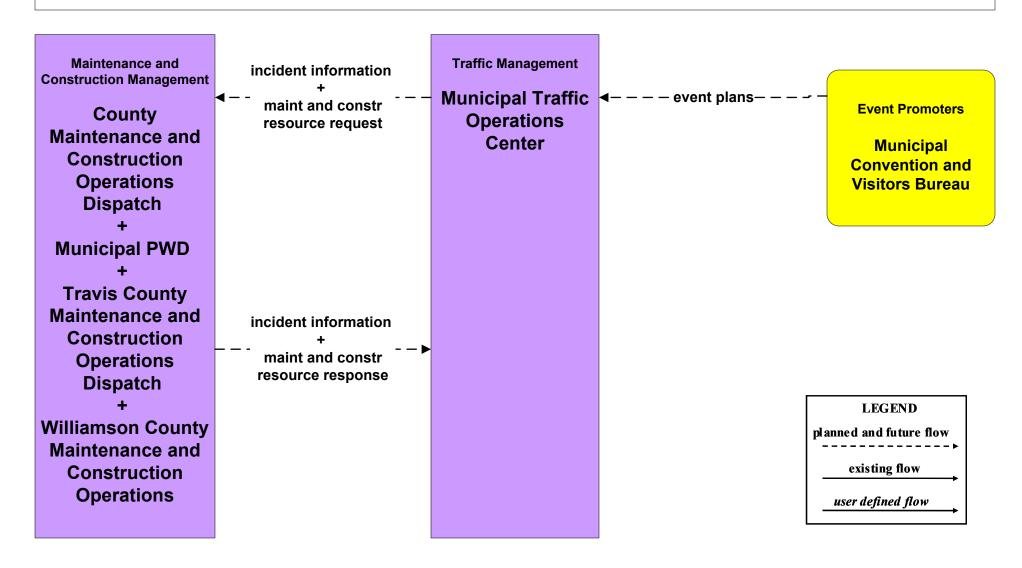
ATMS08 - Incident Management City of Round Rock Traffic Management Center – (TM to MCM)



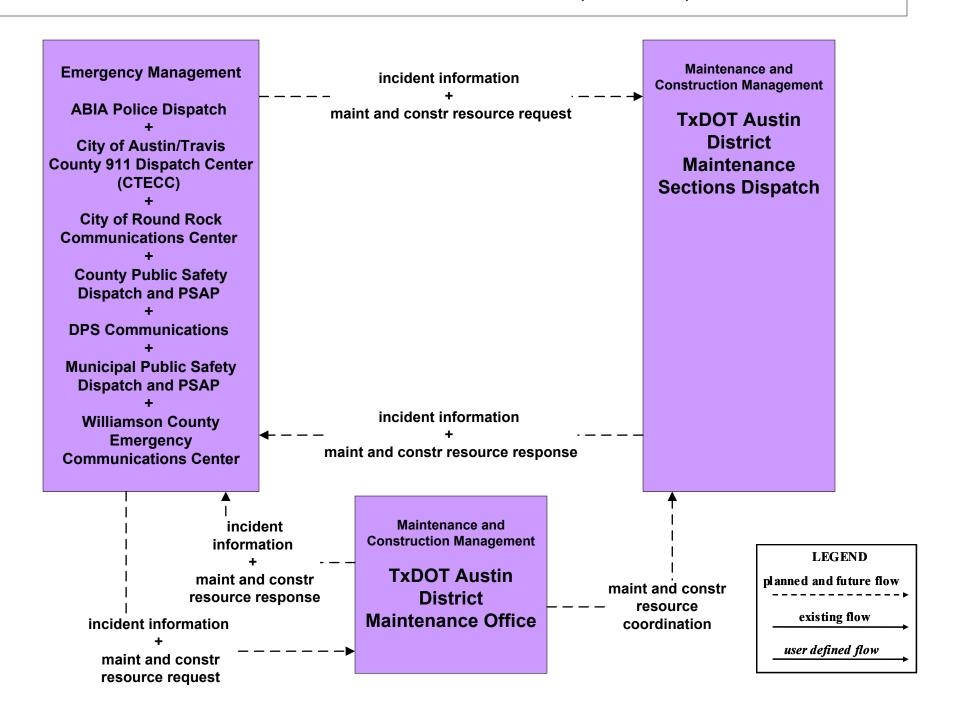
ATMS08 - Incident Management City of San Marcos Traffic Operations Center – (TM to MCM)



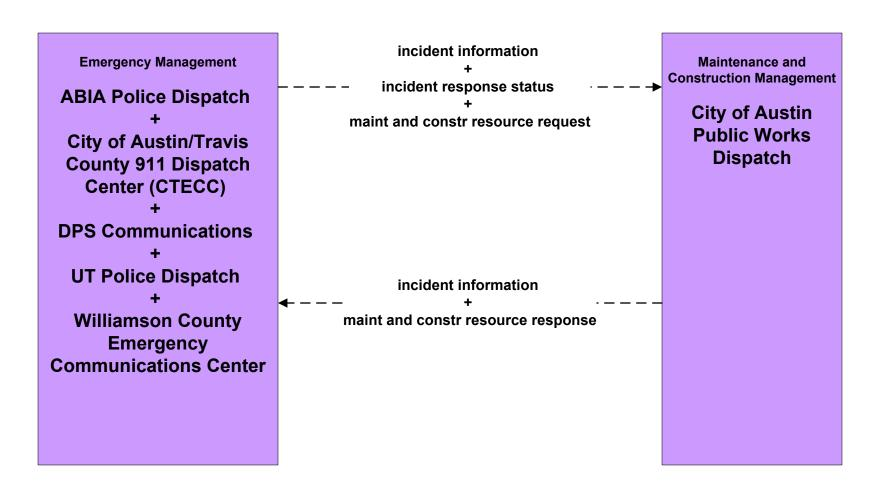
ATMS08 - Incident Management Municipal Traffic Operations Center – (TM to MCM)

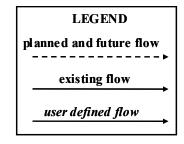


ATMS08 - Incident Management TxDOT Austin District Maintenance Sections – (MCM to EM)

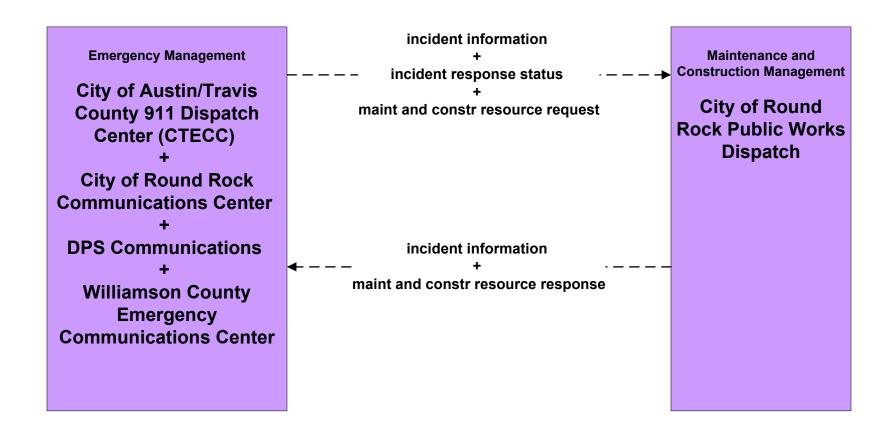


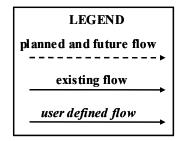
ATMS08 - Incident Management City of Austin Maintenance System – (MCM to EM)



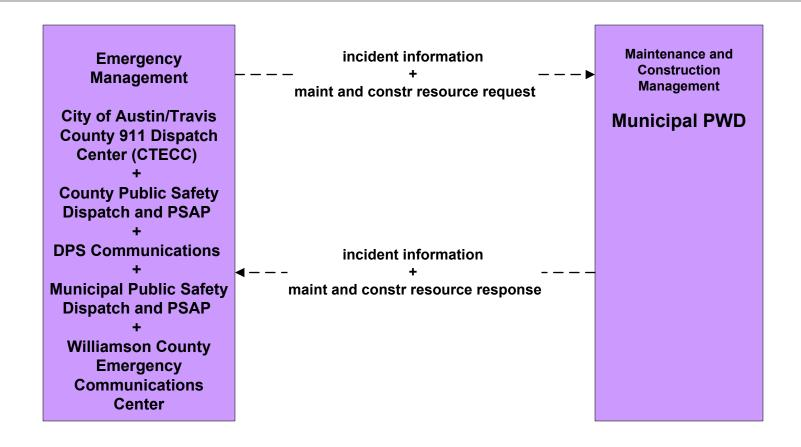


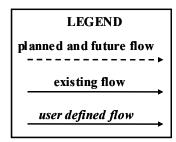
ATMS08 - Incident Management City of Round Rock Maintenance System – (MCM to EM)



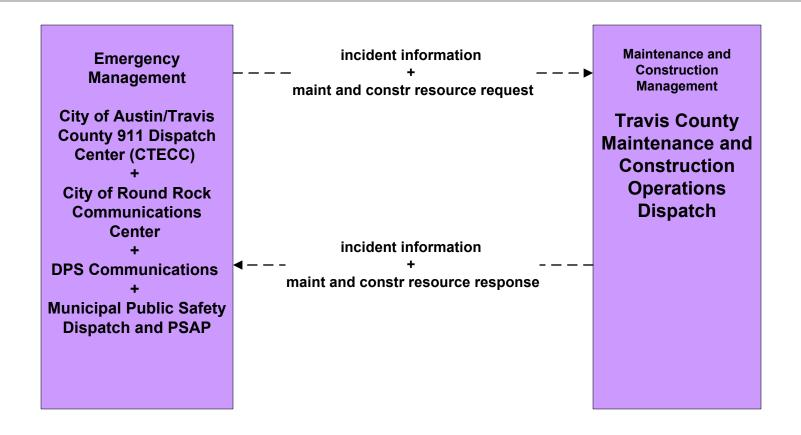


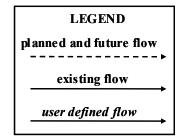
ATMS08 - Incident Management Municipal PWD - (MCM to EM)



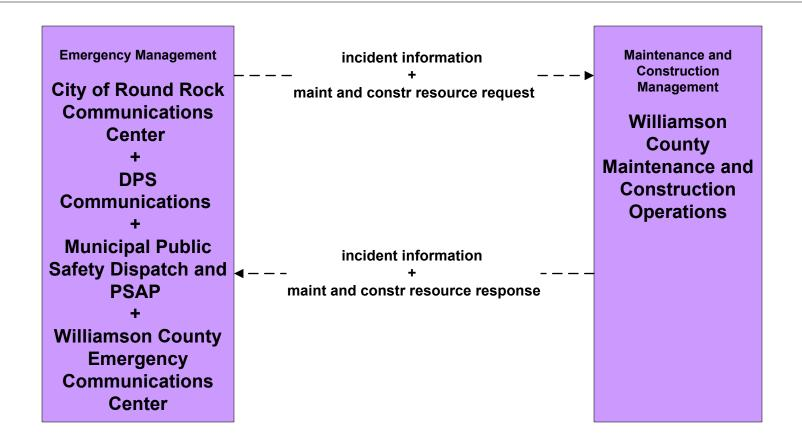


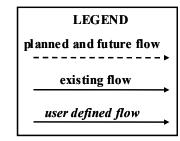
ATMS08 - Incident Management Travis County Maintenance and Construction Operations – (MCM to EM)



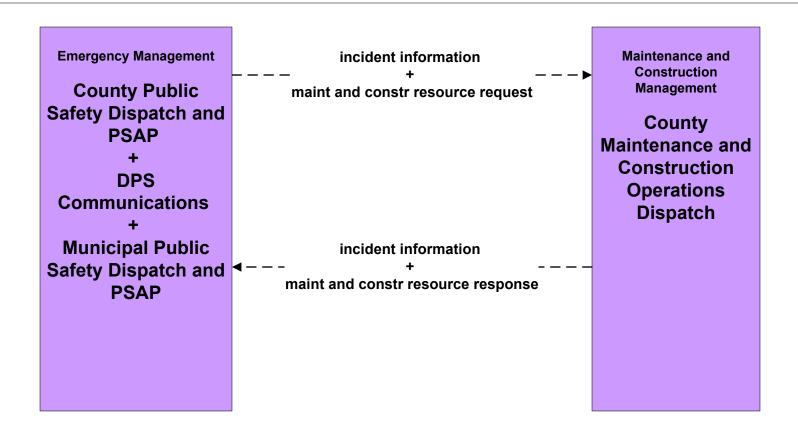


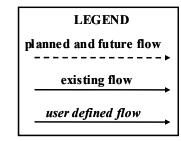
ATMS08 - Incident Management Williamson County Maintenance and Construction Operations – (MCM to EM)





ATMS08 - Incident Management County Maintenance and Construction Operations – (MCM to EM)

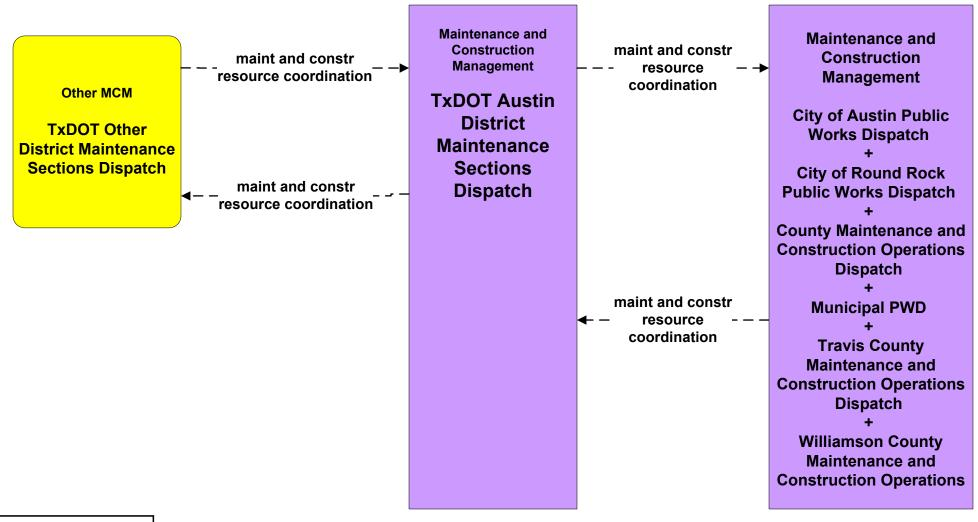




ATMS08 - Incident Management

Maintenance and Construction Management ←→ Maintenance and Construction Management

ATMS08 - Incident Management TxDOT Austin District Maintenance Sections – (MCM to Other MCM)



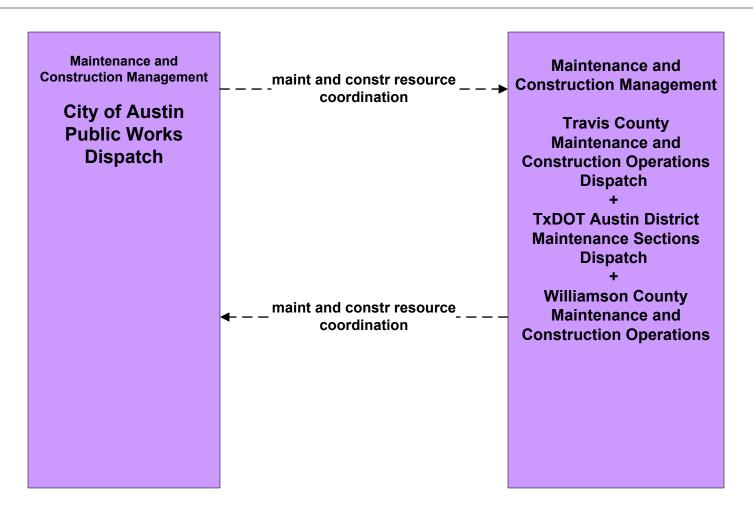
LEGEND

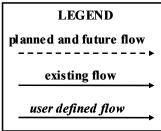
planned and future flow

existing flow

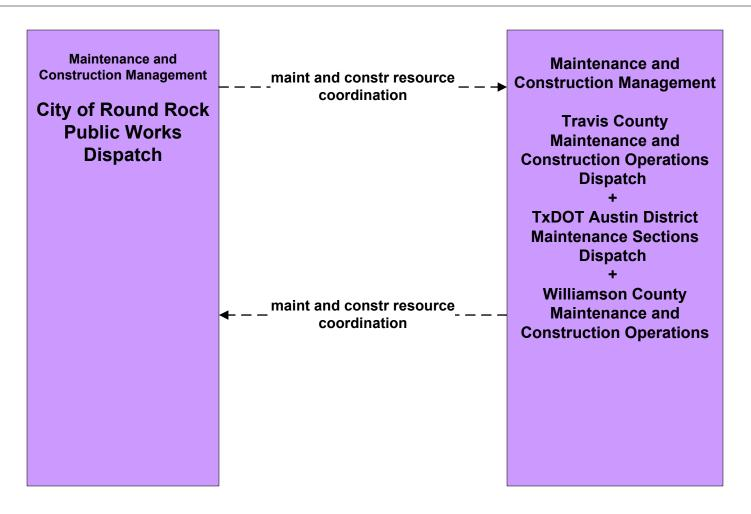
user defined flow

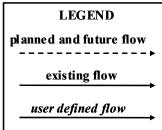
ATMS08 - Incident Management City of Austin Maintenance System – (MCM to Other MCM)



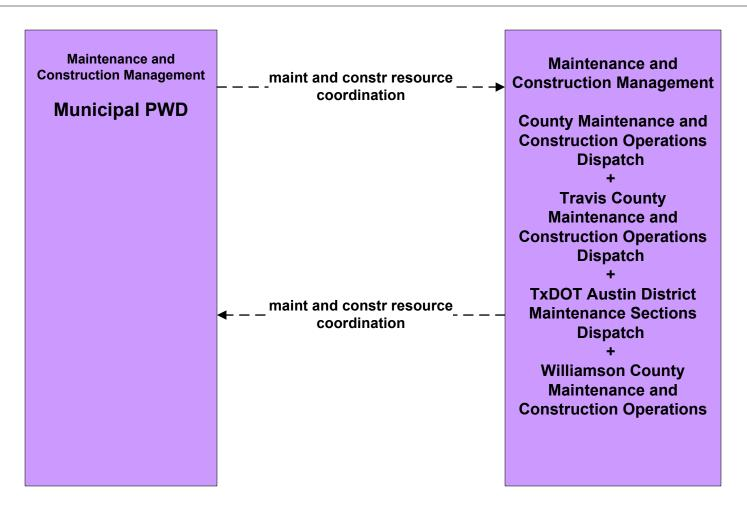


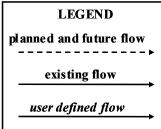
ATMS08 - Incident Management City of Round Rock Maintenance System – (MCM to Other MCM)



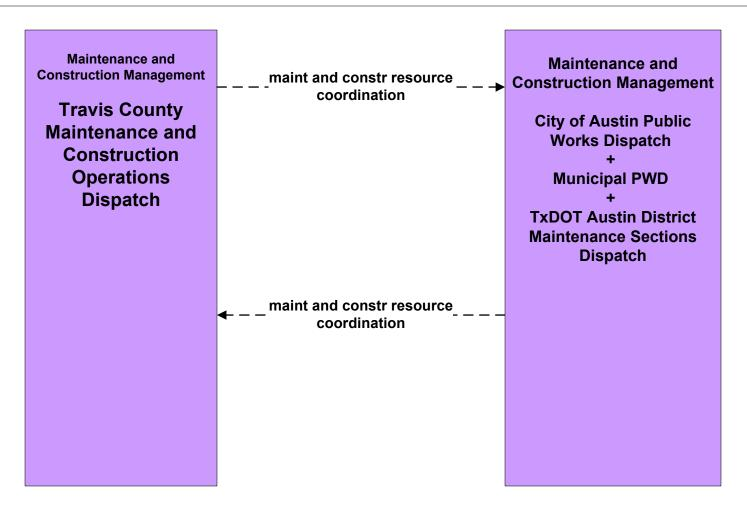


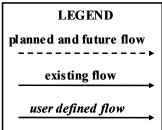
ATMS08 - Incident Management Municipal PWD - (MCM to Other MCM)



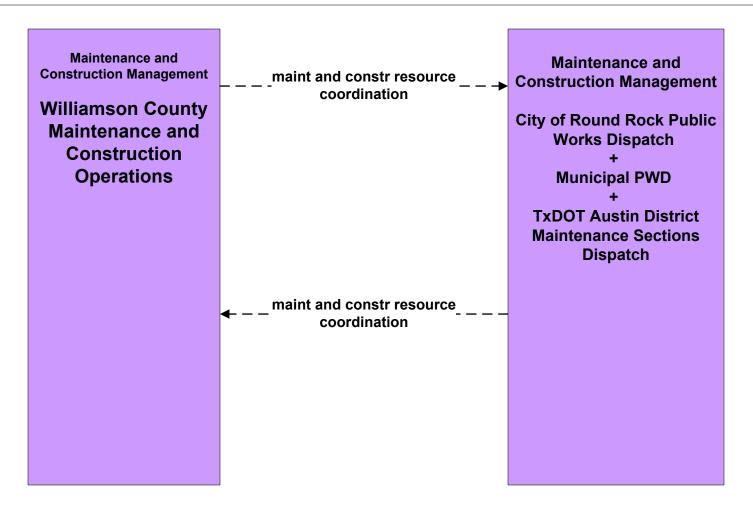


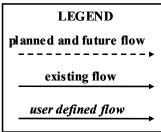
ATMS08 - Incident Management Travis County Maintenance and Constructions Operations – (MCM to Other MCM)



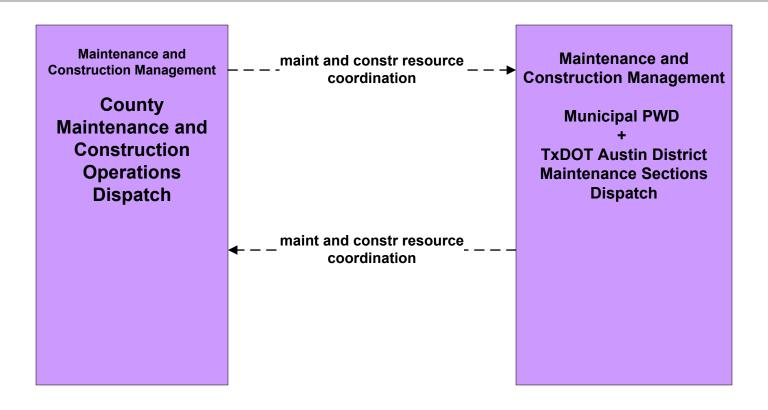


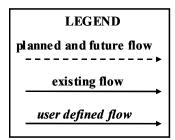
ATMS08 - Incident Management Williamson County Maintenance and Construction Operations – (MCM to Other MCM)





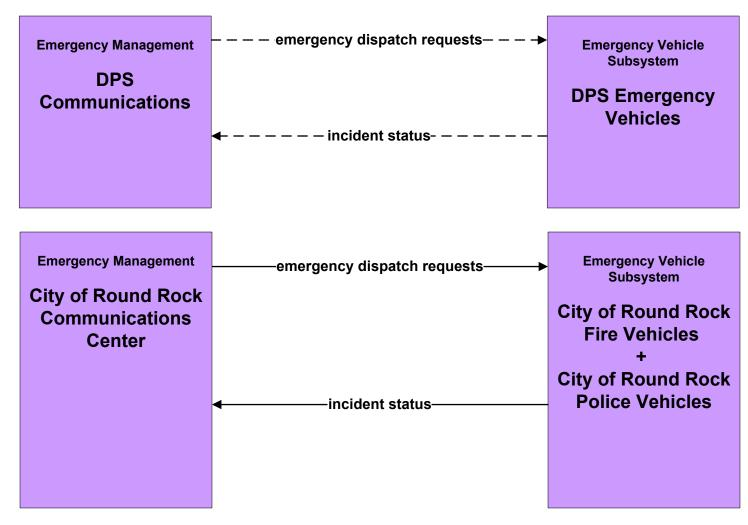
ATMS08 - Incident Management County Maintenance and Construction Operations – (MCM to Other MCM)

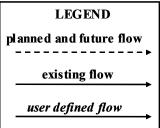


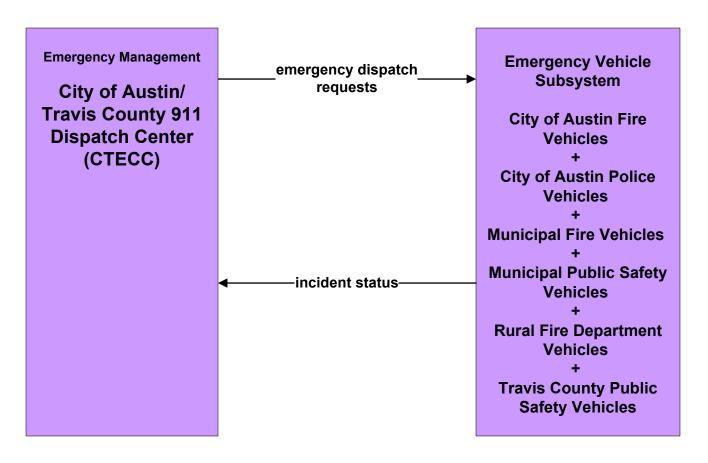


<u>ATMS08 - Incident Management</u>

Emergency Management ←→ Emergency Vehicles







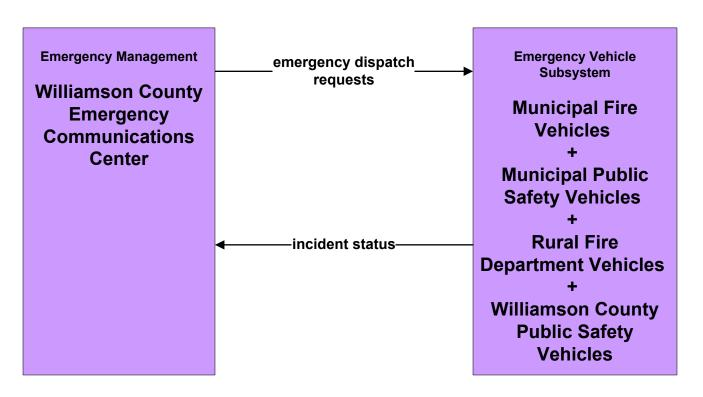
LEGEND

planned and future flow

existing flow

user defined flow

Travis County public safety vehicles include Sheriff and EMS vehicles.



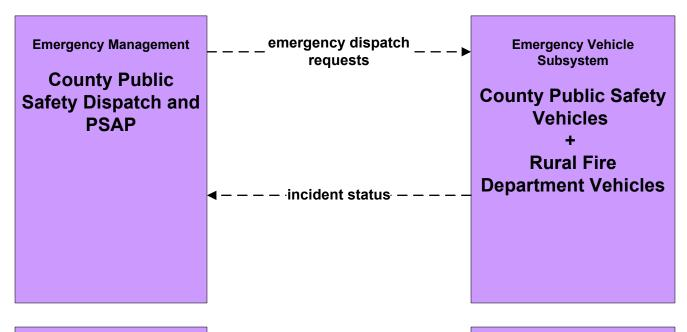
LEGEND

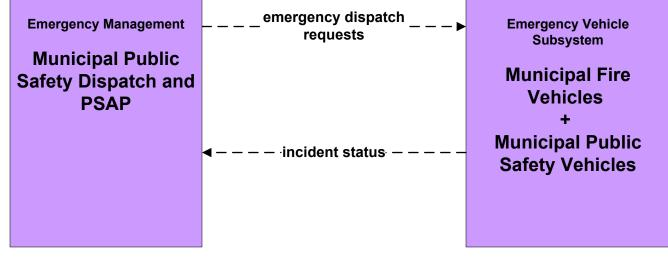
planned and future flow

existing flow

user defined flow

Williamson County public safety vehicles include Sheriff and EMS vehicles.

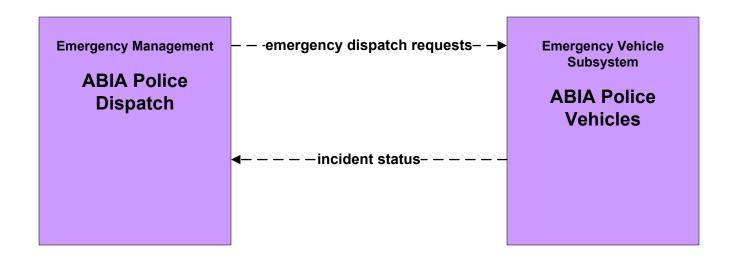


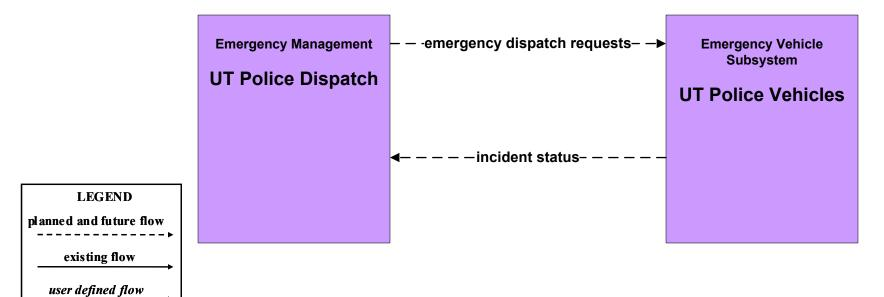


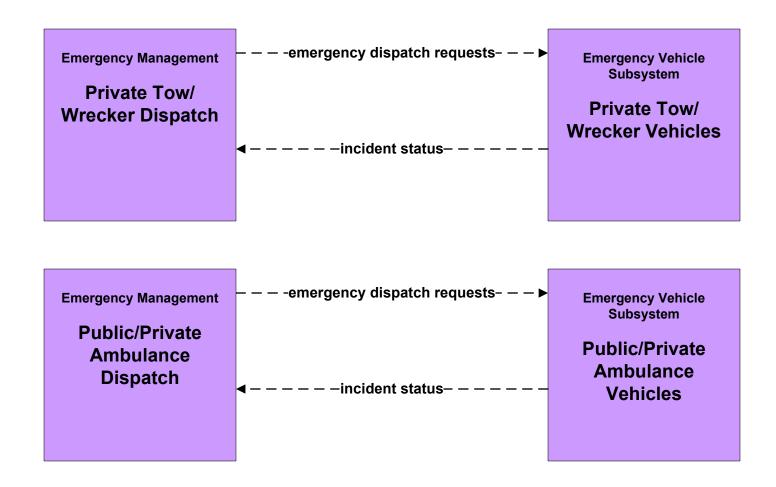
LEGEND planned and future flow

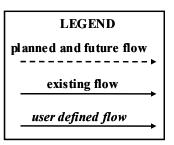
existing flow

user defined flow





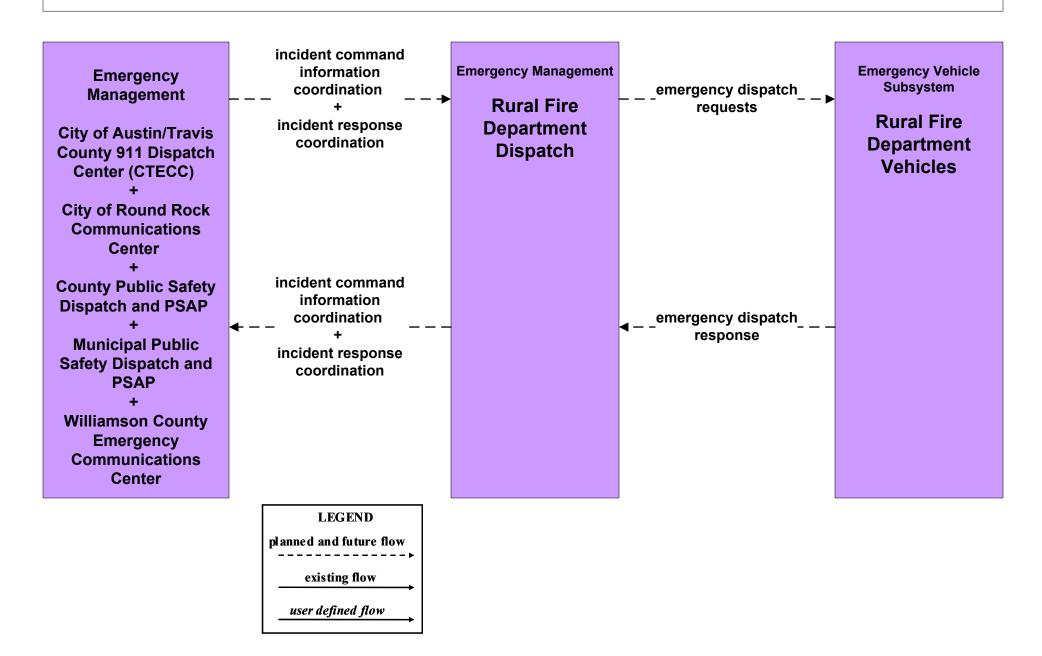




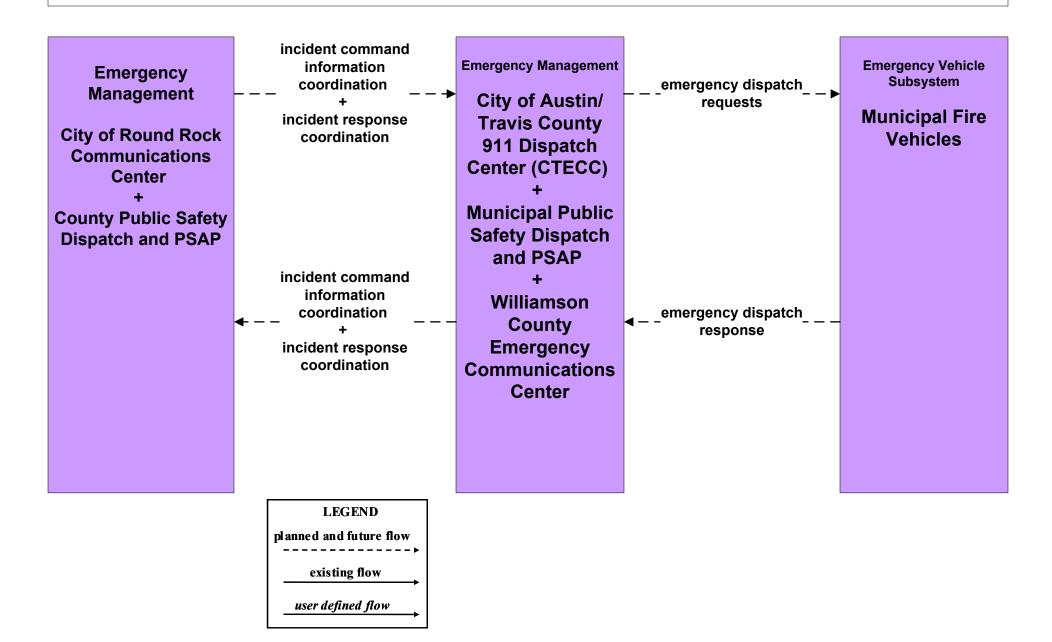
ATMS08 - Incident Management

Misc.

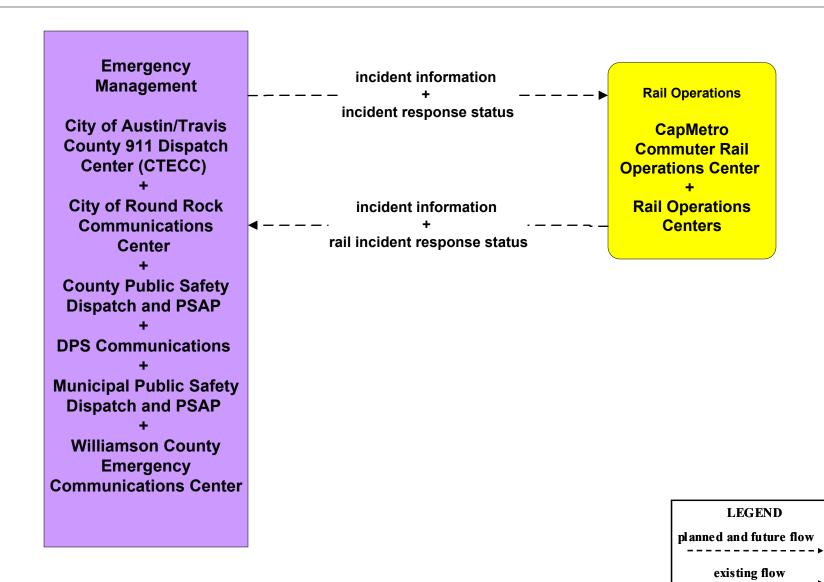
ATMS08 - Incident Management Rural Fire Departments



ATMS08 - Incident Management Municipal Fire Departments

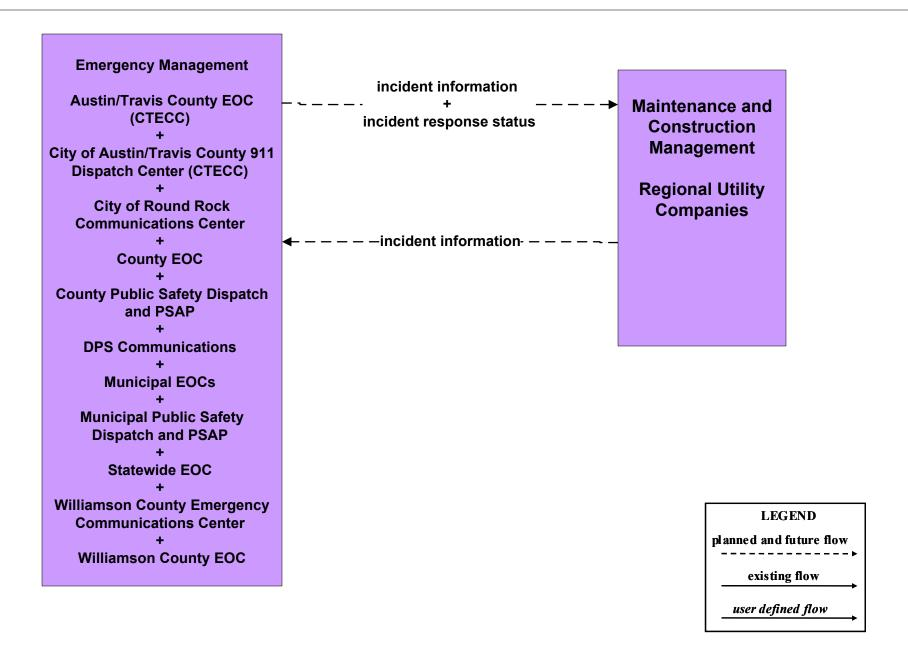


ATMS08 - Incident Management Rail Operations Coordination

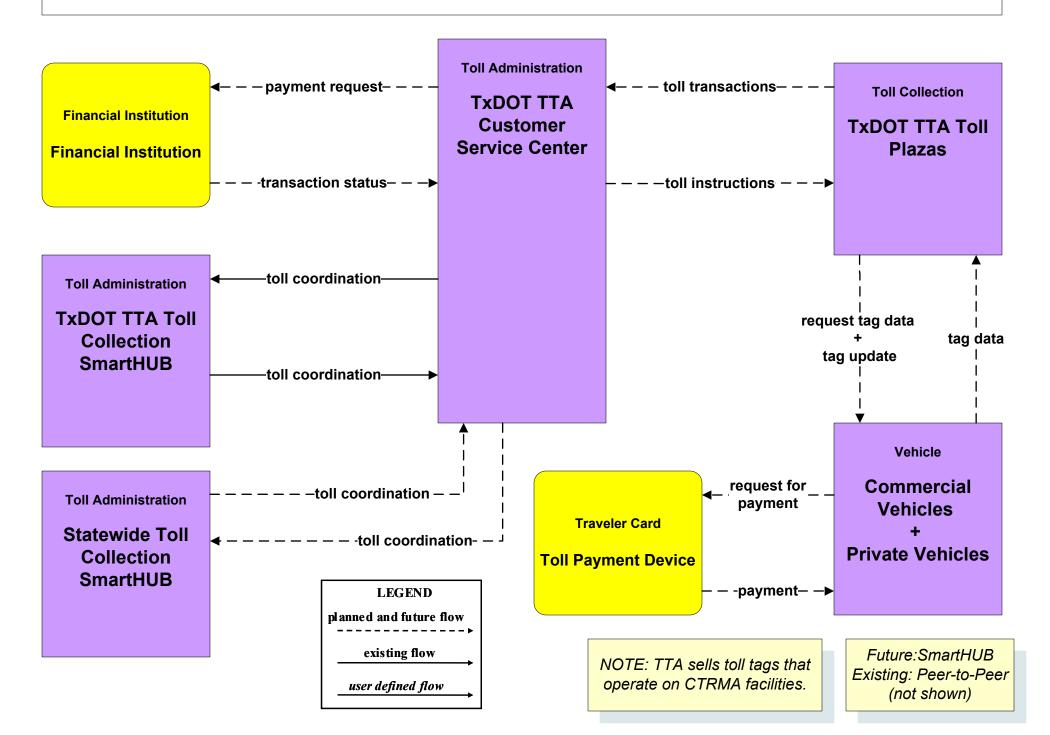


user defined flow

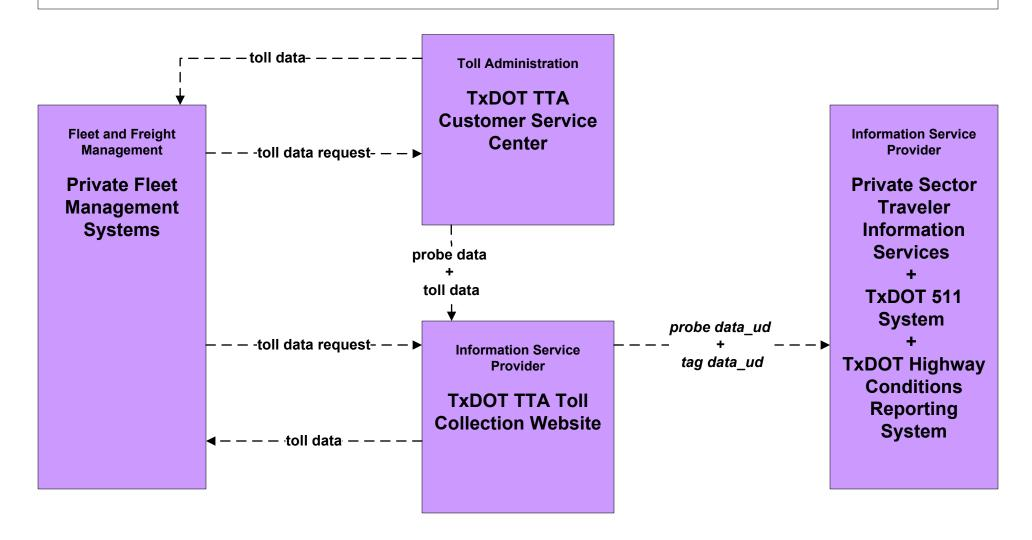
ATMS08 - Incident Management Regional Utility Companies

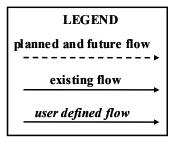


ATMS10 - Electronic Toll Collection TTA - Toll Administration (1 of 2)

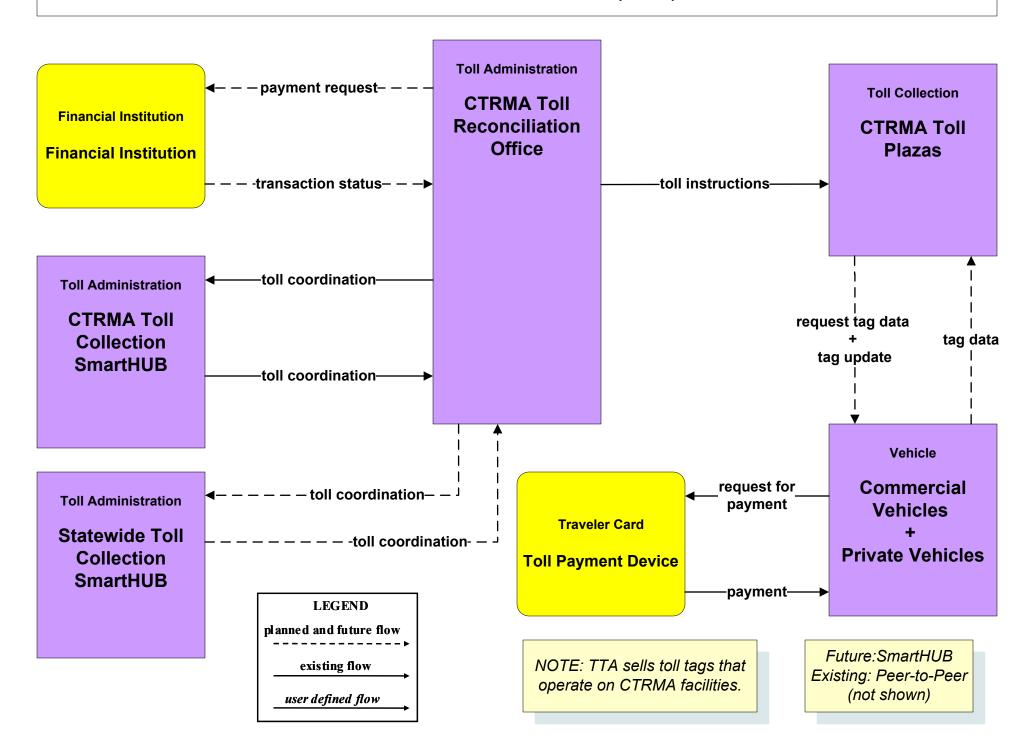


ATMS10 - Electronic Toll Collection TTA - Toll Administration (2 of 2)

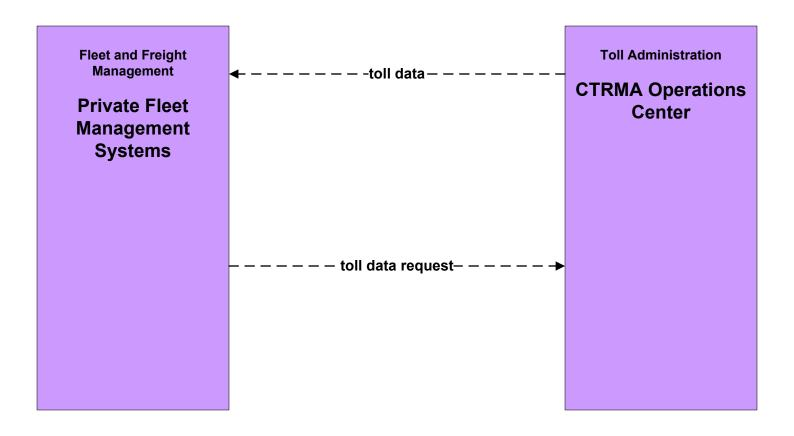


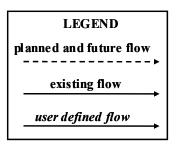


ATMS10 - Electronic Toll Collection CTRMA - Toll Administration (1 of 2)

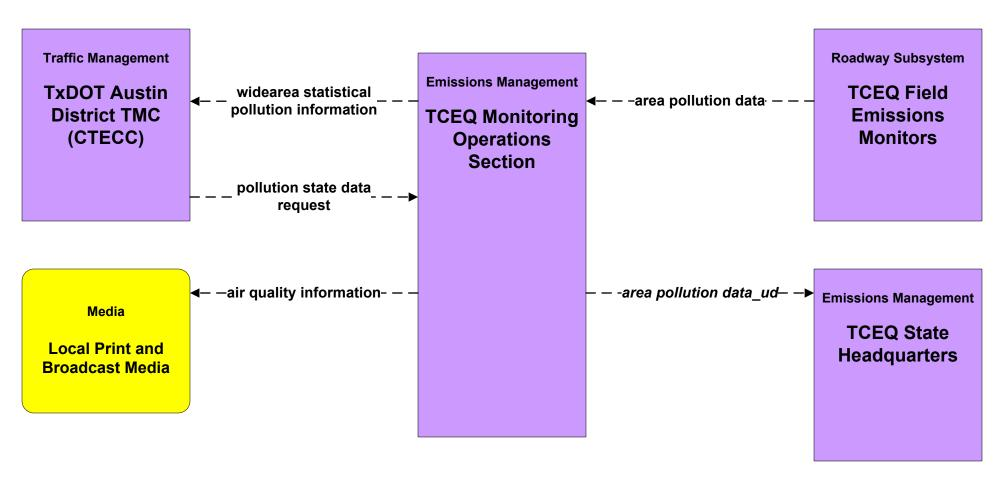


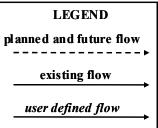
ATMS10 - Electronic Toll Collection CTRMA - Toll Administration (2 of 2)



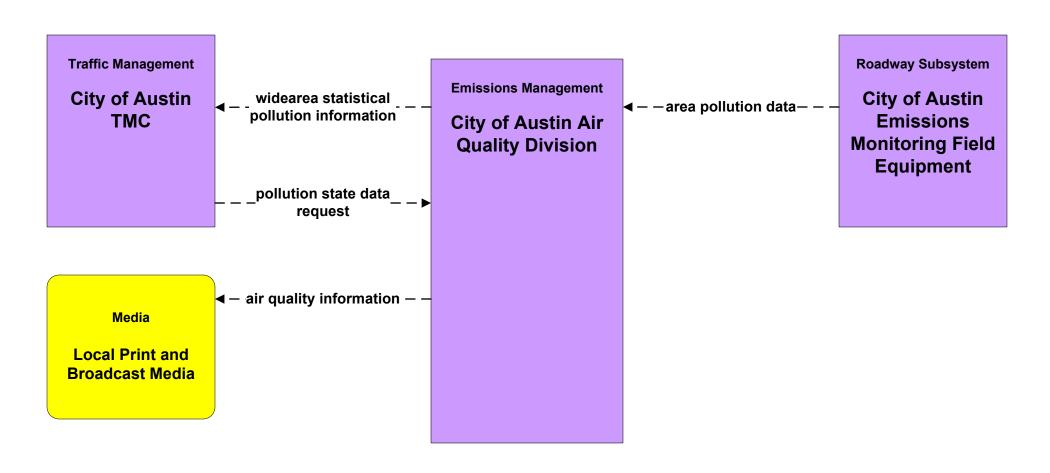


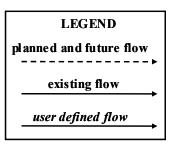
ATMS11 - Emissions Monitoring and Management TCEQ



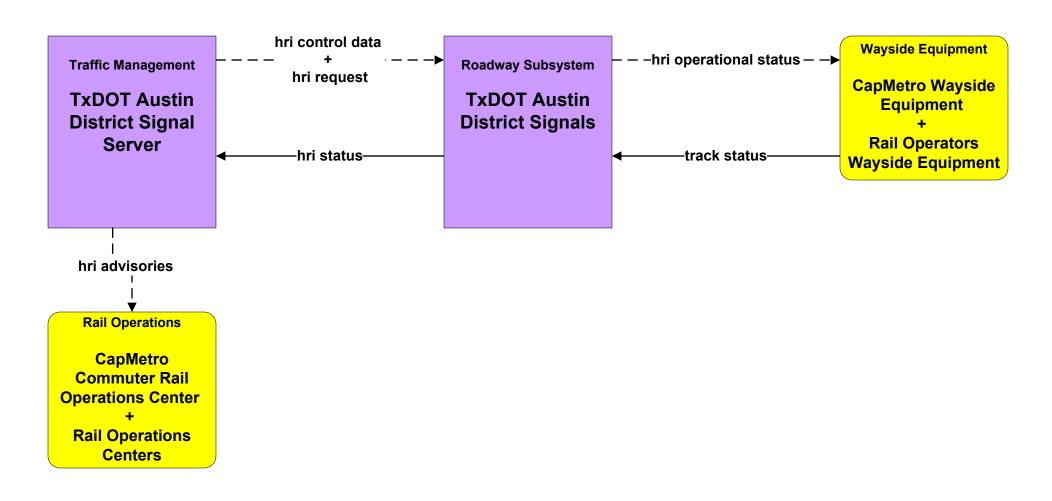


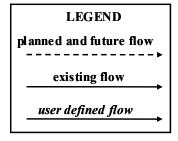
ATMS11 - Emissions Monitoring and Management City of Austin



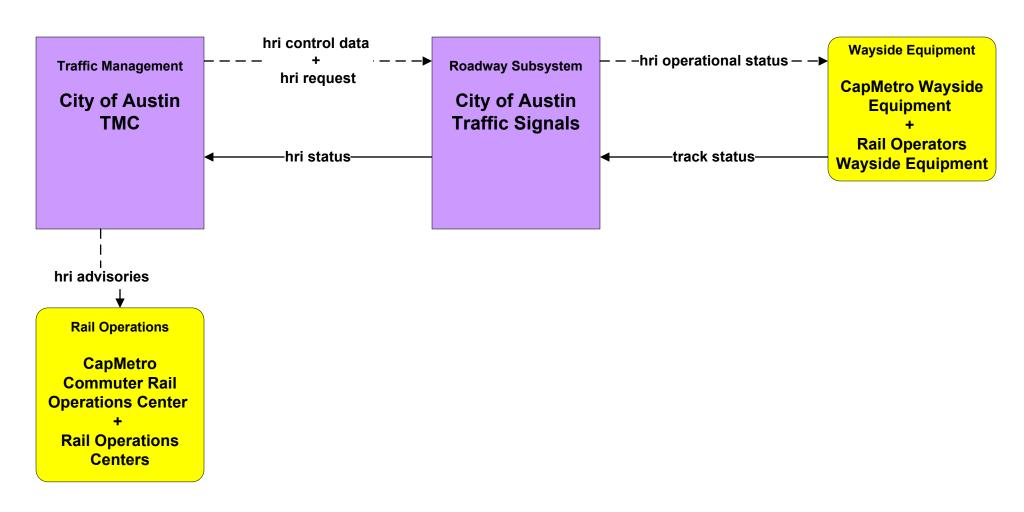


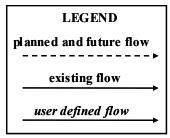
ATMS13 - Standard Railroad Grade Crossing TxDOT Austin District Traffic Management Center (CTECC)



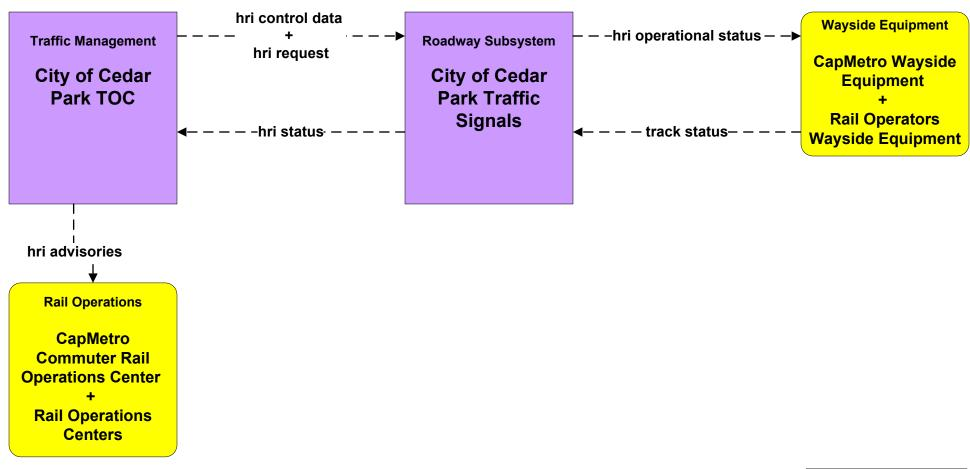


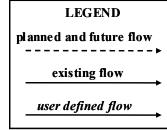
ATMS13 - Standard Railroad Grade Crossing City of Austin Traffic Management Center



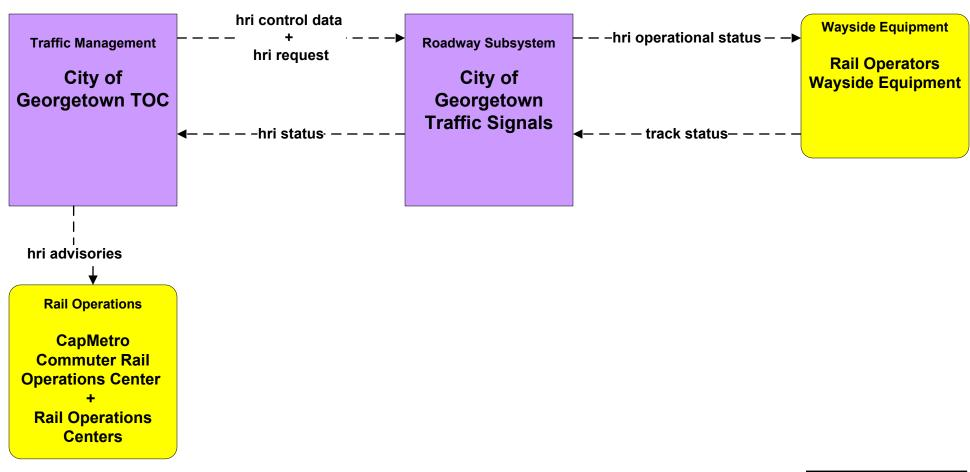


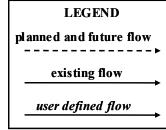
ATMS13 - Standard Railroad Grade Crossing City of Cedar Park Traffic Operations Center



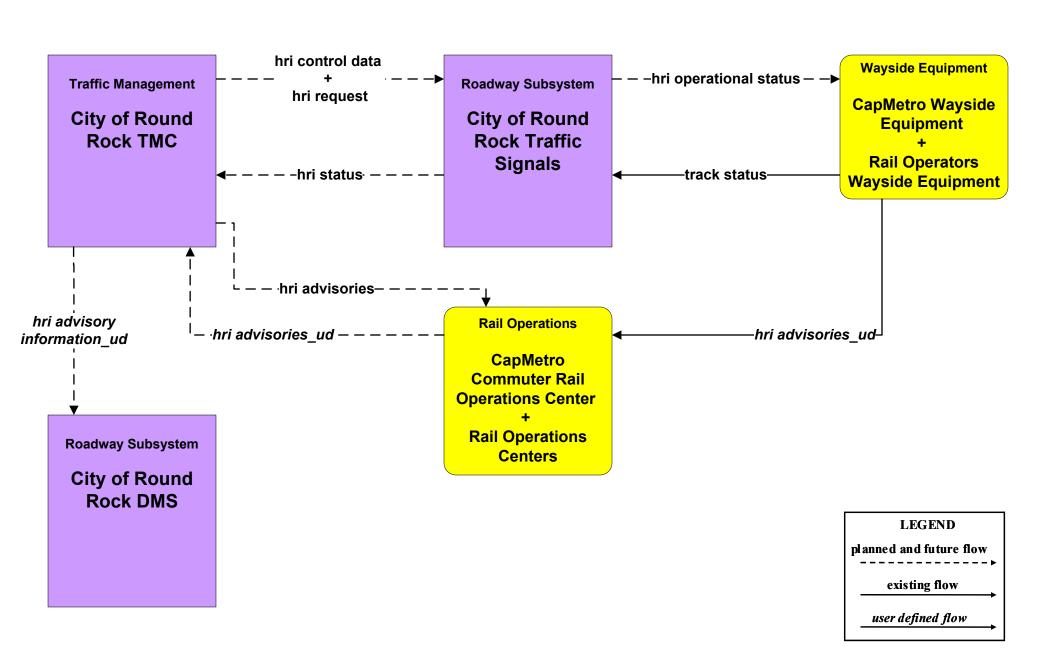


ATMS13 - Standard Railroad Grade Crossing City of Georgetown Traffic Operations Center

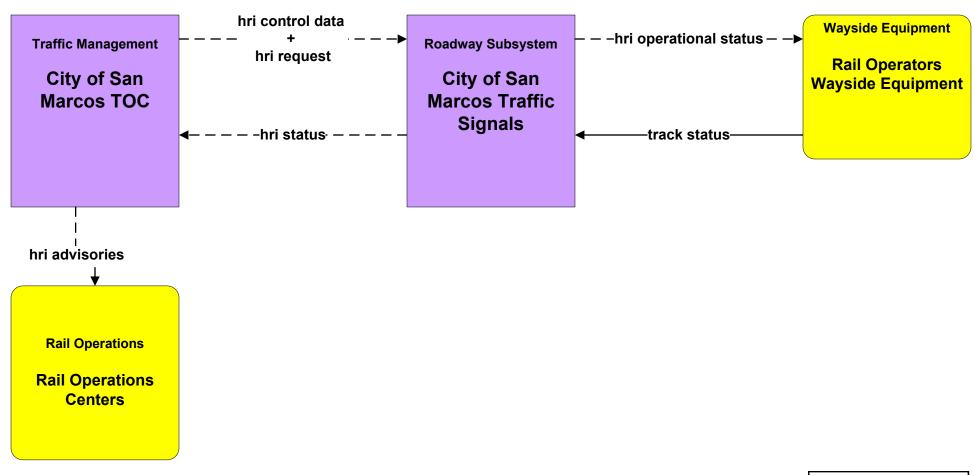


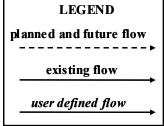


ATMS13 - Standard Railroad Grade Crossing City of Round Rock Traffic Management Center

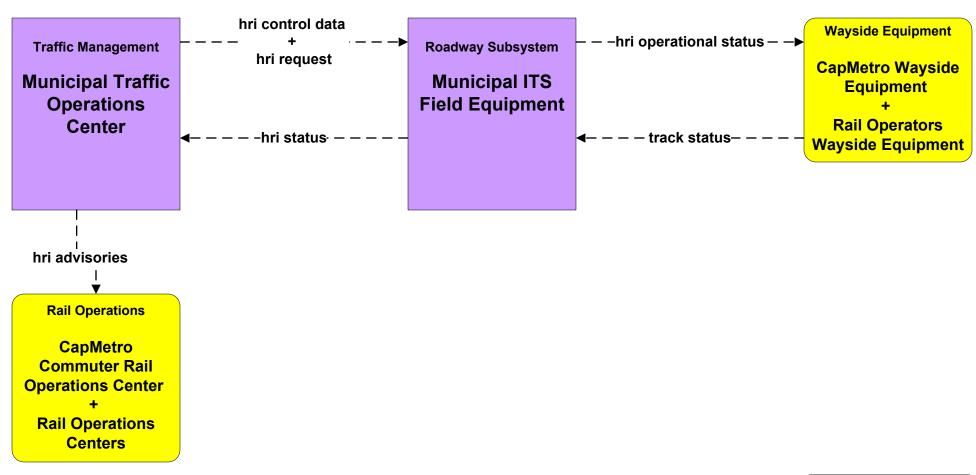


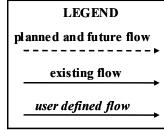
ATMS13 - Standard Railroad Grade Crossing City of San Marcos Traffic Operations Center



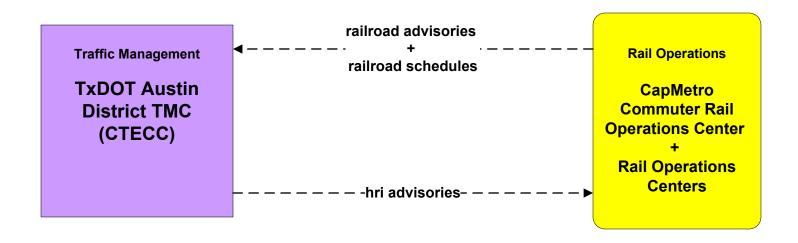


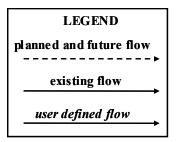
ATMS13 - Standard Railroad Grade Crossing Municipal Traffic Operations Center



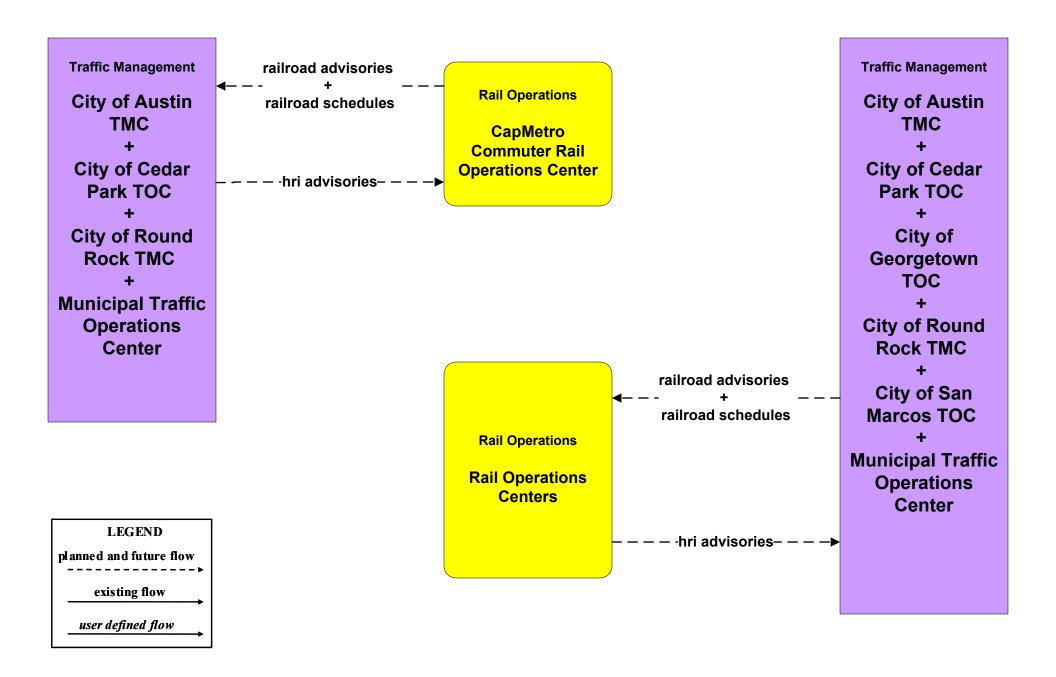


ATMS15 - Railroad Operations Coordination TxDOT Austin District Traffic Management Center

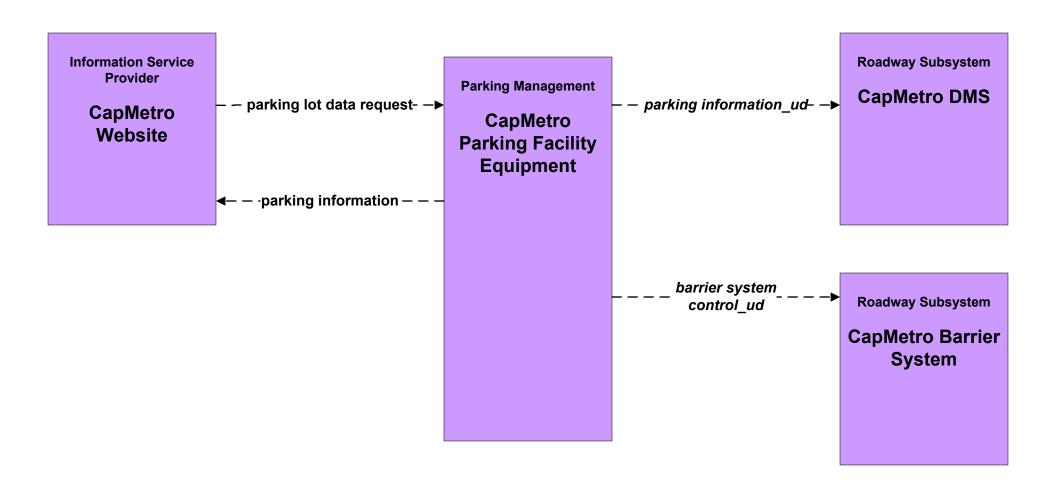


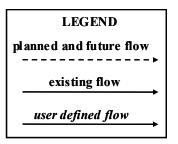


ATMS15 - Railroad Operations Coordination City TMCs / City TOCs / Municipal Traffic Operations Center

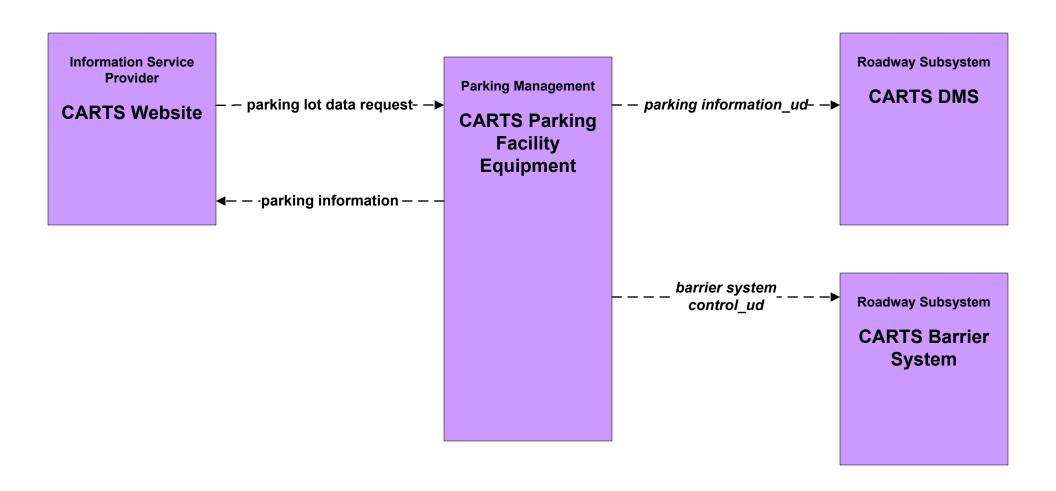


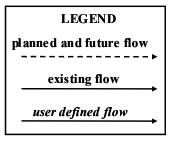
ATMS16 - Parking Facility Management CapMetro



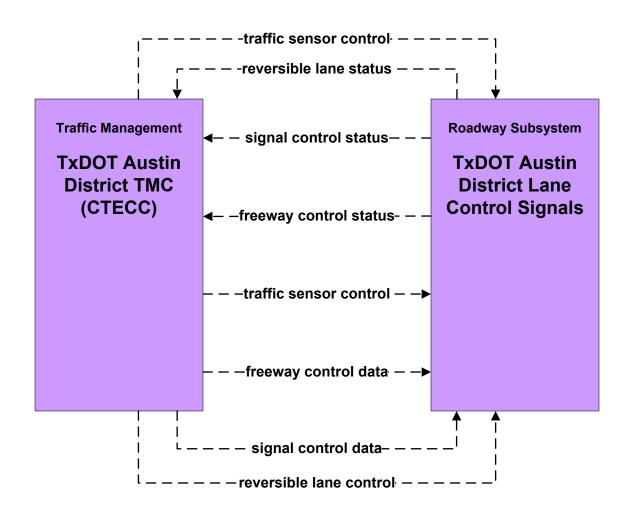


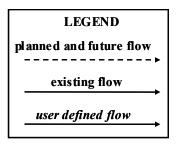
ATMS16 - Parking Facility Management CARTS



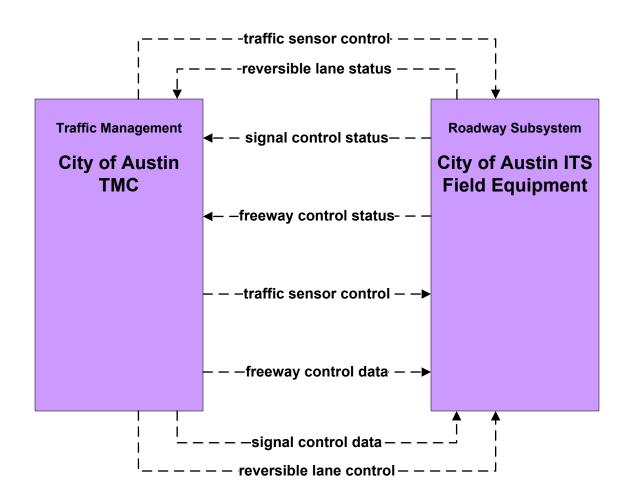


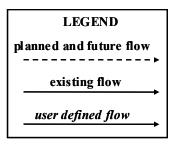
ATMS18 - Reversible Lane Management TxDOT Austin / Texas Turnpike Authority



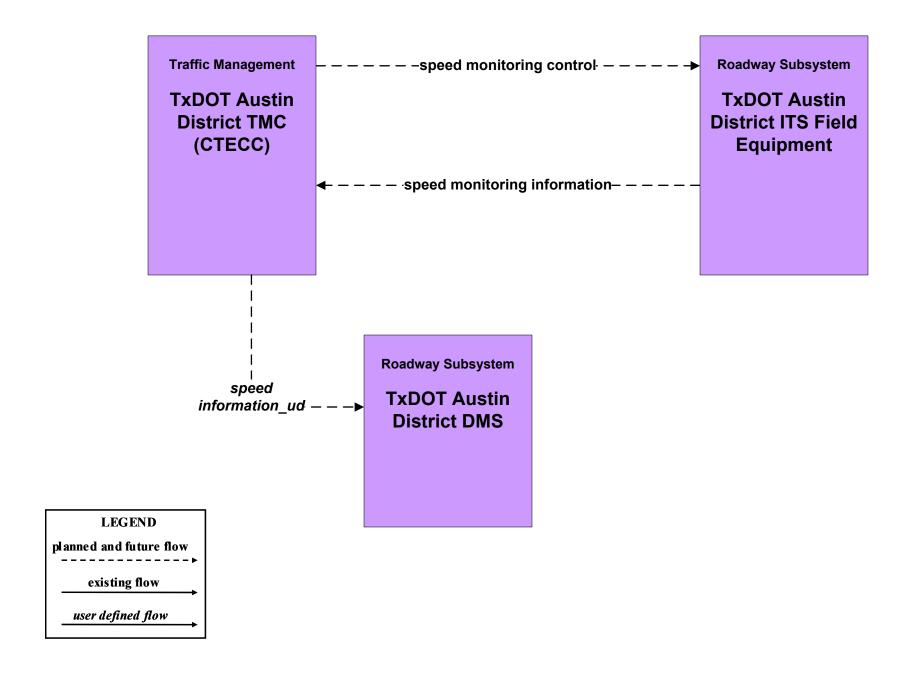


ATMS18 - Reversible Lane Management City of Austin




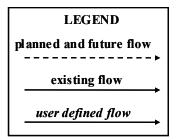


ATMS19 - Speed Monitoring TxDOT Austin District

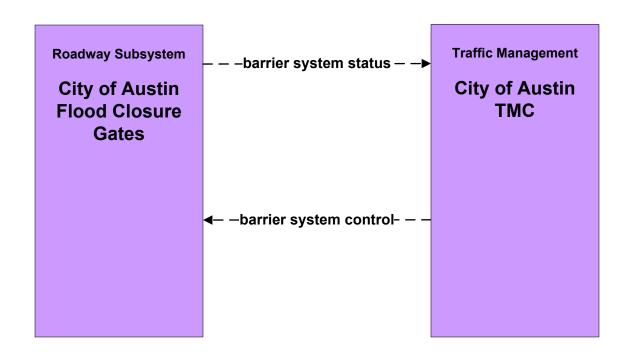


ATMS19 - Speed Monitoring City of Austin

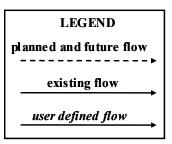




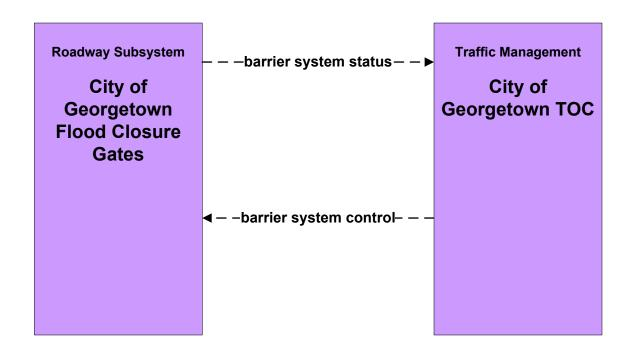
ATMS21 - Roadway Closure Management City of Austin – Flood Closure Gates

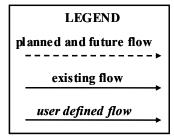


NOTE: Flood Gates are currently controlled by the Watershed Utility Department.

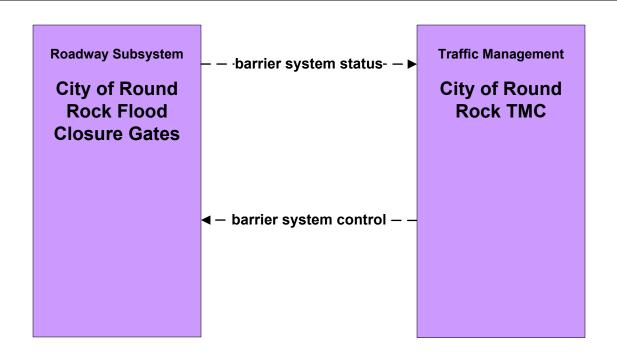


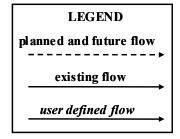
ATMS21 - Roadway Closure Management City of Georgetown - Flood Closure Gates



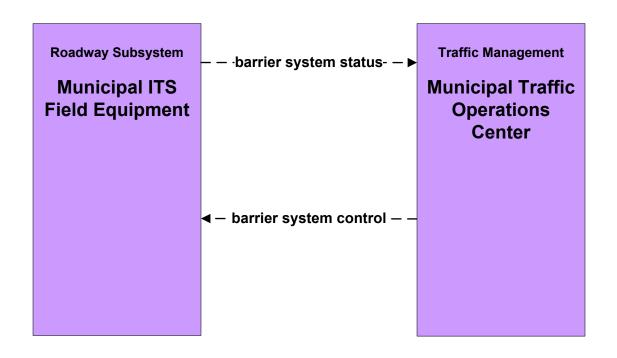


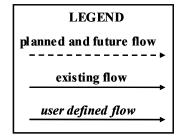
ATMS21 - Roadway Closure Management City of Round Rock - Flood Closure Gates



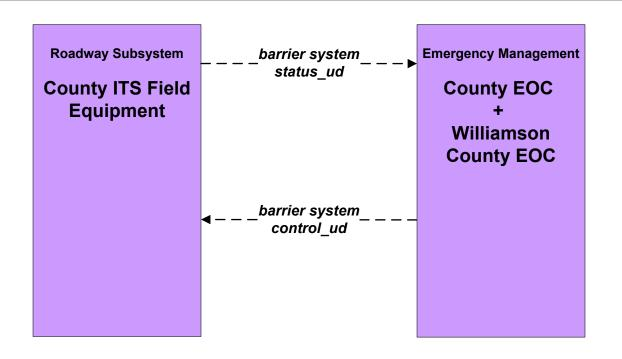


ATMS21 - Roadway Closure Management Municipal – Flood Closure Gates





ATMS21 - Roadway Closure Management County - Flood Closure Gates



Includes deploying flood monitoring devices and flood control gates in Hays and Williamson Counties.

