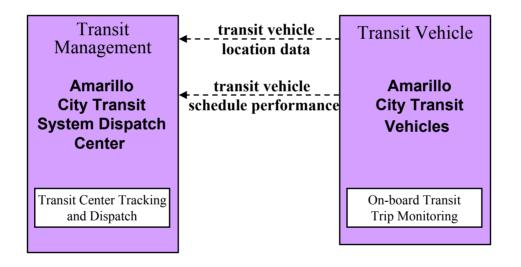
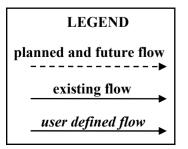
Amarillo, TX Regional ITS Architecture Customized Market Package Diagrams

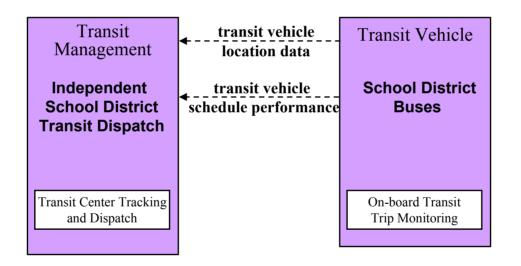
Advanced Public Transportation Systems (APTS)

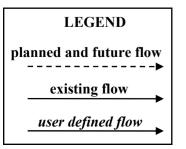
APTS1 – Transit Vehicle Tracking Amarillo City Transit



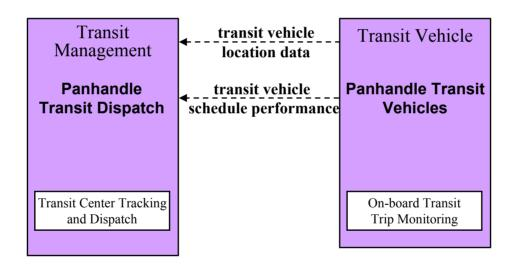


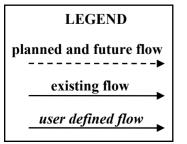
APTS1 – Transit Vehicle Tracking Independent School Districts



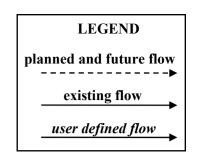


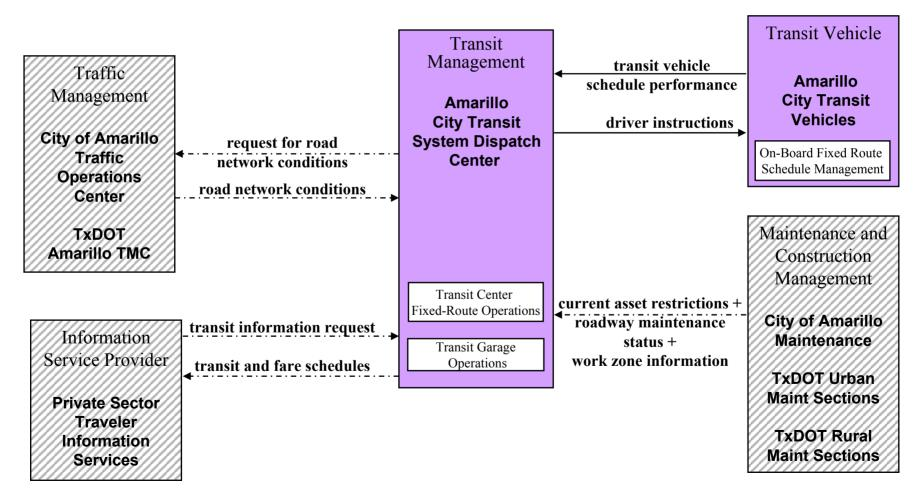
APTS1 – Transit Vehicle Tracking Panhandle Transit



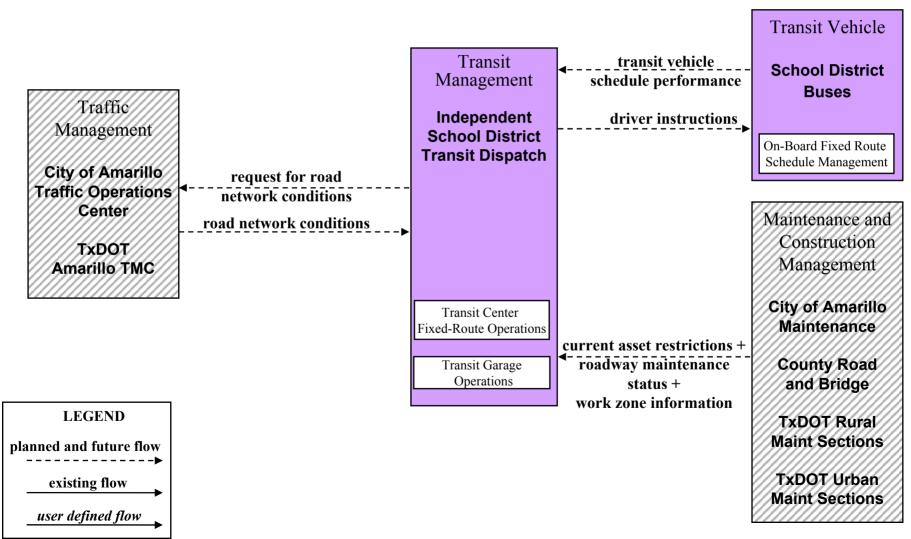


APTS2 – Transit Fixed-Route Operations Amarillo City Transit

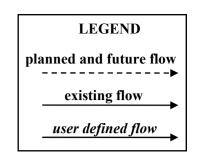


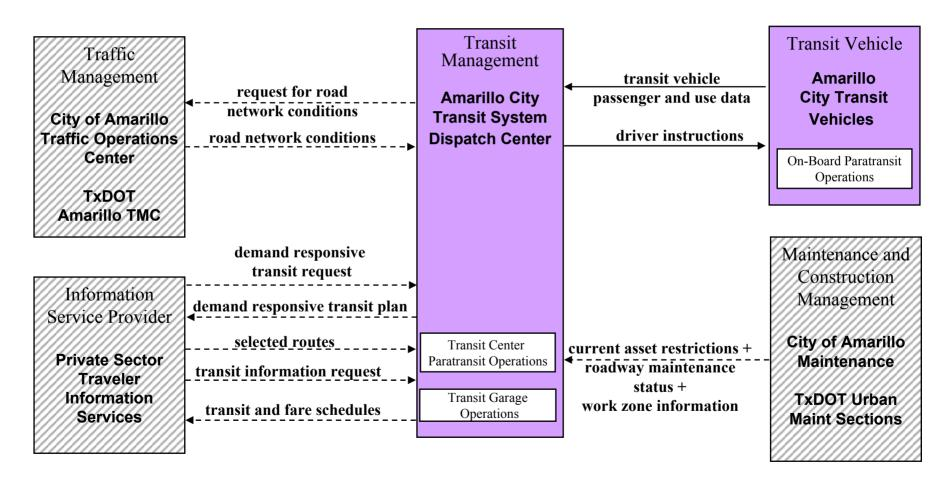


APTS2 – Transit Fixed-Route Operations Independent School Districts

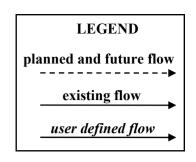


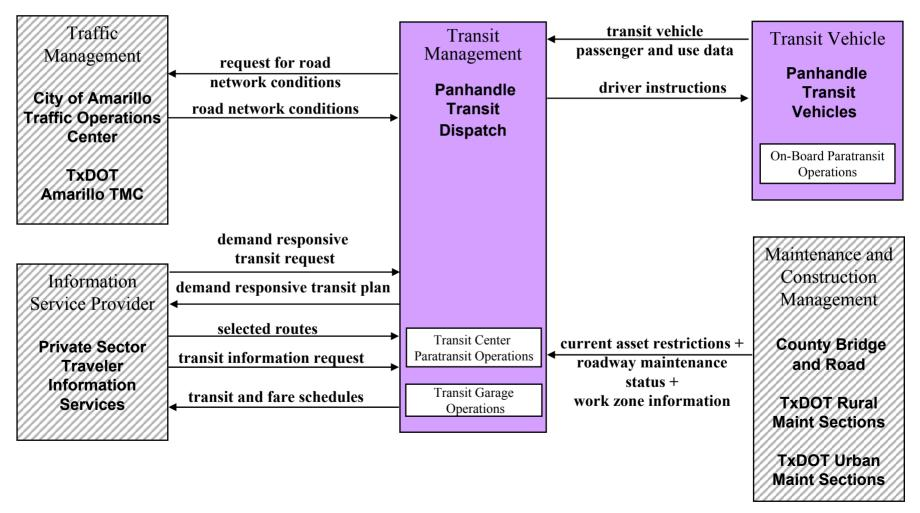
APTS3 – Demand Response Transit Operations Amarillo City Transit



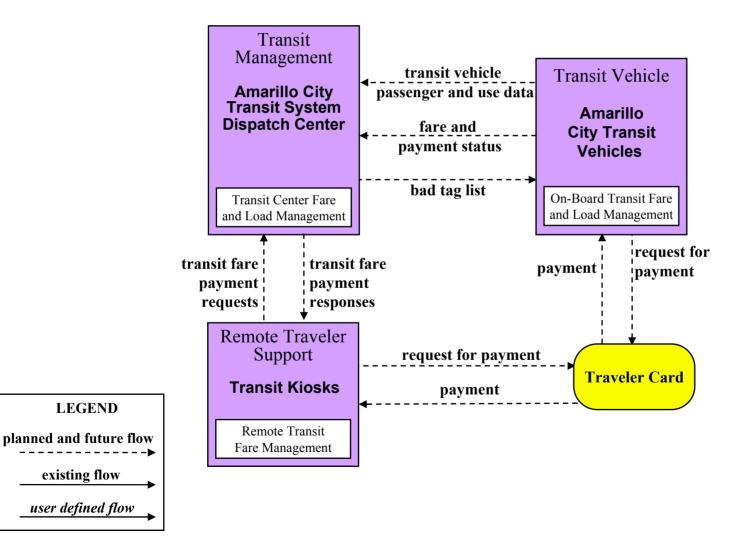


APTS3 – Demand Response Transit Operations Panhandle Transit

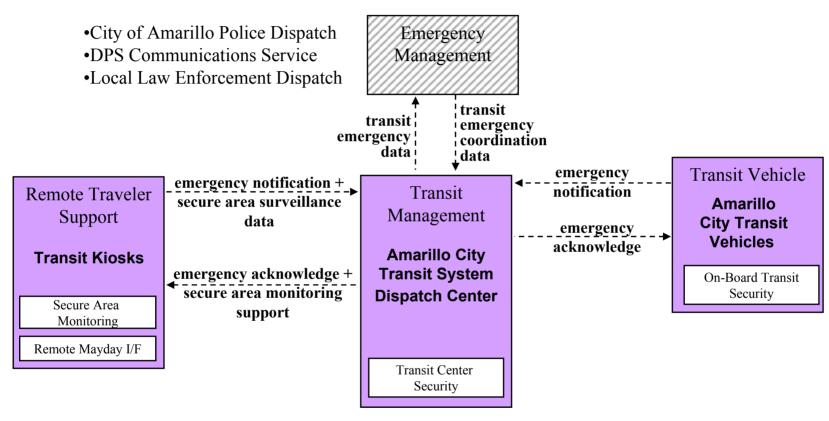


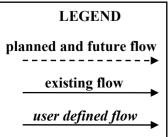


APTS4 – Transit Passenger and Fare Management Amarillo City Transit

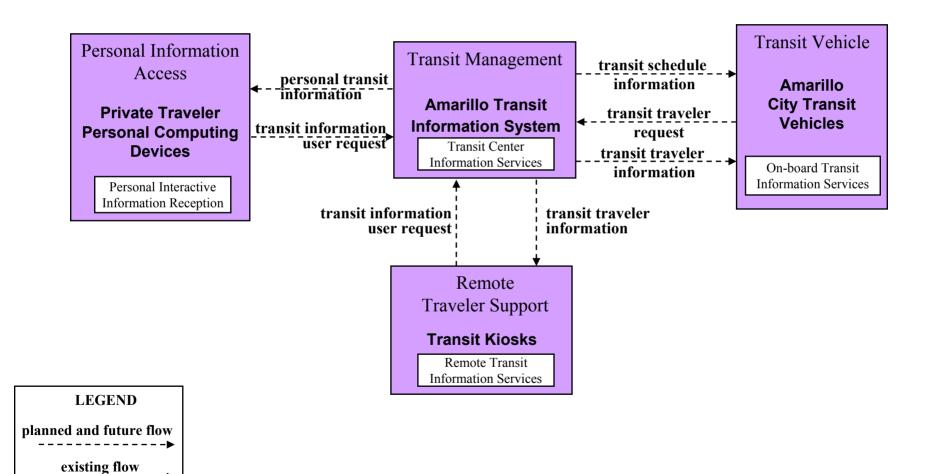


APTS5 – Transit Security Amarillo City Transit





APTS8 – Transit Traveler Information Amarillo City Transit



user defined flow