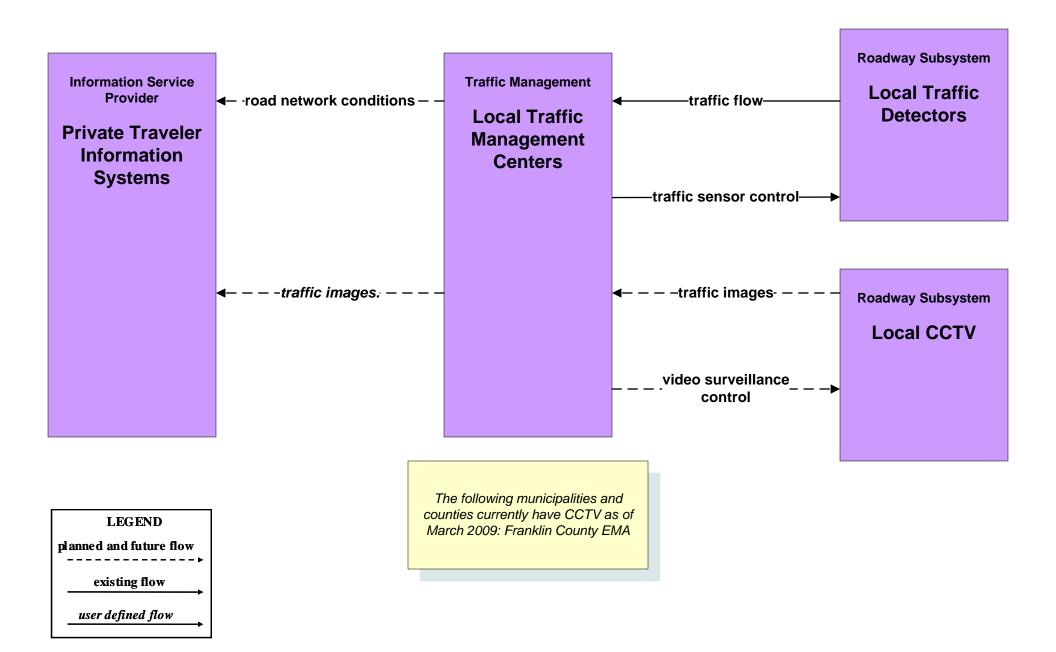
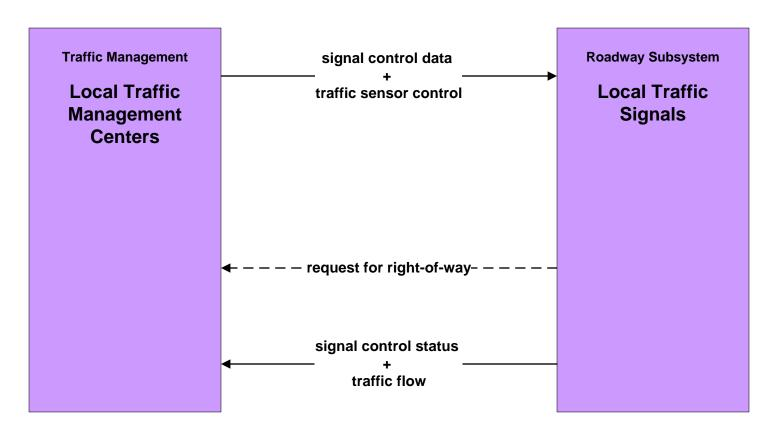
ATMS01 - Network Surveillance Local Counties and Municipalities



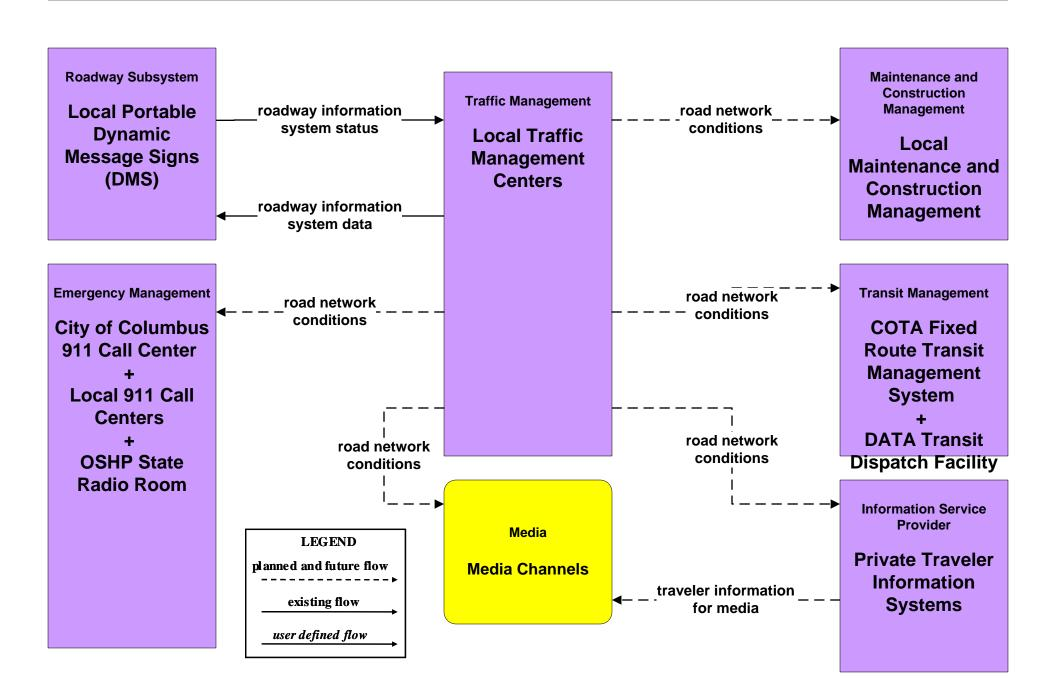
ATMS03 - Surface Street Control Local Counties and Municipalities



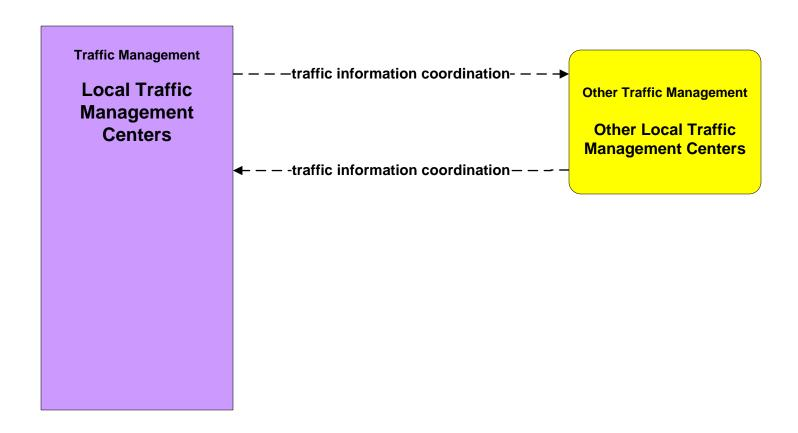
LEGEND
planned and future flow
existing flow
user defined flow

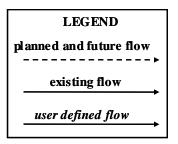
These flows are existing for the following cities and counties as of March 2009: Fairfield County, Franklin County, Canal Winchester, Gahanna, Hilliard, New Albany, Pickerington, and Upper Arlington.

ATMS06 - Traffic Information Dissemination Local Counties and Municipalities

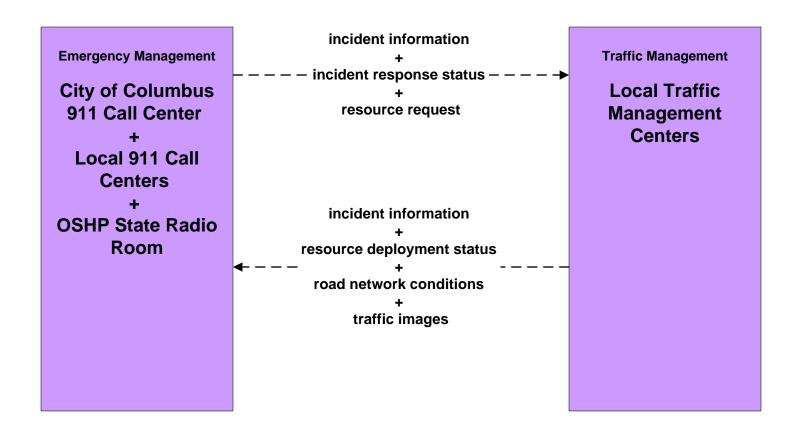


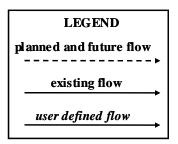
ATMS07 - Regional Traffic Control Local Counties and Municipalities



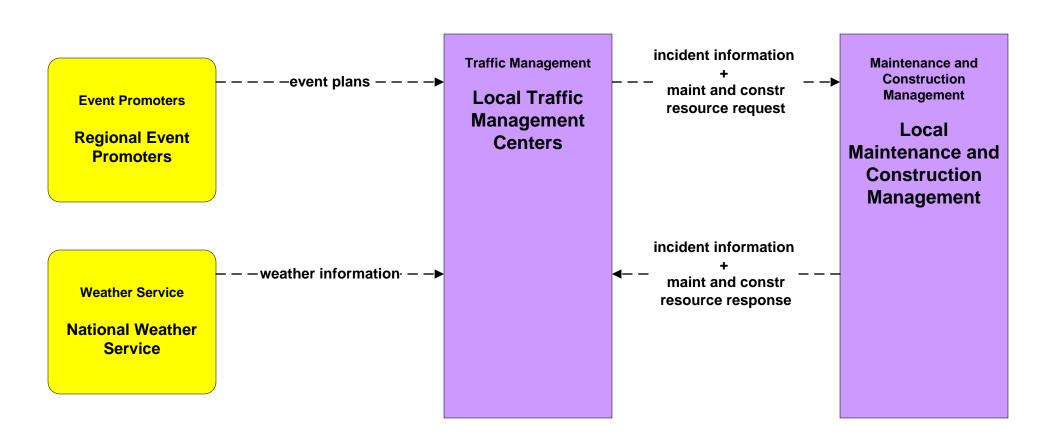


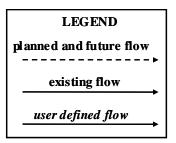
ATMS08 - Incident Management Local Counties and Municipalities (TM to EM)



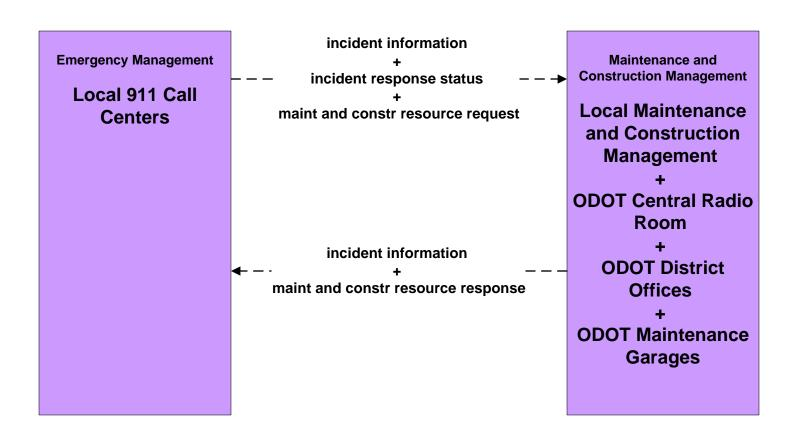


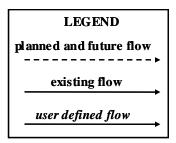
ATMS08 - Incident Management Local Counties and Municipalities (TM to MCM)



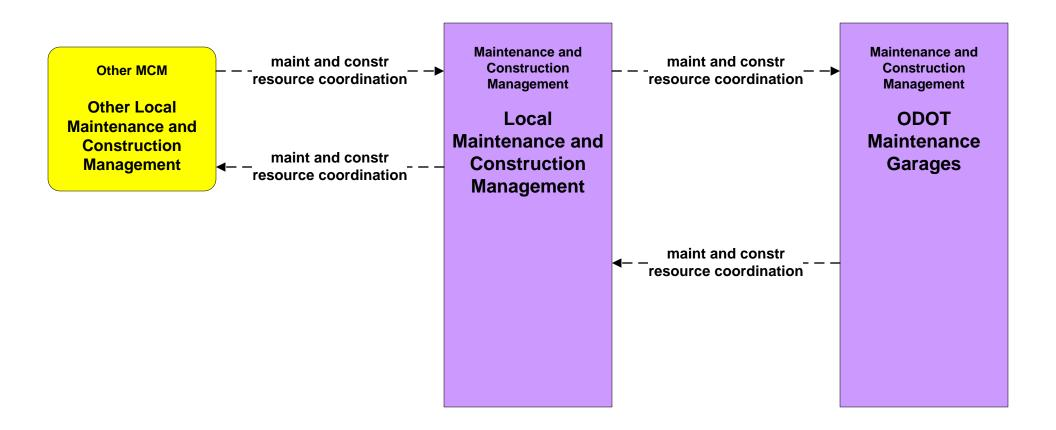


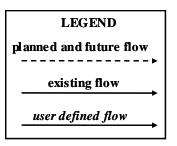
ATMS08 - Incident Management Local County and Municipal 911 Call Centers (EM to MCM)



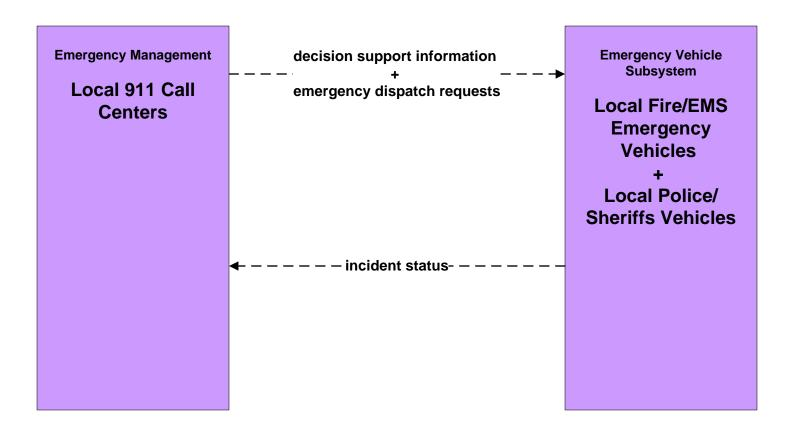


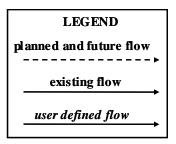
ATMS08 - Incident Management Local Counties and Municipalities (MCM to MCM)



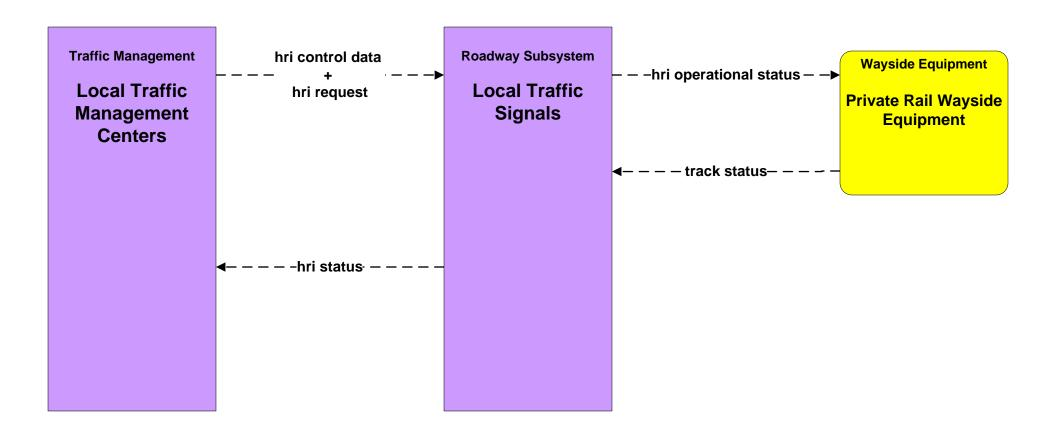


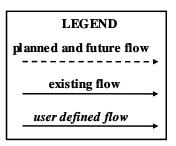
ATMS08 - Incident Management Public Safety Dispatch (EM to EVS)



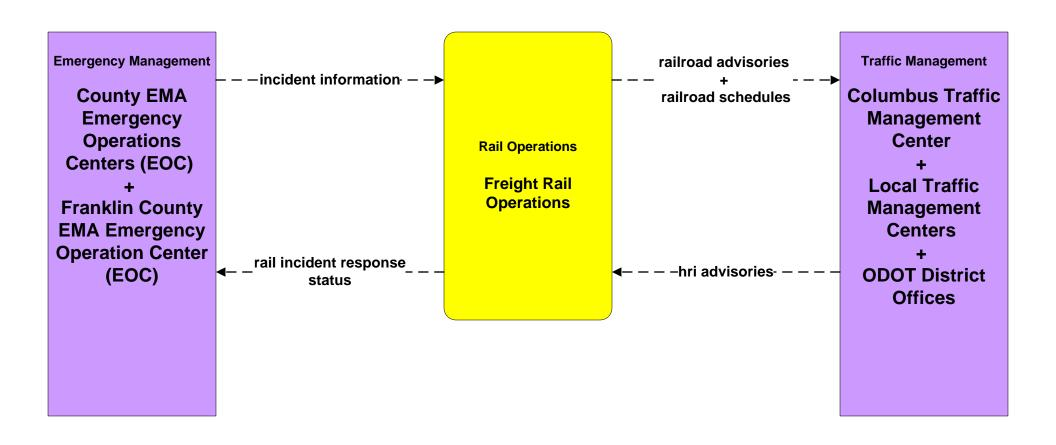


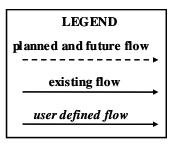
ATMS13 - Standard Railroad Crossing Local Counties and Municipalities



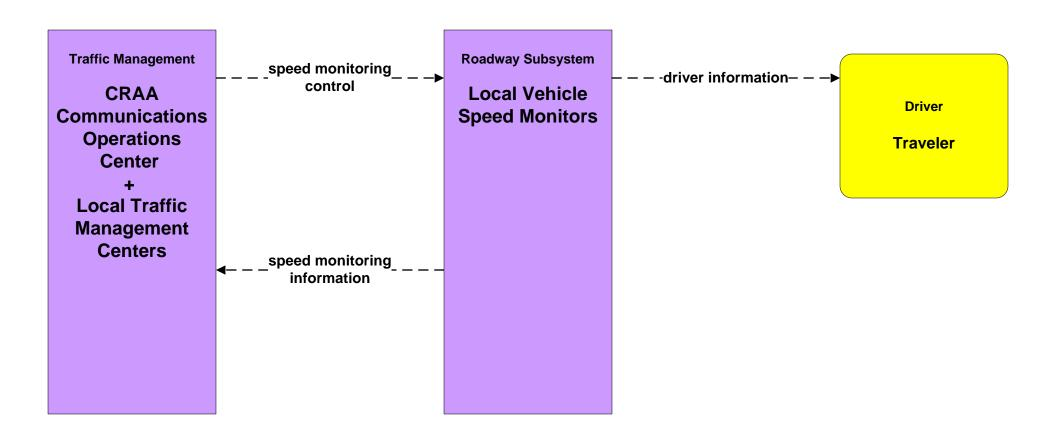


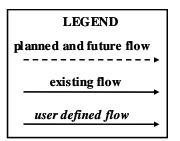
ATMS15 - Railroad Operations Coordination State of Ohio



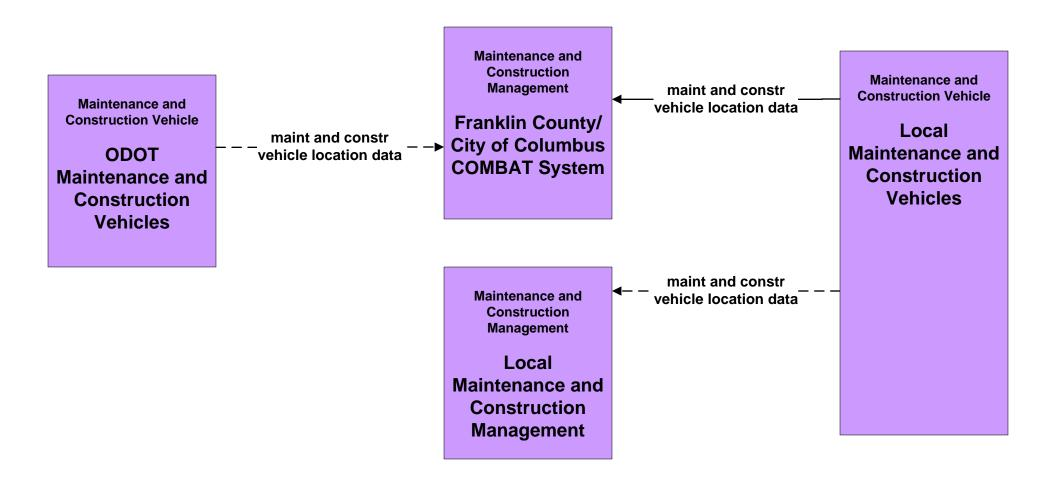


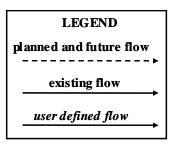
ATMS19 - Speed Monitoring Local Counties and Municipalities



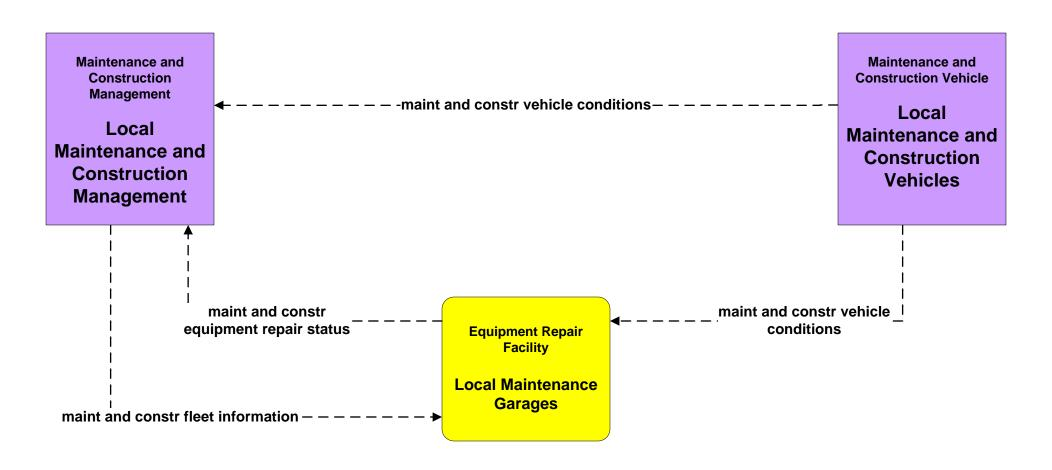


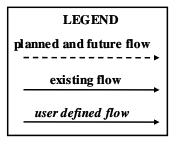
MC01 - Maintenance and Construction Vehicle and Equipment Tracking Local Counties and Municipalities



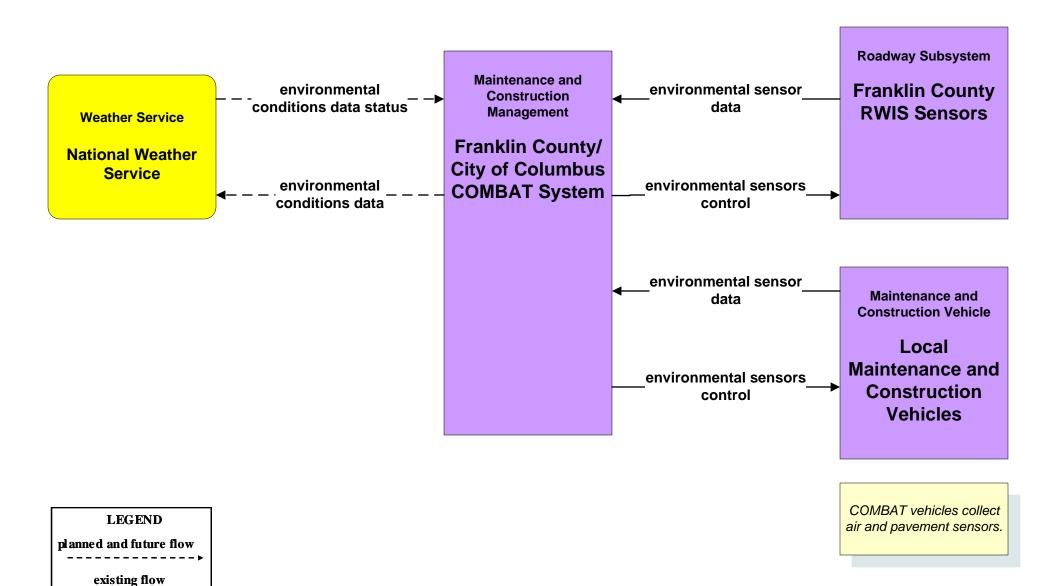


MC02 - Maintenance and Construction Vehicle Maintenance Local Counties and Municipalities



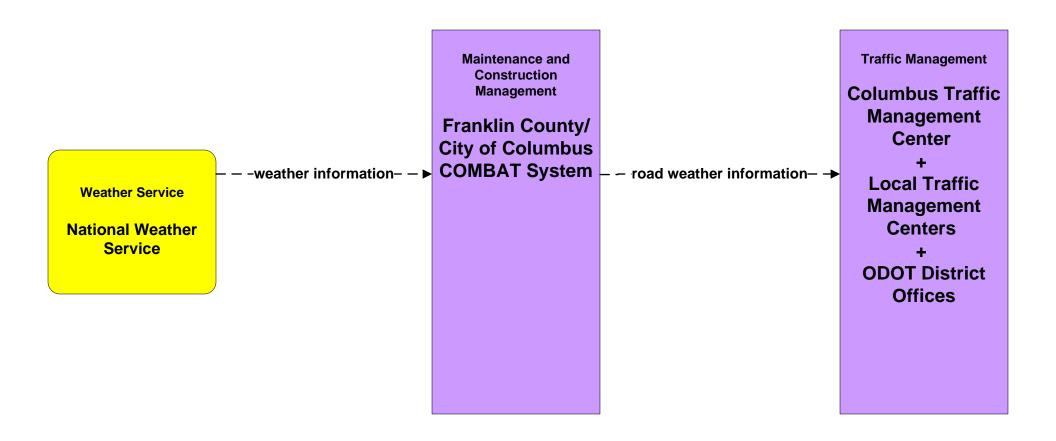



MC03 - Road Weather Data Collection Franklin County RWIS



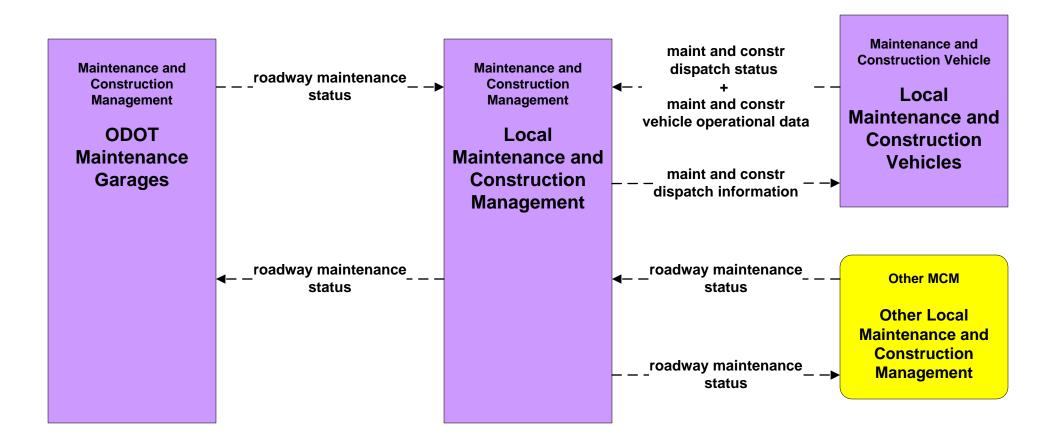
user defined flow

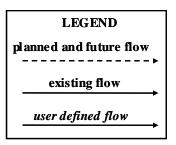
MC04 - Weather Information Processing and Distribution COMBAT System



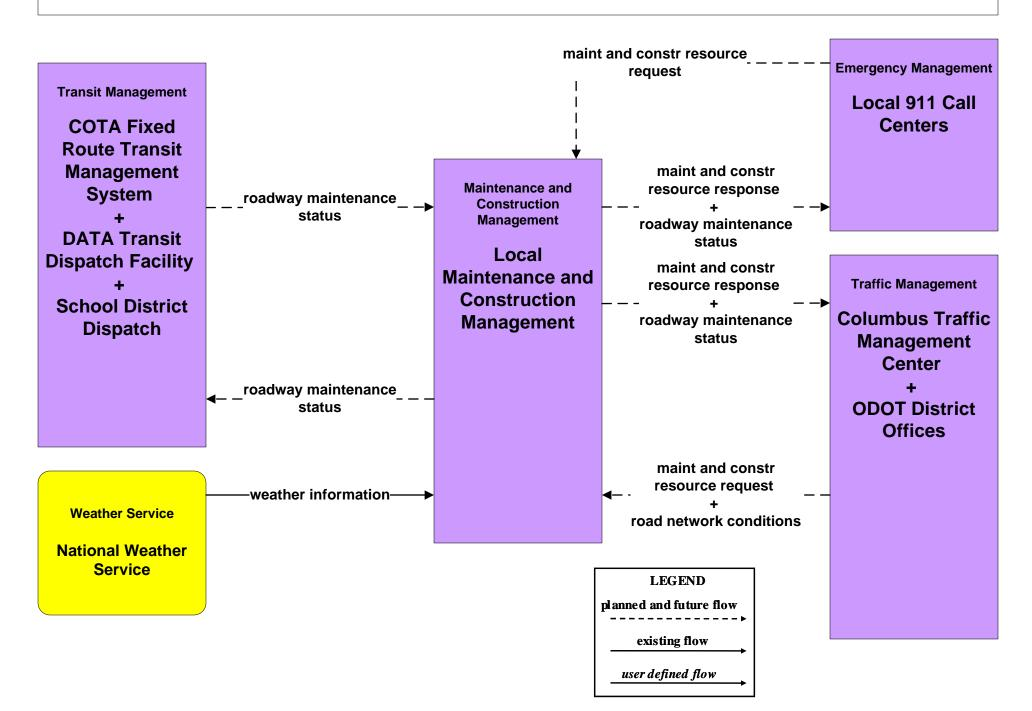


MC06 - Winter Maintenance Local Counties and Municipalities (1 of 2)

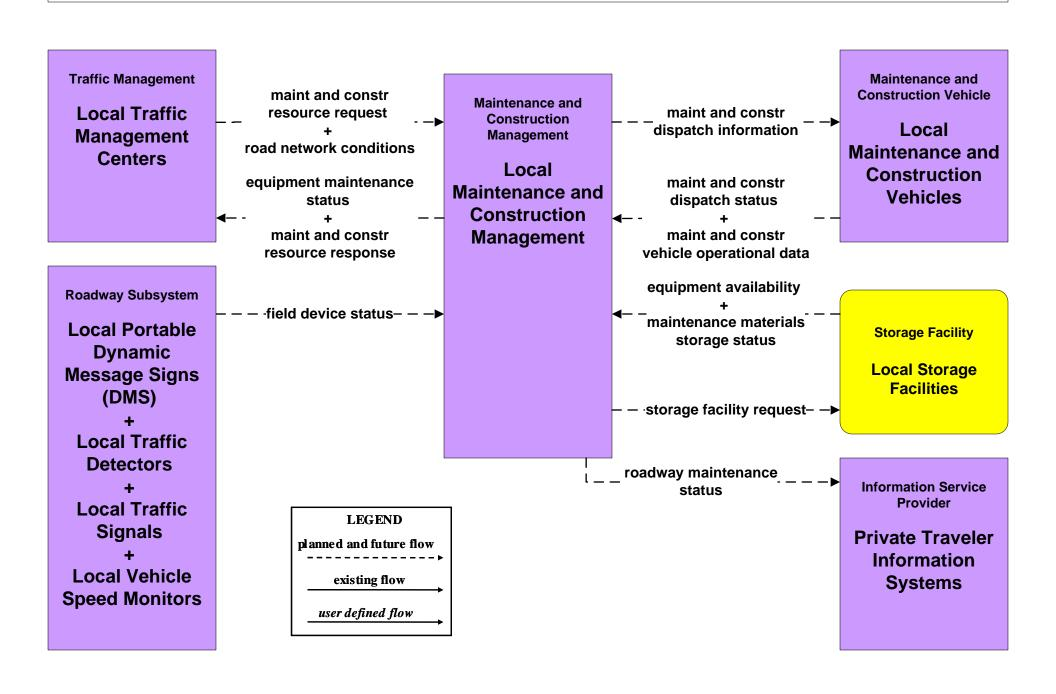




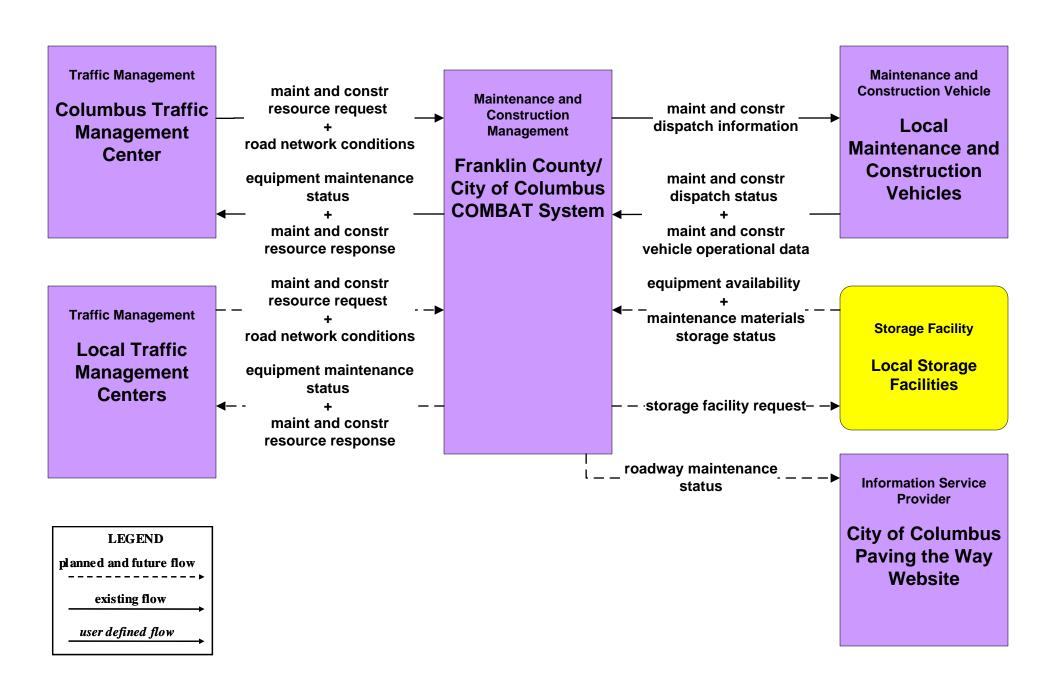
MC06 - Winter Maintenance Local Counties and Municipalities (2 of 2)



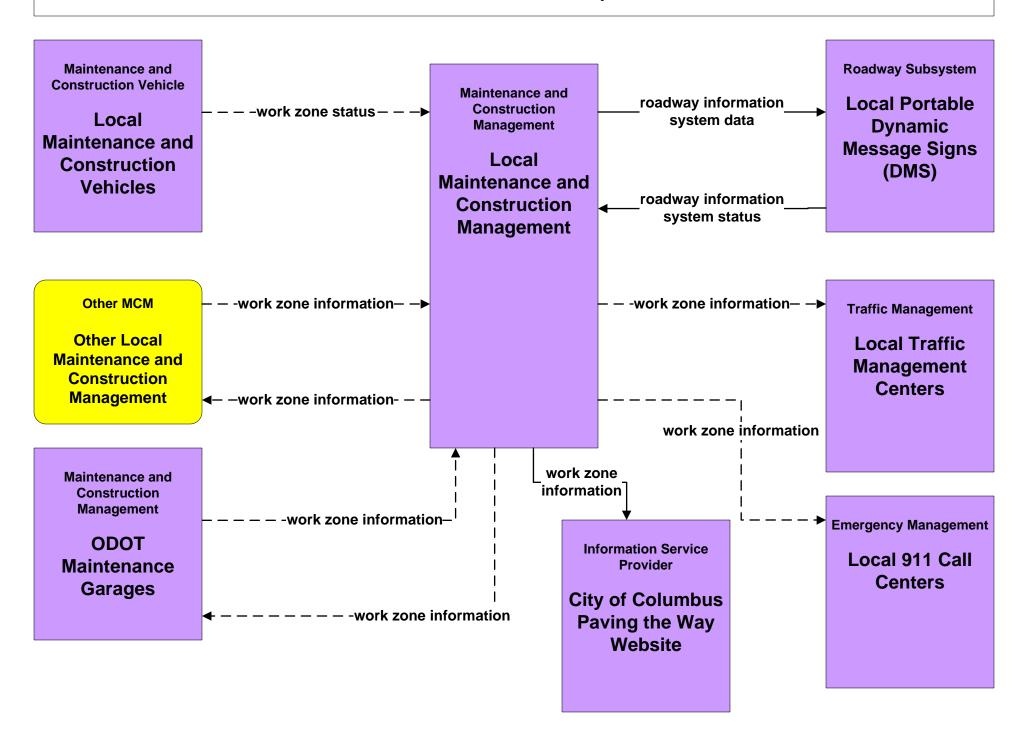
MC07 - Roadway Maintenance and Construction Local Counties and Municipalities



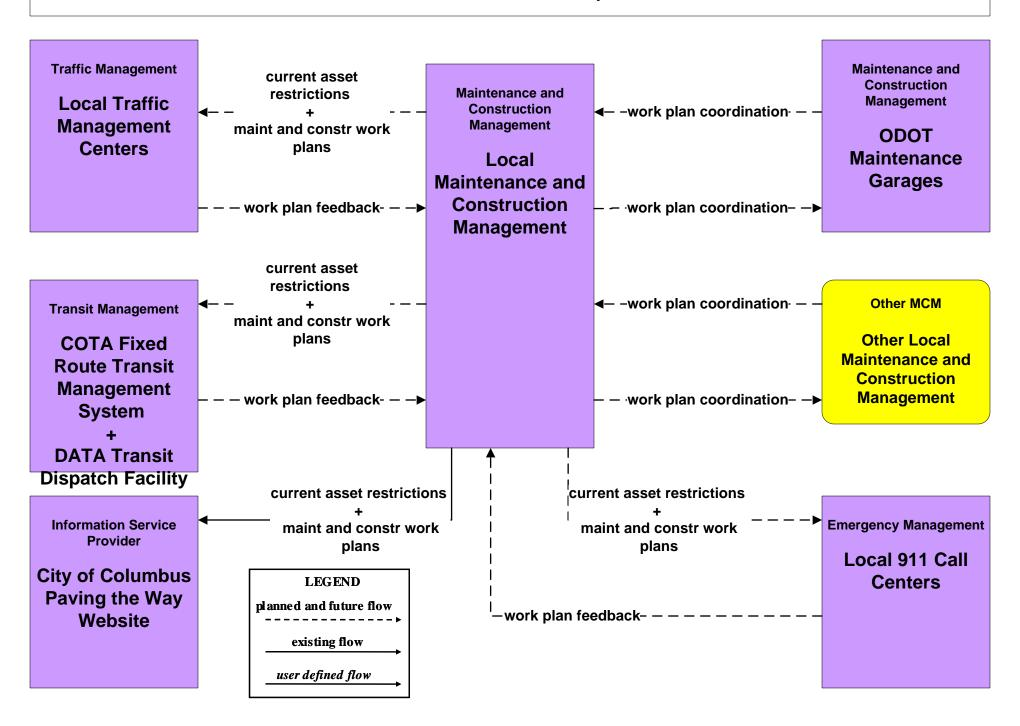
MC07 - Roadway Maintenance and Construction COMBAT System



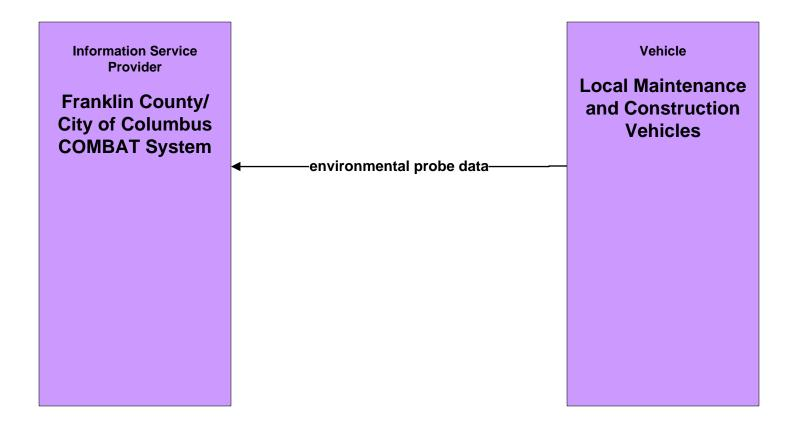
MC08 - Work Zone Management Local Counties and Municipalities

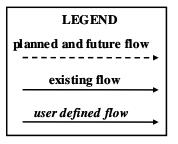


MC10 - Maintenance and Construction Activity Coordination Local Counties and Municipalities

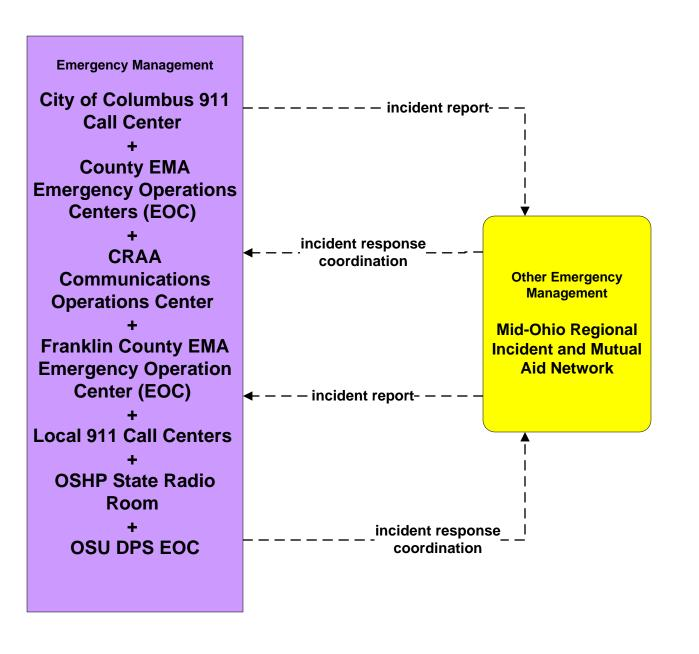


MC11 - Environmental Probe Surveillance Franklin County COMBAT System



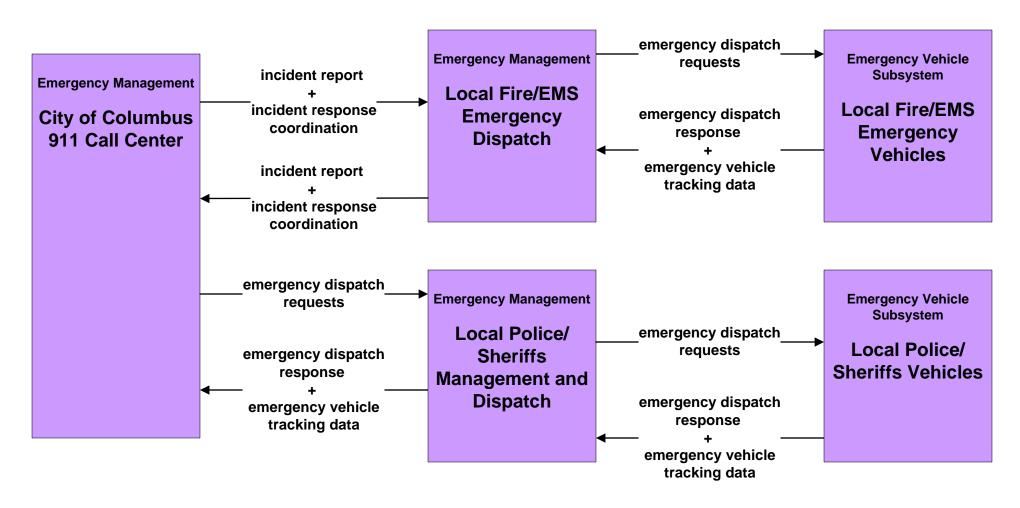


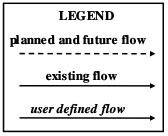
EM01 - Emergency Call-Taking and Dispatch Regional Emergency Communications Network (EM to Other EM)



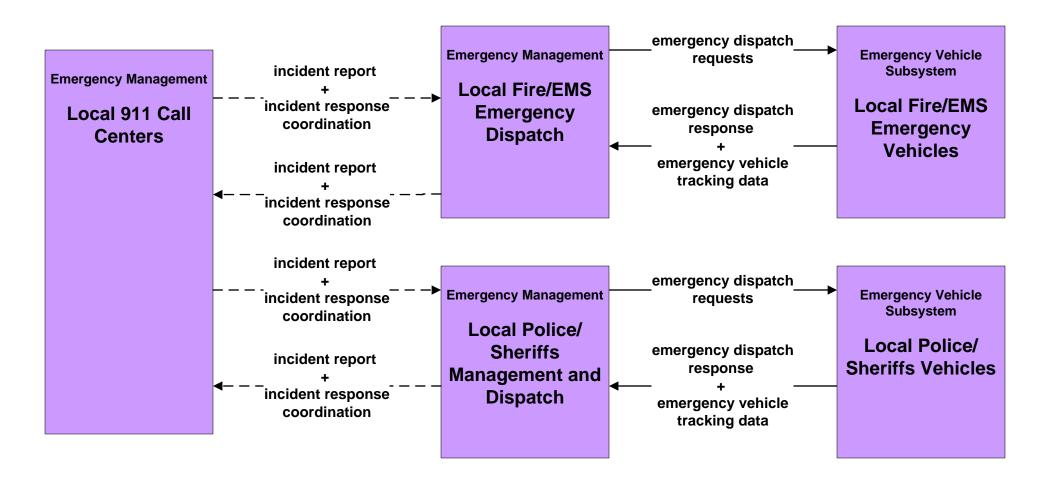
LEGEND
planned and future flow
existing flow
user defined flow

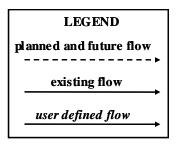
EM01 - Emergency Call Taking and Dispatch City of Columbus 911 Call Center (2 of 2)



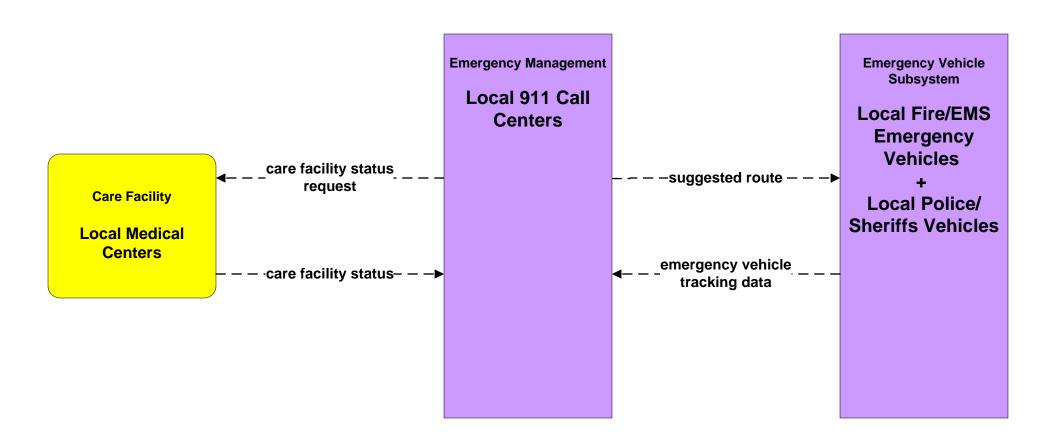


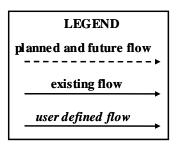
EM01 - Emergency Call-Taking and Dispatch Local Counties and Municipalities



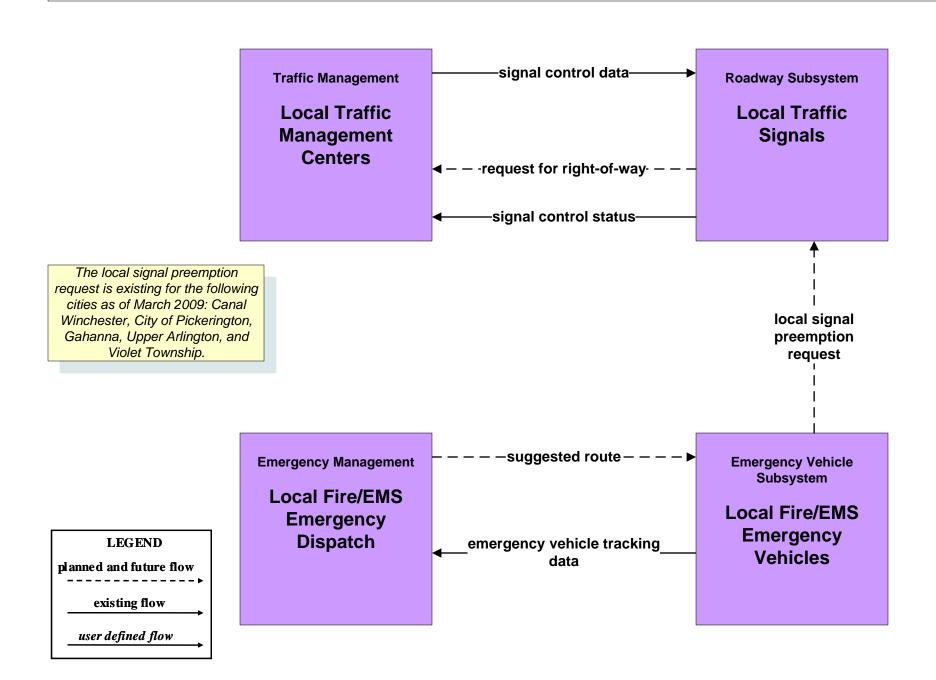


EM02 - Emergency Routing Regional Medical Center Coordination (2 of 2)

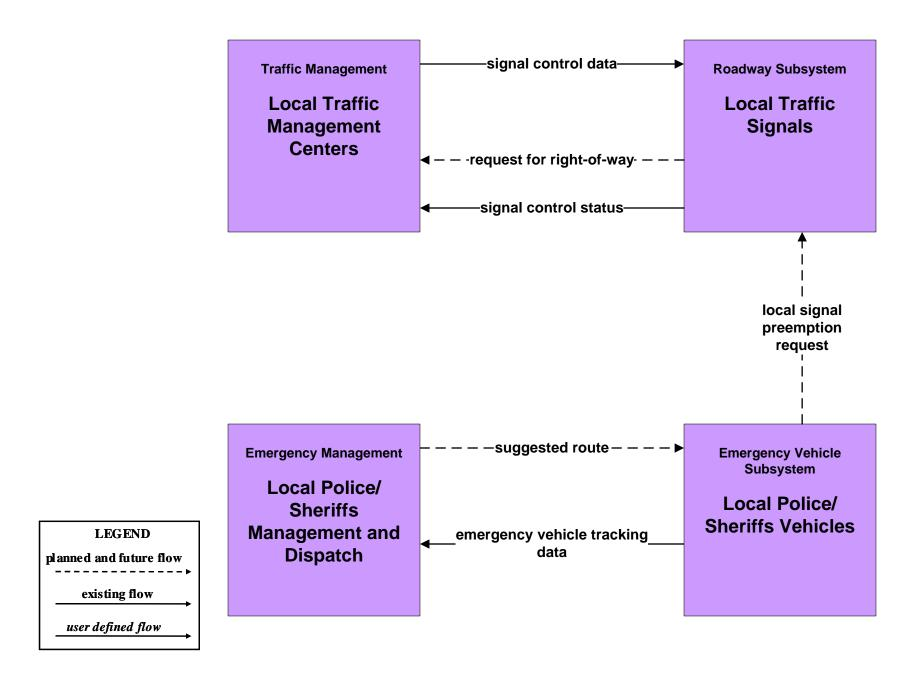




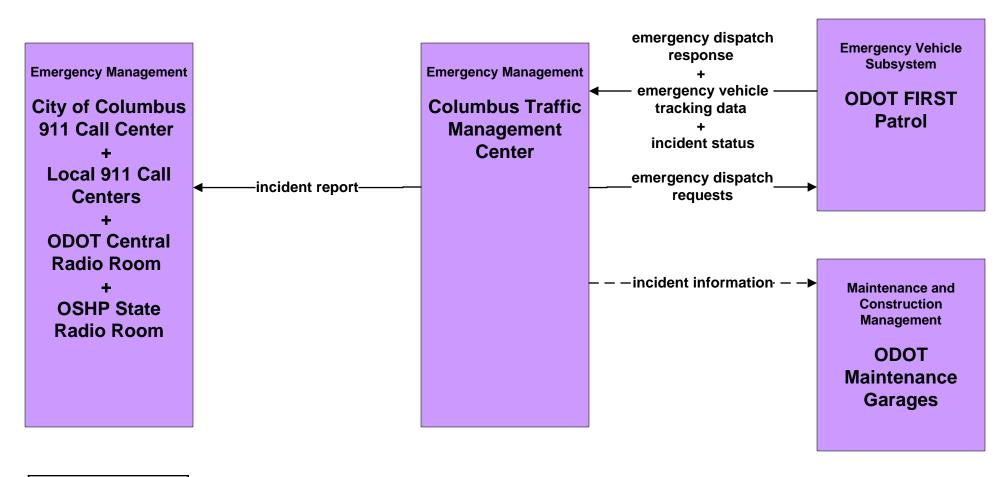
EM02 - Emergency Routing Local Counties and Municipalities

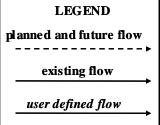


EM02 - Emergency Routing Local Counties and Municipalities

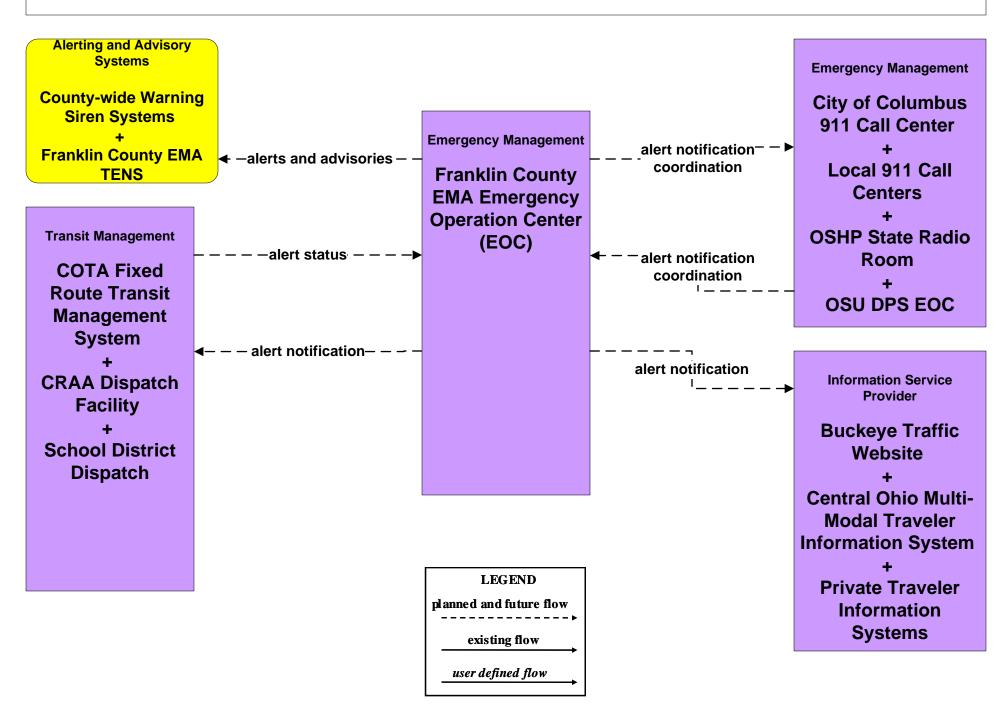


EM04 - Roadway Service Patrols ODOT

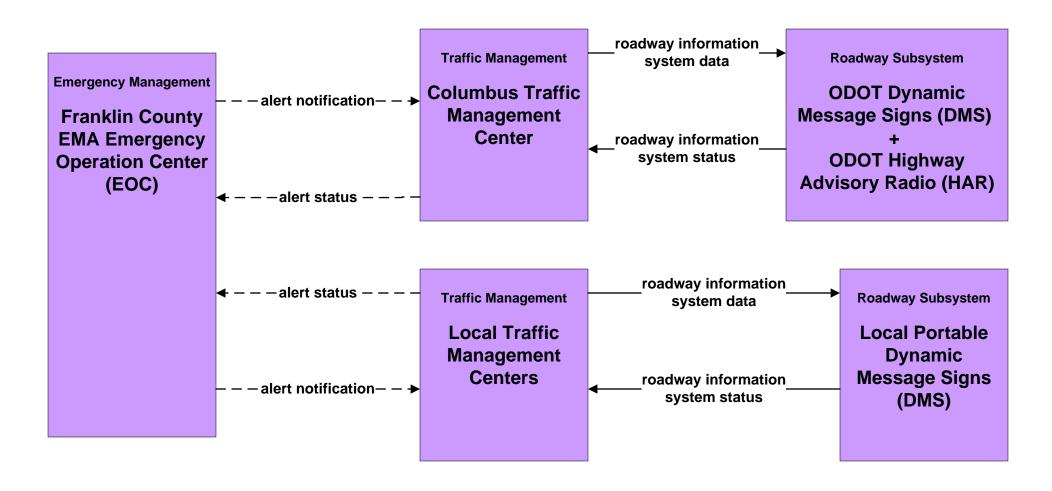


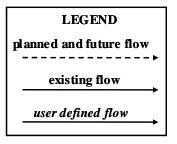


EM06 - Wide Area Alert Franklin County EOC (1 of 2)

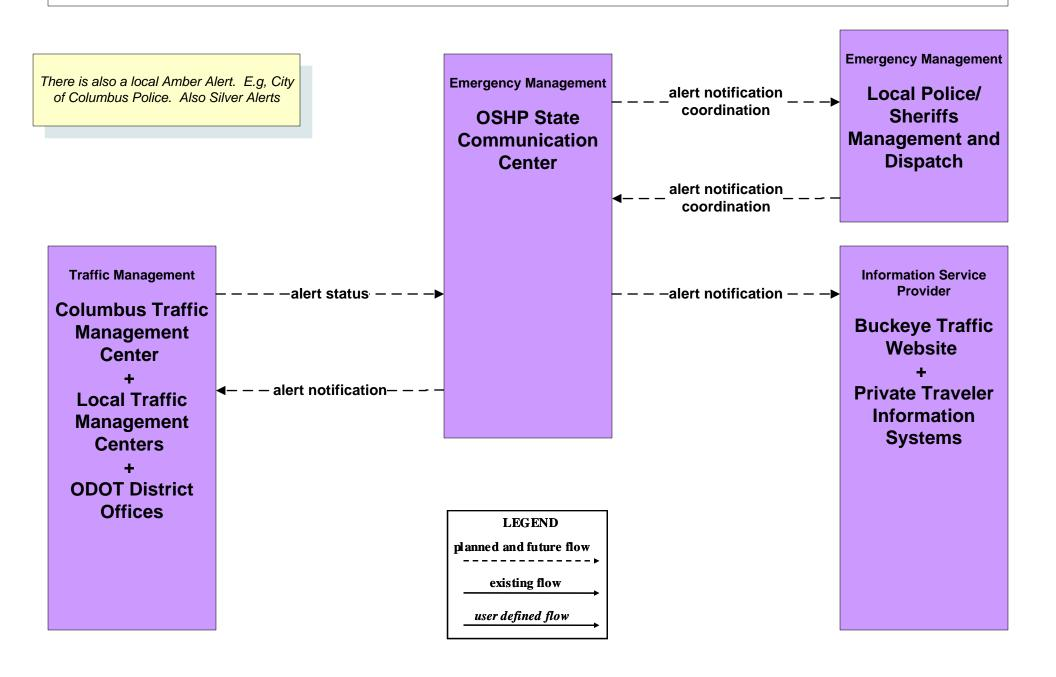


EM06 - Wide Area Alert Franklin County EOC (2 of 2)

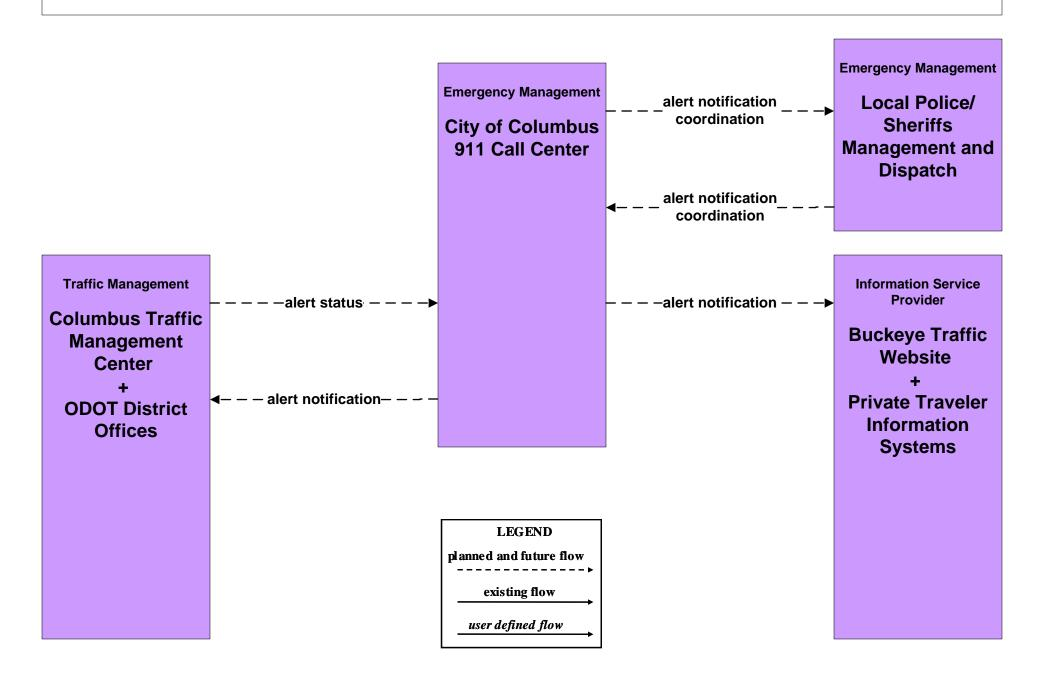




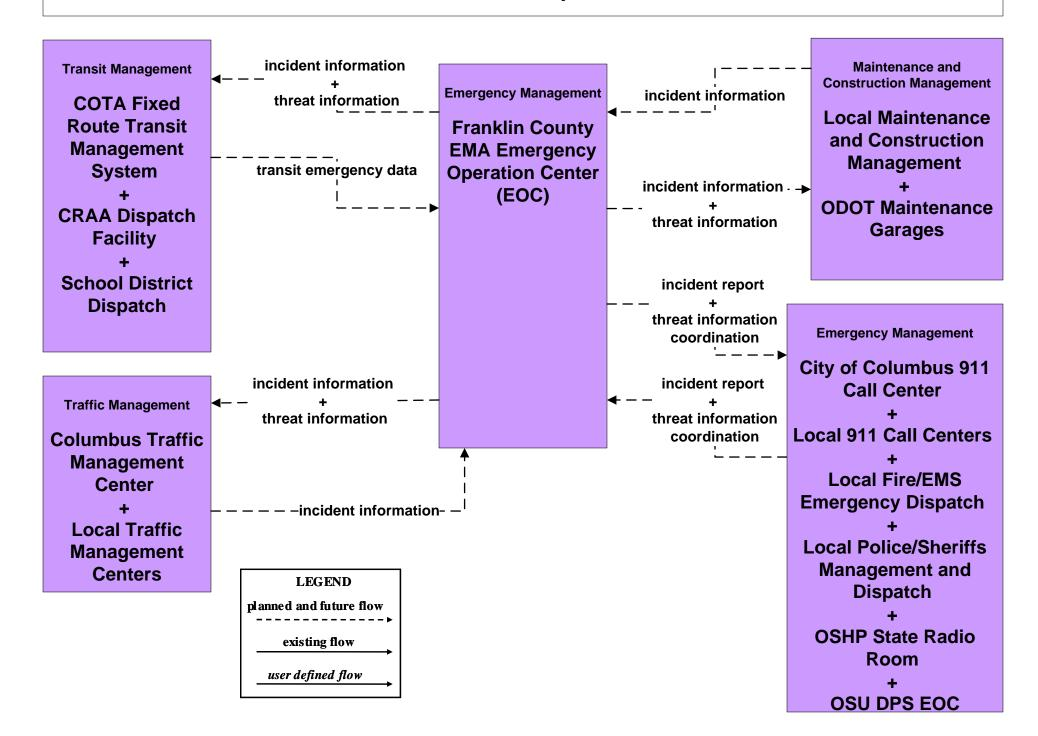
EM06 - Wide Area Alert Statewide Amber/Silver Alerts



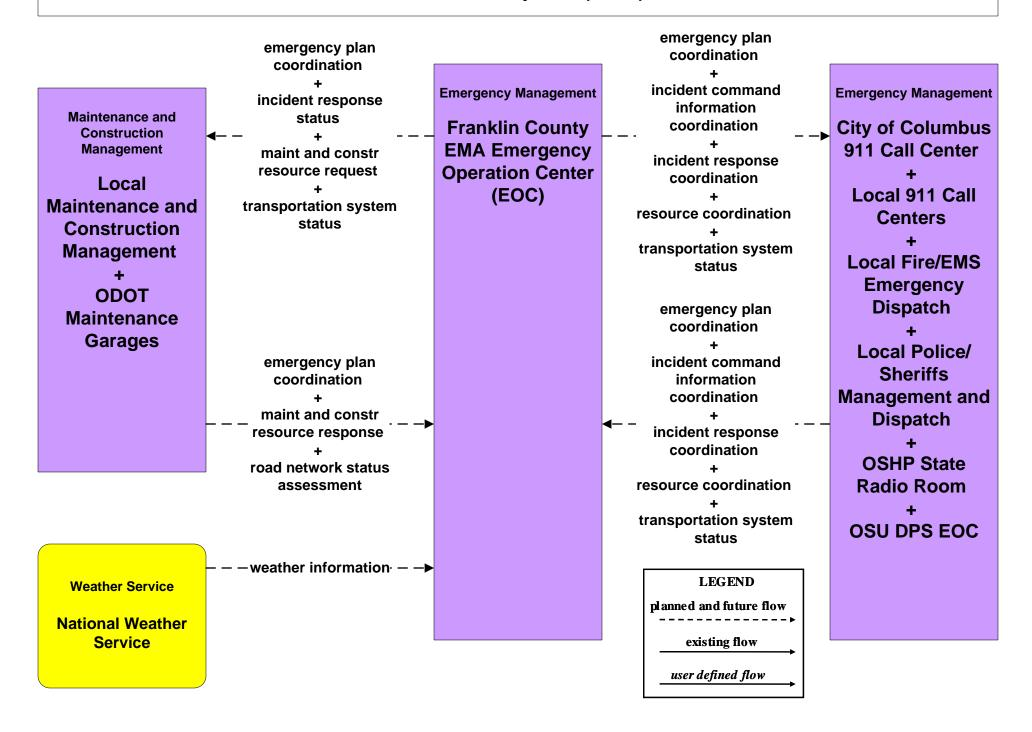
EM06 - Wide Area Alert City of Columbus Amber/Silver Alerts



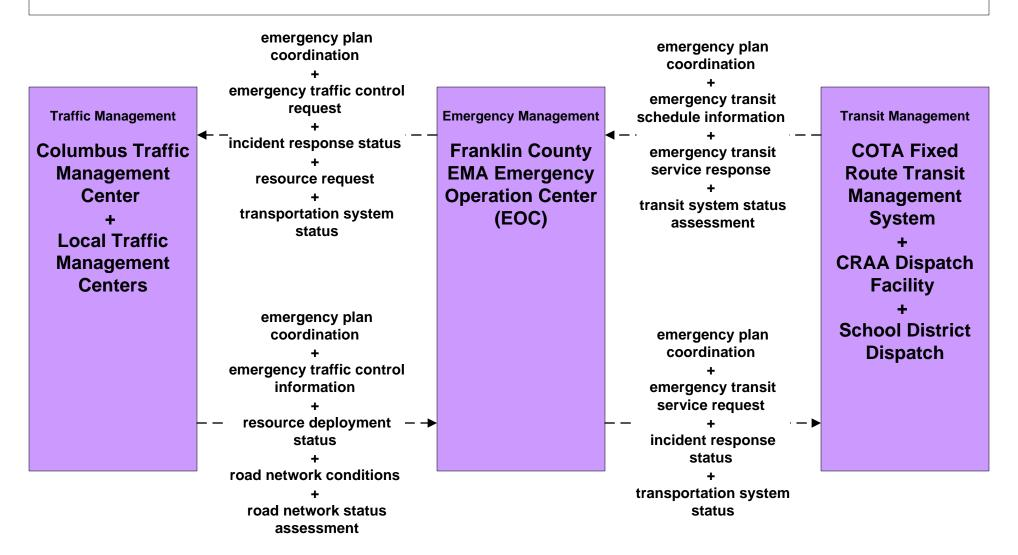
EM07 - Early Warning System Franklin County EOC

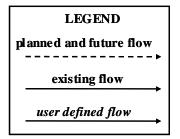


EM08 - Disaster Response and Recovery Franklin County EOC (1 of 2)

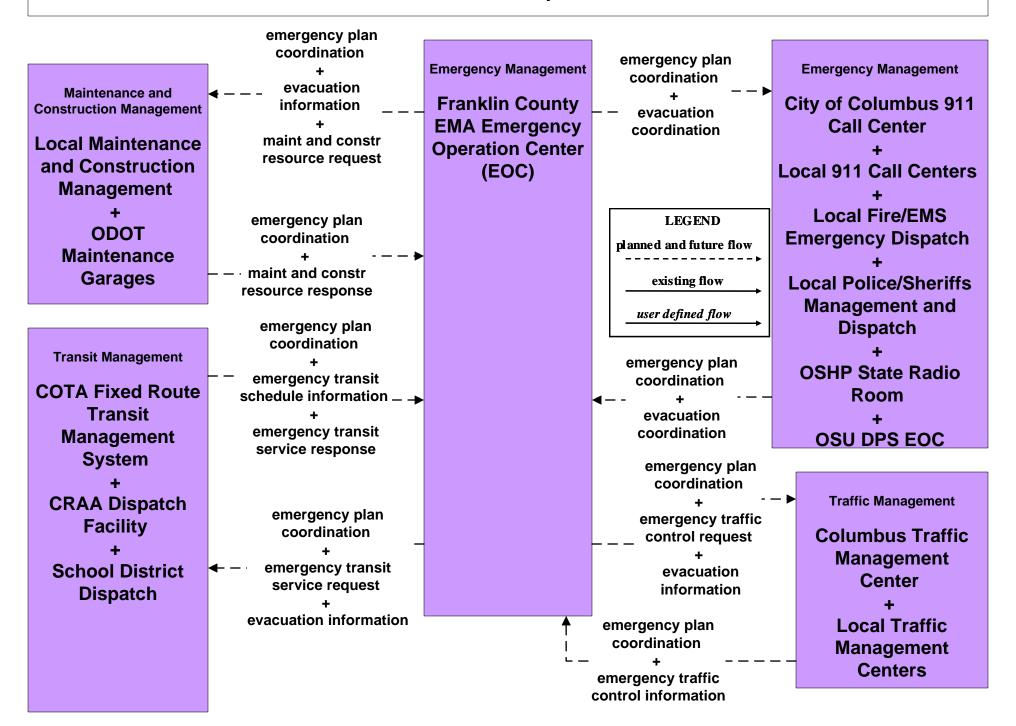


EM08 - Disaster Response and Recovery Franklin County EOC (2 of 2)

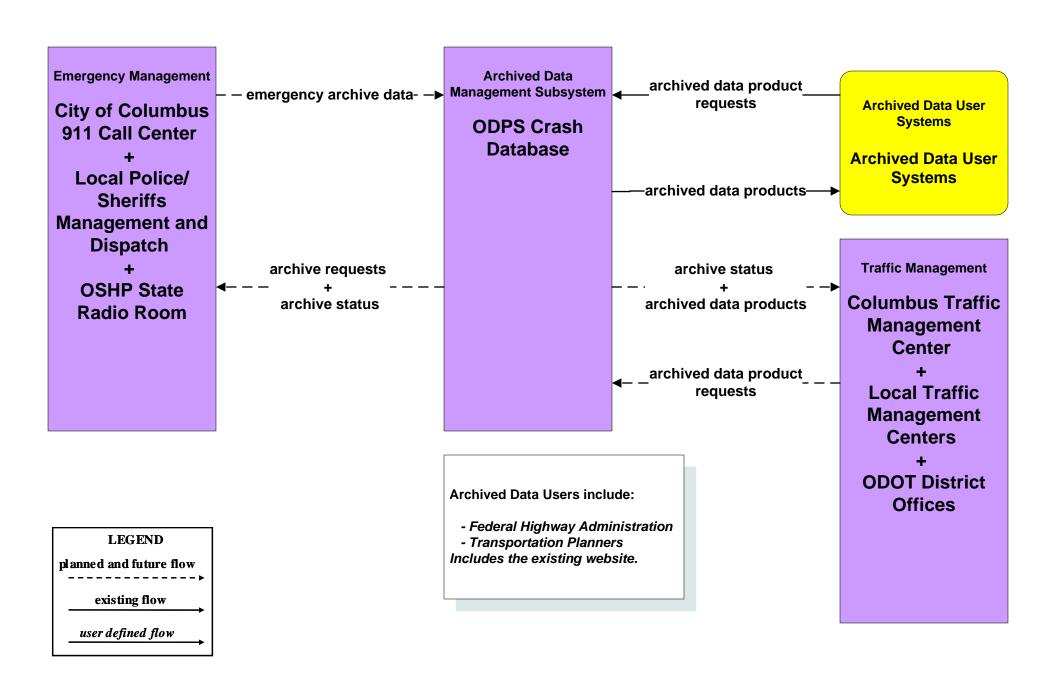




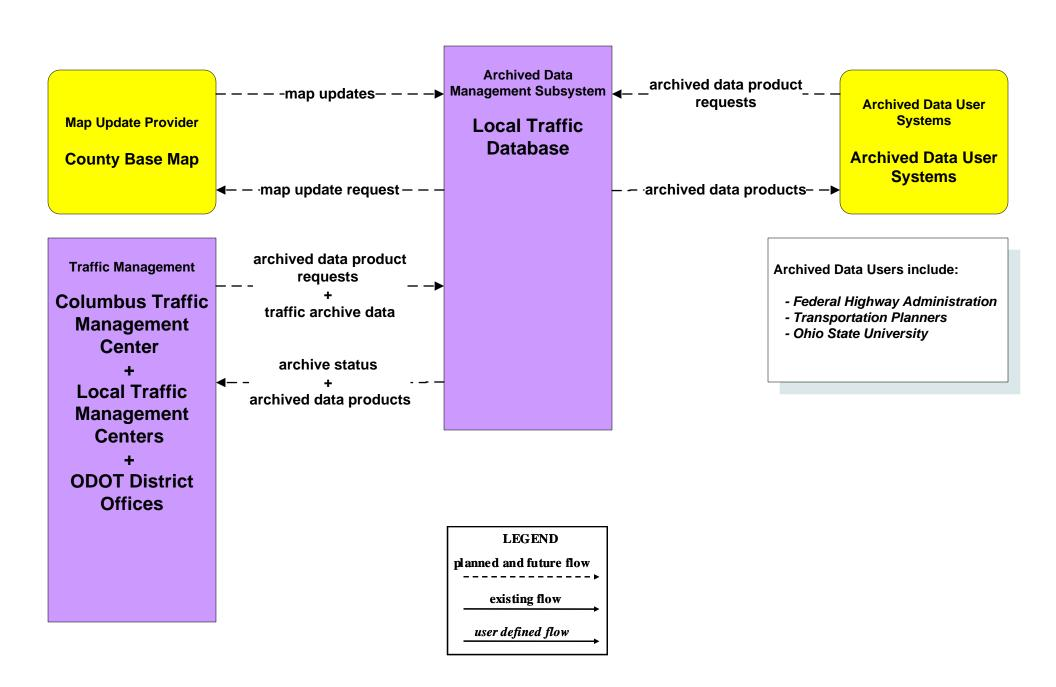
EM09 – Evacuation and Reentry Management Franklin County EOC



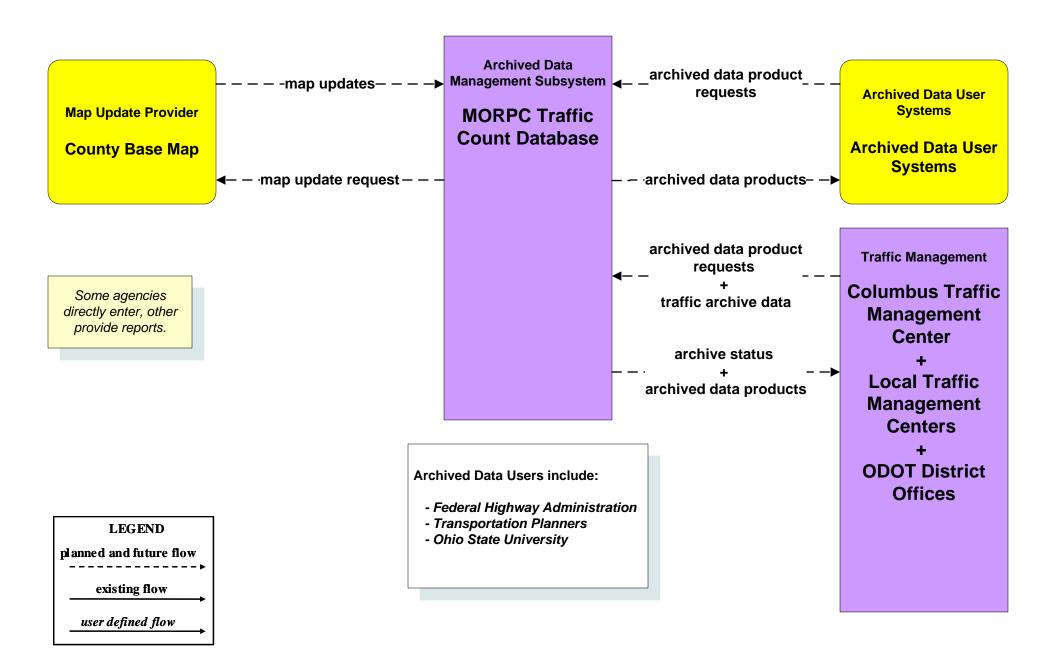
AD1 - ITS Data Mart Ohio Department of Public Safety Crash Database



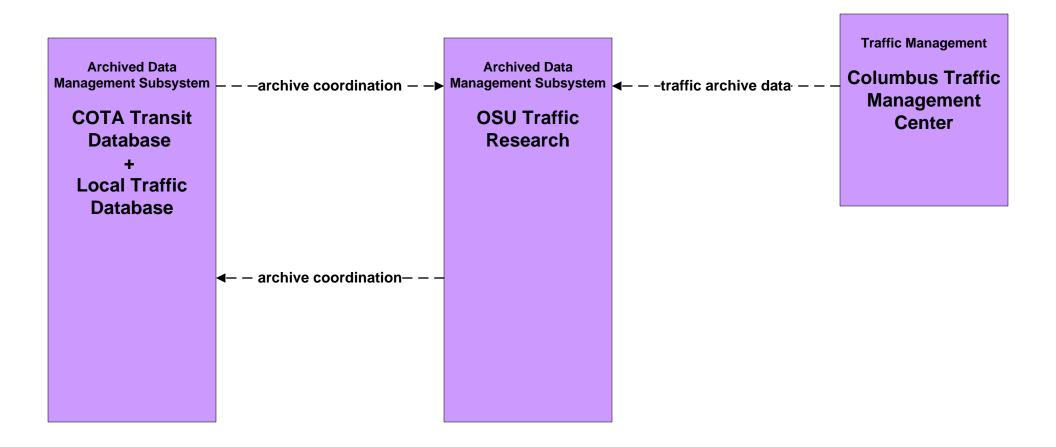
AD1 - ITS Data Mart Traffic Data - Region




AD2 - ITS Data Warehouse Traffic Data - Region

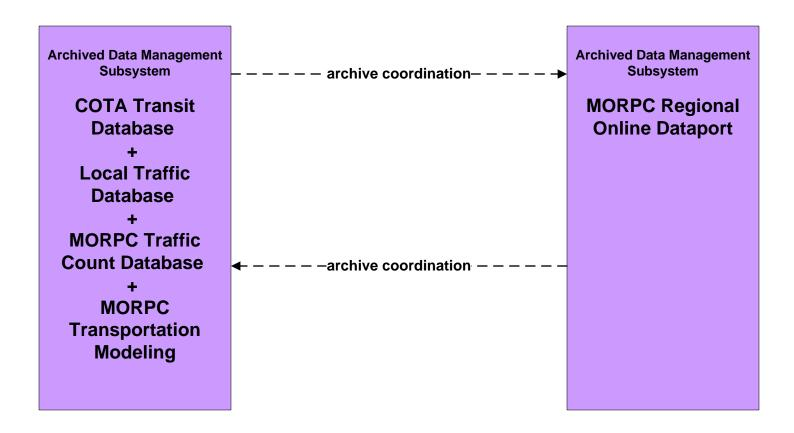


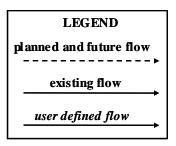
AD2 - ITS Data Warehouse Ohio State University - Traffic Research



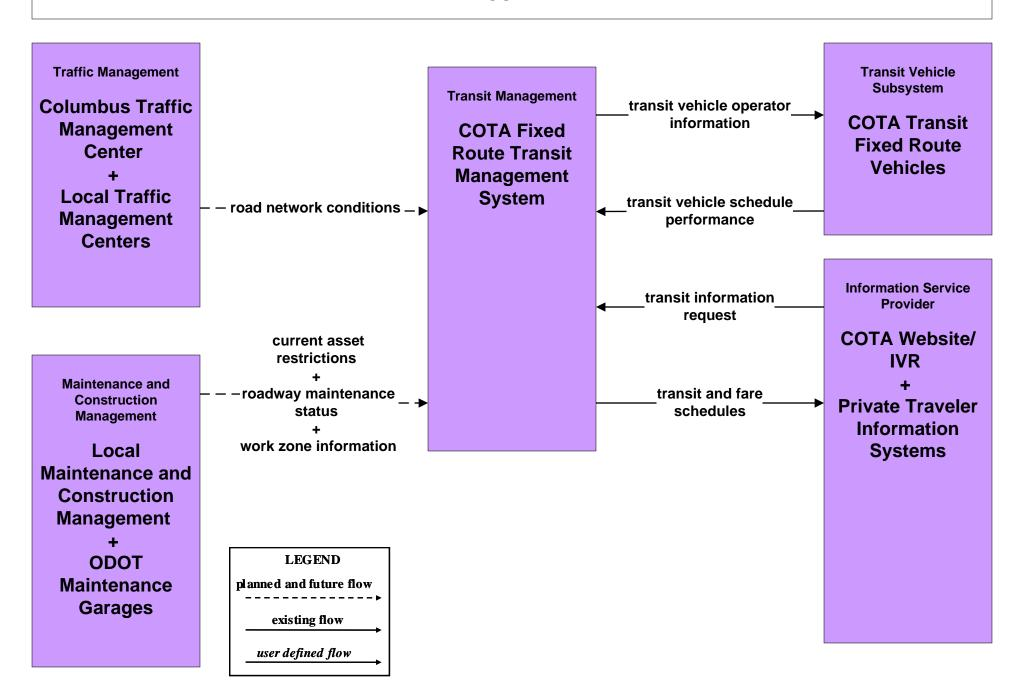


AD3 - ITS Virtual Data Warehouse MORPC Regional Online Dataport

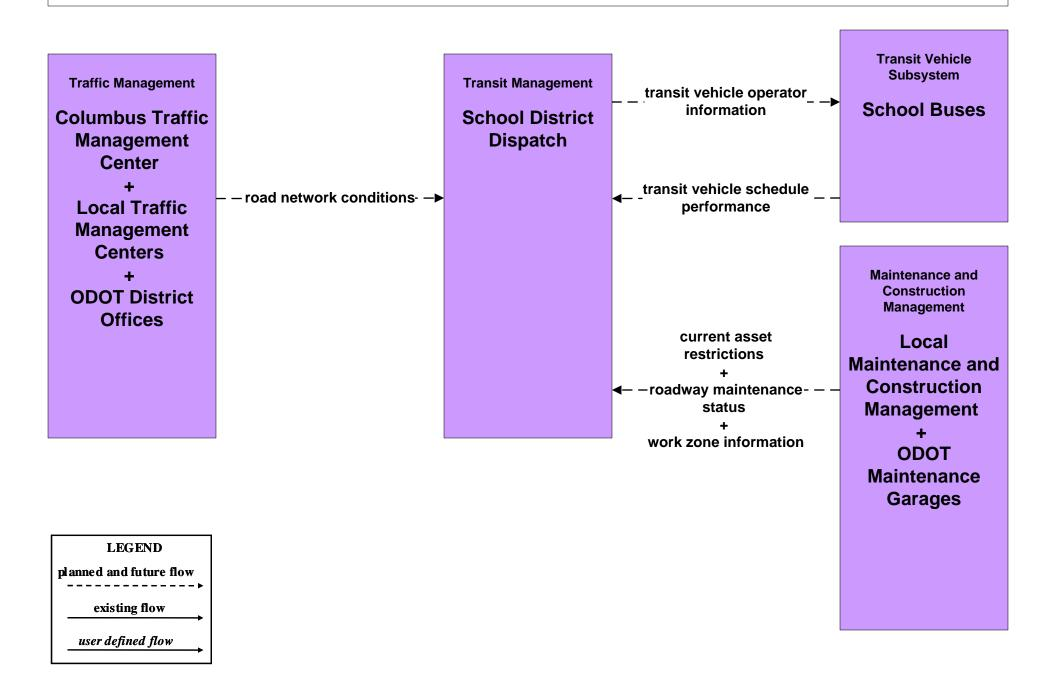




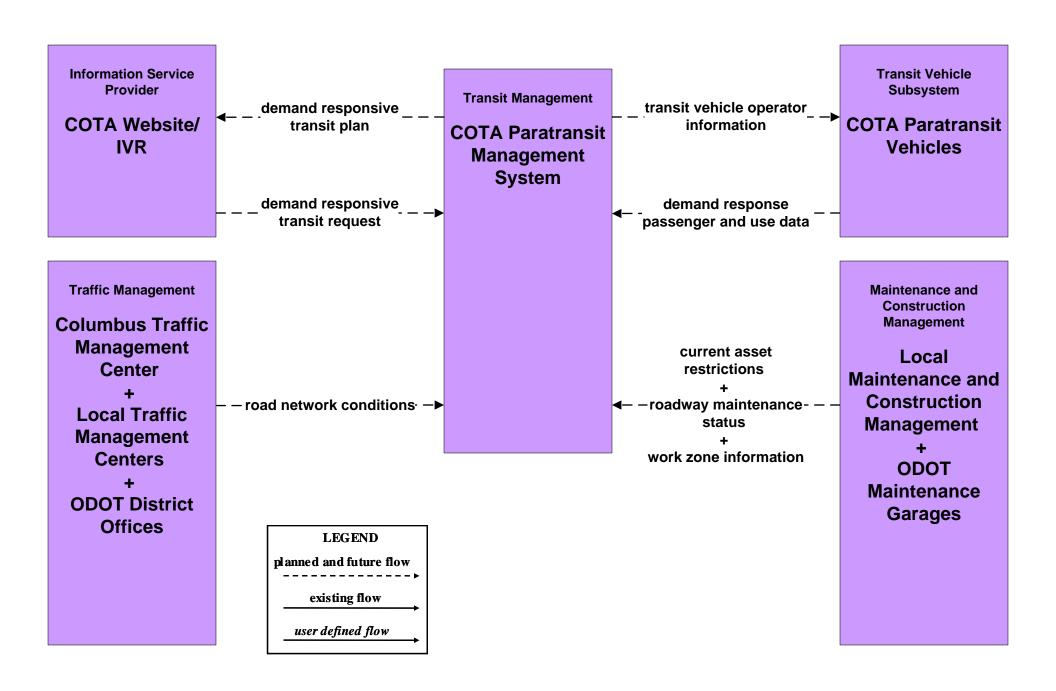
APTS02 - Transit Fixed-Route Operations COTA



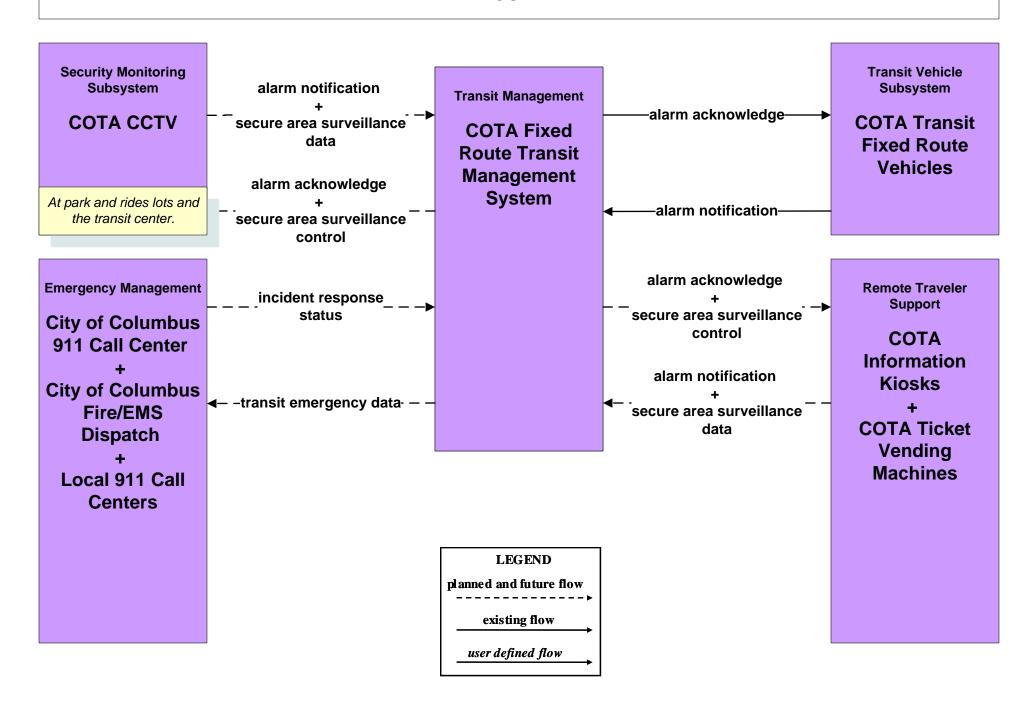
APTS02 - Transit Fixed-Route Operations School Districts



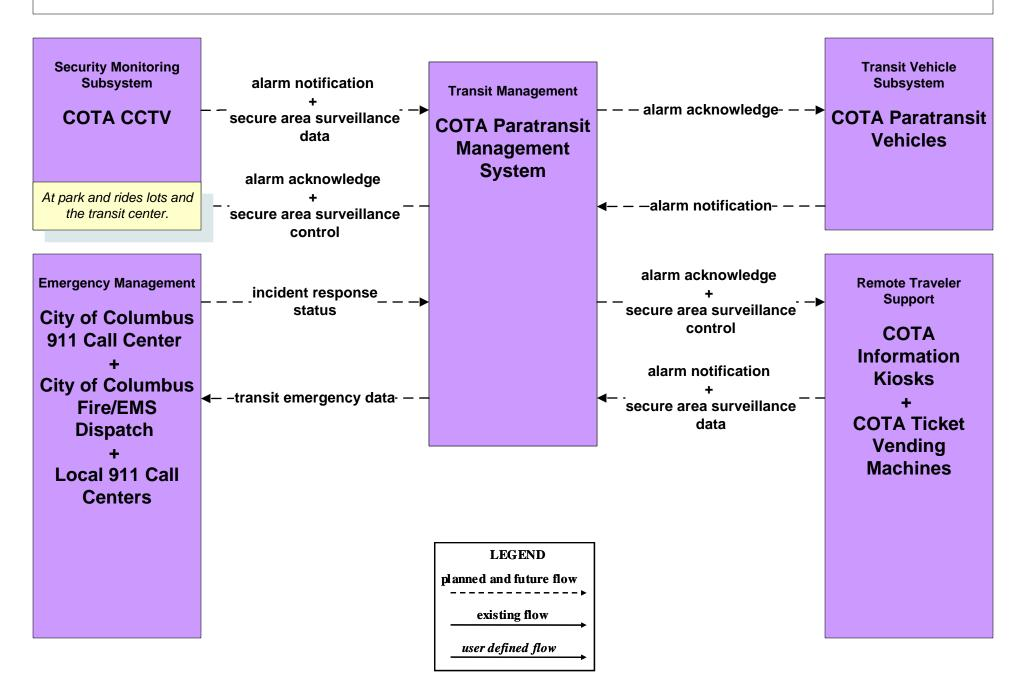
APTS03 - Demand Response COTA



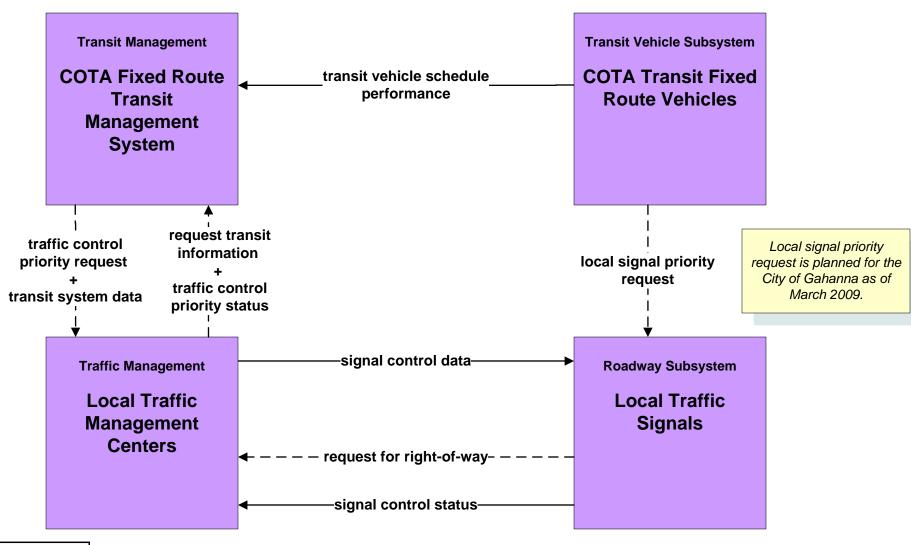
APTS05 - Transit Security COTA

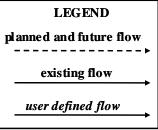


APTS05 - Transit Security COTA – Demand Responsive

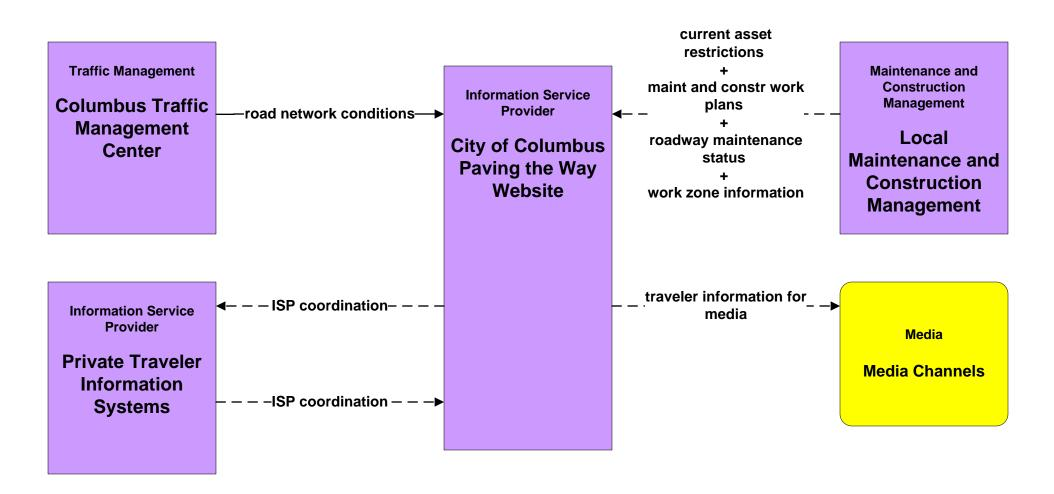


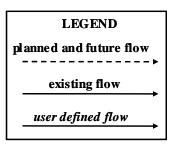
APTS09 – Transit Signal Priority COTA / Local Counties and Municipalities



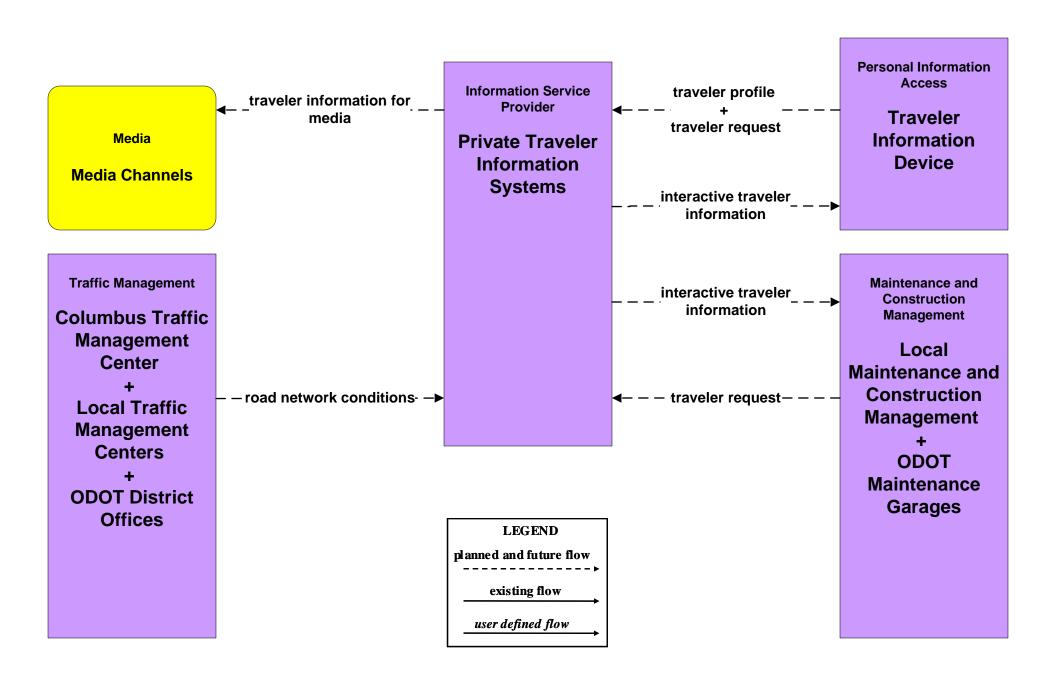


ATIS01 - Broadcast Traveler Information City of Columbus





ATIS02 - Interactive Traveler Information Private Traveler Information Systems



CVO10 - HAZMAT PUCO

