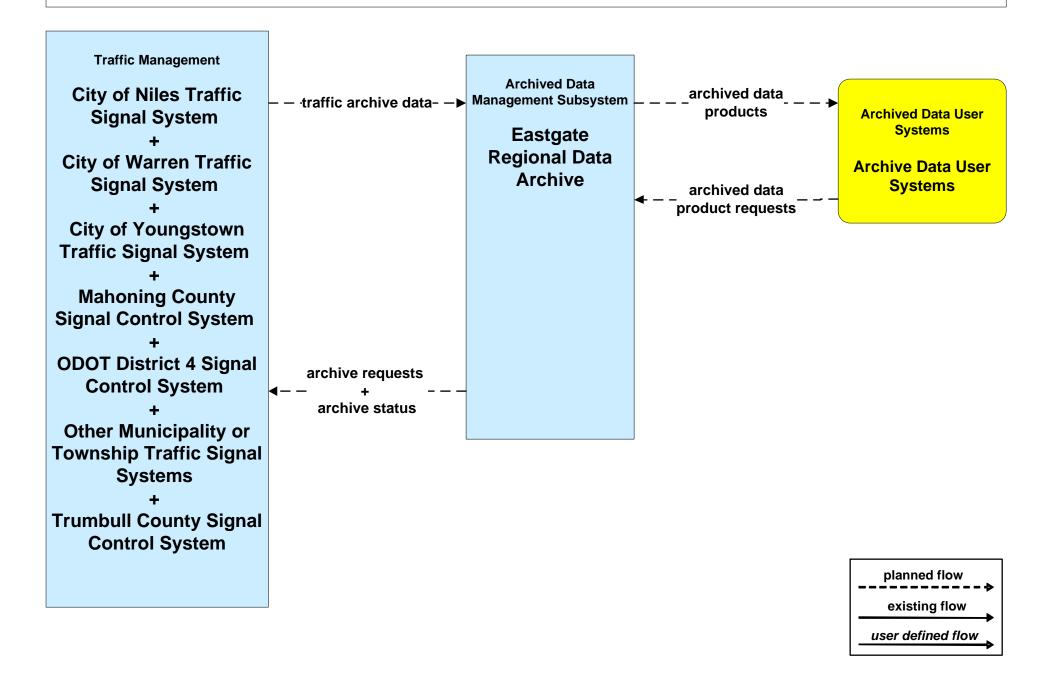
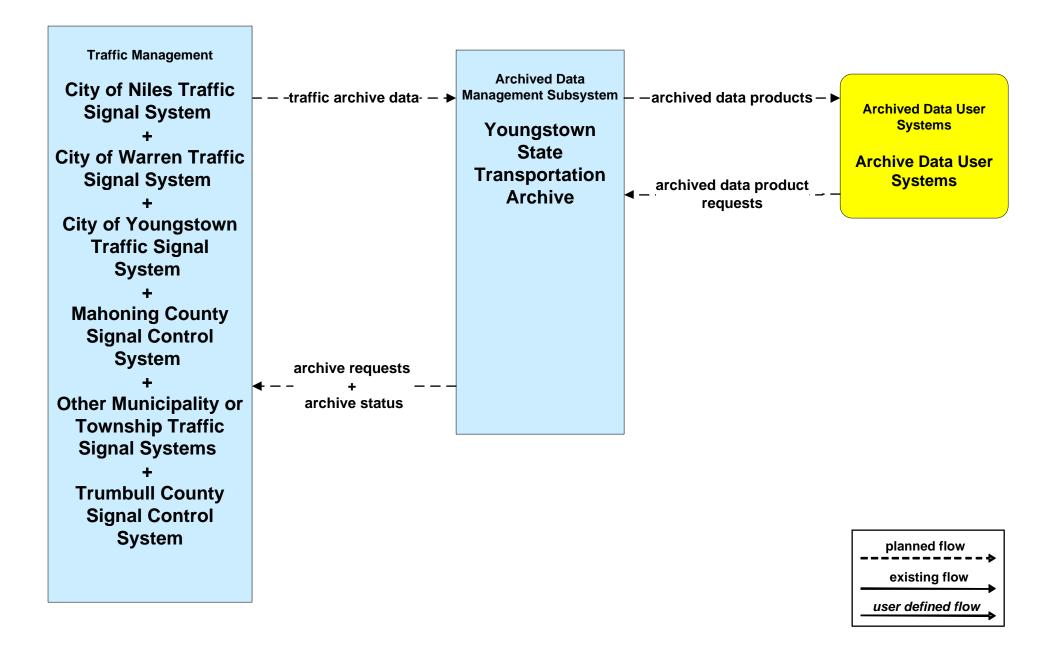
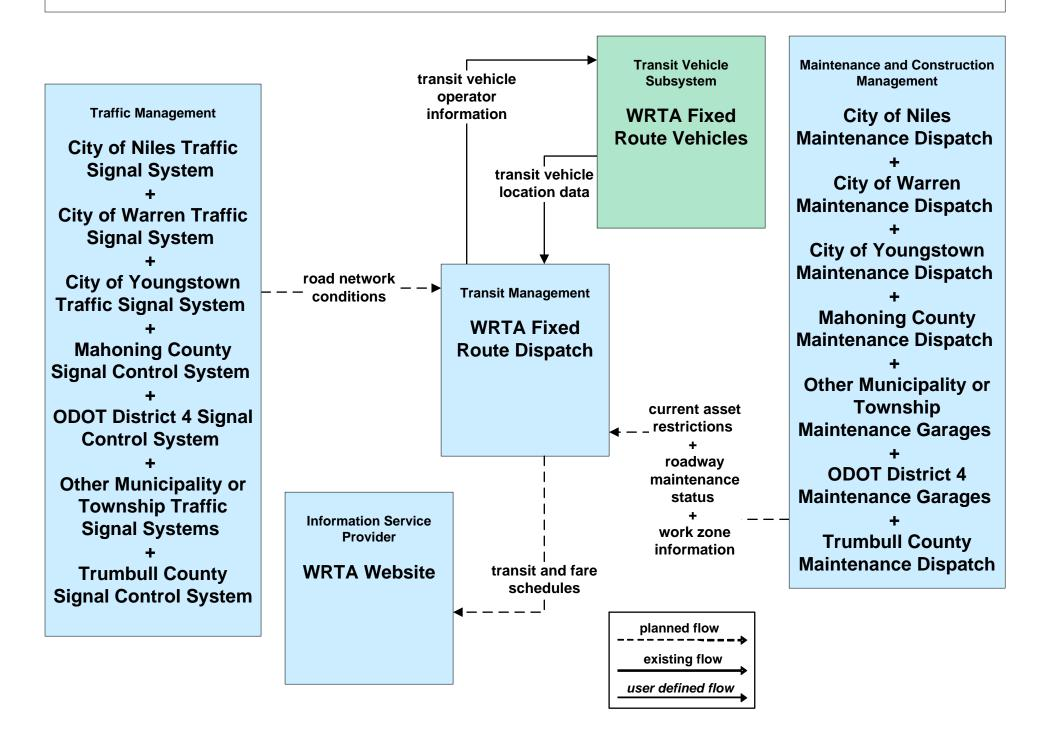
AD1 - ITS Data Mart Eastgate Regional Data Archive



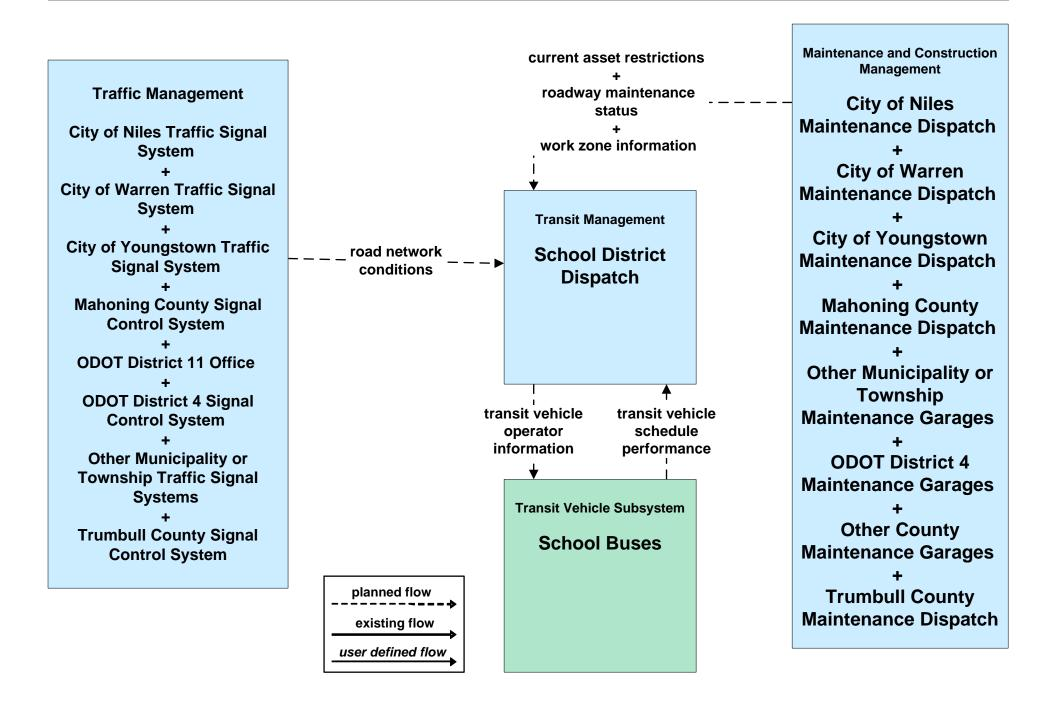
AD1 - ITS Data Mart Youngstown State Univ Transportation Archive



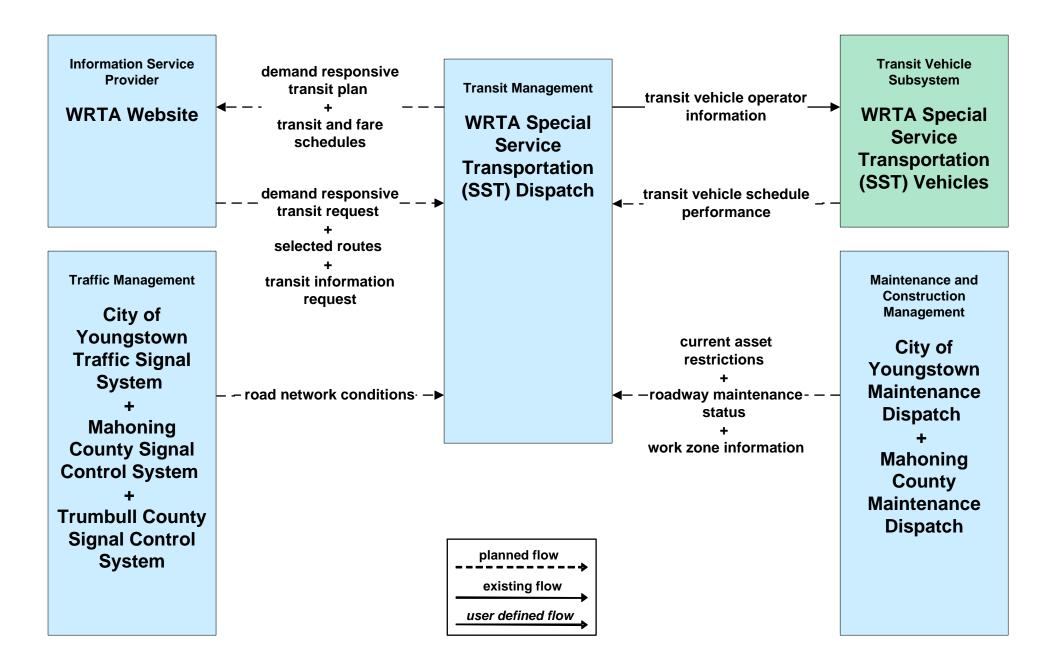
APTS02 - Transit Fixed-Route Operations WRTA

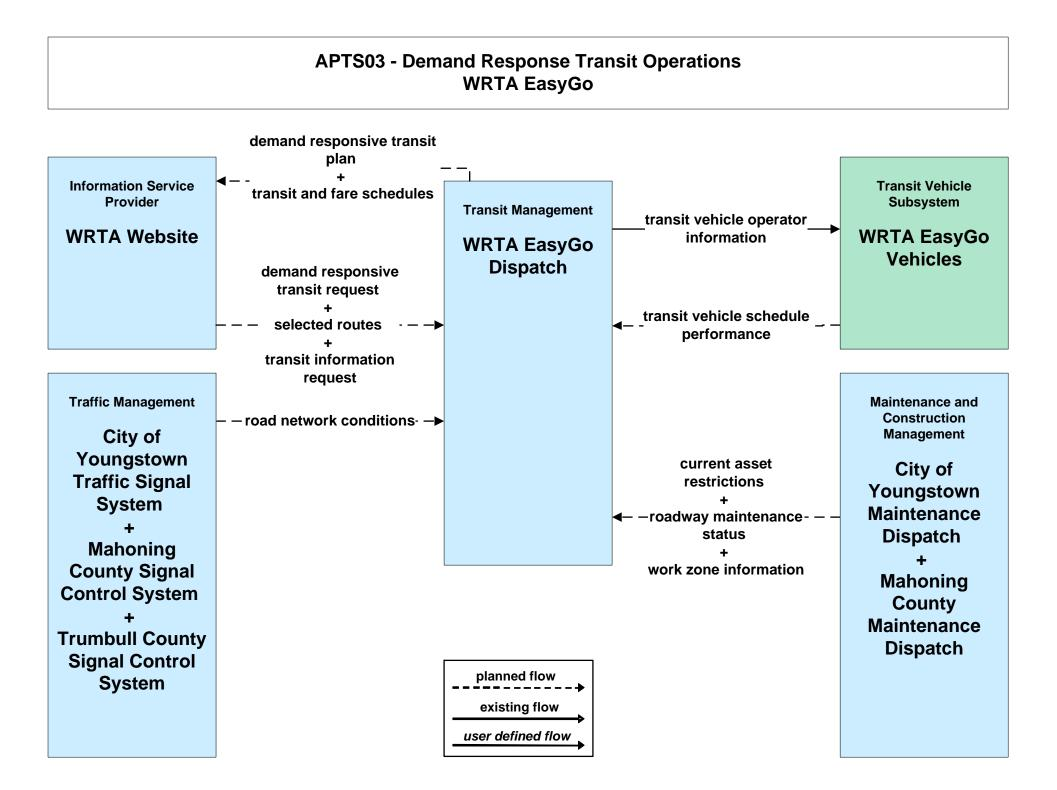


APTS02 - Transit Fixed-Route Operations School Districts

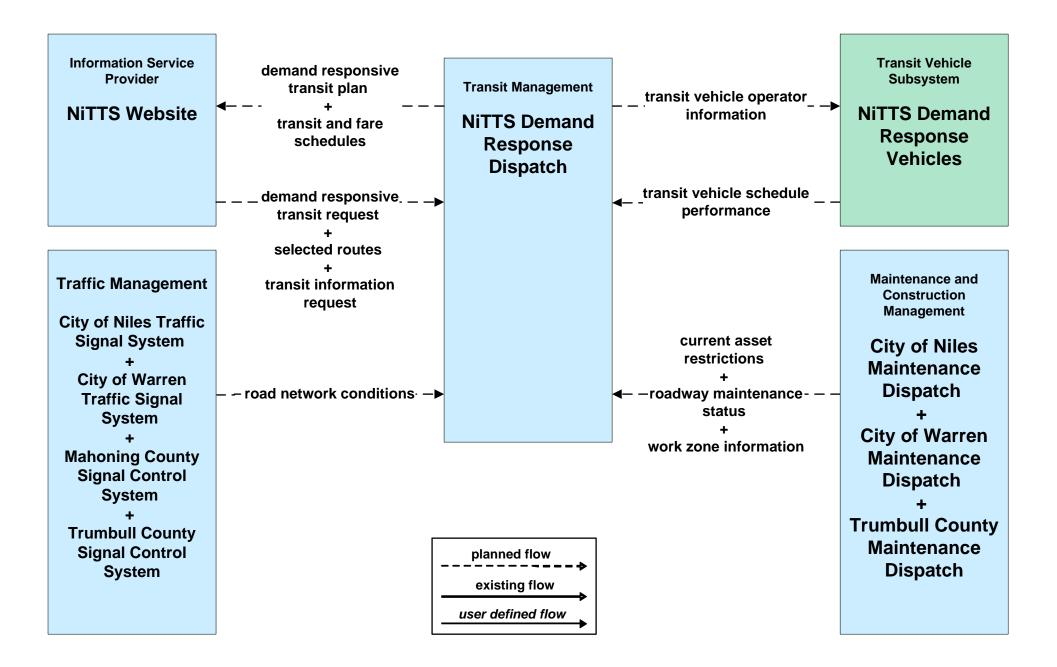


APTS03 - Demand Response Transit Operations WRTA

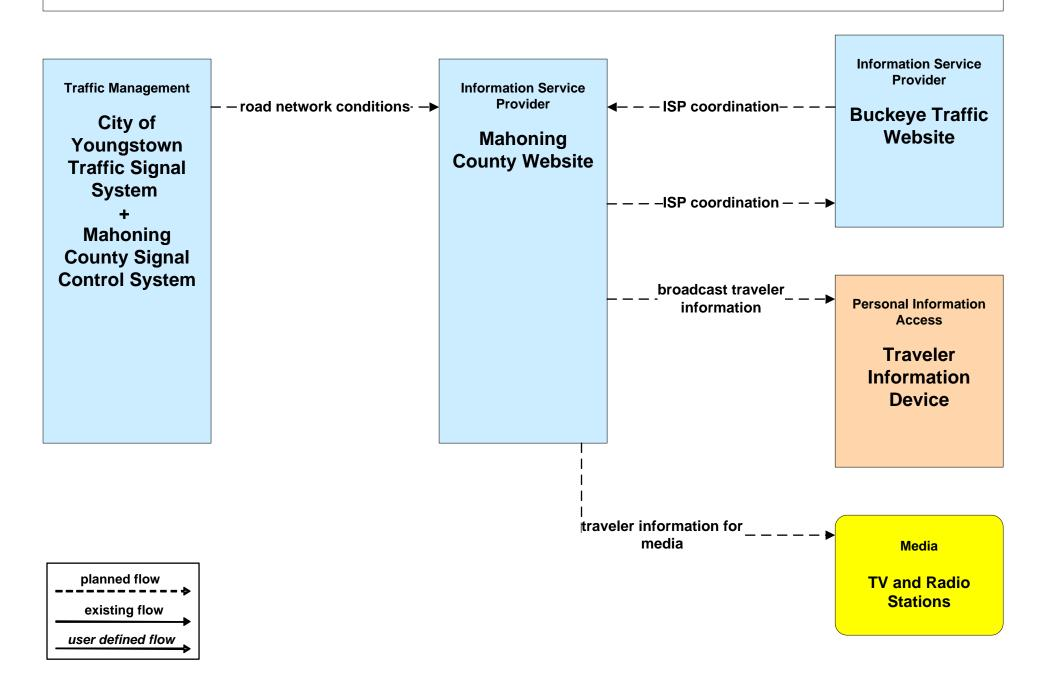




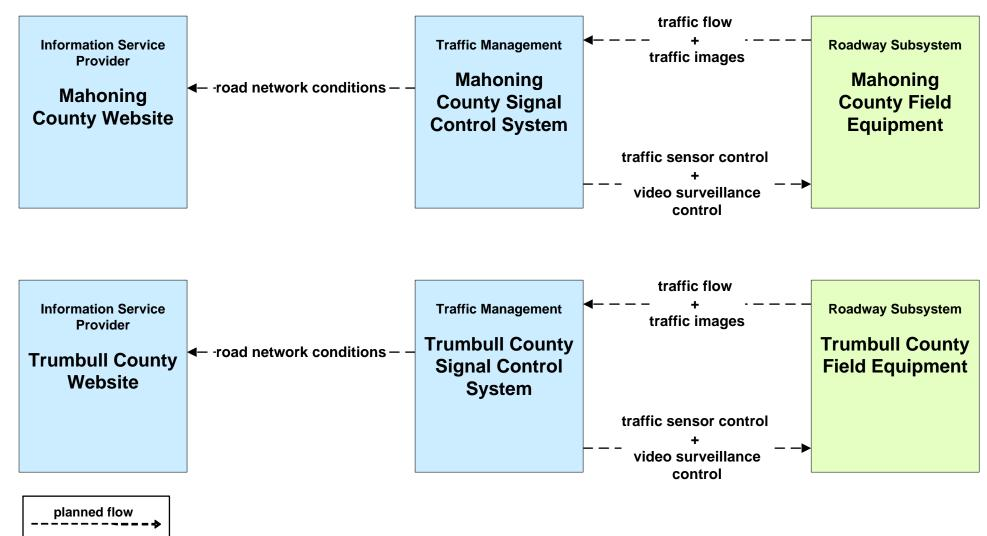
APTS03 - Demand Response Transit Operations NiTTS



ATIS01 - Broadcast Traveler Information Mahoning County Website



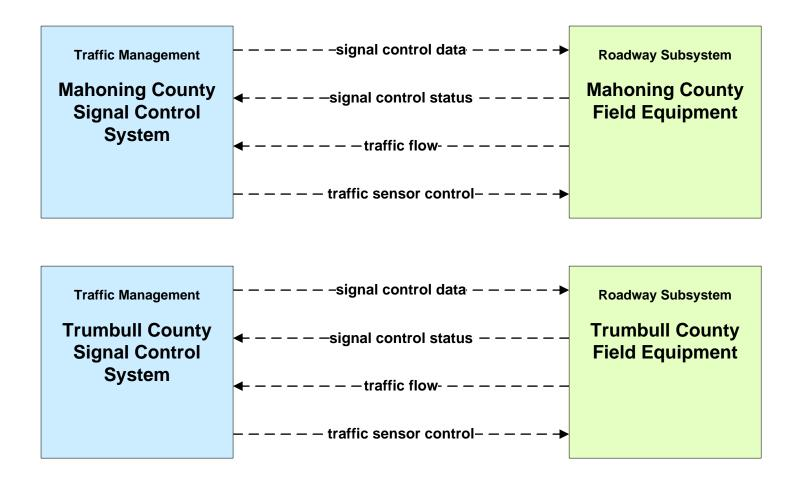
ATMS01 - Network Surveillance County Signal Systems



existing flow

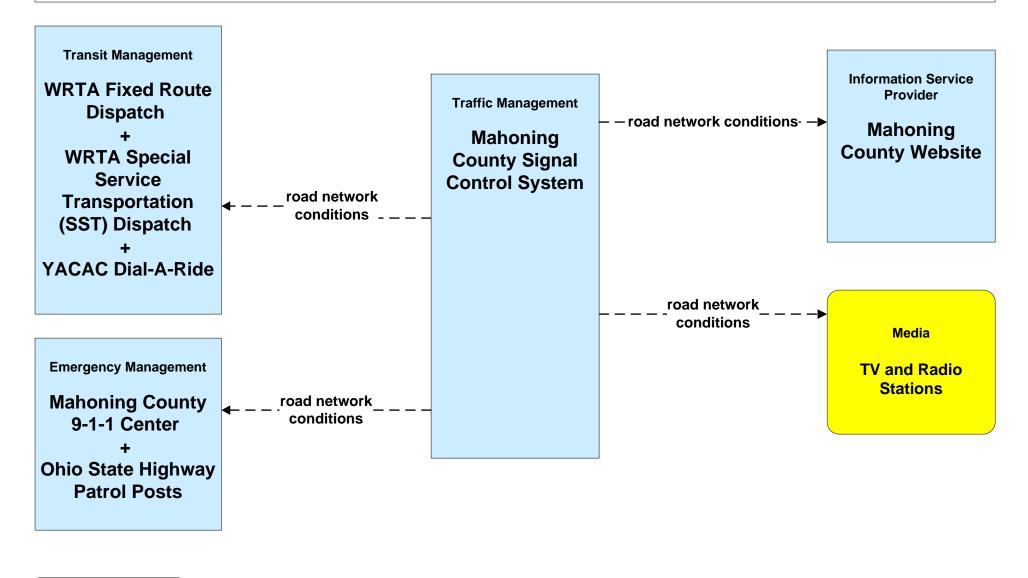
user defined flow

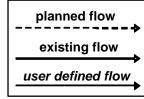
ATMS03 - Surface Street Control County Signal Control Systems



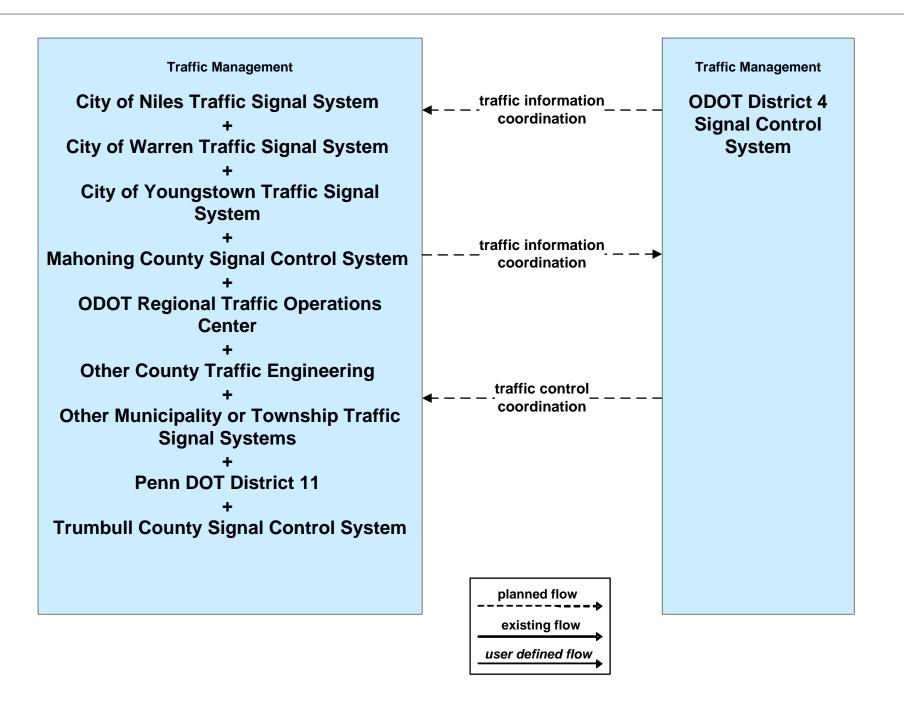
planned flow existing flow user defined flow

ATMS06 - Traffic Information Dissemination Mahoning County





ATMS07 - Regional Traffic Control ODOT District 4

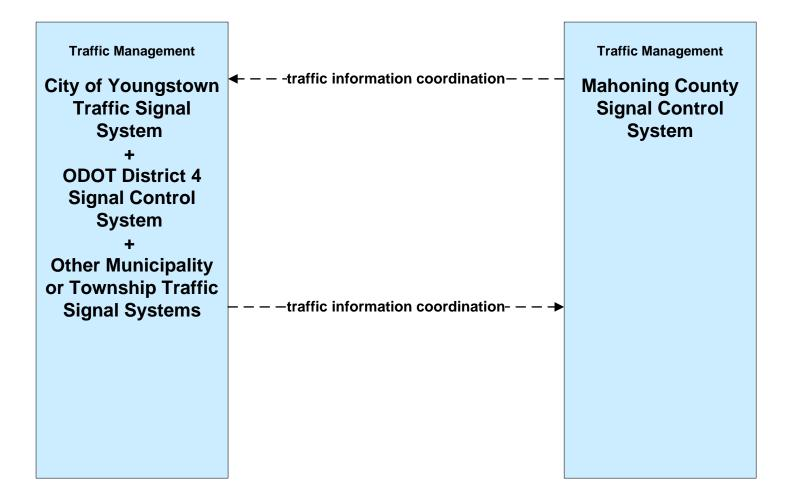


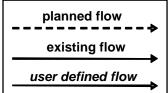
ATMS07 - Regional Traffic Control City of Youngstown

Traffic Management	← – – -traffic information coordination – – –	Traffic Management	
Mahoning County		City of Youngstown	
Signal Control		Traffic Signal	
System		System	
+			
ODOT District 4			
Signal Control			
System			
+			
Other Municipality	$-$ – – –traffic information coordination- – – \rightarrow		
or Township Traffic			
Signal Systems			

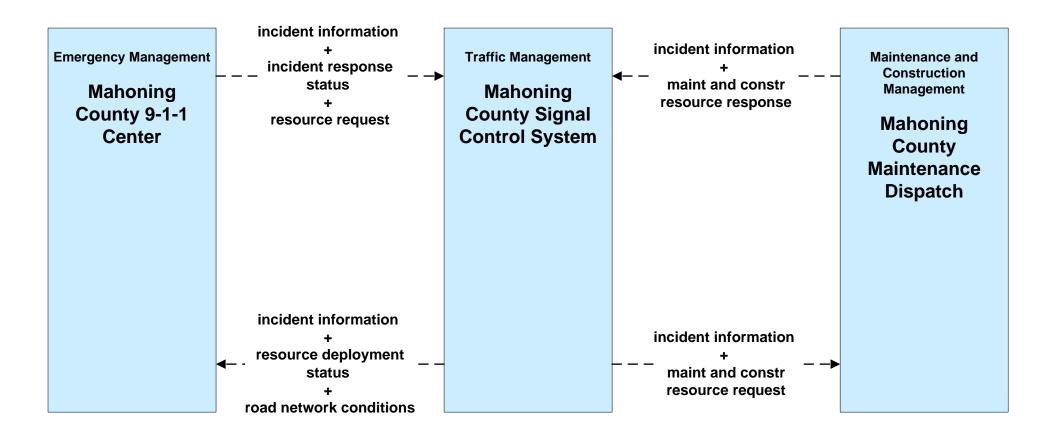
planned flow existing flow user defined flow

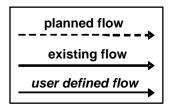
ATMS07 - Regional Traffic Control Mahoning County



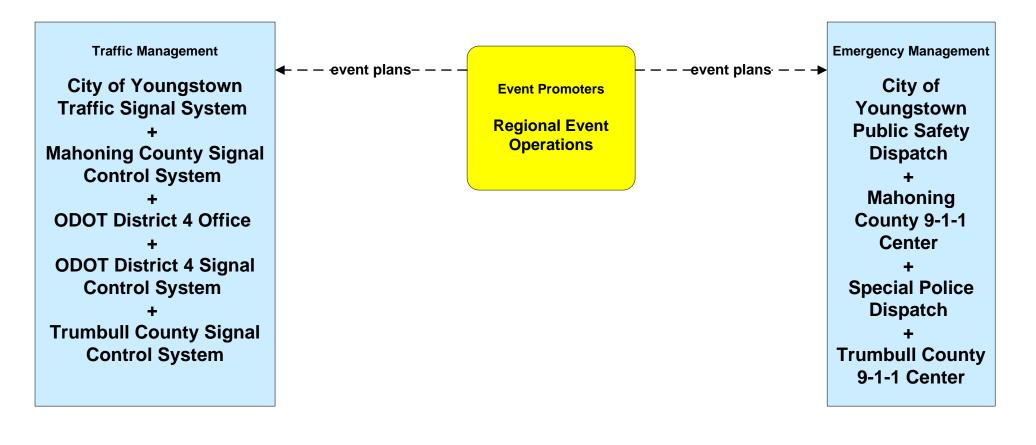


ATMS08 - Incident Management Mahoning County Traffic



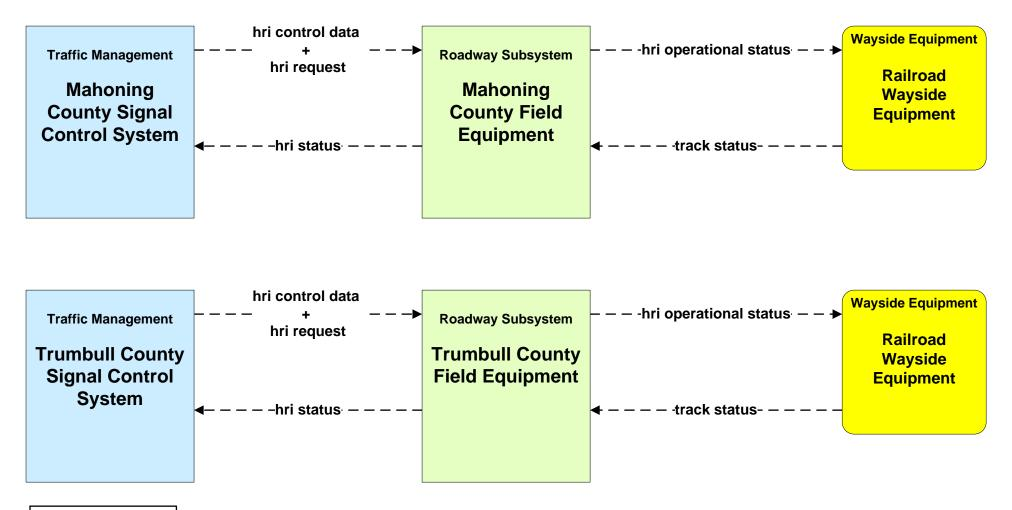


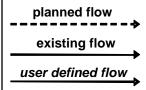
ATMS08 - Incident Management Event Promoter Interfaces



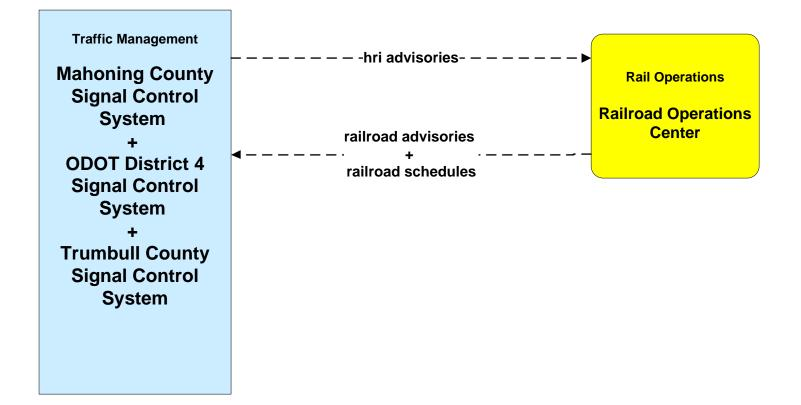
planned flow		
existing flow		
user defined flow		

ATMS13 - Standard Railroad Crossing Mahoning/ Trumbull Counties



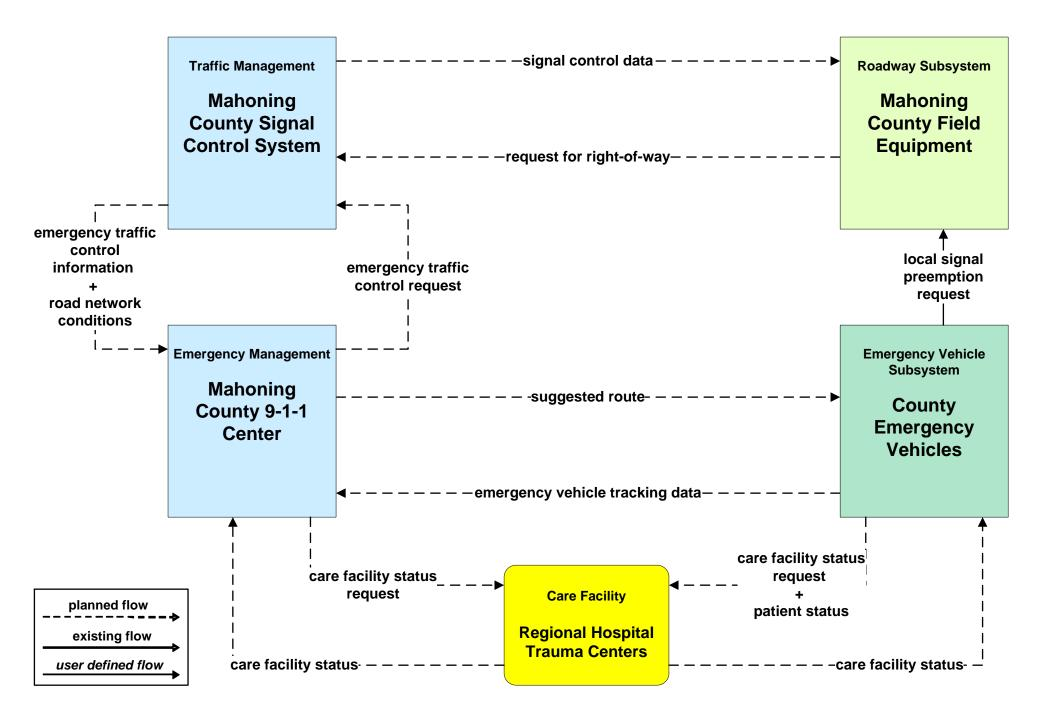


ATMS15 - Railroad Operations Coordination TMCs to Rail Operators

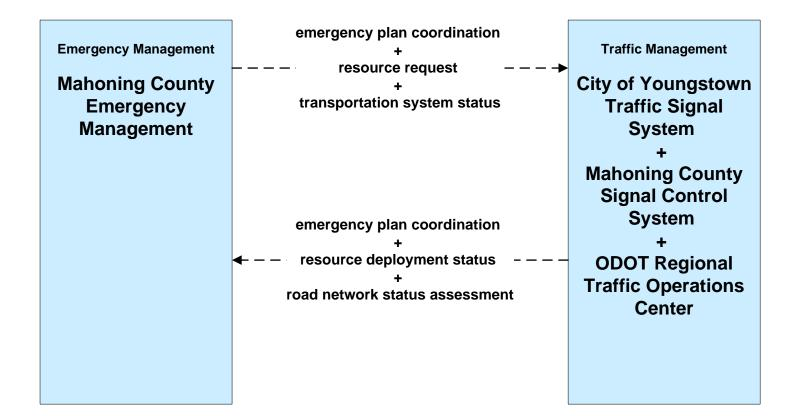


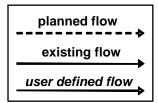
planned flow existing flow user defined flow

EM02 - Emergency Routing Mahoning County

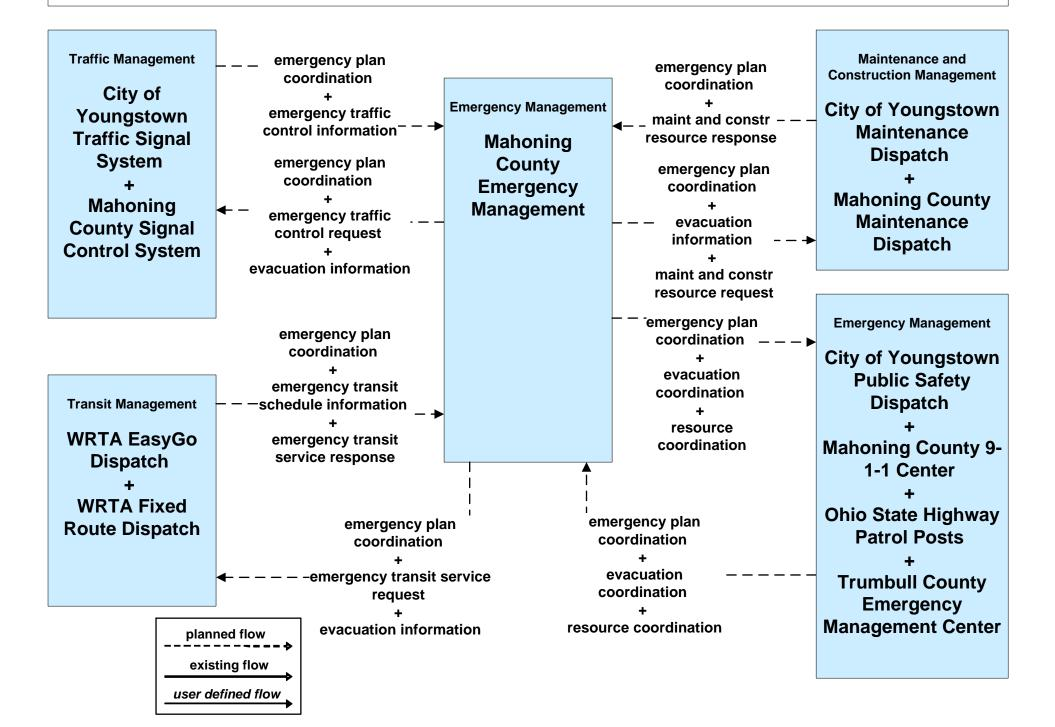


EM08 - Disaster Response and Recovery Mahoning County EOC (2 of 2)

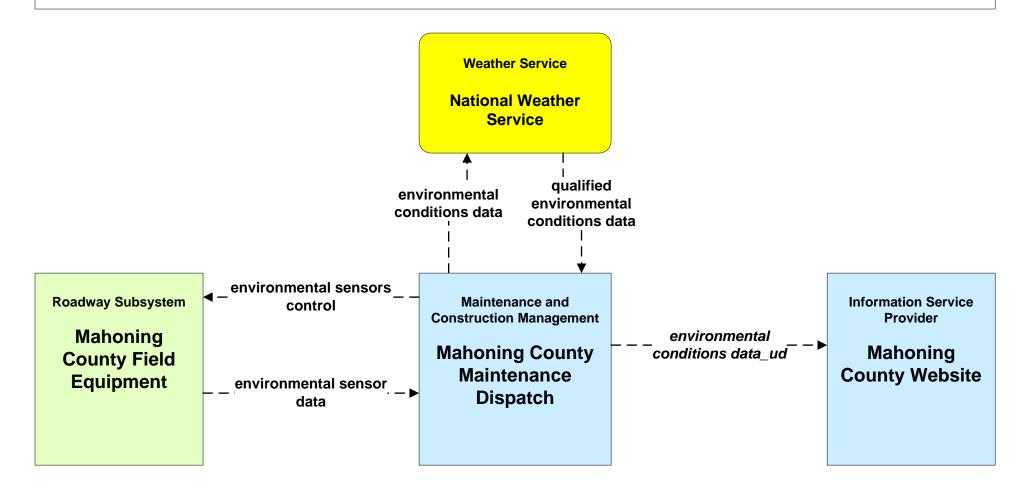


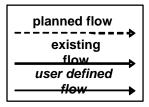


EM09 - Evacuation and Reentry Management Mahoning County EOC

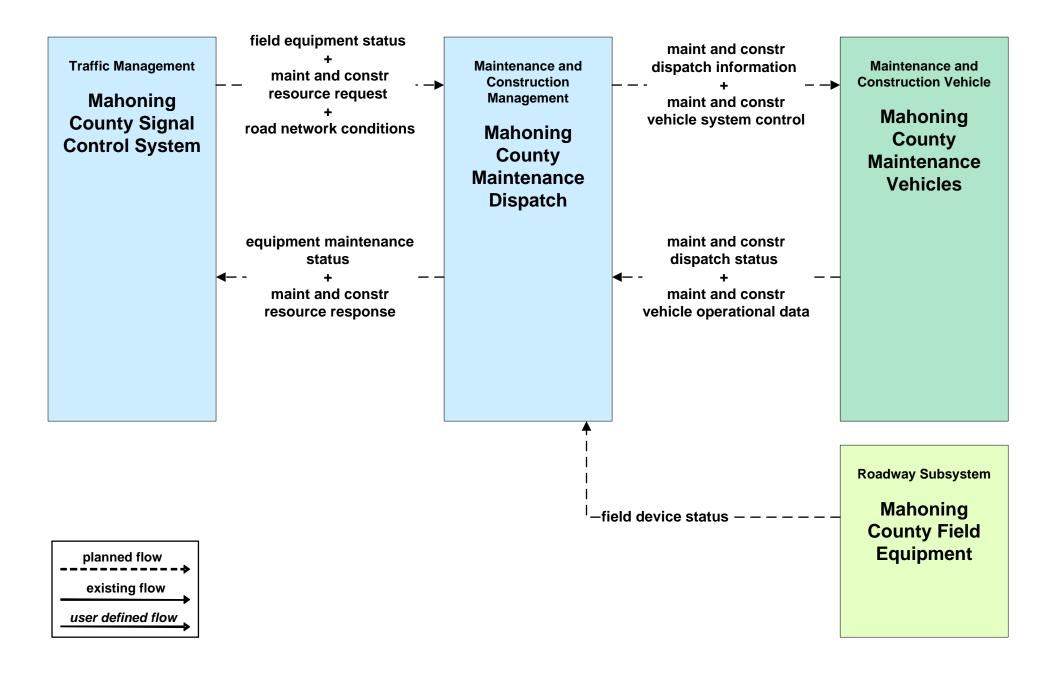


MC03 - Road Weather Data Collection Mahoning County

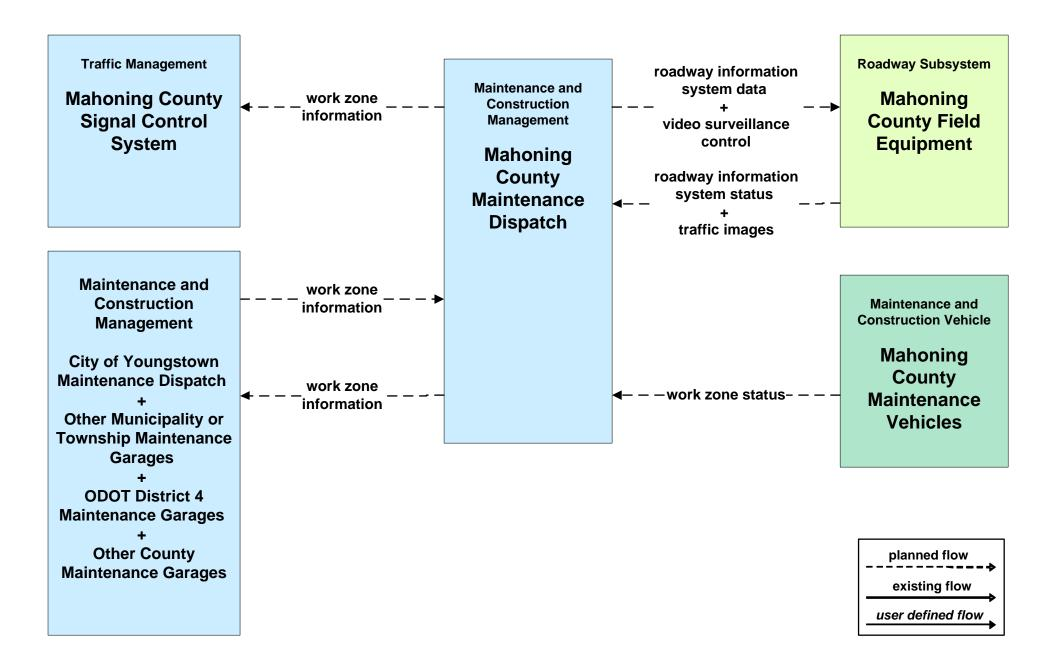




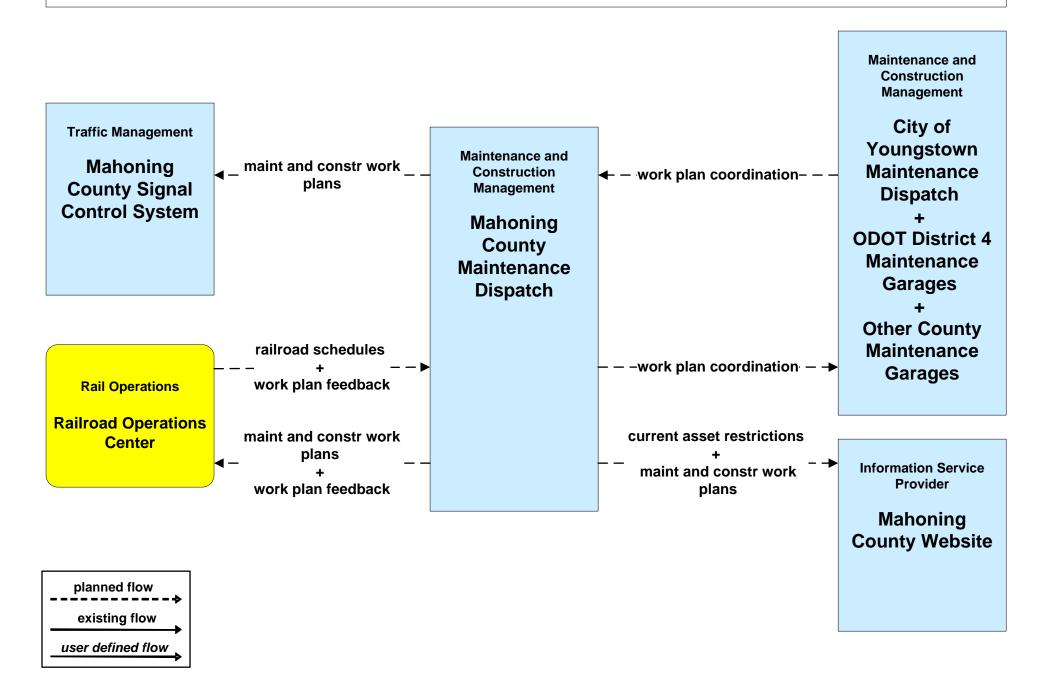
MC07 - Roadway Maintenance and Construction Mahoning County



MC08 - Workzone Management Mahoning County



MC10 - Maintenance and Construction Activity Coordination Mahoning County



MC06 - Winter Maintenance Mahoning County Maintenance

