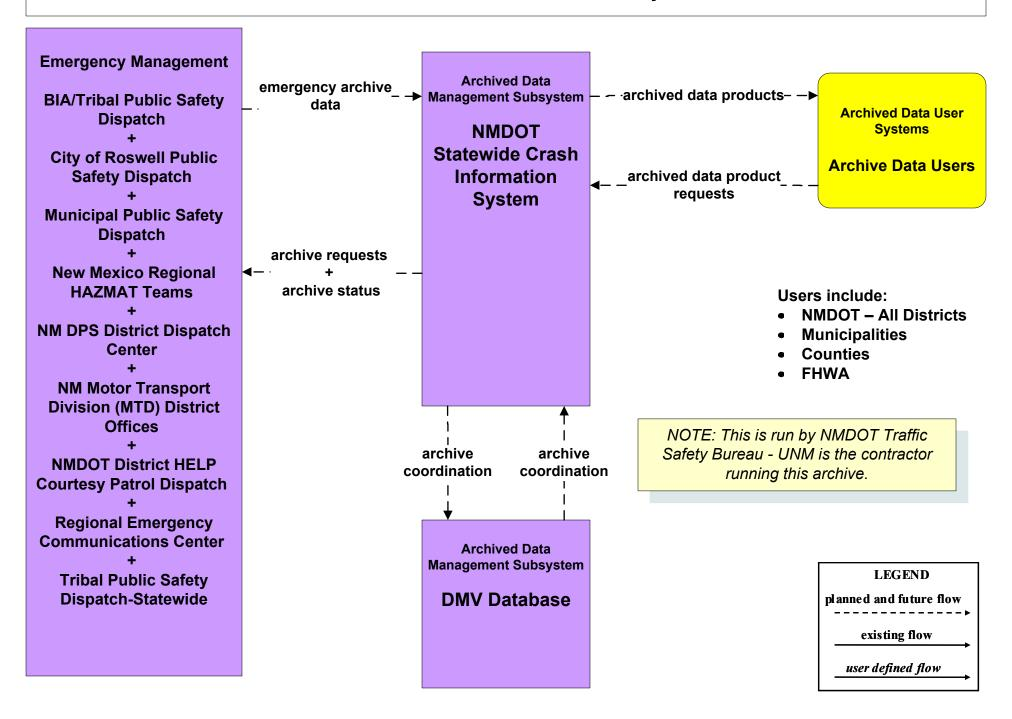
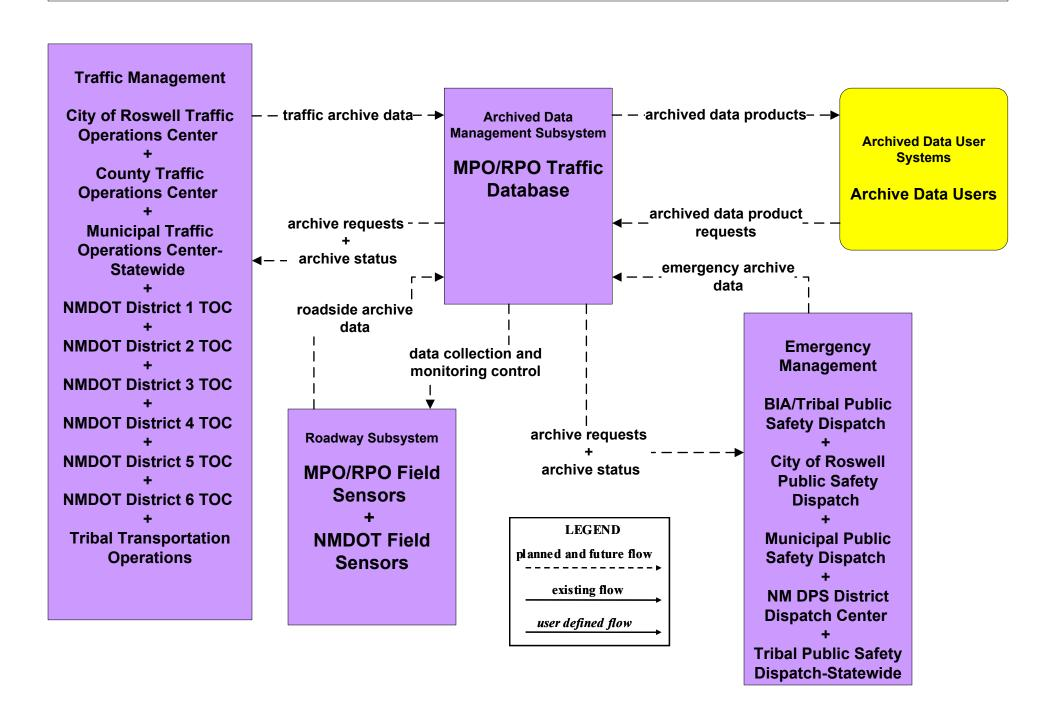
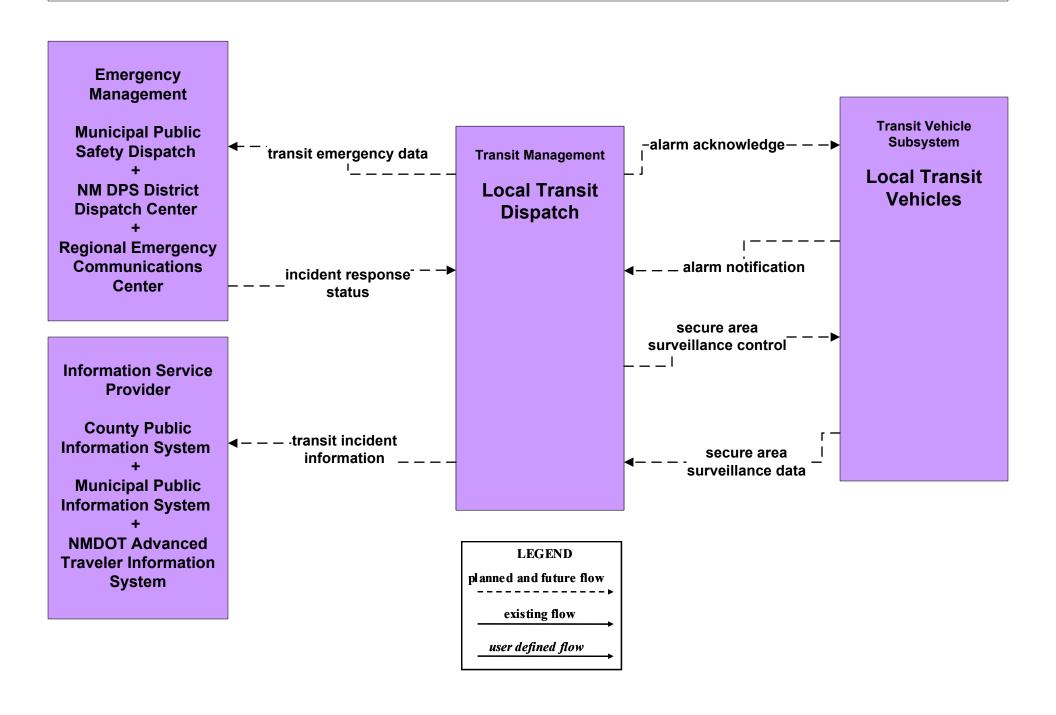
AD1 - ITS Data Mart NMDOT Statewide Crash Information System



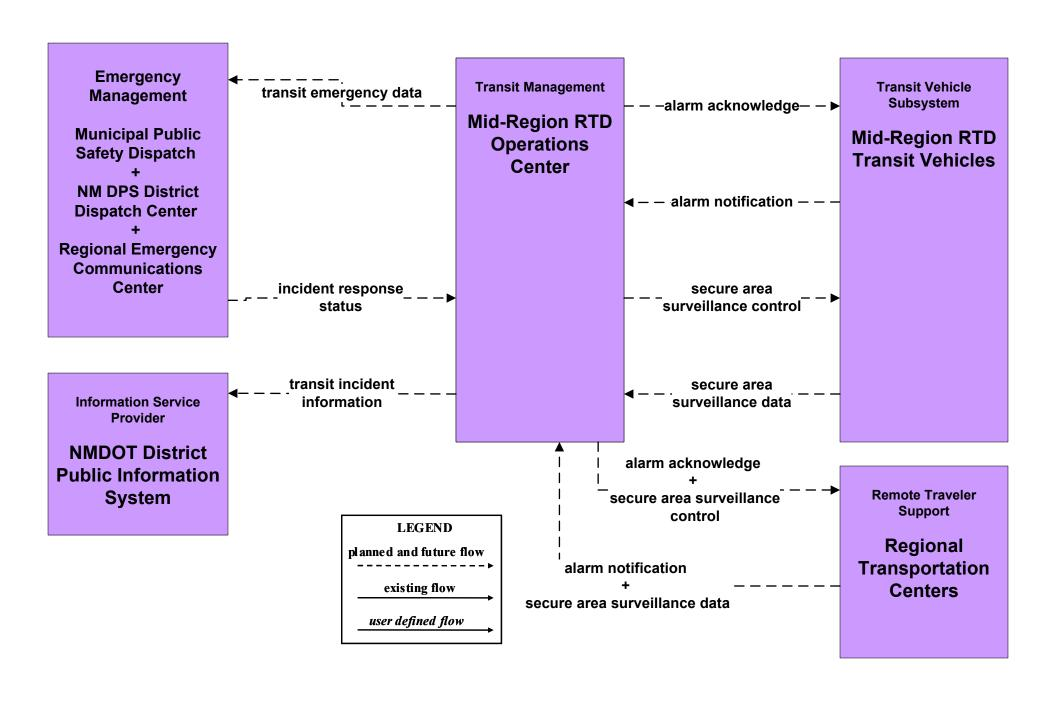
AD1 - ITS Data Mart MPO/RPO Traffic Database



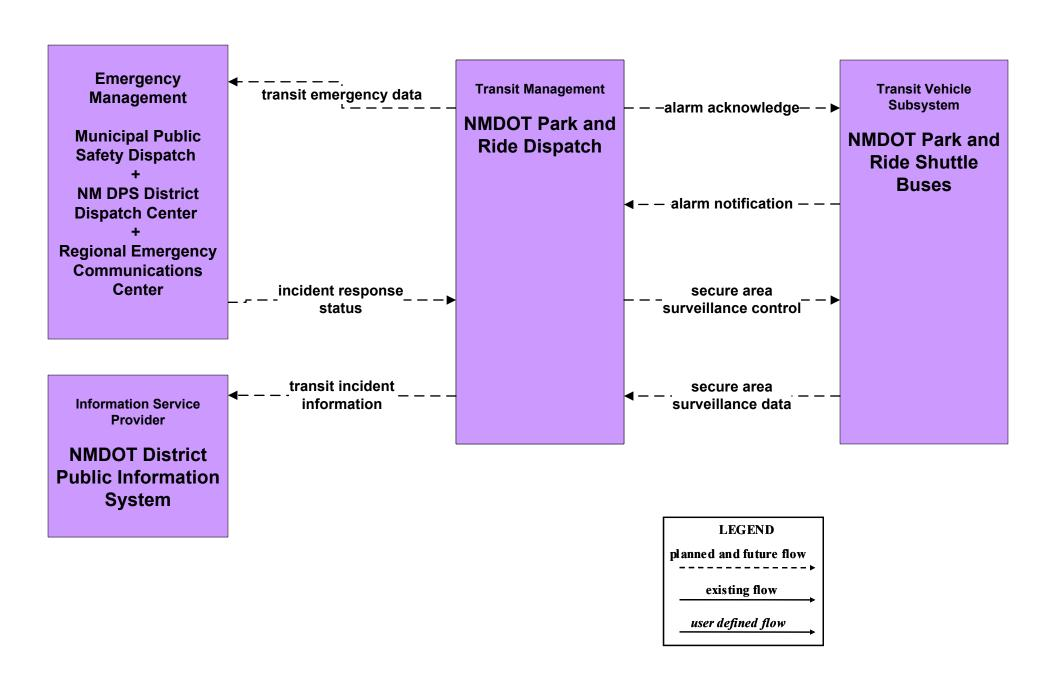
APTS5 - Transit Security Local Transit



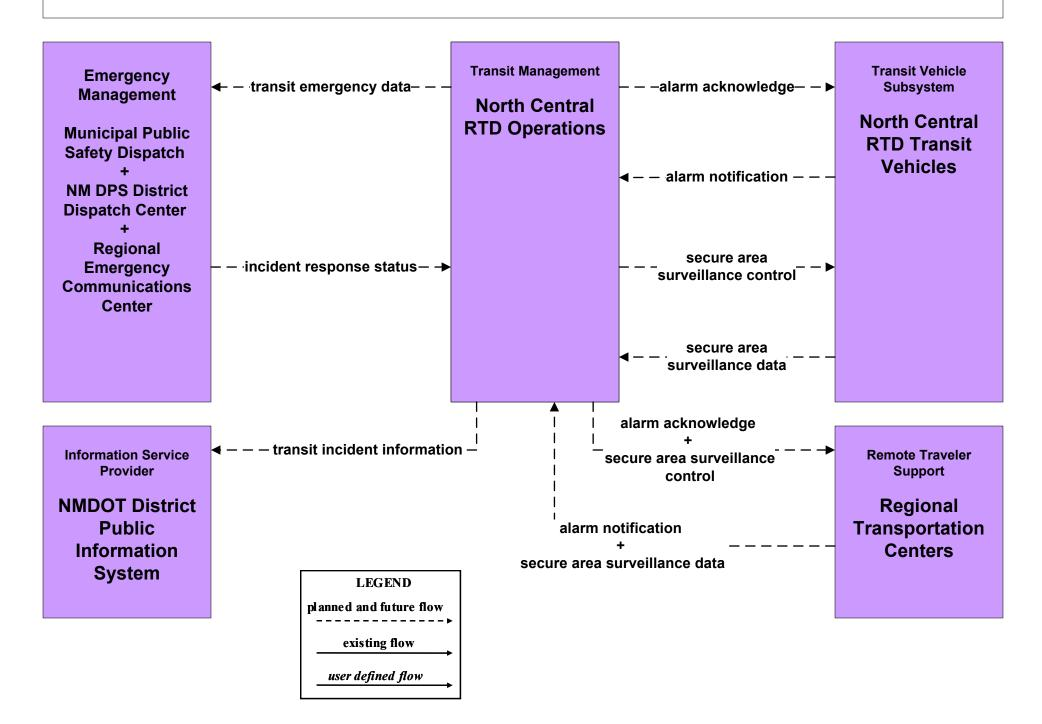
APTS5 - Transit Security MidRTD Operations



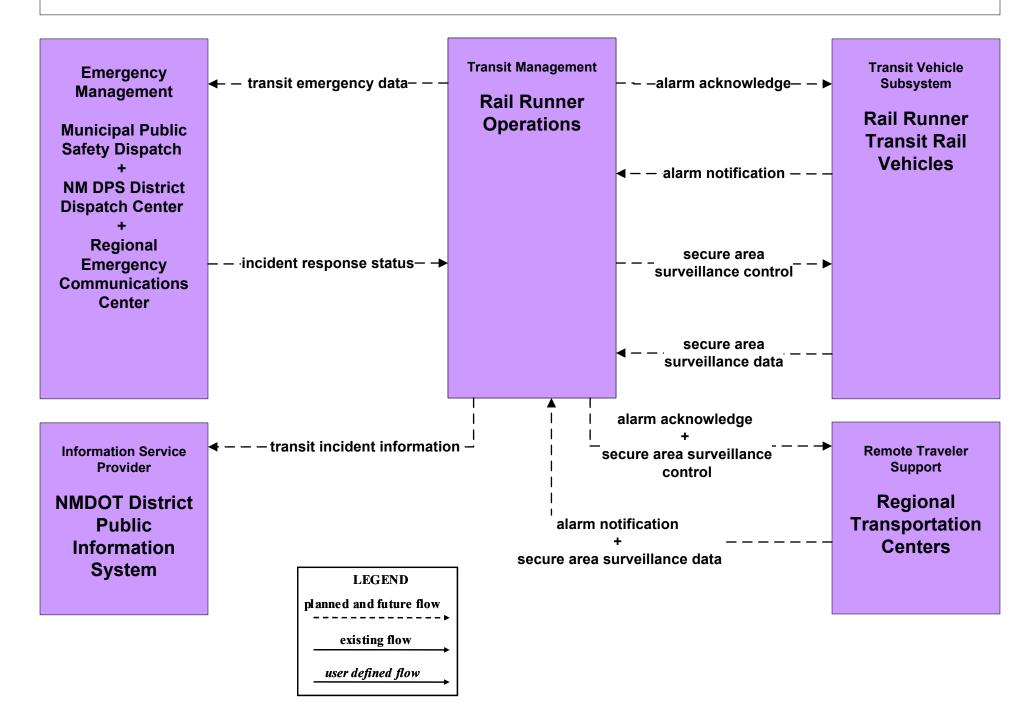
APTS5 - Transit Security NMDOT Park and Ride



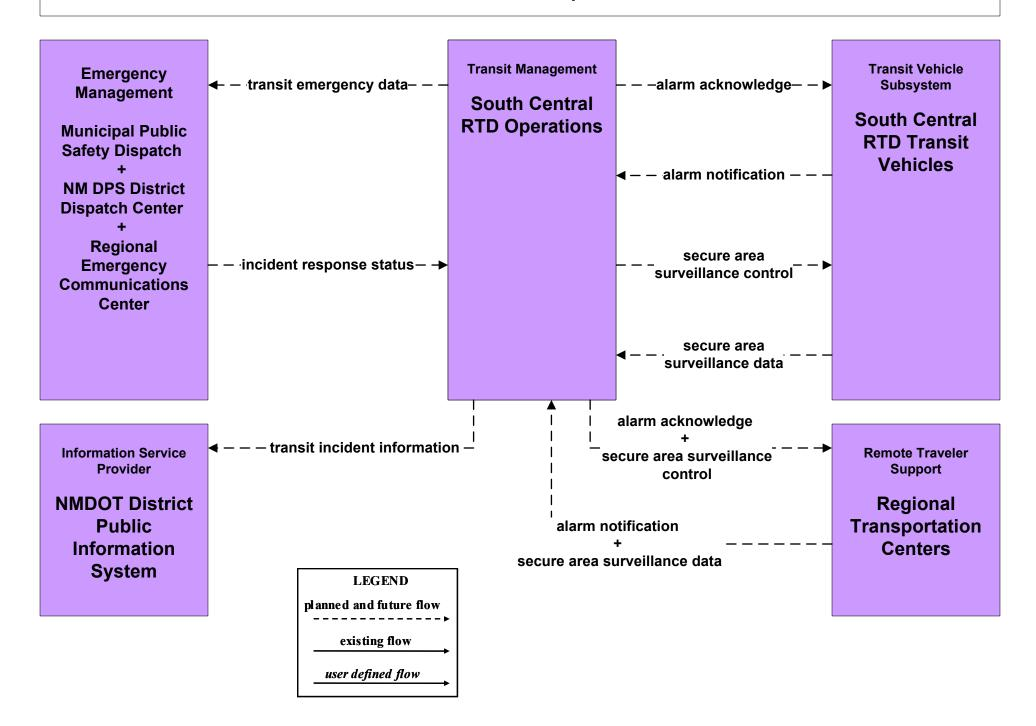
APTS5 - Transit Security North Central RTD



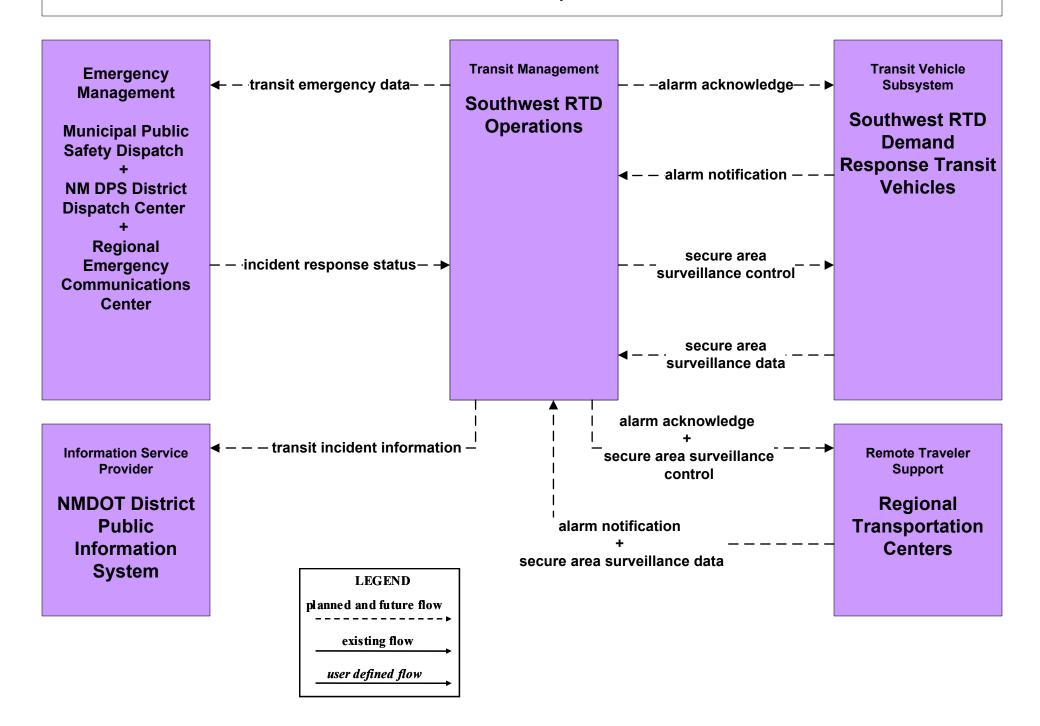
APTS5 - Transit Security Rail Runner Operations



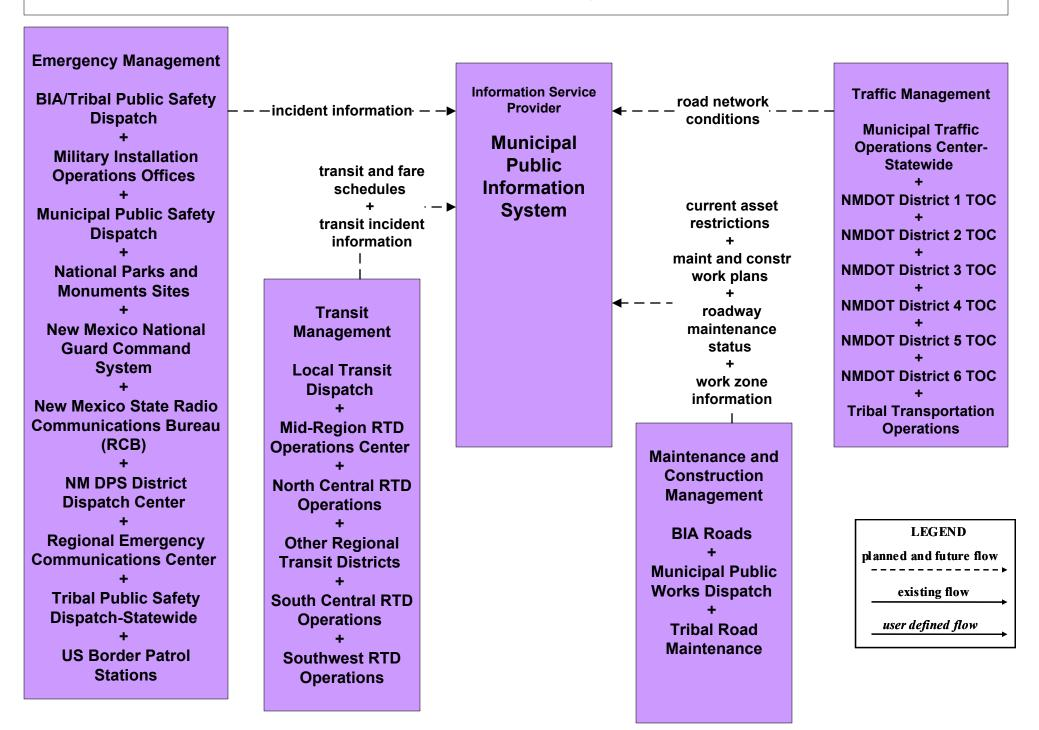
APTS5 - Transit Security South Central RTD Operations



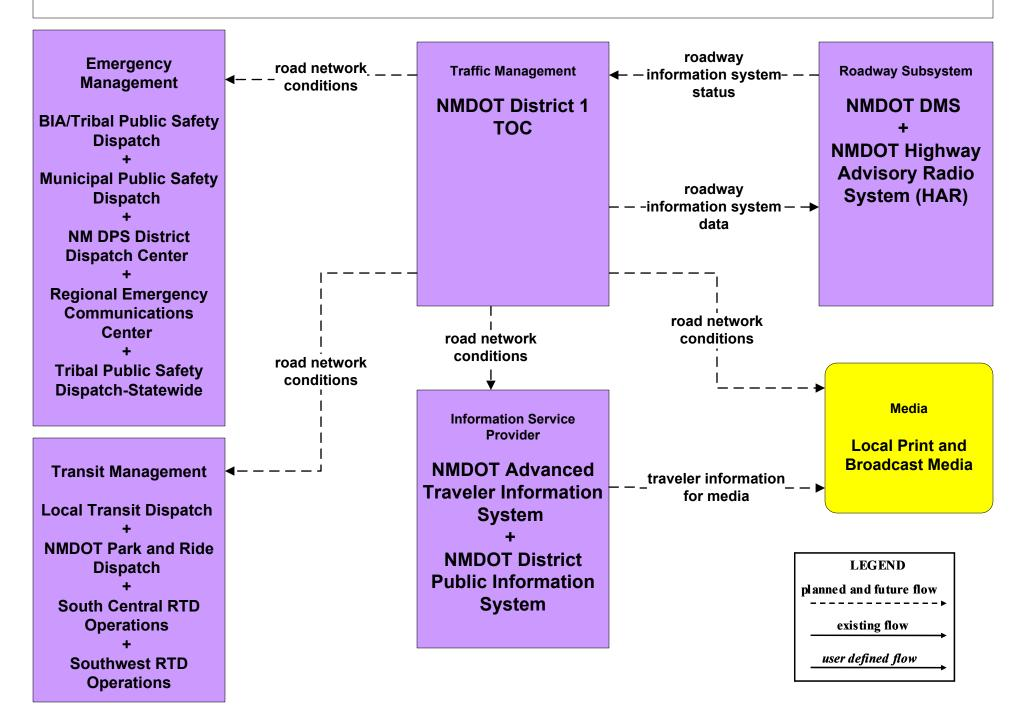
APTS5 - Transit Security Southwest RTD Operations



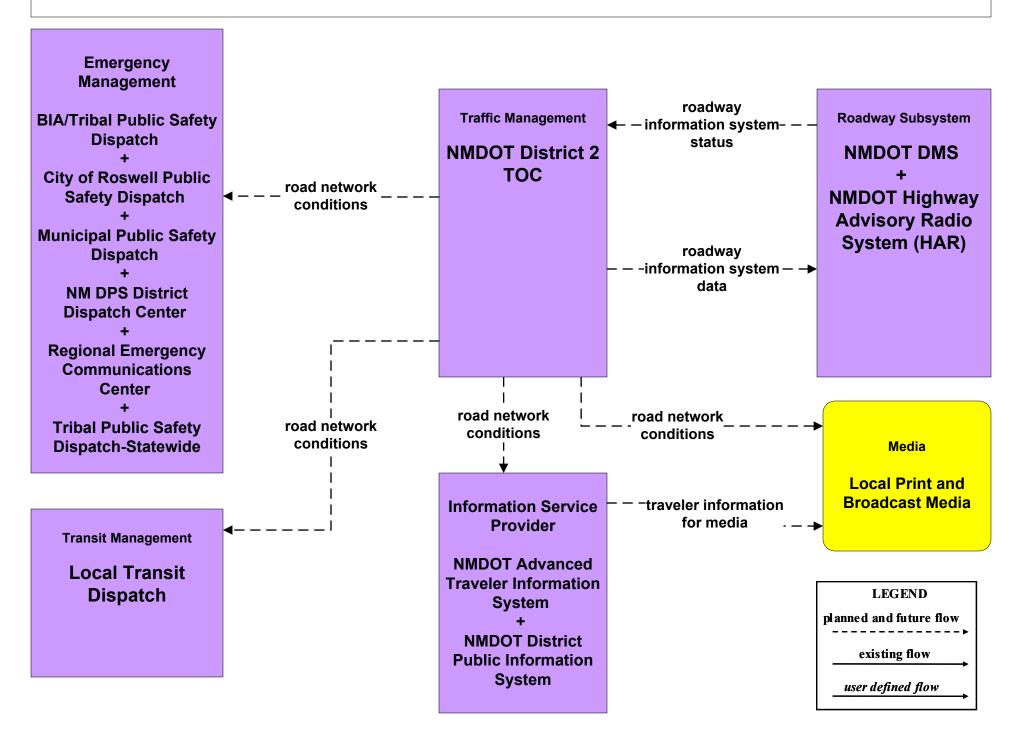
ATIS1 - Broadcast Traveler Information Municipal Public Information System (Inputs)



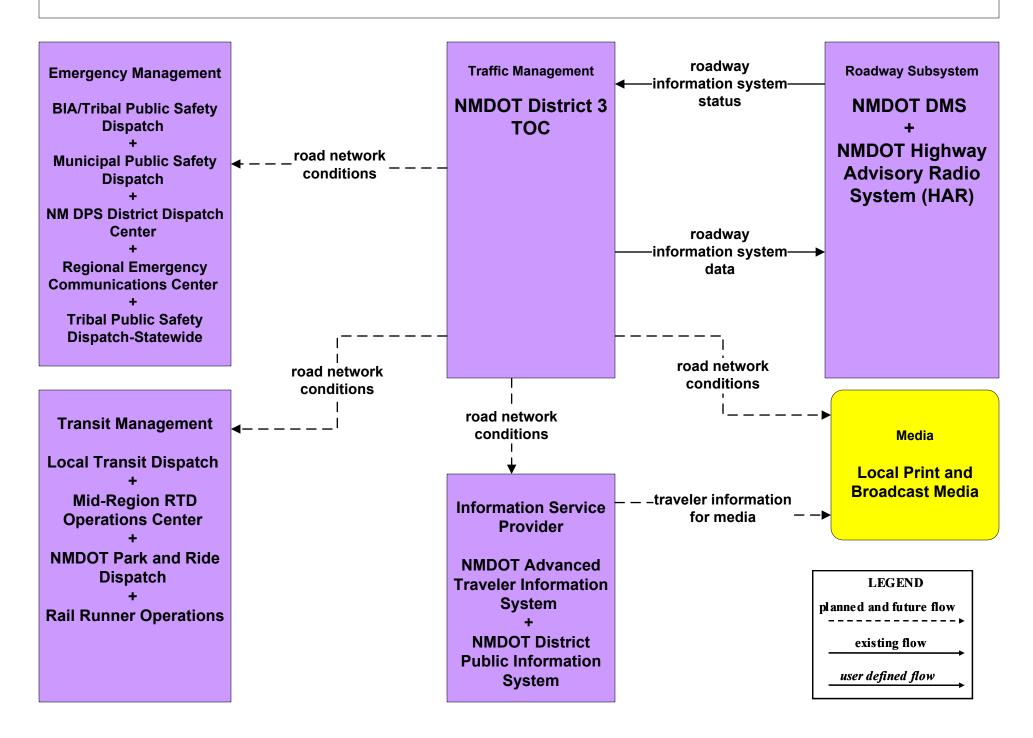
ATMS06 - Traffic Information Dissemination NMDOT District 1 TOC



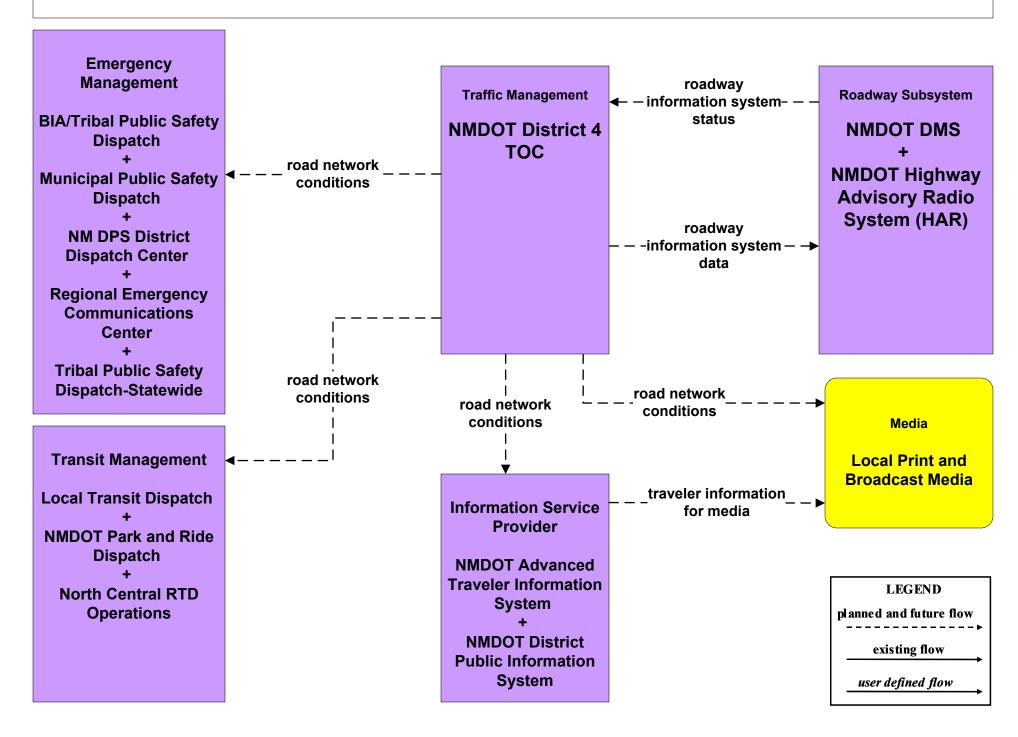
ATMS06 - Traffic Information Dissemination NMDOT District 2 TOC



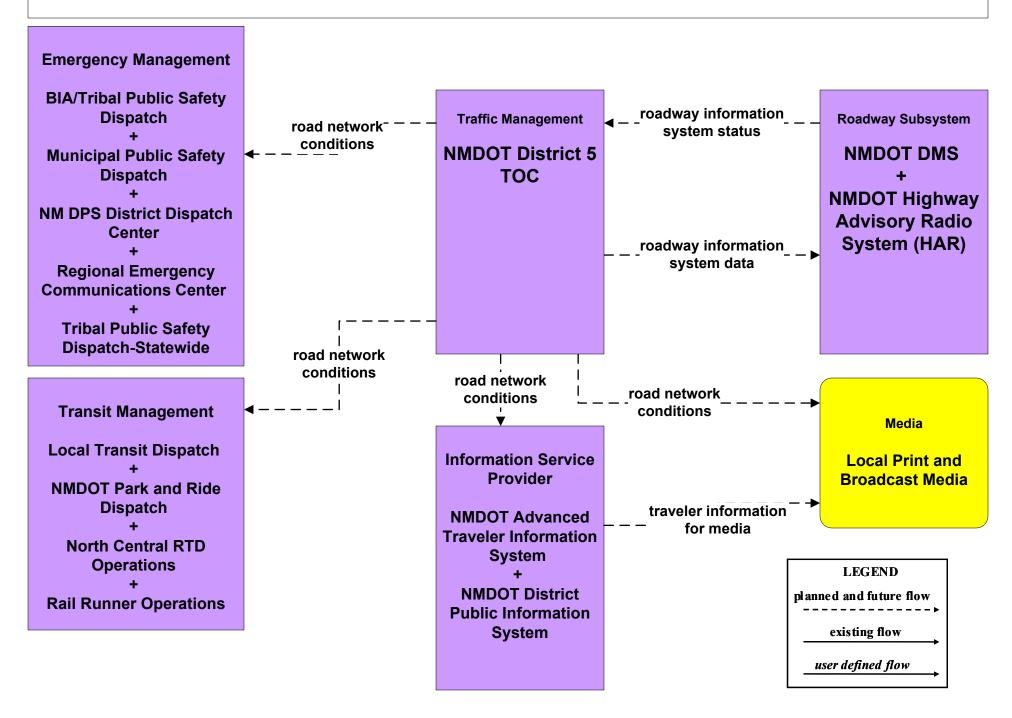
ATMS06 - Traffic Information Dissemination NMDOT District 3 TOC



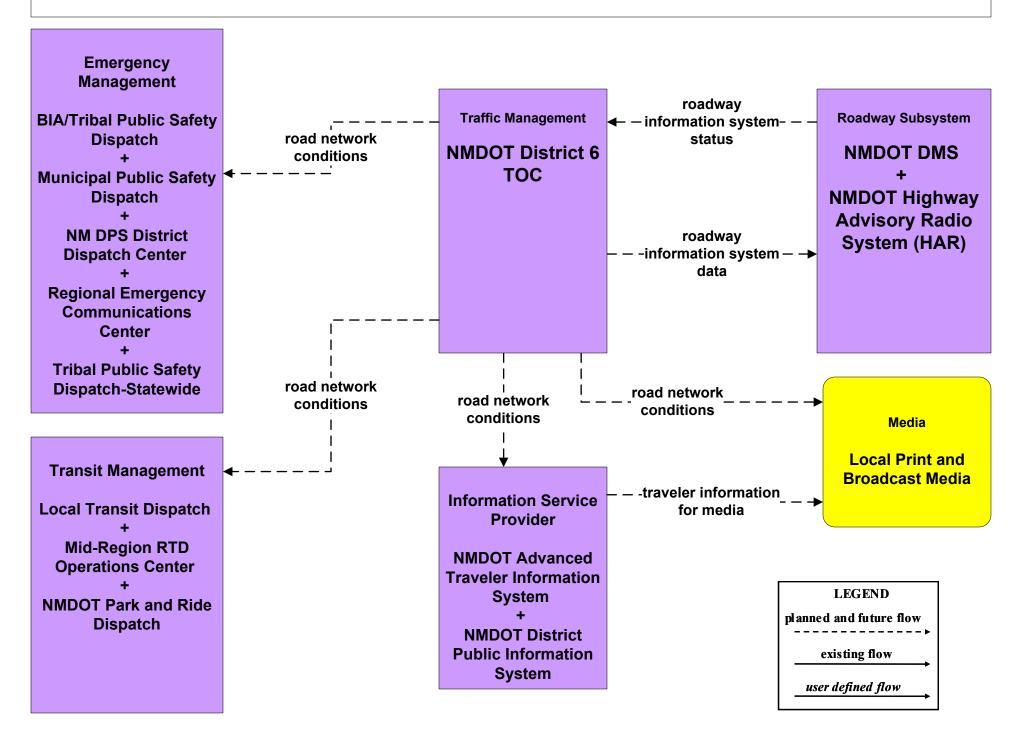
ATMS06 - Traffic Information Dissemination NMDOT District 4 TOC



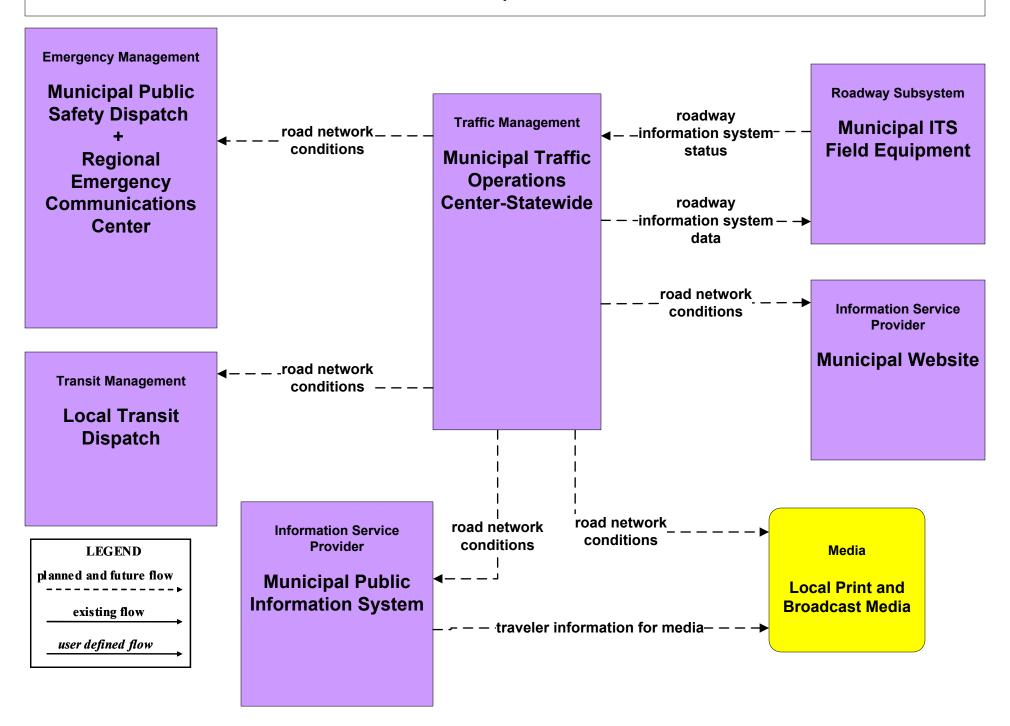
ATMS06 - Traffic Information Dissemination NMDOT District 5 TMC



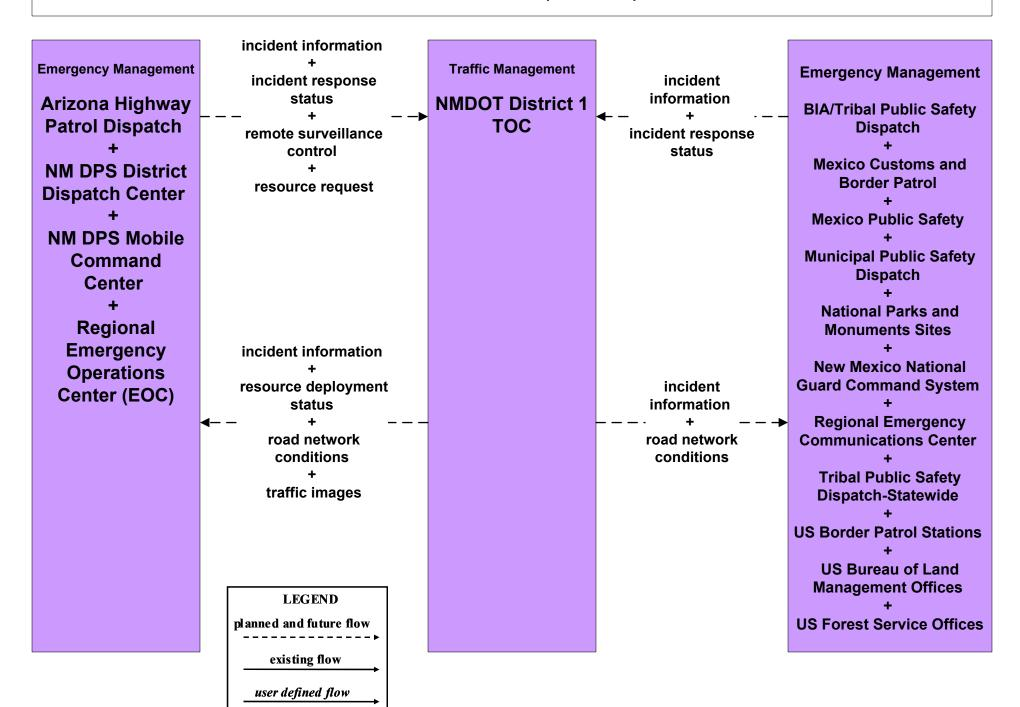
ATMS06 - Traffic Information Dissemination NMDOT District 6 TOC



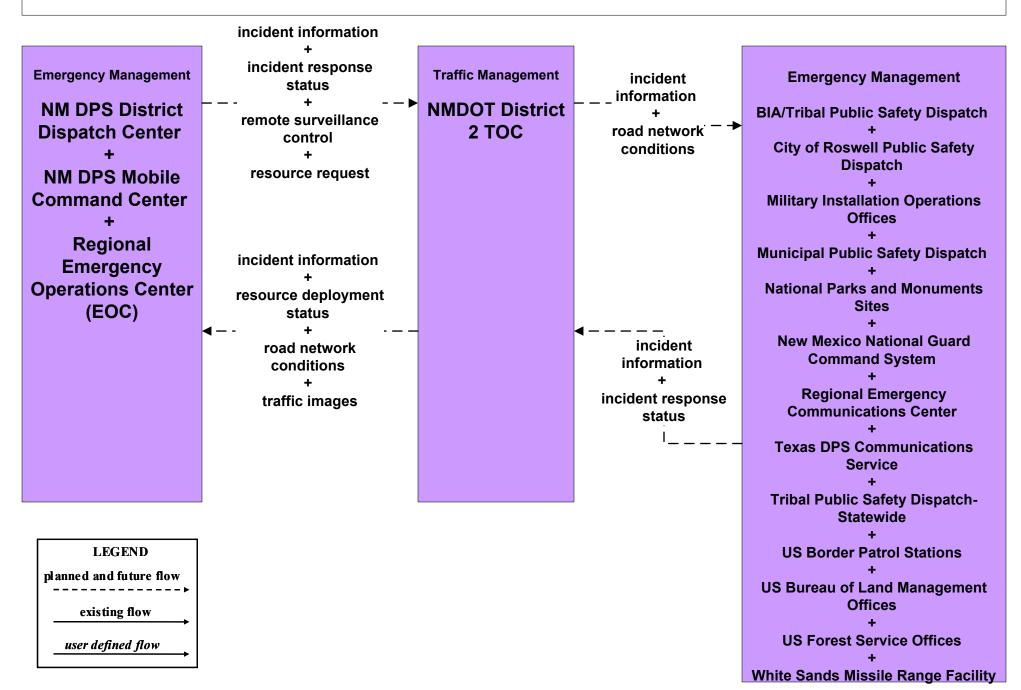
ATMS06 - Traffic Information Dissemination Municipalities



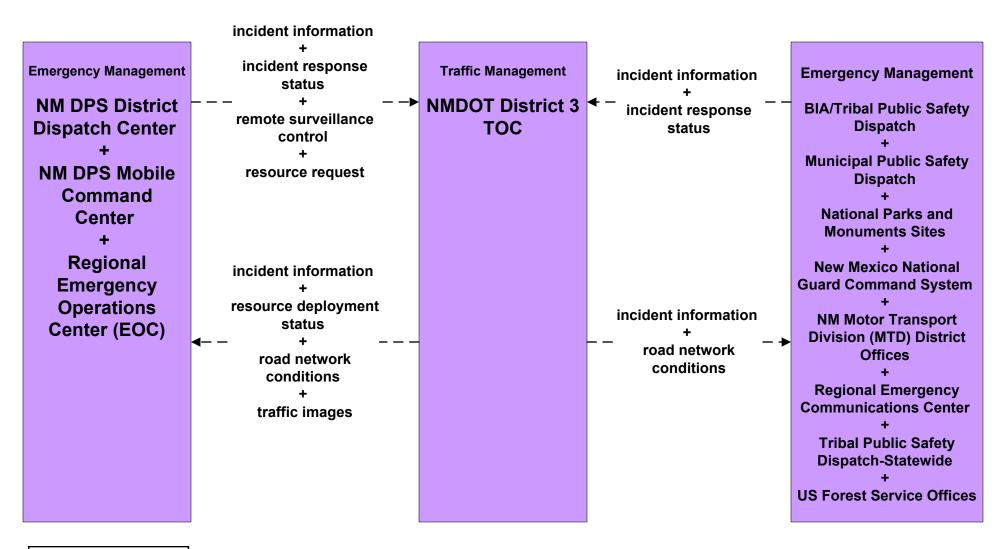
ATMS08 - Incident Management NMDOT District 1 (TM to EM)

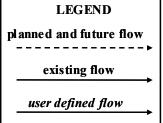


ATMS08 - Incident Management NMDOT District 2 (TM to EM)

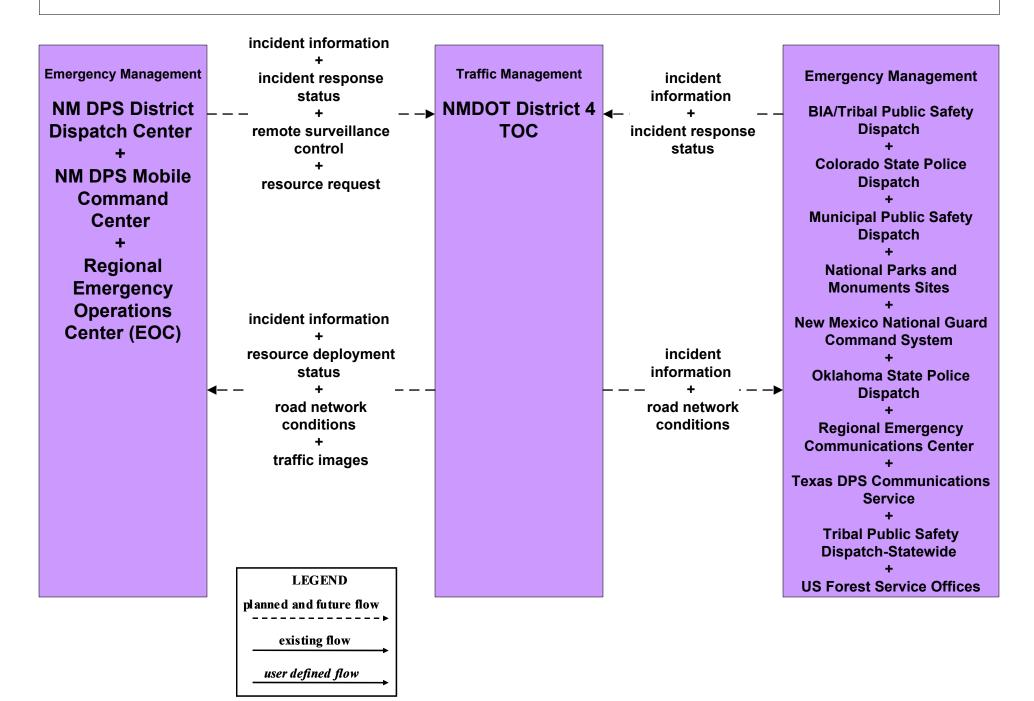


ATMS08 - Incident Management NMDOT District 3 (TM to EM)

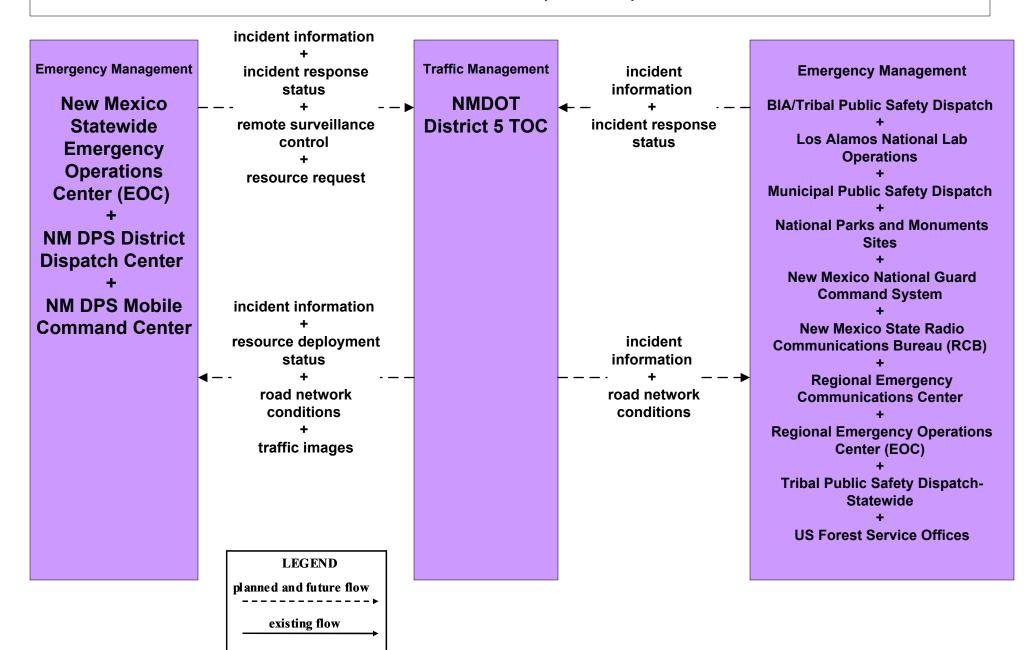




ATMS08 - Incident Management NMDOT District 4 (TM to EM)

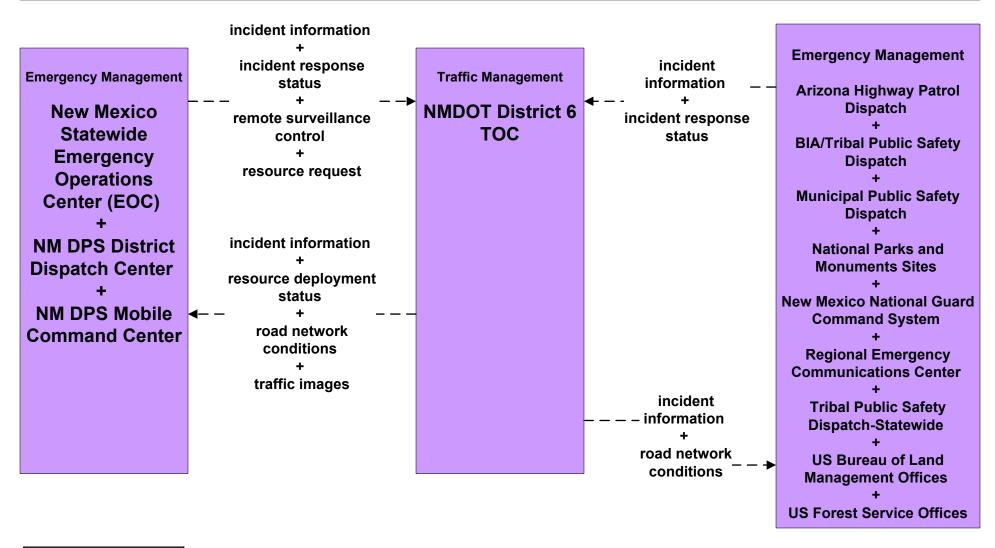


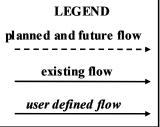
ATMS08 - Incident Management NMDOT District 5 (TM to EM)



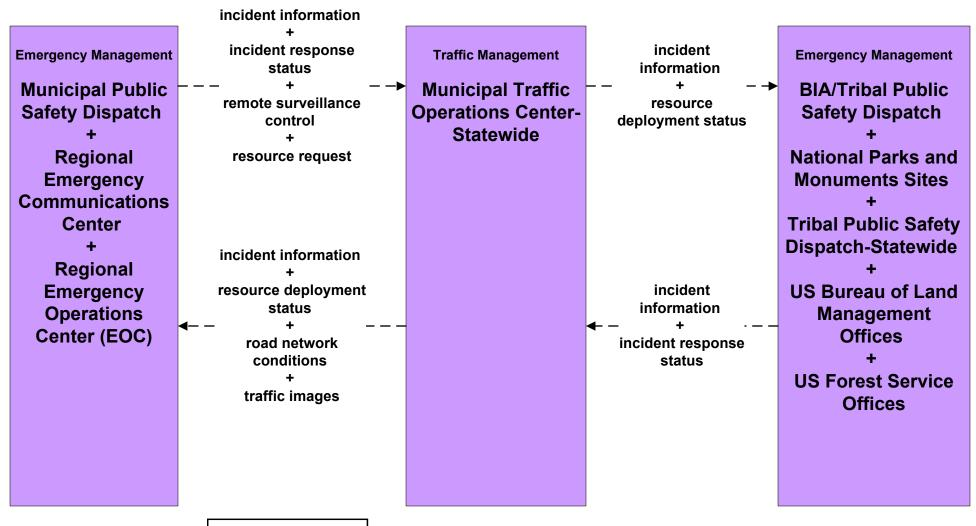
user defined flow

ATMS08 - Incident Management NMDOT District 6 (TM to EM)



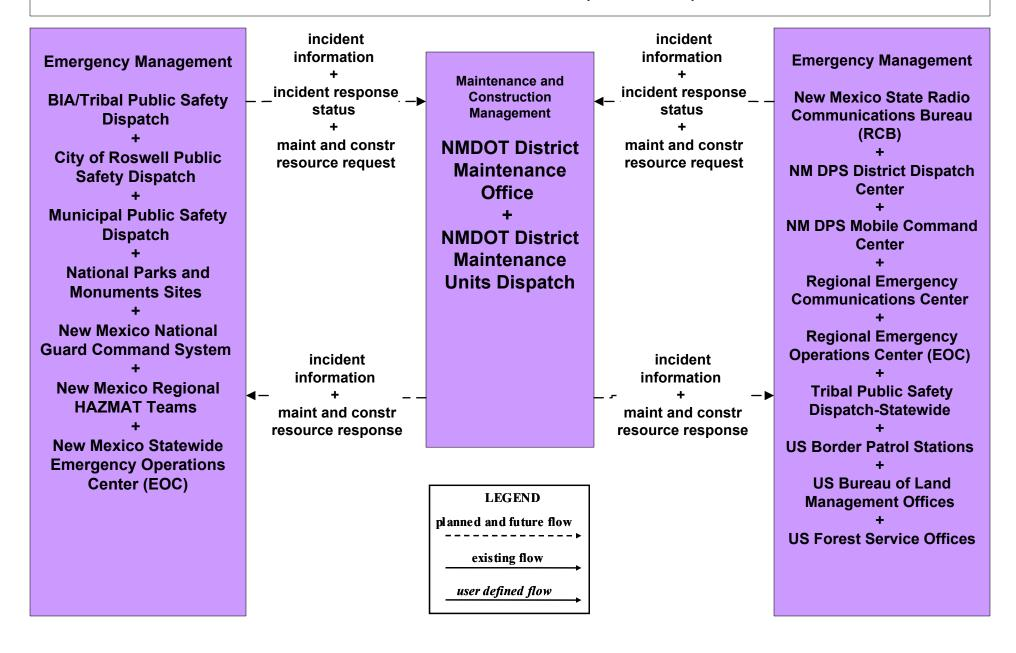


ATMS08 - Incident Management Municipalities (TM to EM)

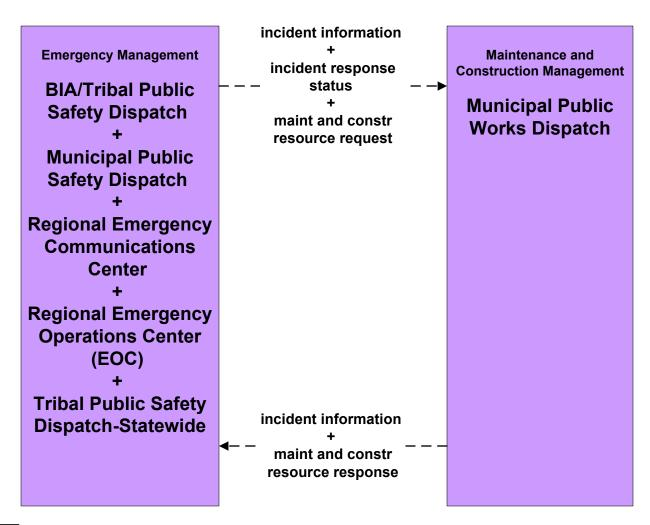


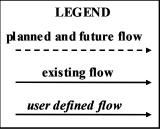
planned and future flow
----existing flow
user defined flow

ATMS08 - Incident Management NMDOT District Maintenance (EM to MCM)

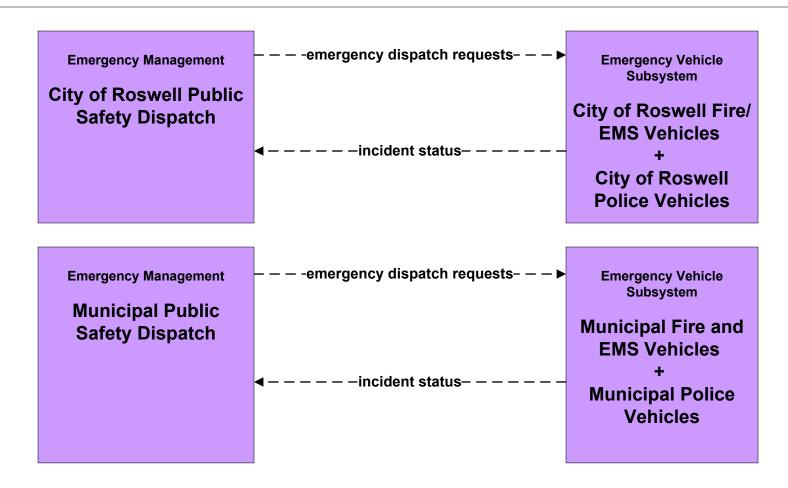


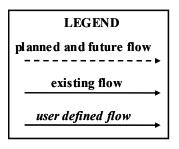
ATMS08 - Incident Management Municipalities (EM to MCM)



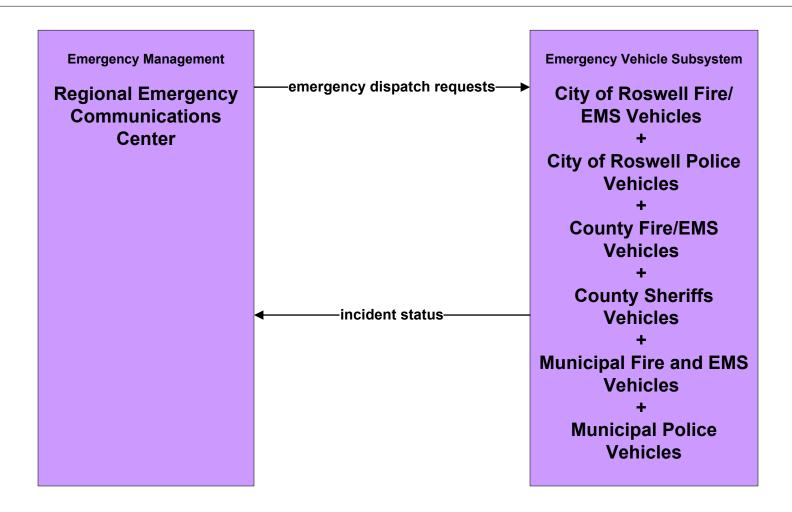


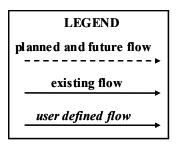
ATMS08 - Incident Management Municipalities (EM to EVS)



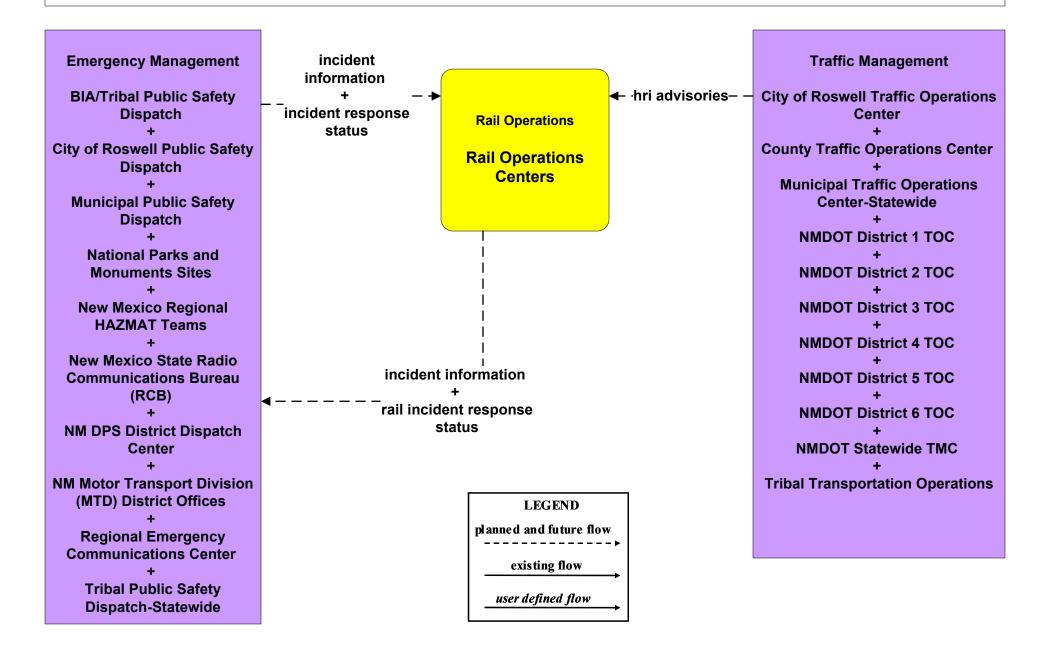


ATMS08 - Incident Management RECC (EM to EVS)

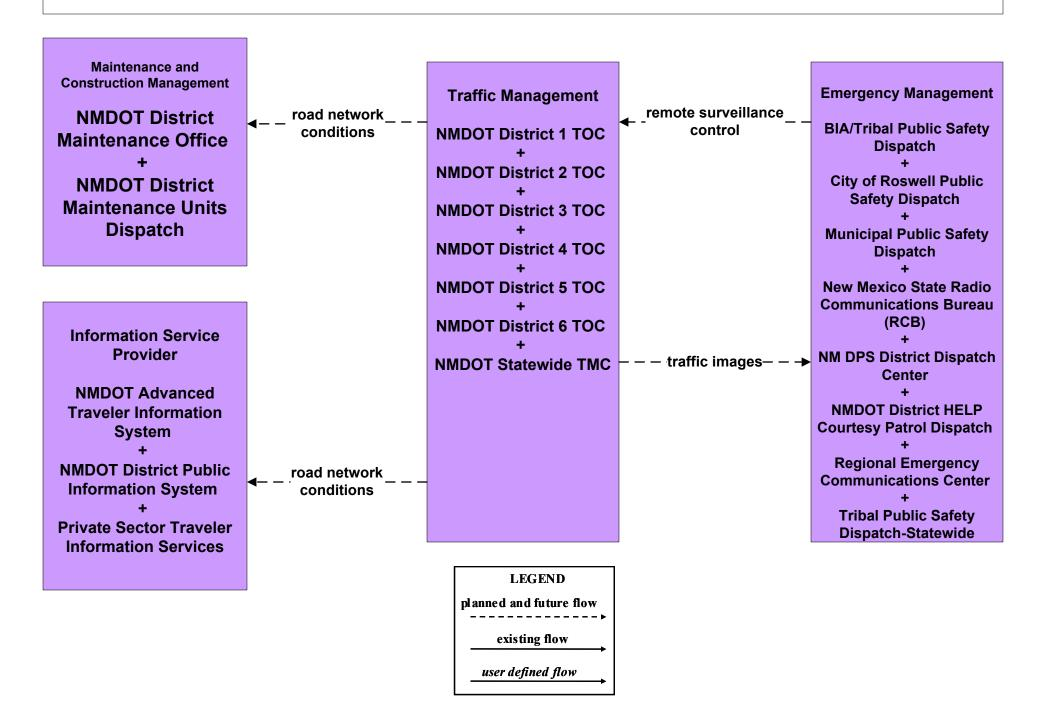




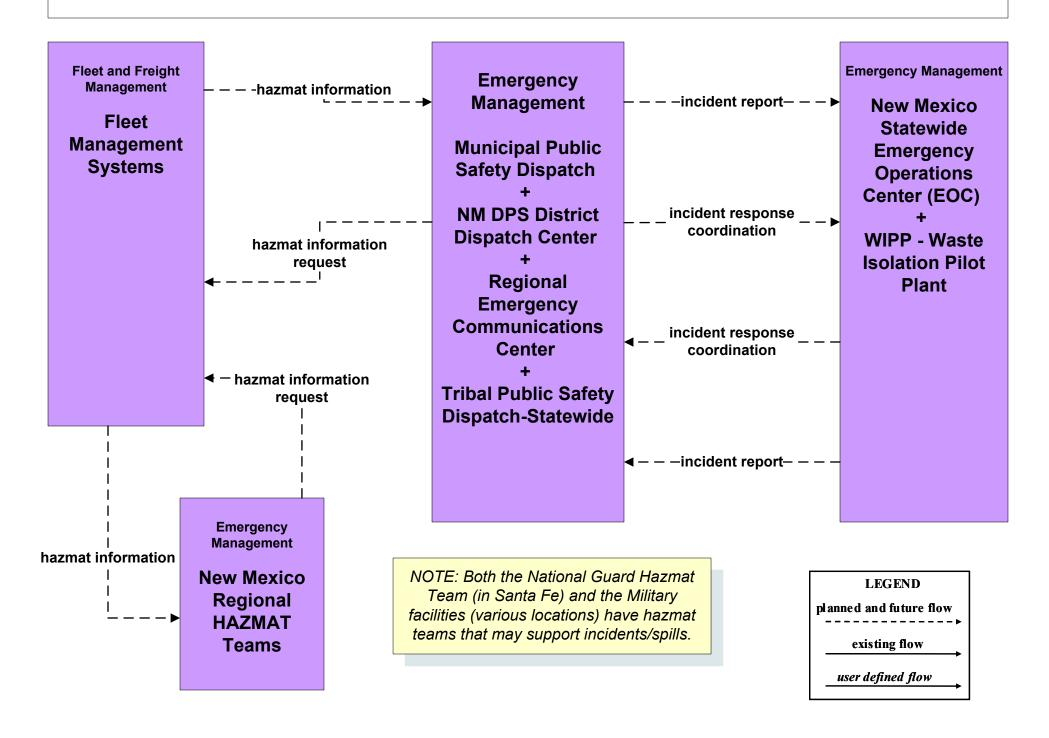
ATMS08 - Incident Management Rail Operations Coordination



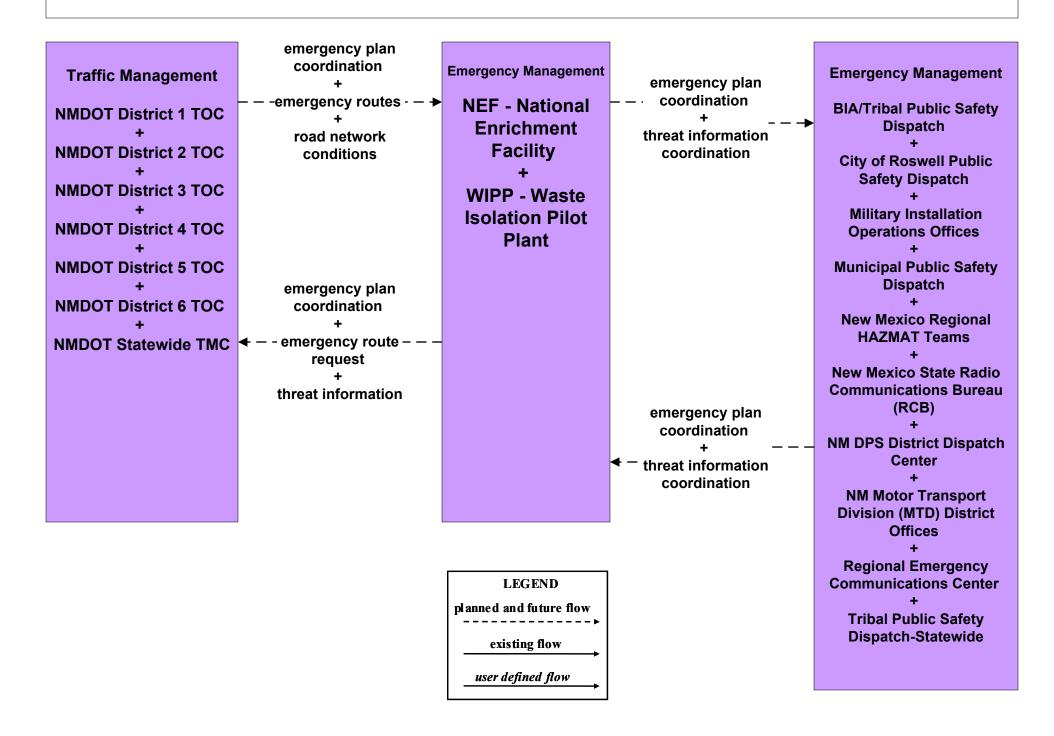
ATMS21 - Roadway Closure Management NMDOT (2 of 2)



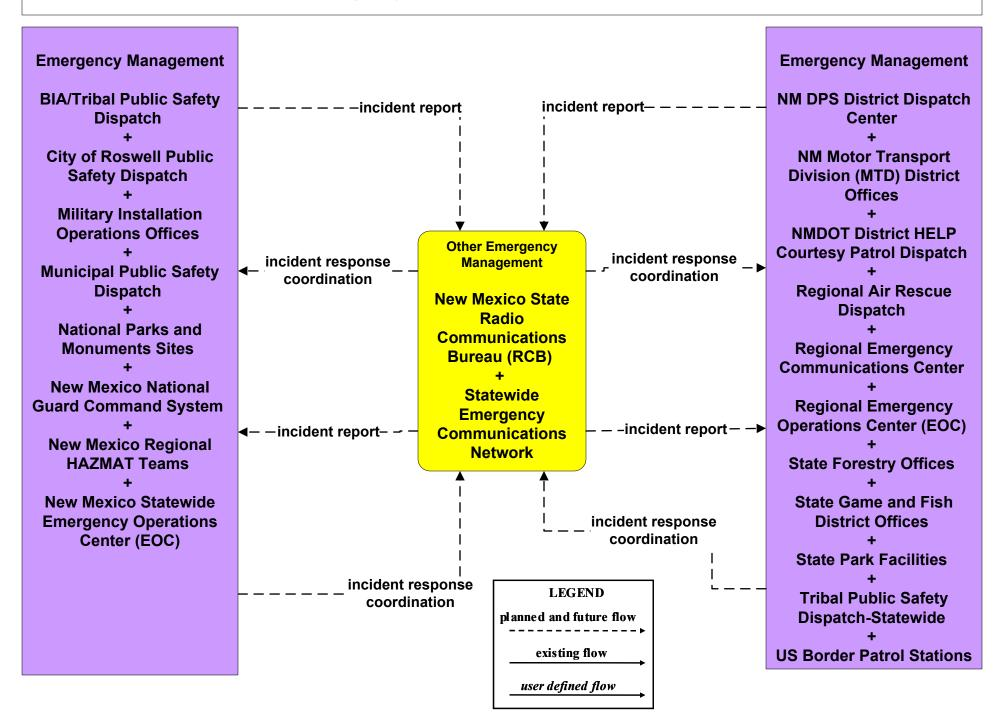
CVO10 - HAZMAT Management Commercial Vehicles



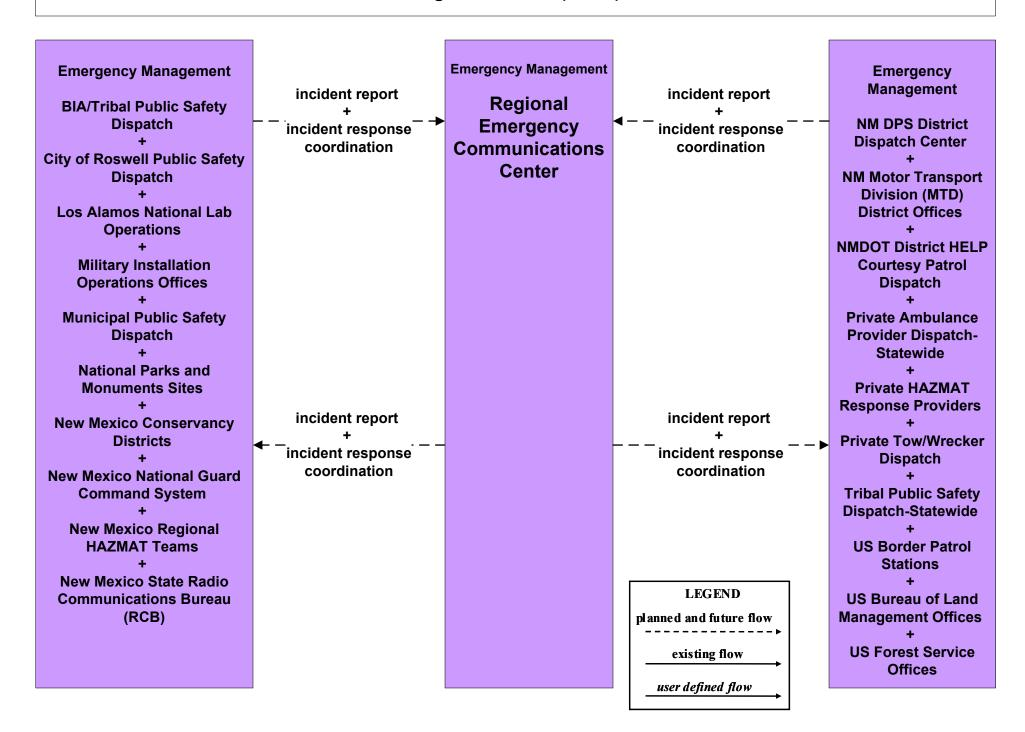
CVO10 - HAZMAT Management NEF / WIPP



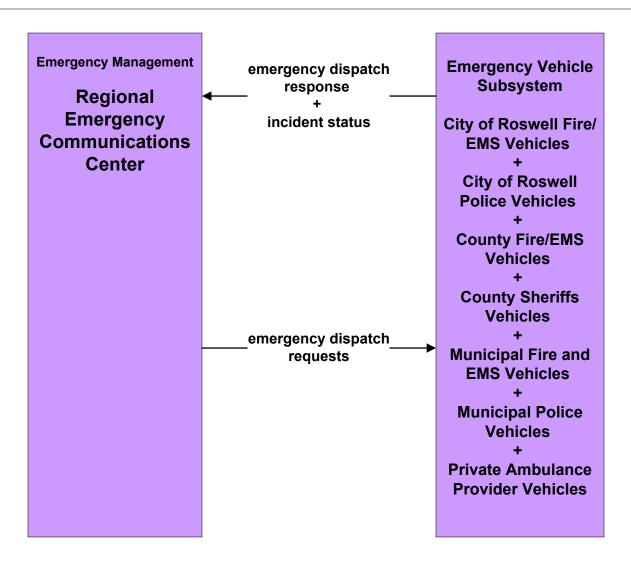
EM01 - Emergency Call-Taking and Dispatch Statewide Emergency Communications Network (EM to Other EM)

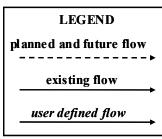


EM01 - Emergency Call-Taking and Dispatch Regional PSAPs (1 of 2)

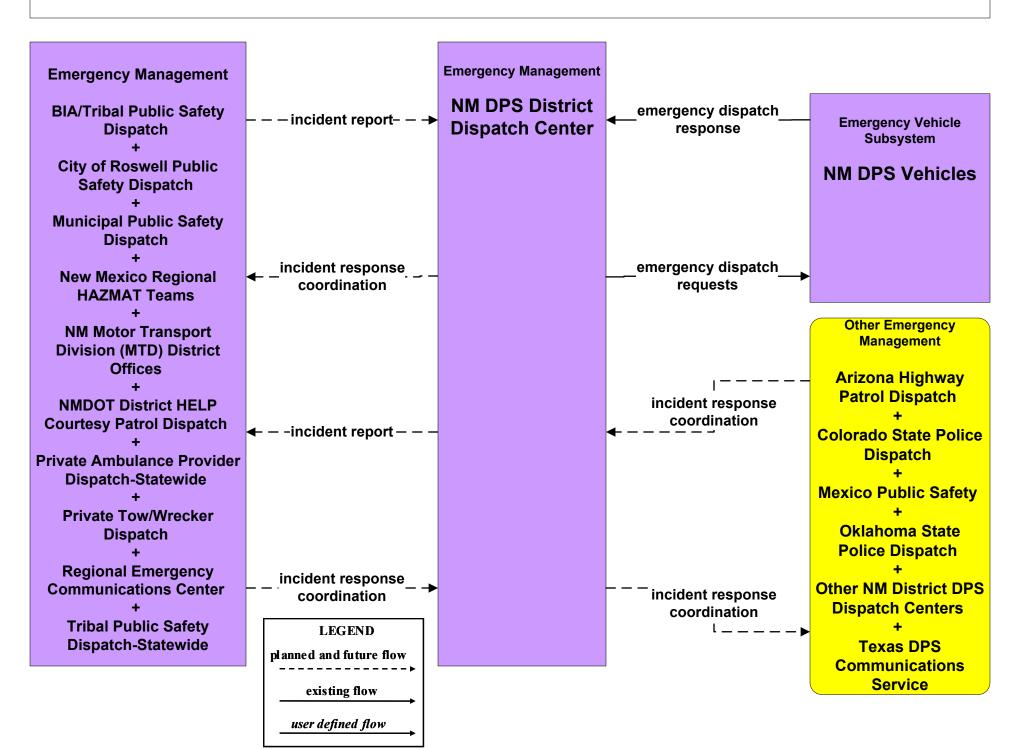


EM01 - Emergency Call-Taking and Dispatch Regional PSAPs (2 of 2)

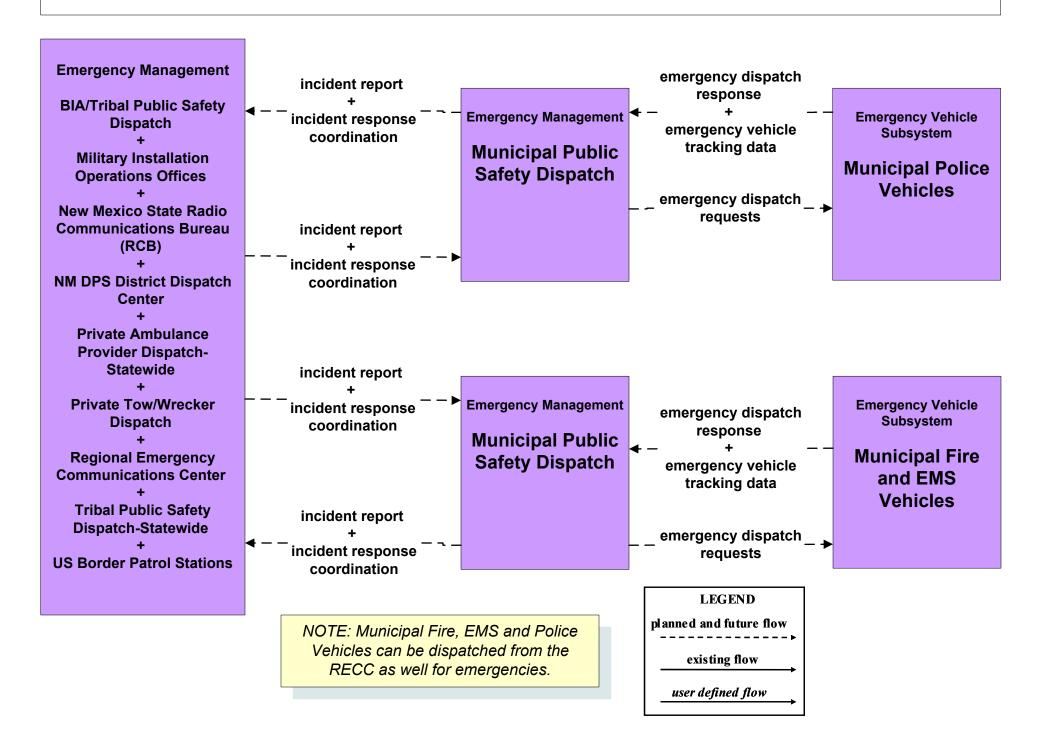




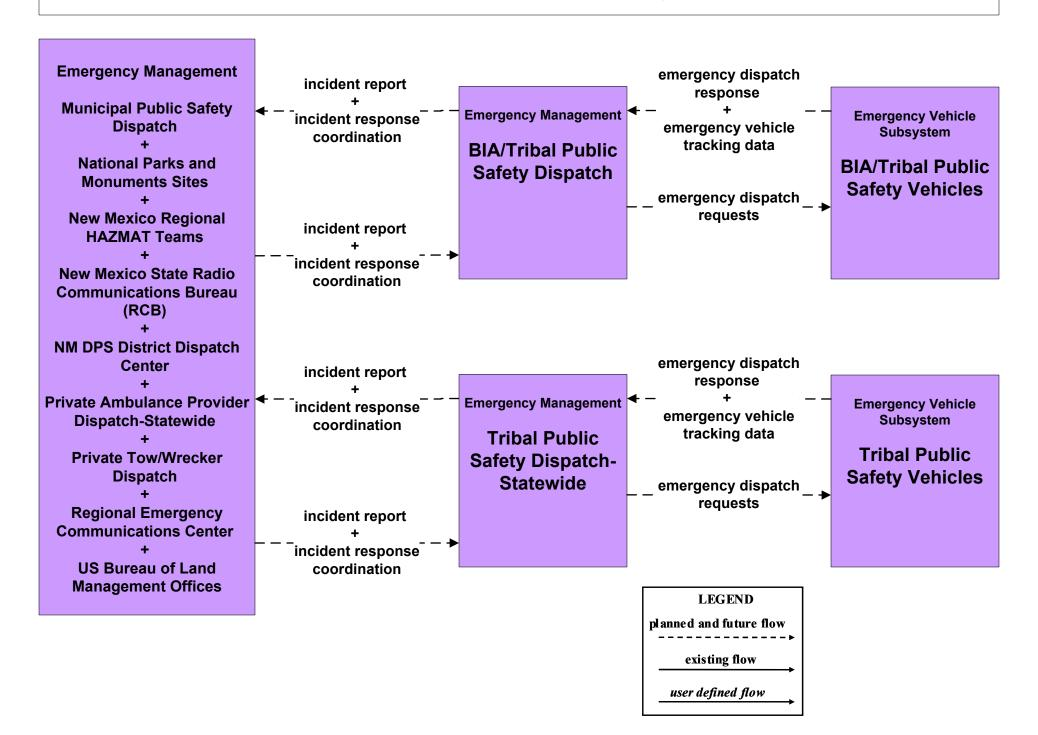
EM01 - Emergency Call-Taking and Dispatch NM DPS



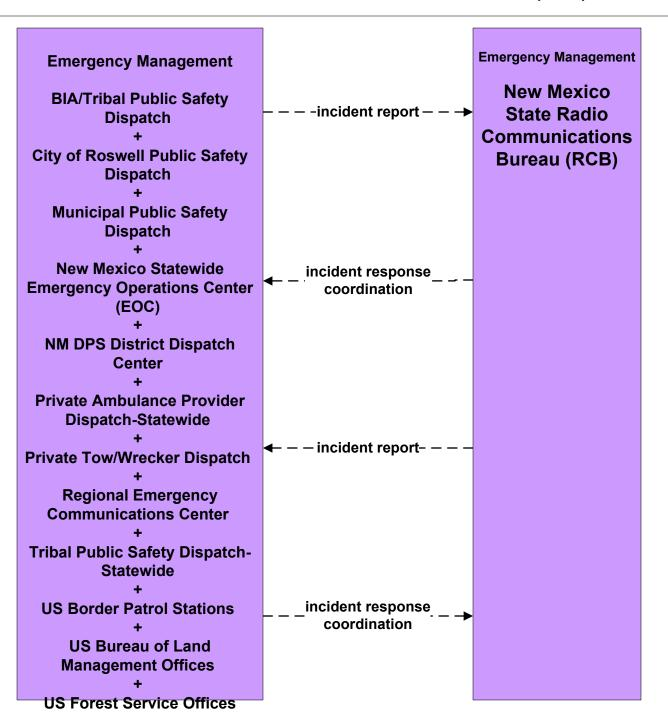
EM01 - Emergency Call-Taking and Dispatch Municipalities

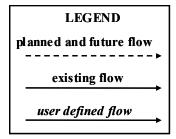


EM01 - Emergency Call-Taking and Dispatch BIA/Tribal and Tribal Public Safety

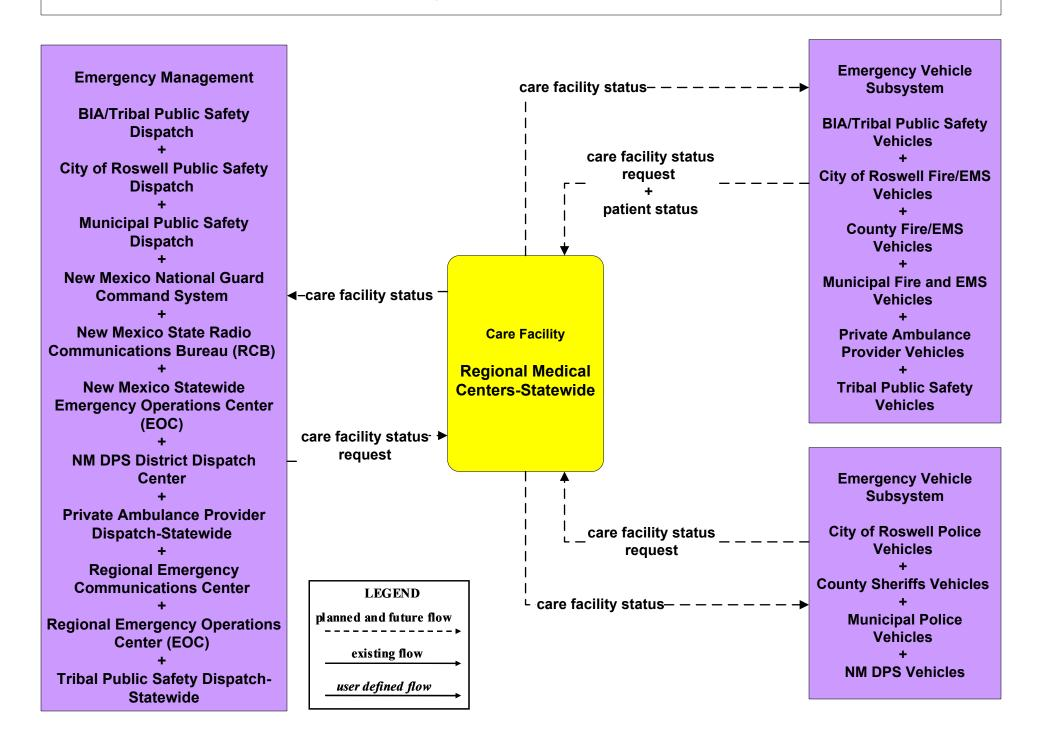


EM01 - Emergency Call-Taking and Dispatch NM State Radio Communications Bureau (RCB)

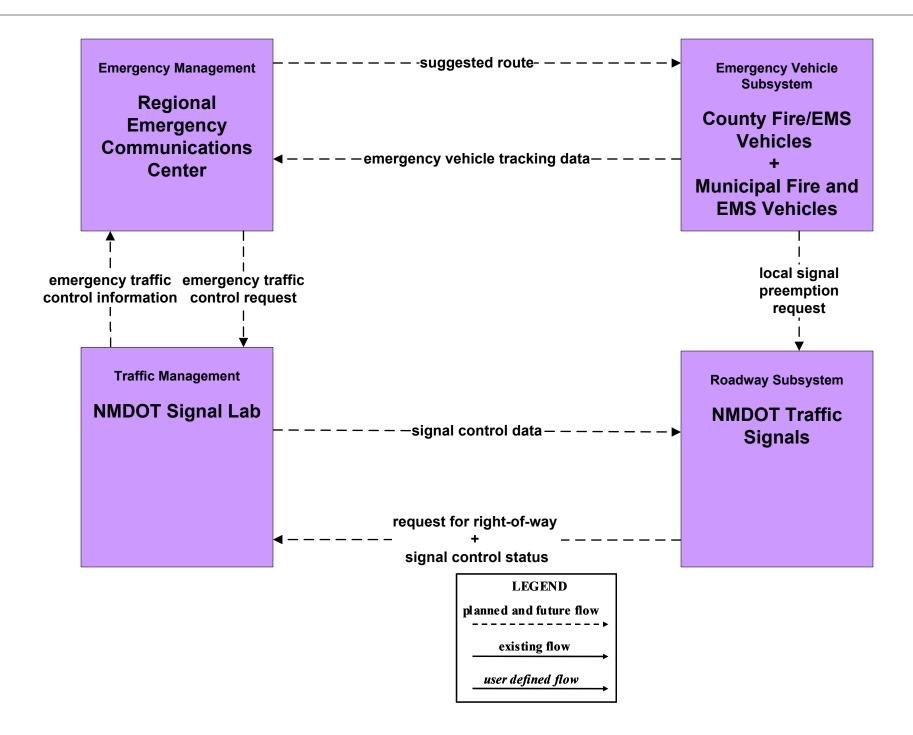




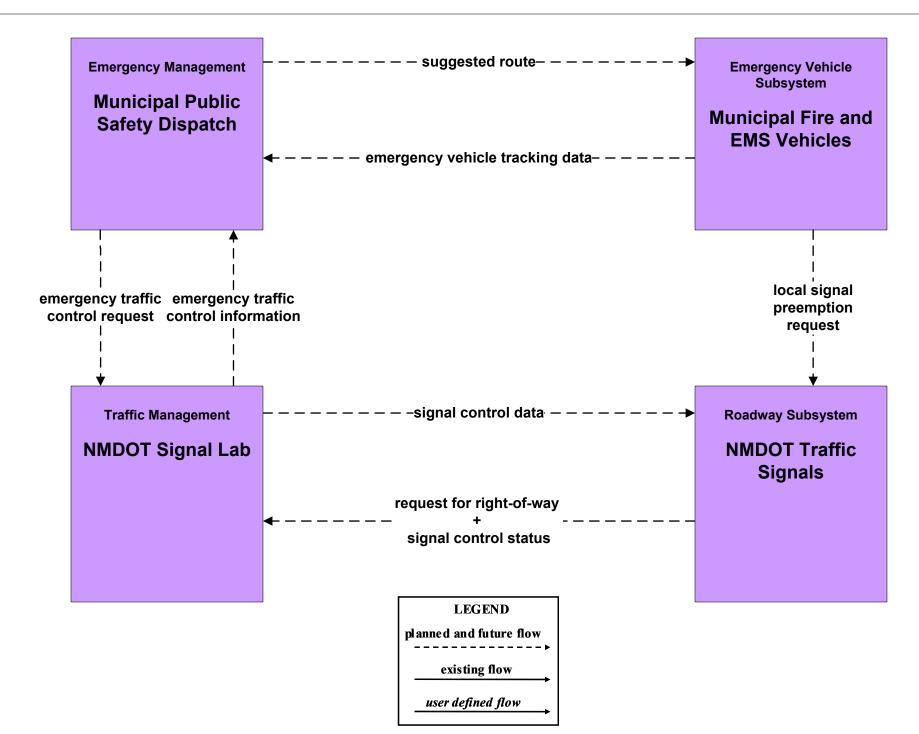
EM02 - Emergency Routing Regional Medical Centers



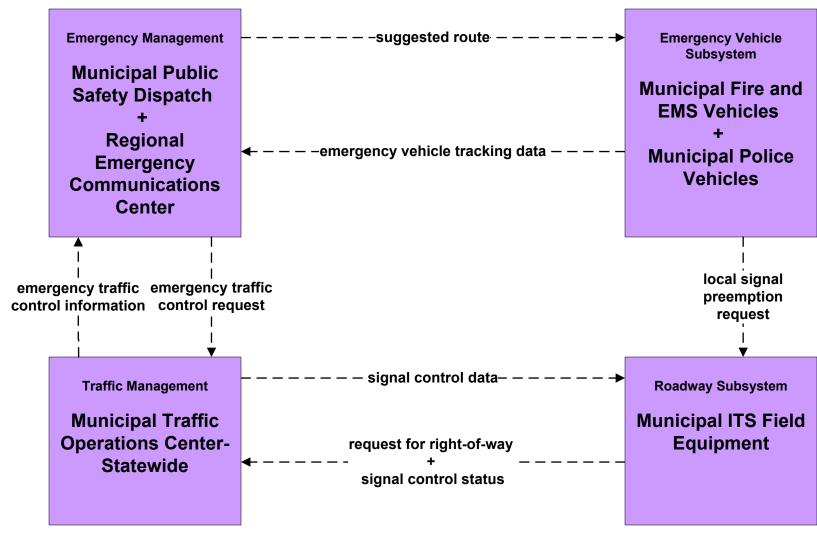
EM02 - Emergency Routing NMDOT (1 of 2)

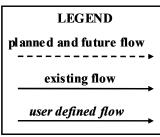


EM02 - Emergency Routing NMDOT (2 of 2)



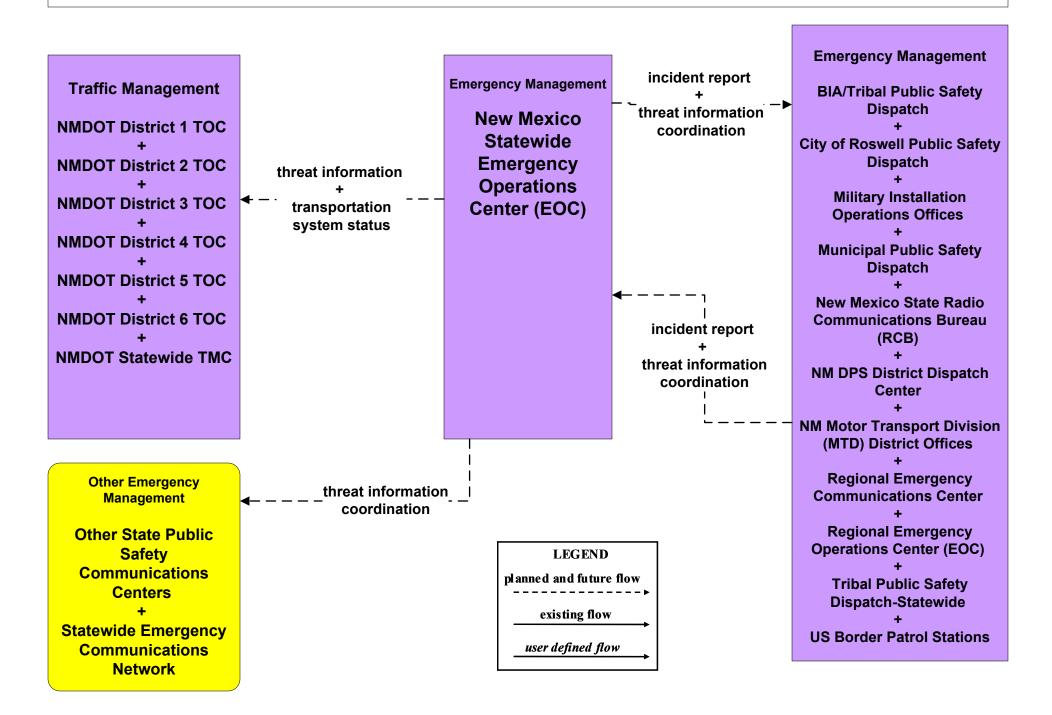
EM02 - Emergency Routing Municipal Police and Fire/EMS Vehicles



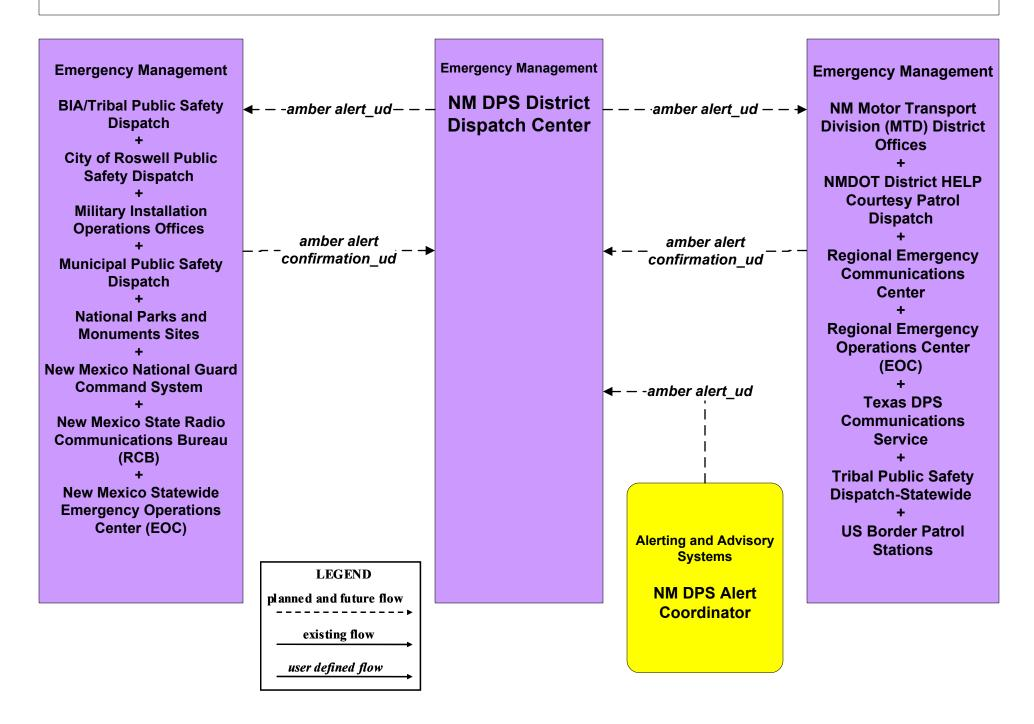


NOTE: Includes signal preemption for Silver City and Deming – for Fire/EMS only.

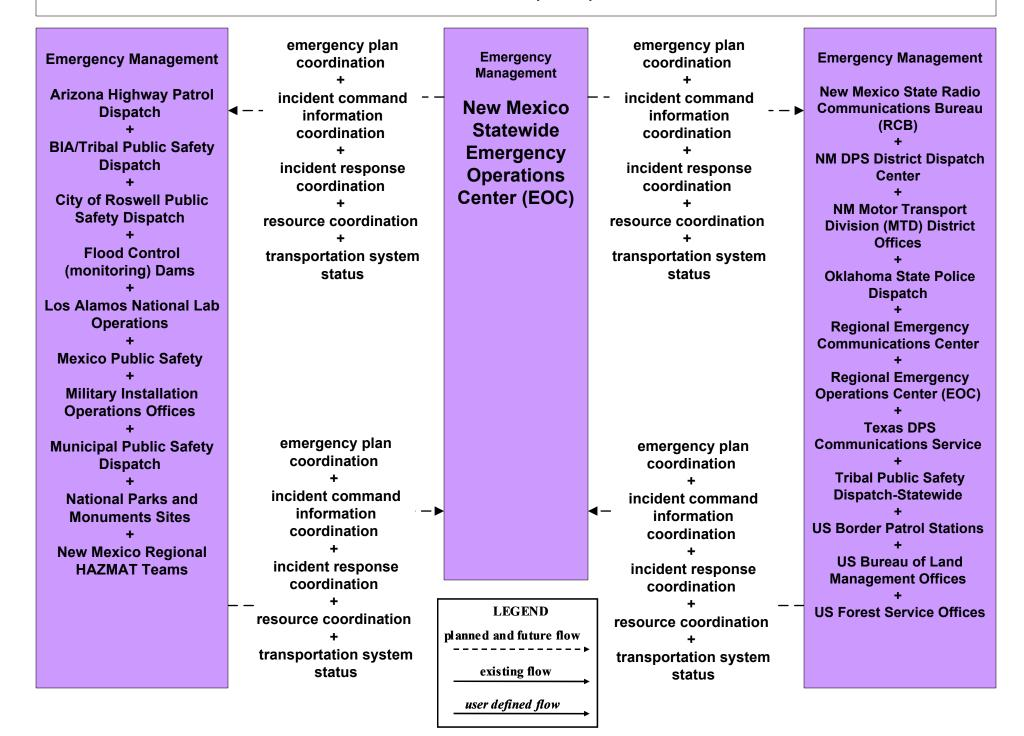
EM05 - Transportation Infrastructure Protection NMDOT (1 of 2)



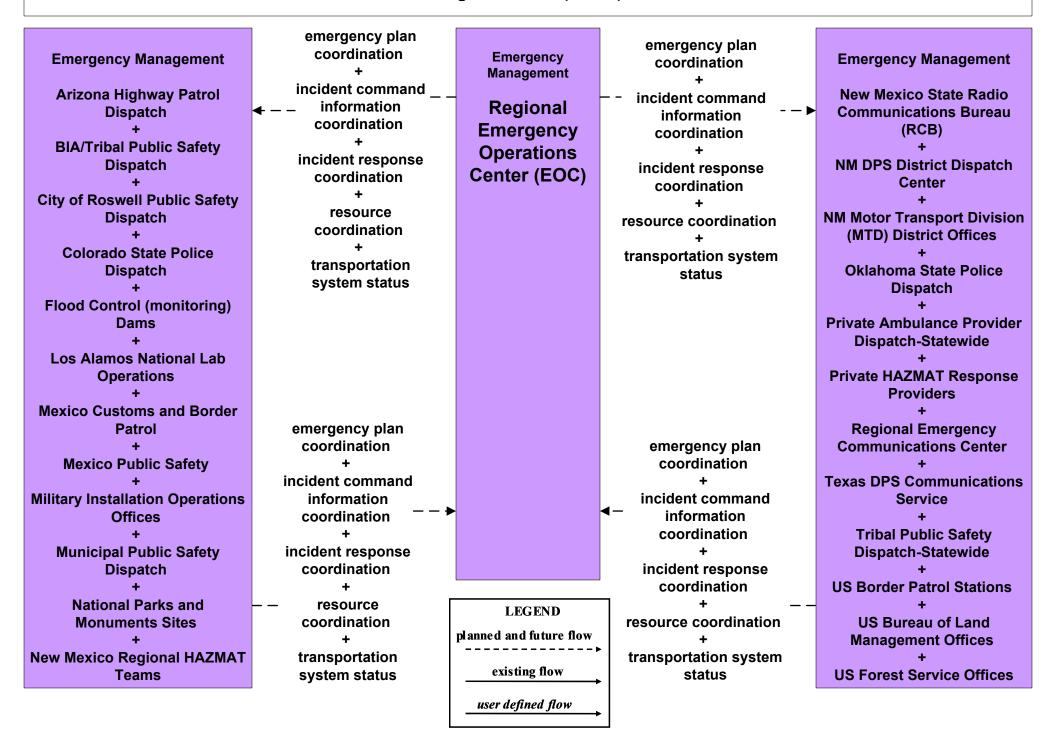
EM06 - Wide Area Alert Amber Alert (2 of 3)



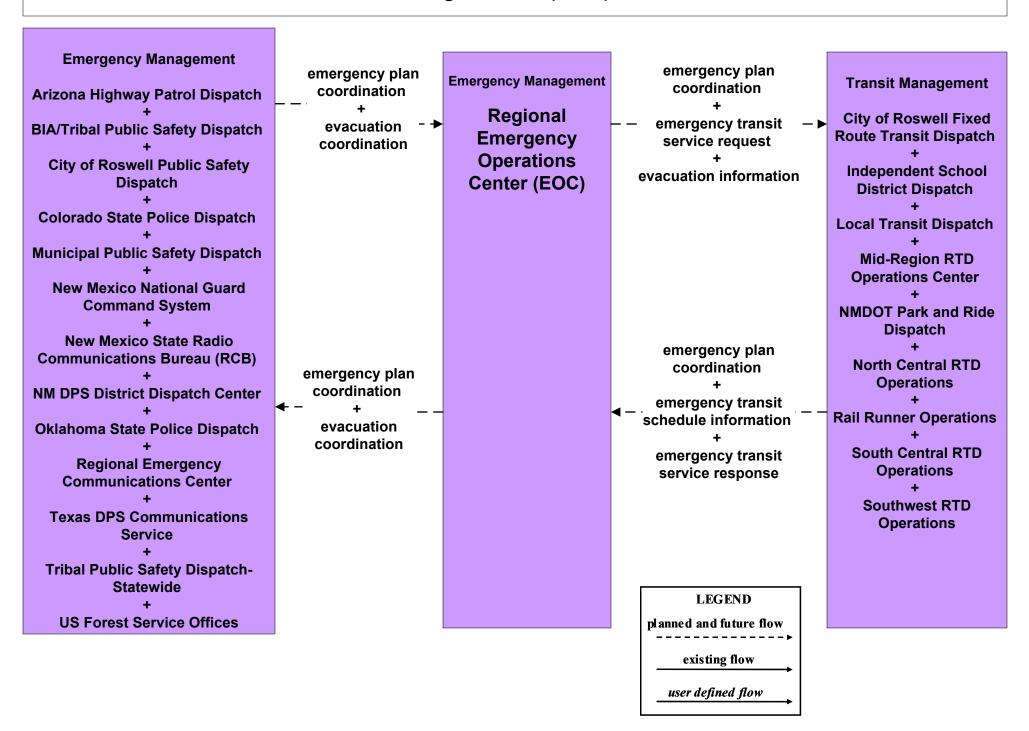
EM08 - Disaster Response and Recovery State EOC (1 of 3)



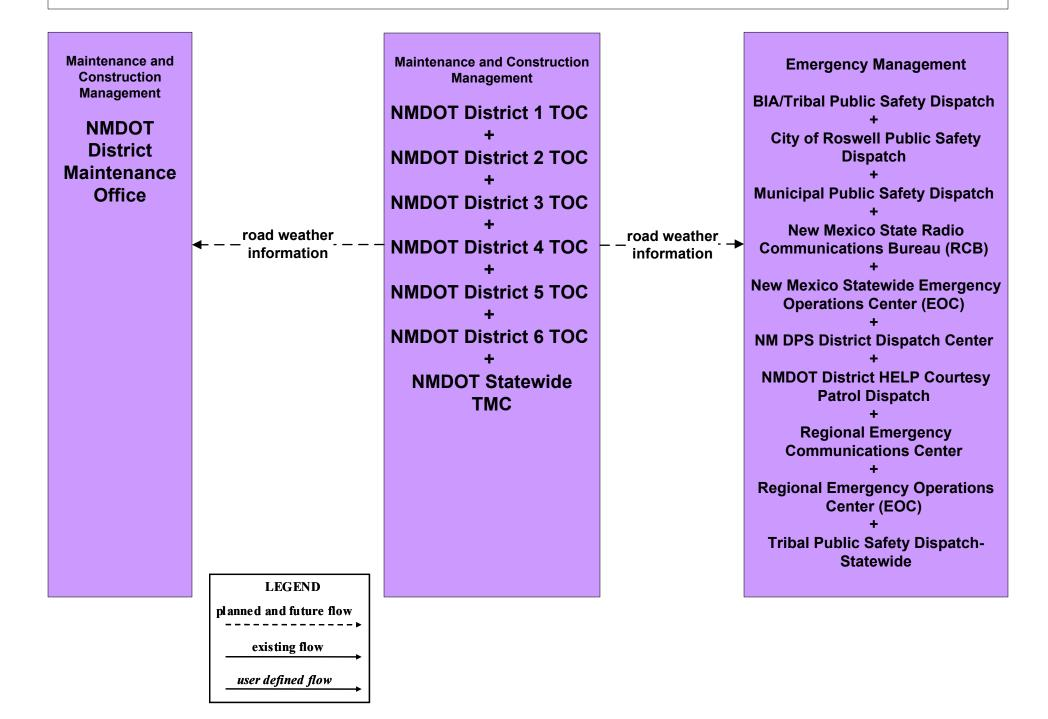
EM08 - Disaster Response and Recovery Regional EOC (1 of 3)



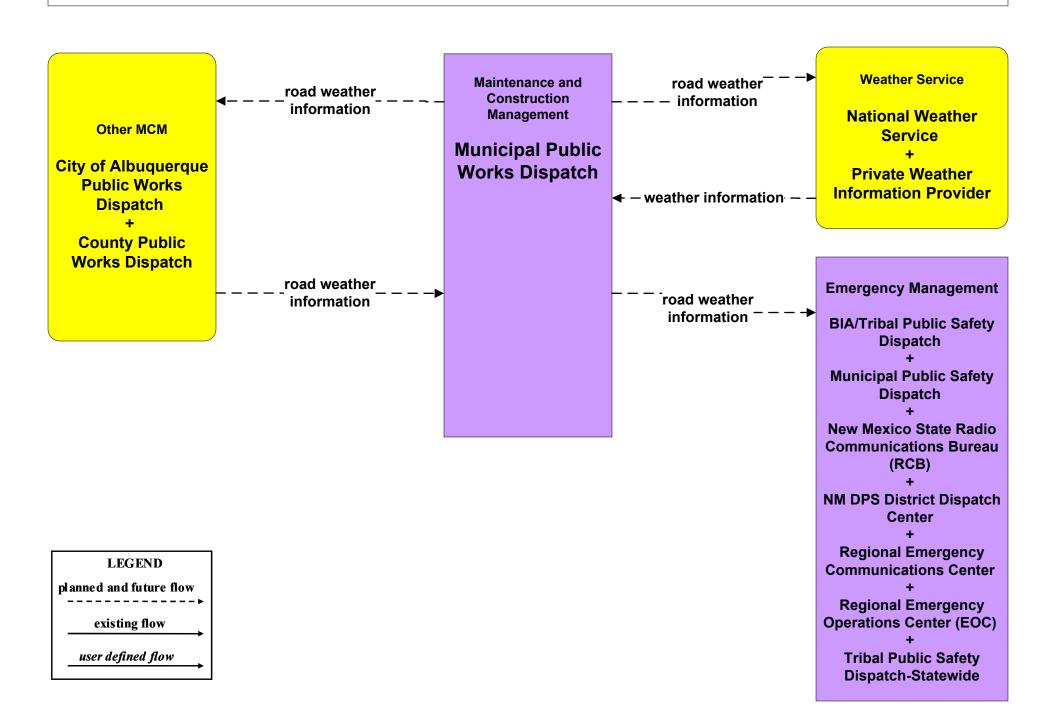
EM09 - Evacuation and Reentry Management Regional EOC (1 of 2)



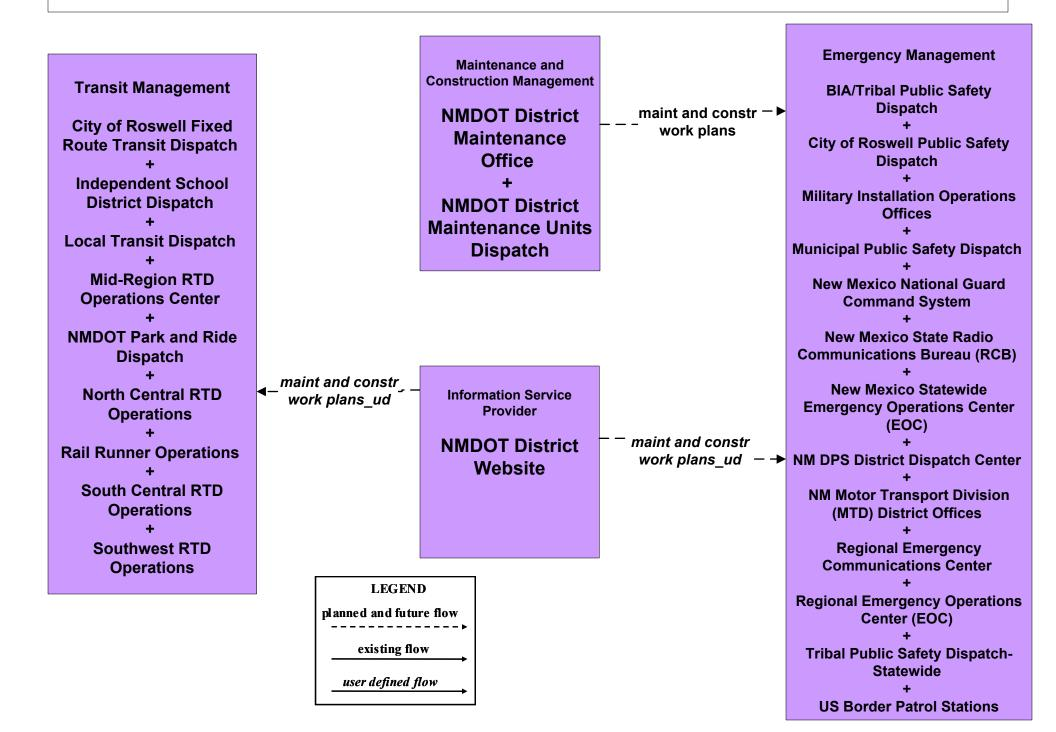
MC04 - Weather Information Processing and Distribution NMDOT (1 of 8)



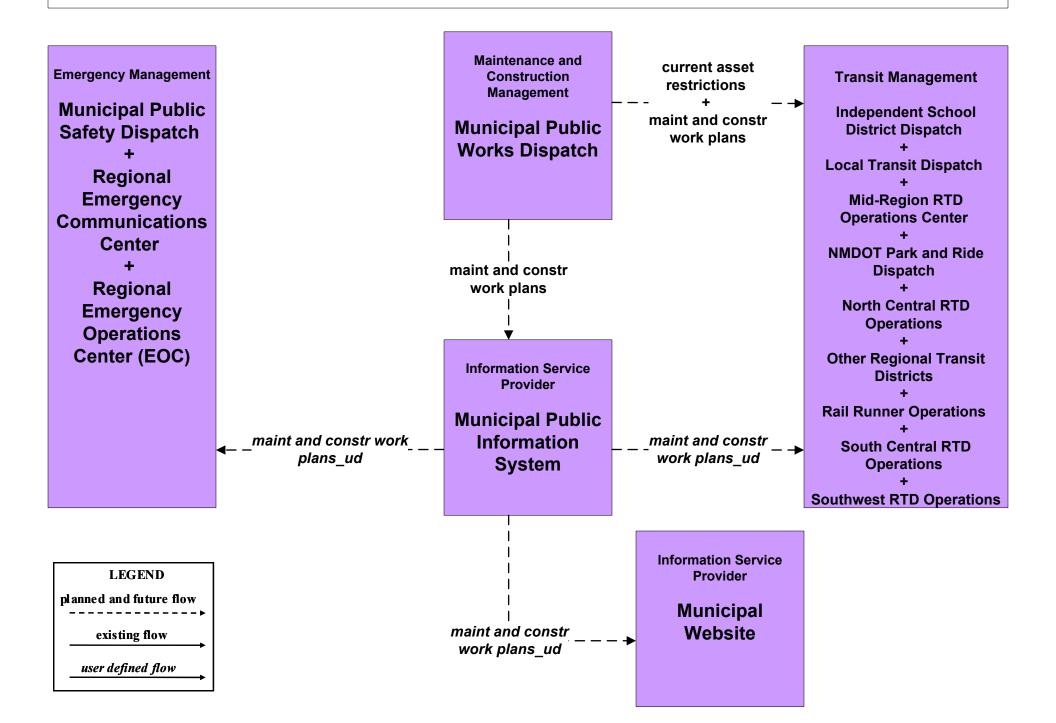
MC04 - Weather Information Processing and Distribution Municipalities (1 of 2)



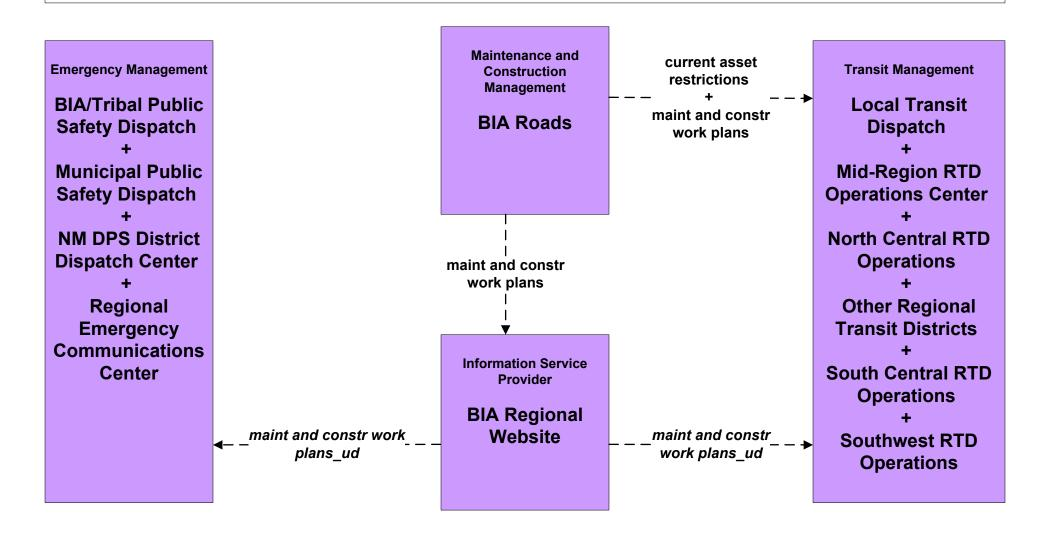
MC10 - Maintenance and Construction Activity Coordination Activity Coordination - NMDOT (3 of 3)

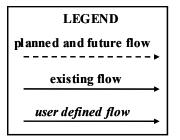


MC10 - Maintenance and Construction Activity Coordination Municipalities (2 of 2)



MC10 - Maintenance and Construction Activity Coordination BIA (2 of 2)





MC10 - Maintenance and Construction Activity Coordination Tribal (2 of 2)

