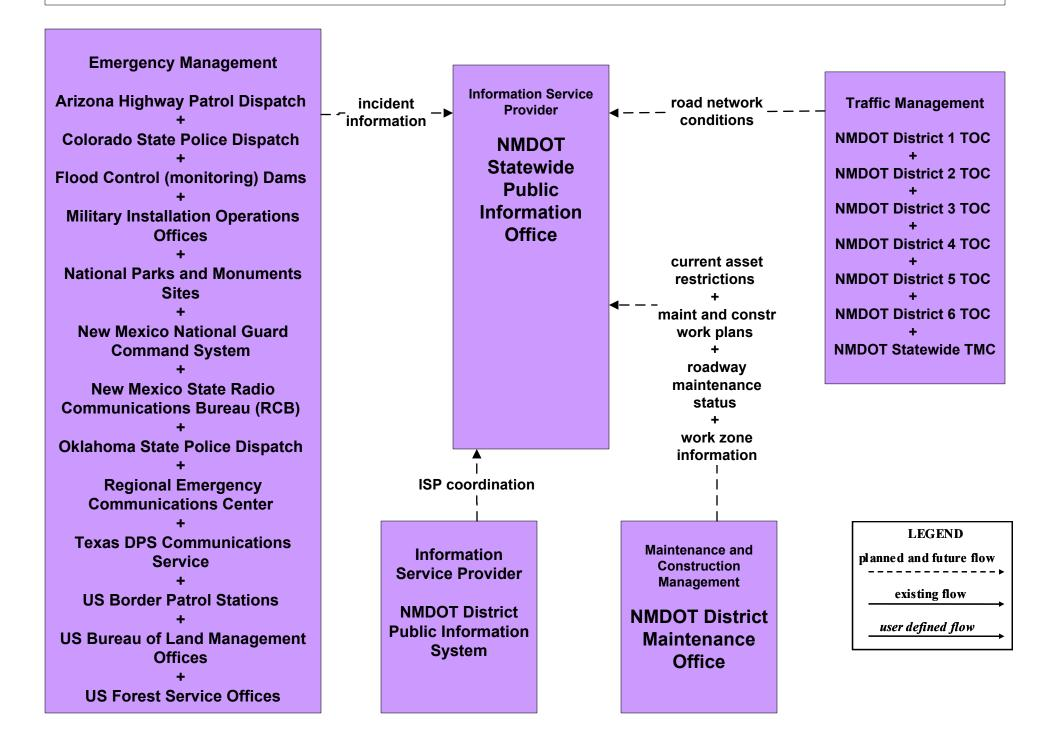
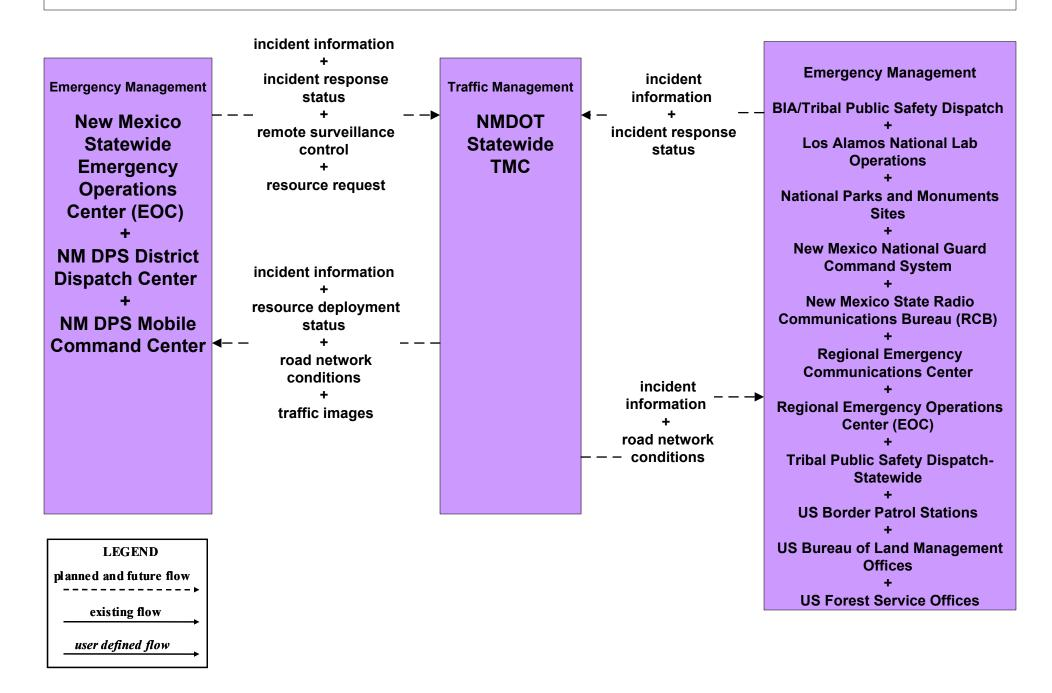
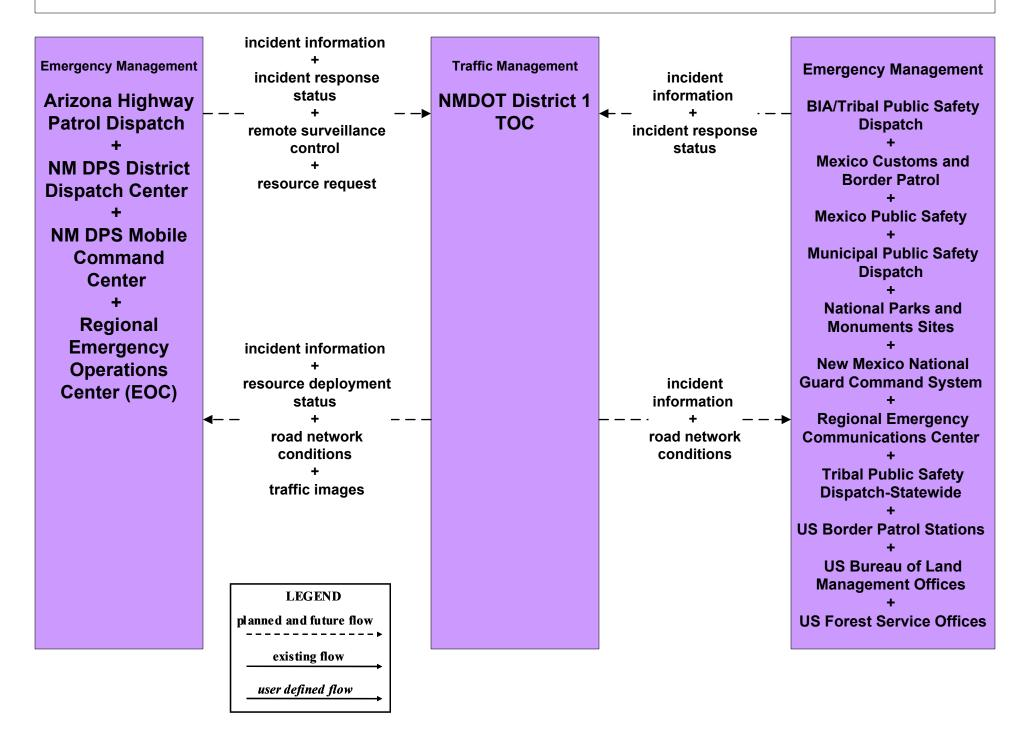
ATIS1 - Broadcast Traveler Information NMDOT Public Information System (Inputs)



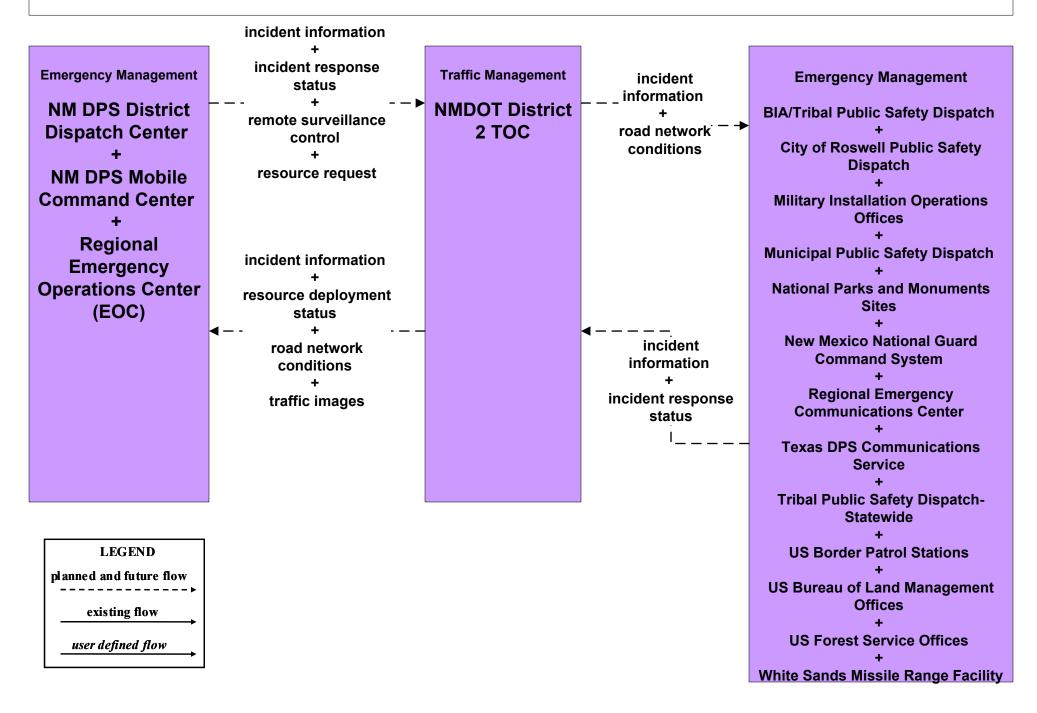
ATMS08 - Incident Management NMDOT Statewide TMC (TM to EM)



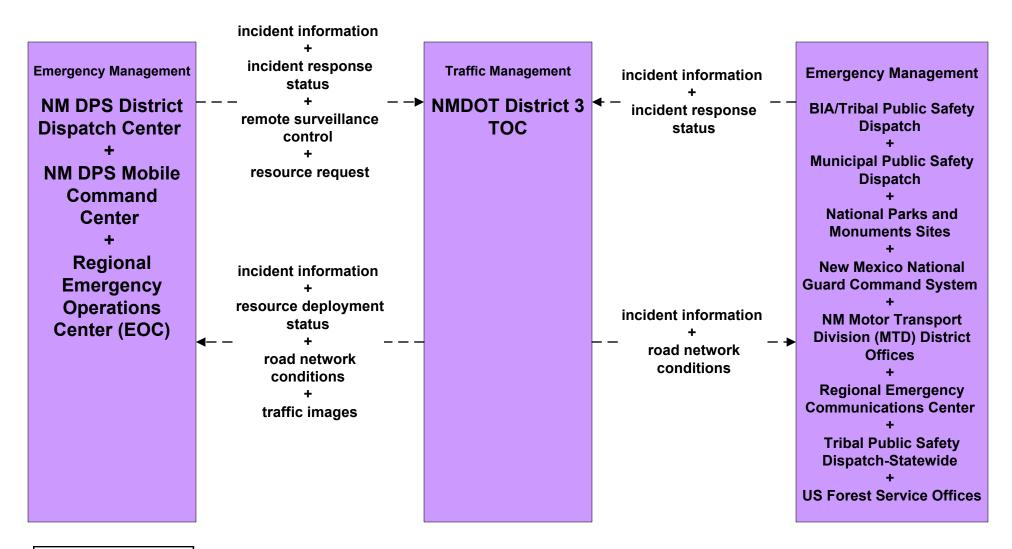
ATMS08 - Incident Management NMDOT District 1 (TM to EM)

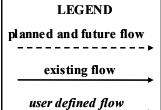


ATMS08 - Incident Management NMDOT District 2 (TM to EM)

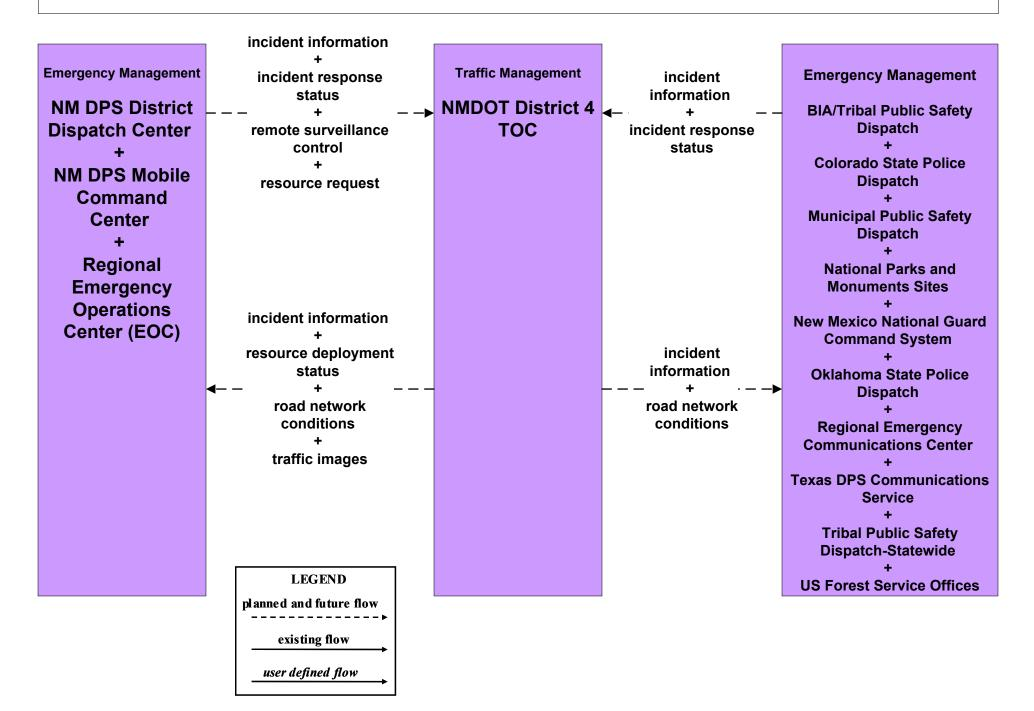


ATMS08 - Incident Management NMDOT District 3 (TM to EM)

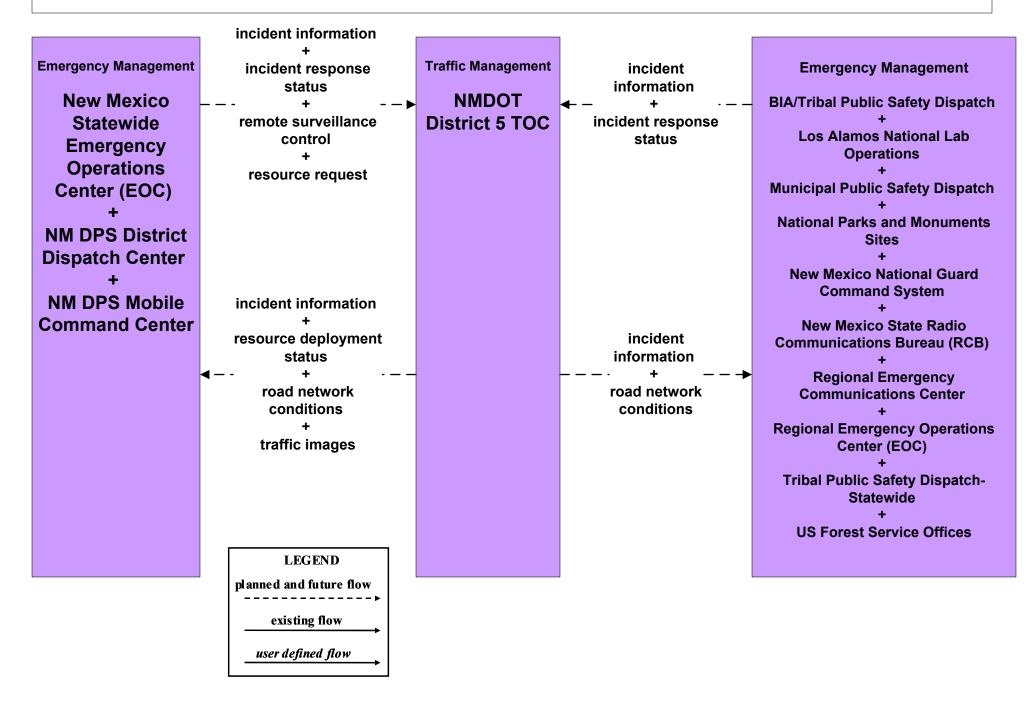




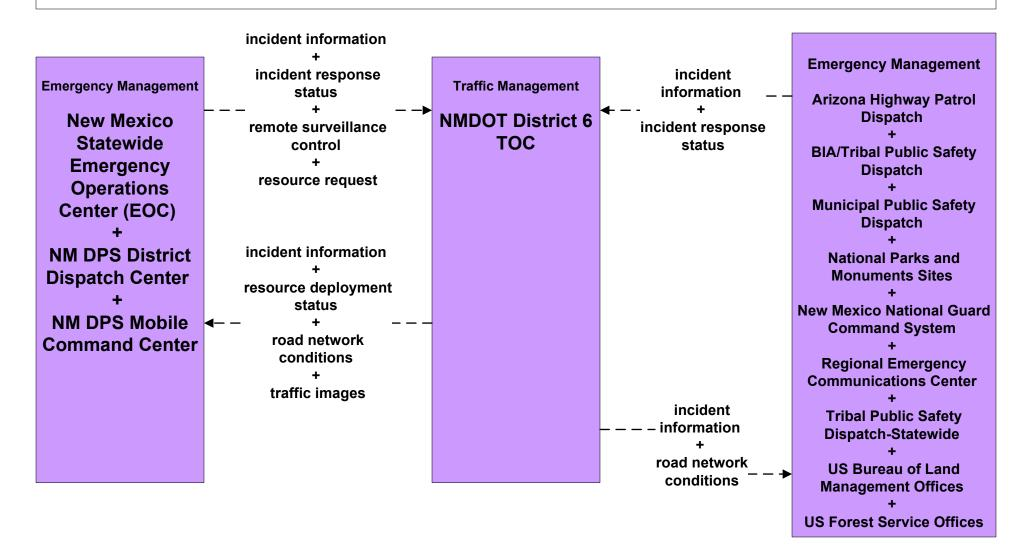
ATMS08 - Incident Management NMDOT District 4 (TM to EM)

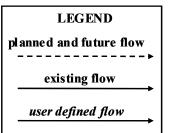


ATMS08 - Incident Management NMDOT District 5 (TM to EM)



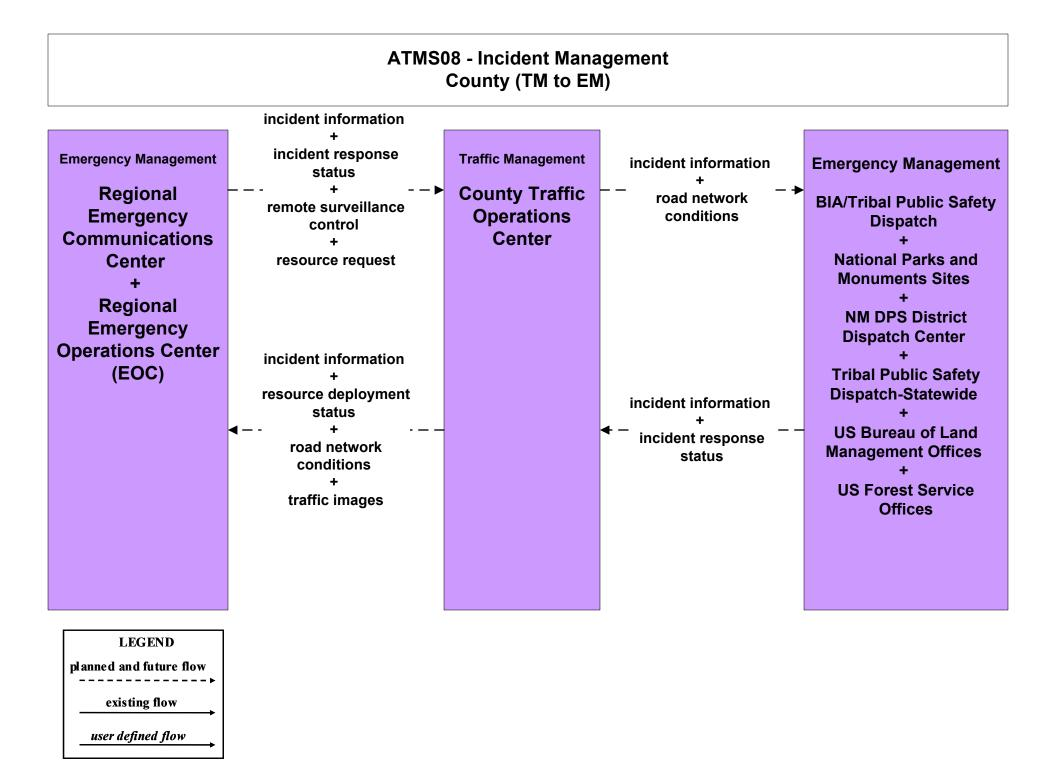
ATMS08 - Incident Management NMDOT District 6 (TM to EM)

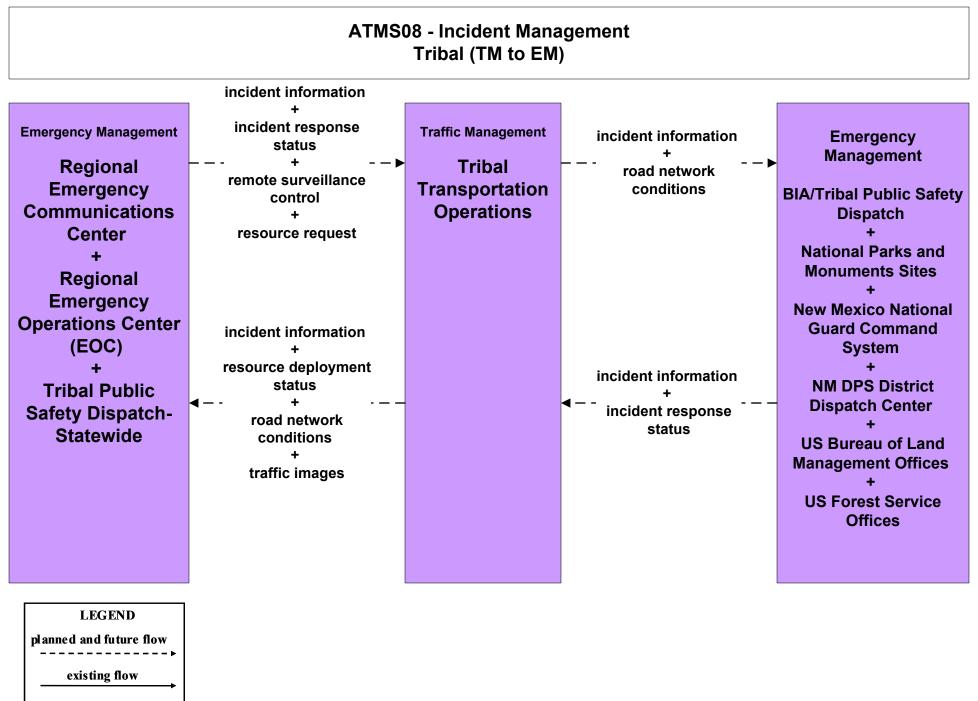




ATMS08 - Incident Management Municipalities (TM to EM)

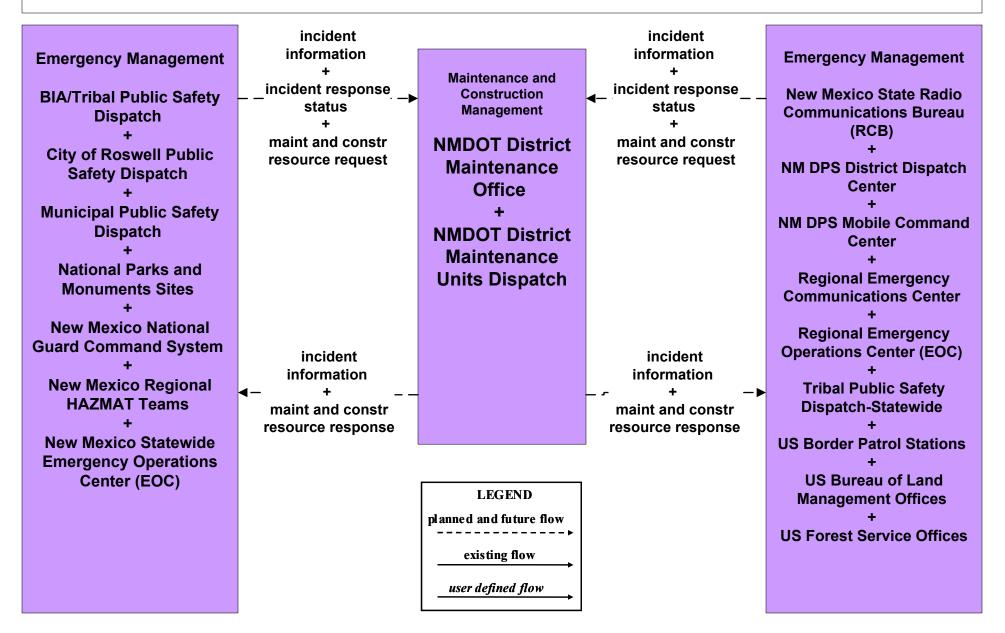
	incident information			
Emergency Management	+ incident response status	Traffic Management	incident information	Emergency Management
Municipal Public Safety Dispatch +	+ remote surveillance control +	Municipal Traffic Operations Center- Statewide	- − + − → resource deployment status	BIA/Tribal Public Safety Dispatch +
Regional Emergency Communications	resource request			National Parks and Monuments Sites
Center +	incident information			Tribal Public Safety Dispatch-Statewide
Regional Emergency Operations	+ resource deployment status ▲————————————————————————————————————		incident information ▲ – ↓ ↓ – –	+ US Bureau of Land Management
Center (EOC)	road network conditions +		incident response status	Offices + US Forest Service
	traffic images			Offices
	LEGEND planned and future flow		-	
	existing flow			
	user defined flow			



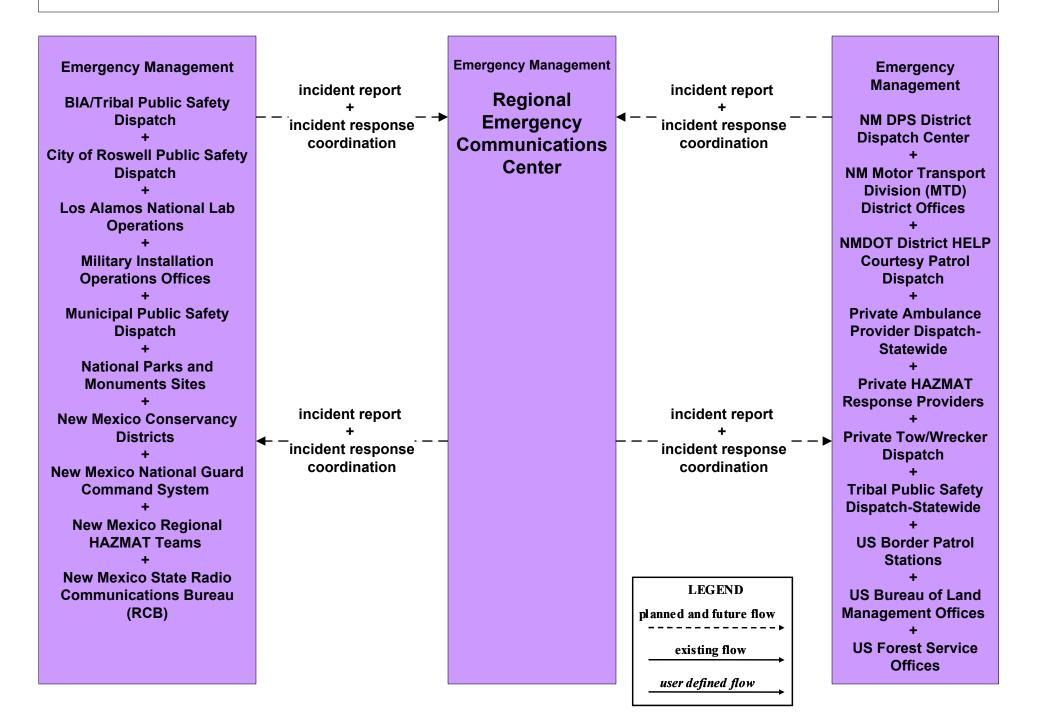


user defined flow

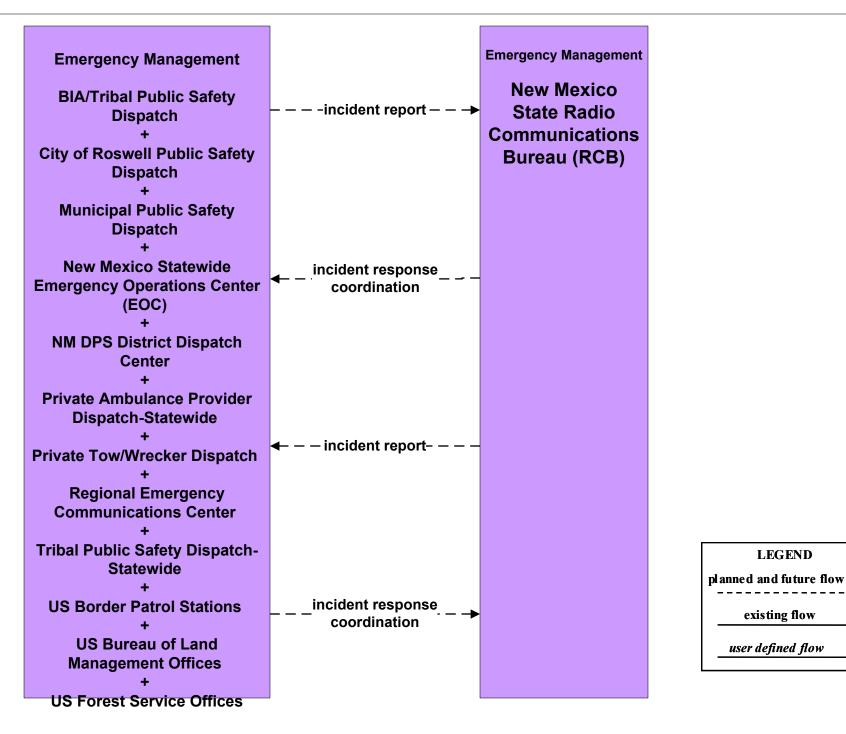
ATMS08 - Incident Management NMDOT District Maintenance (EM to MCM)

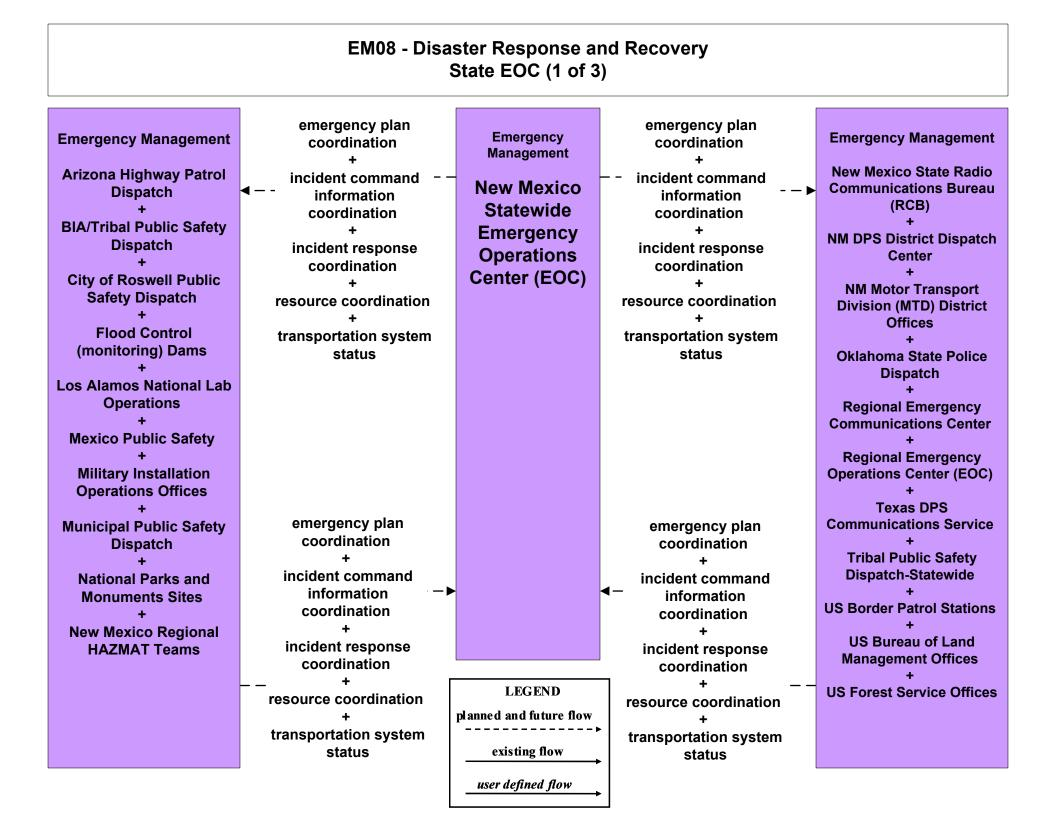


EM01 - Emergency Call-Taking and Dispatch Regional PSAPs (1 of 2)



EM01 - Emergency Call-Taking and Dispatch NM State Radio Communications Bureau (RCB)





EM08 - Disaster Response and Recovery Regional EOC (1 of 3)						
Emergency Management	emergency plan coordination +	Emergency Management	emergency plan coordination	Emergency Management		
Arizona Highway Patrol Dispatch + BIA/Tribal Public Safety	incident command	Regional Emergency Operations	+ incident command information coordination +	New Mexico State Radio Communications Bureau (RCB) +		
Dispatch + City of Roswell Public Safety Dispatch	incident response coordination + resource	Center (EOC)	incident response coordination + resource coordination	NM DPS District Dispatch Center + NM Motor Transport Divisio		
+ Colorado State Police Dispatch +	coordination + transportation system status		+ transportation system status	(MTD) District Offices + Oklahoma State Police Dispatch		
Flood Control (monitoring) Dams + Los Alamos National Lab				+ Private Ambulance Provide Dispatch-Statewide +		
Operations + Mexico Customs and Border Patrol +	emergency plan coordination		emergency plan	Private HAZMAT Response Providers + Regional Emergency Communications Center		
Mexico Public Safety + /ilitary Installation Operations Offices	+ incident command information coordination→	•	coordination + incident command ■ information	+ Texas DPS Communication Service +		
+ Municipal Public Safety Dispatch +	+ incident response coordination +		coordination + incident response coordination	Tribal Public Safety Dispatch-Statewide + US Border Patrol Stations		
National Parks and Monuments Sites + lew Mexico Regional HAZMAT	 resource coordination + 	LEGEND planned and future flow	resource coordination + transportation system	US Bureau of Land Management Offices		
Teams	system status	existing flow	status	US Forest Service Offices		

EM09 - Evacuation and Reentry Management Regional EOC (1 of 2)

