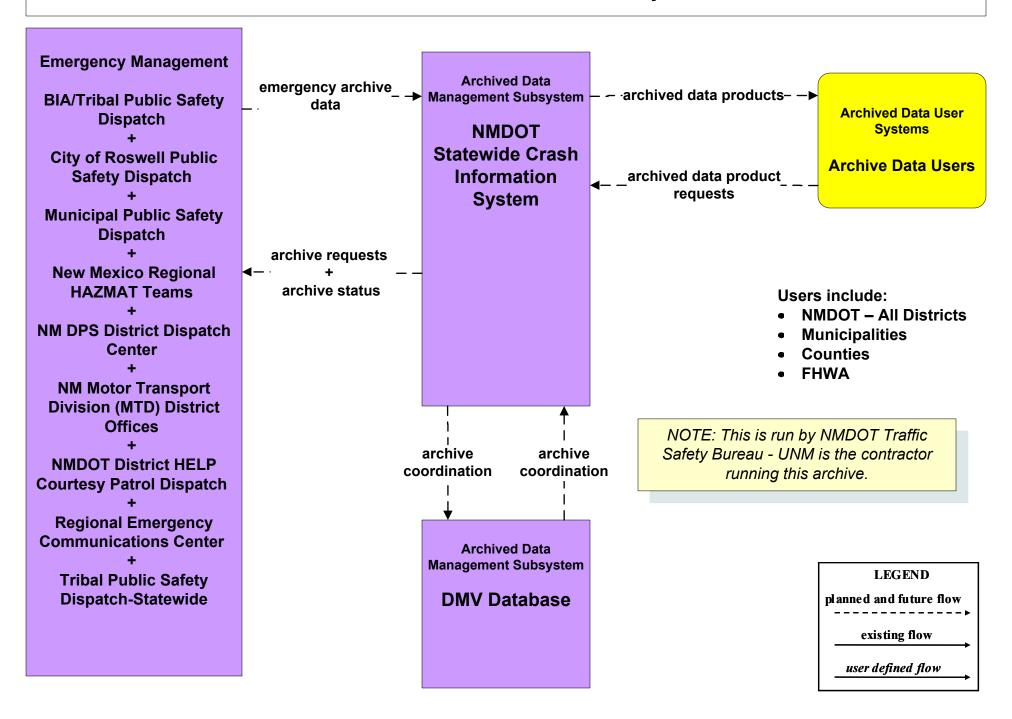
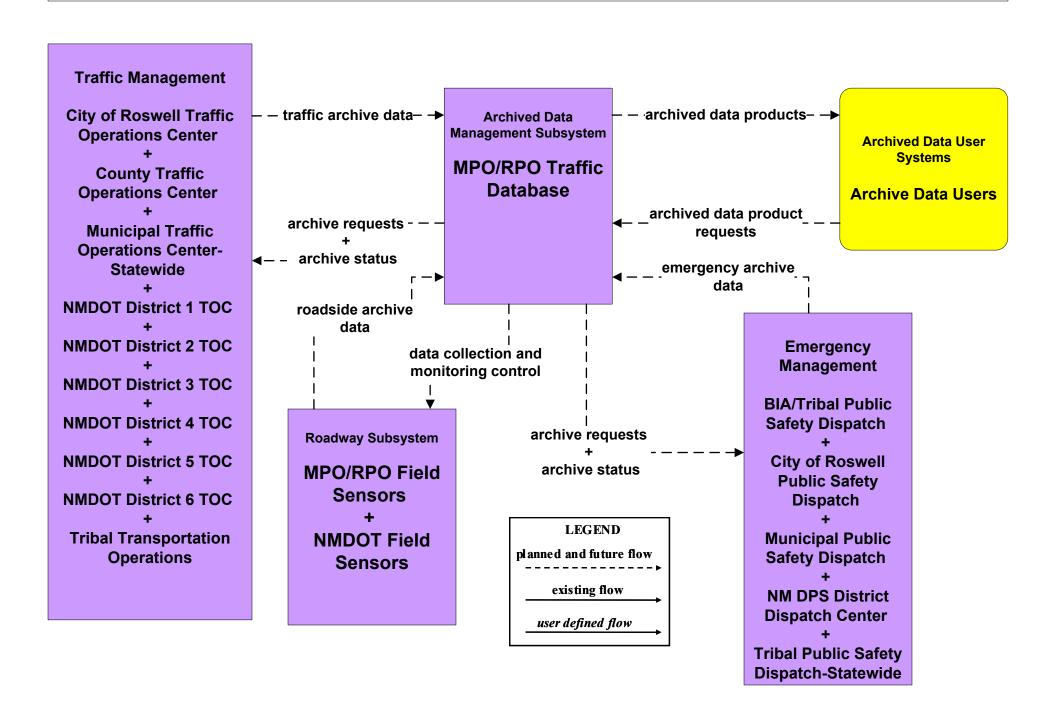
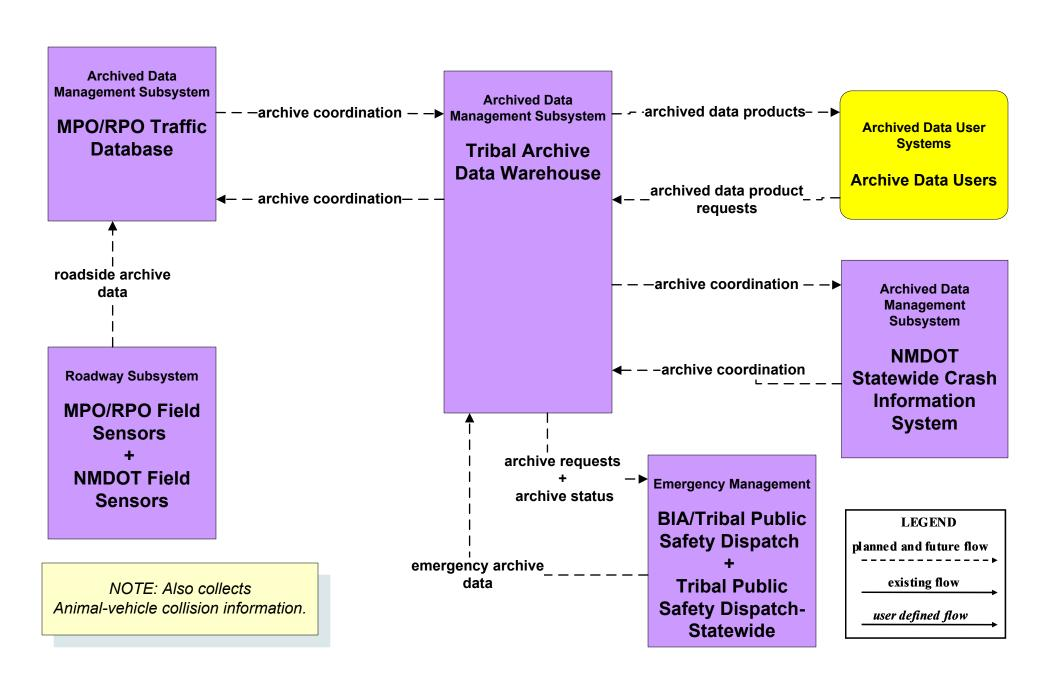
AD1 - ITS Data Mart NMDOT Statewide Crash Information System



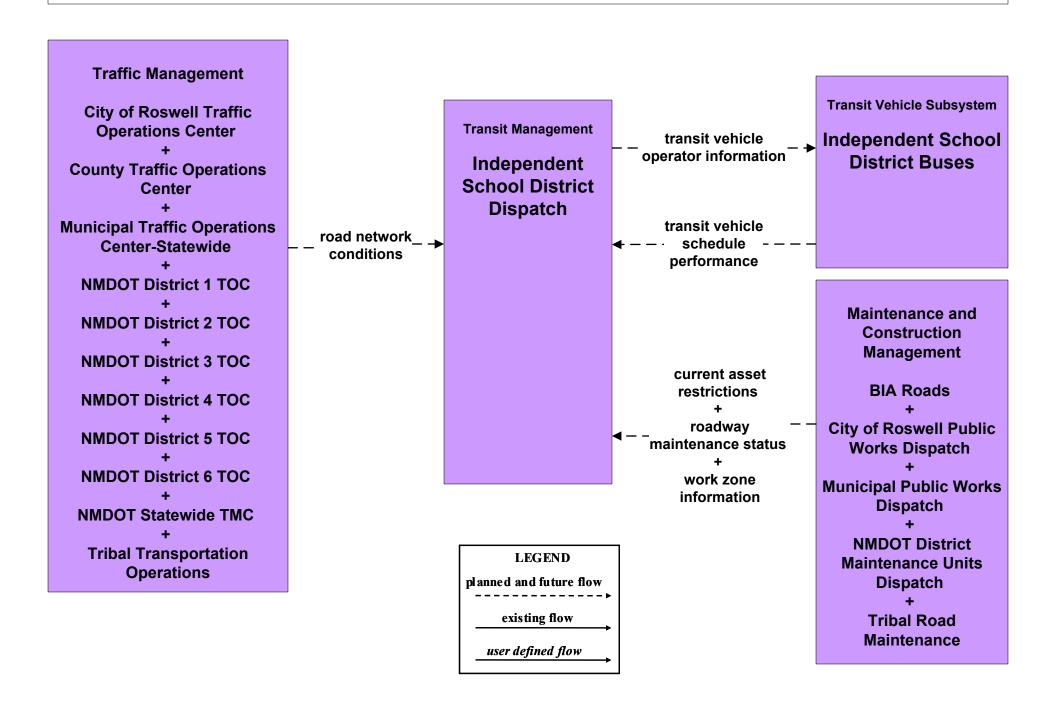
AD1 - ITS Data Mart MPO/RPO Traffic Database



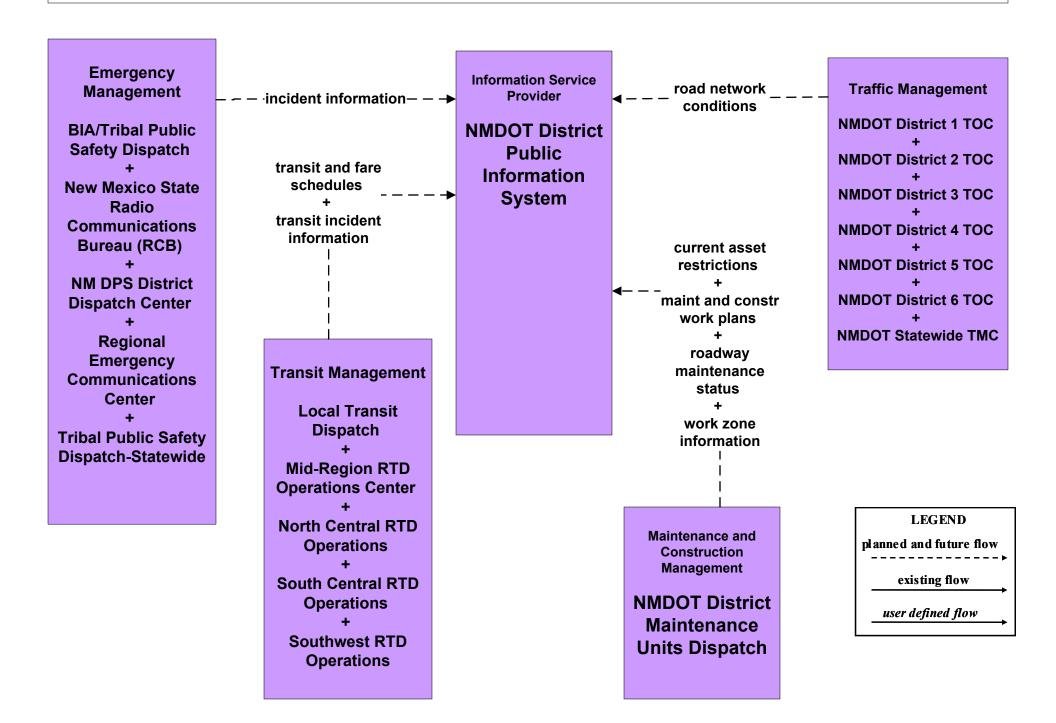
AD1 - ITS Data Mart Tribal



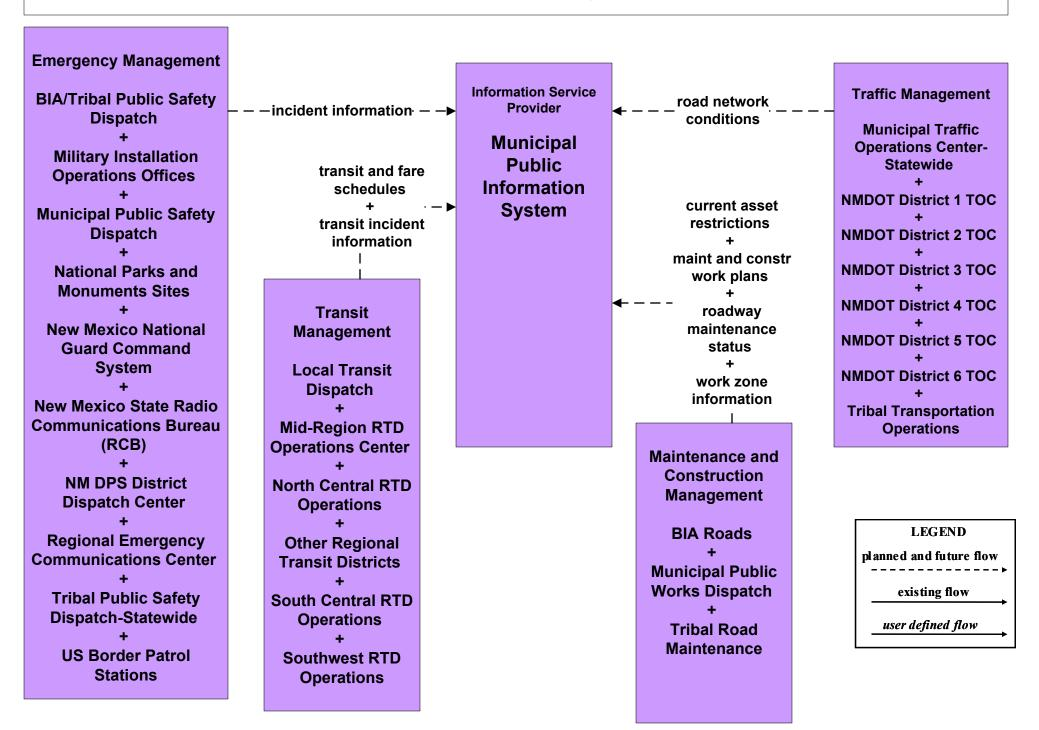
APTS2 - Transit Fixed-Route Operations Independent School Districts



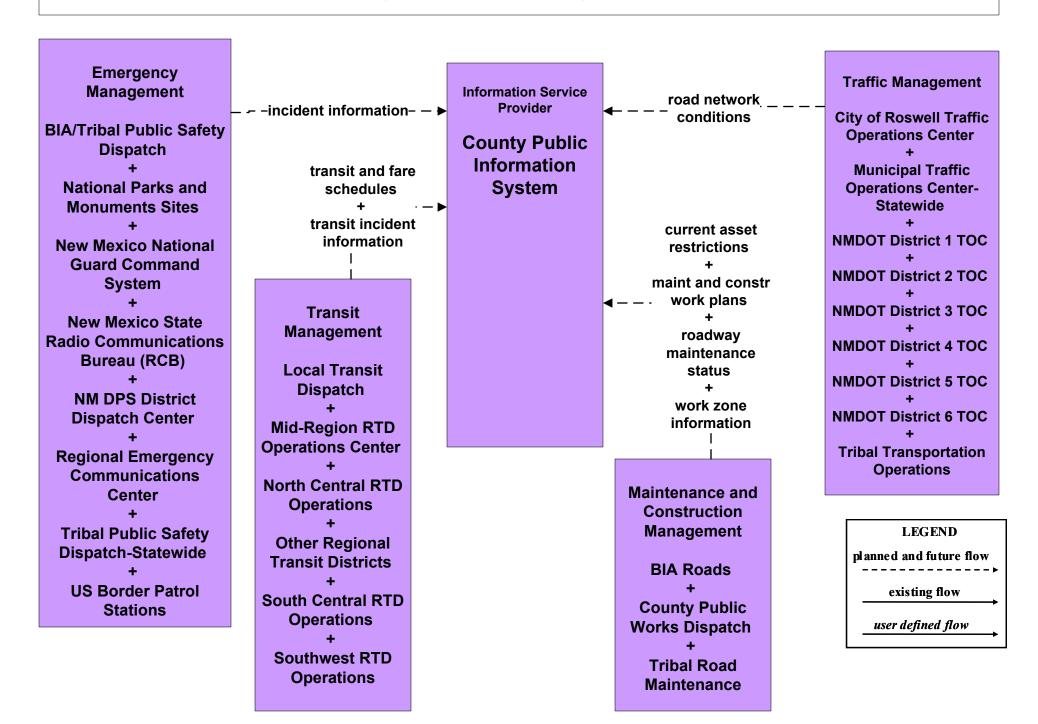
ATIS1 - Broadcast Traveler Information NMDOT District Public Information System (Inputs)



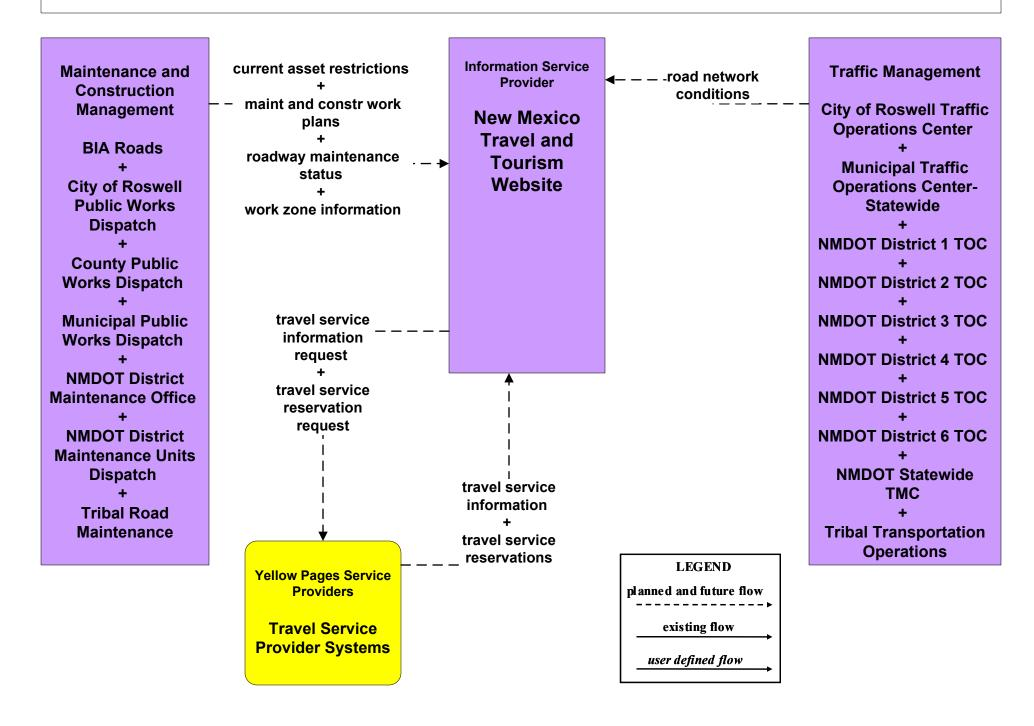
ATIS1 - Broadcast Traveler Information Municipal Public Information System (Inputs)



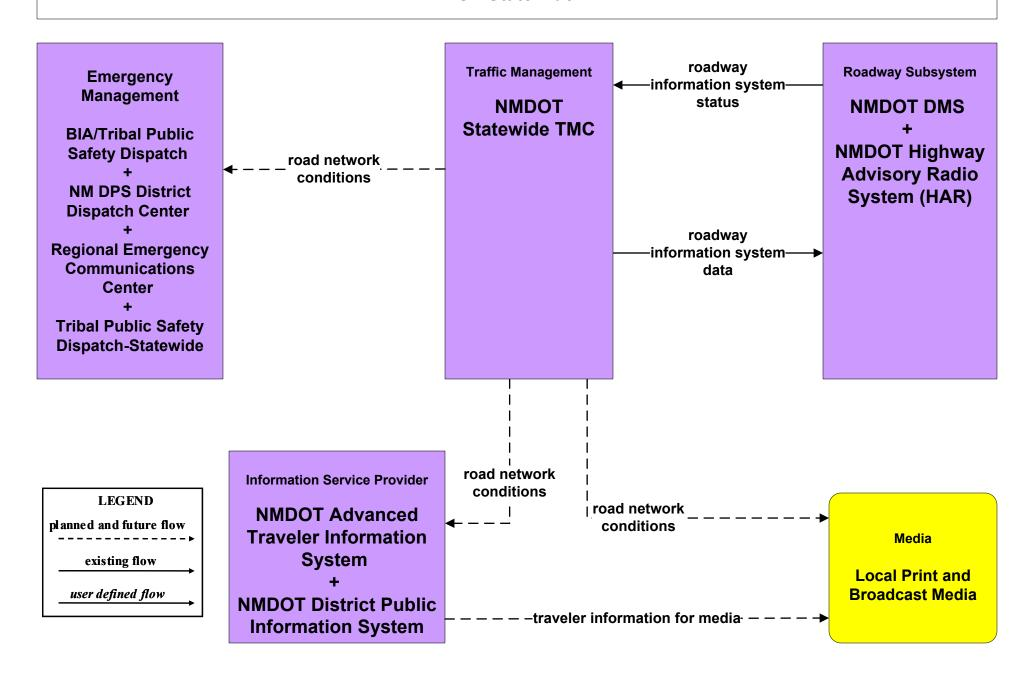
ATIS1 - Broadcast Traveler Information County Public Information System (Inputs)



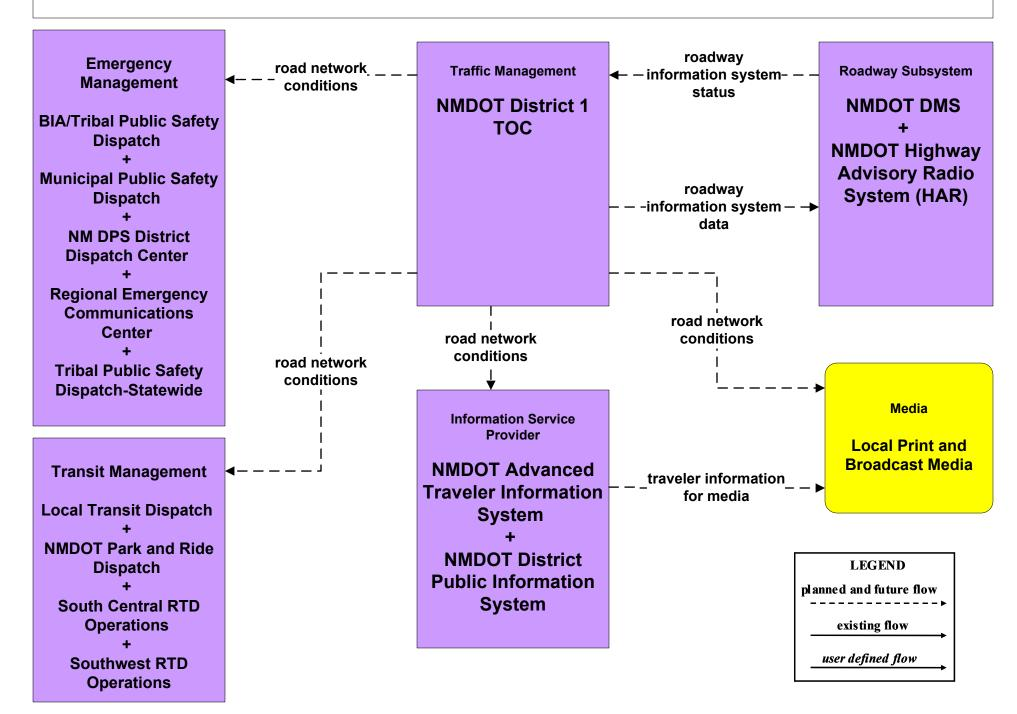
ATIS2 - Interactive Traveler Information New Mexico Travel and Tourism (Inputs) (1 of 3)



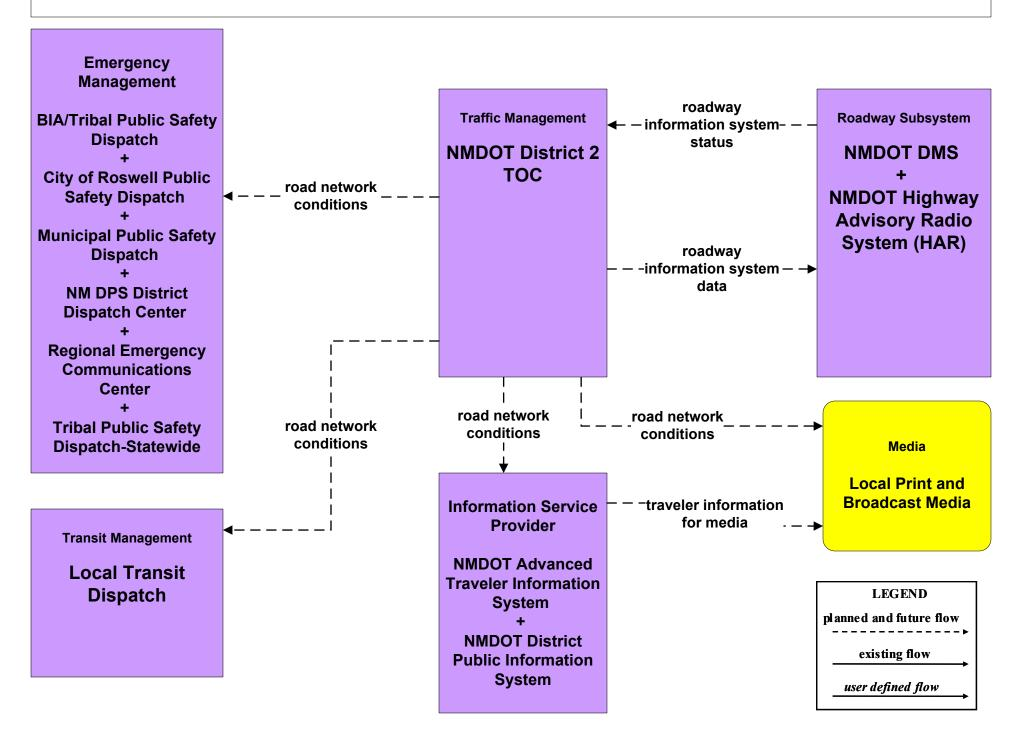
ATMS06 - Traffic Information Dissemination NMDOT Statewide TMC



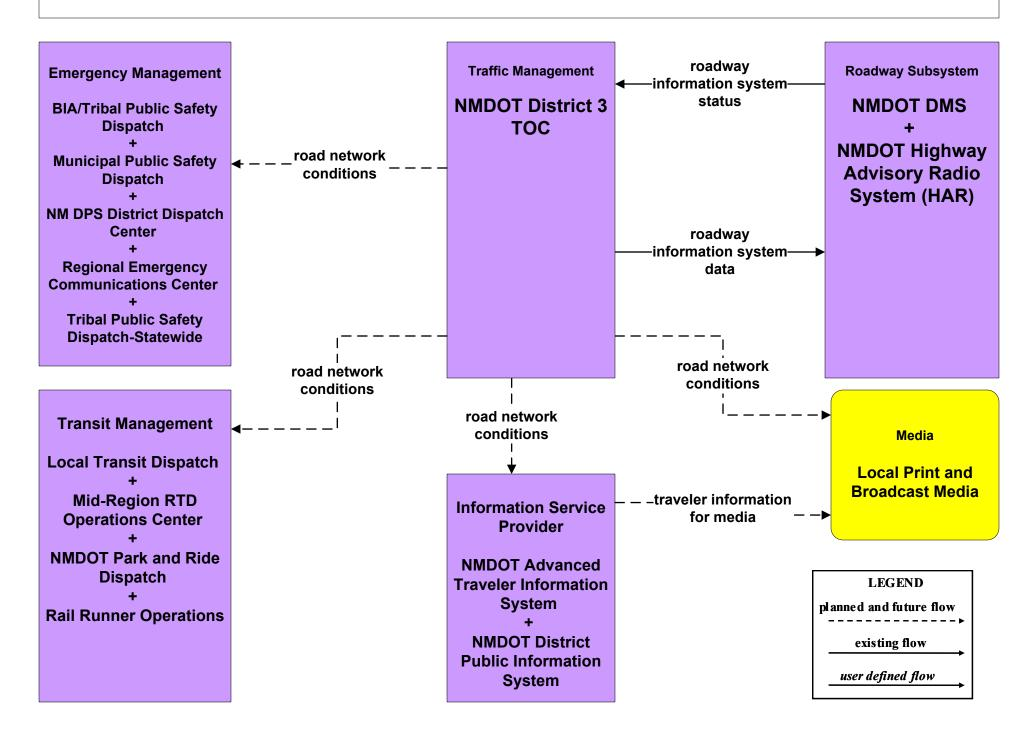
ATMS06 - Traffic Information Dissemination NMDOT District 1 TOC



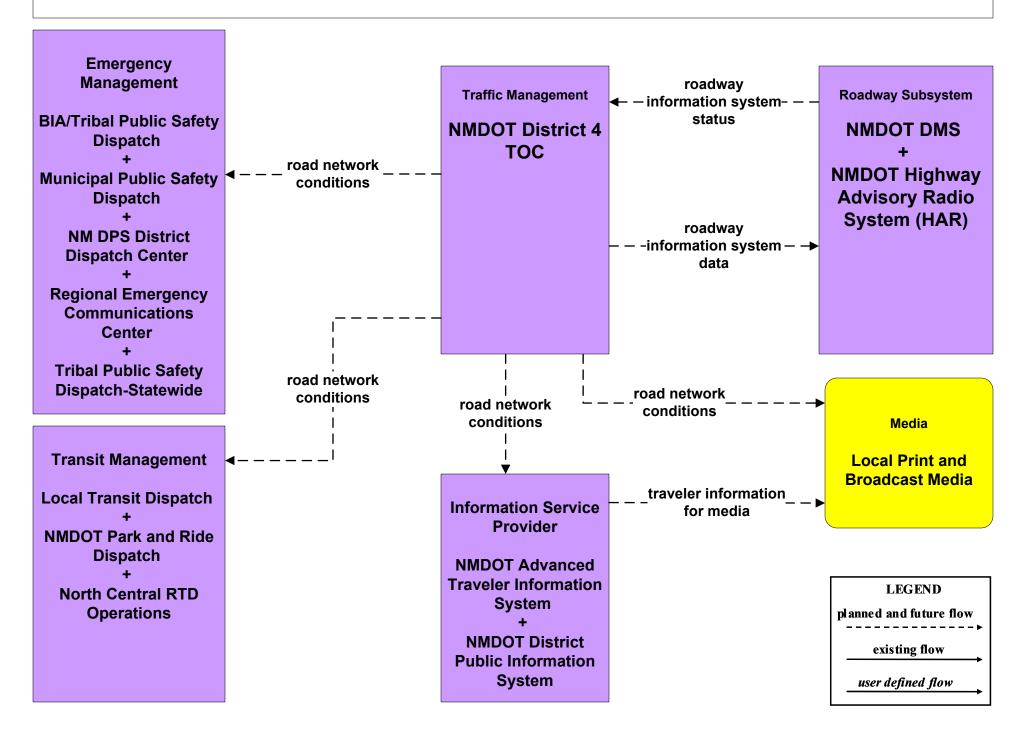
ATMS06 - Traffic Information Dissemination NMDOT District 2 TOC



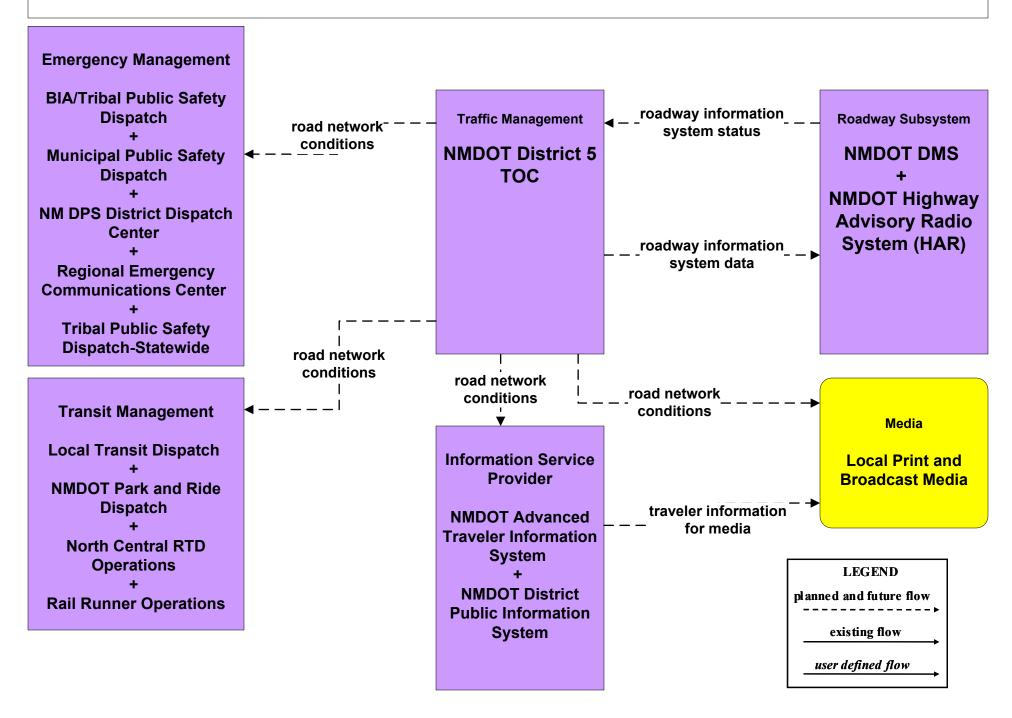
ATMS06 - Traffic Information Dissemination NMDOT District 3 TOC



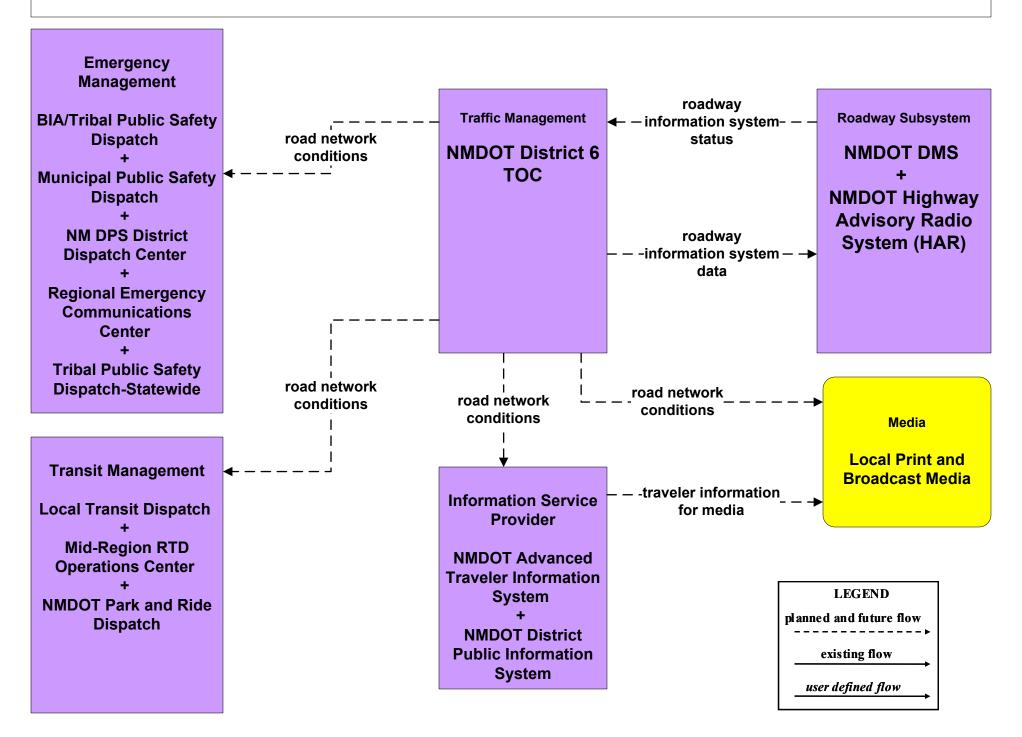
ATMS06 - Traffic Information Dissemination NMDOT District 4 TOC



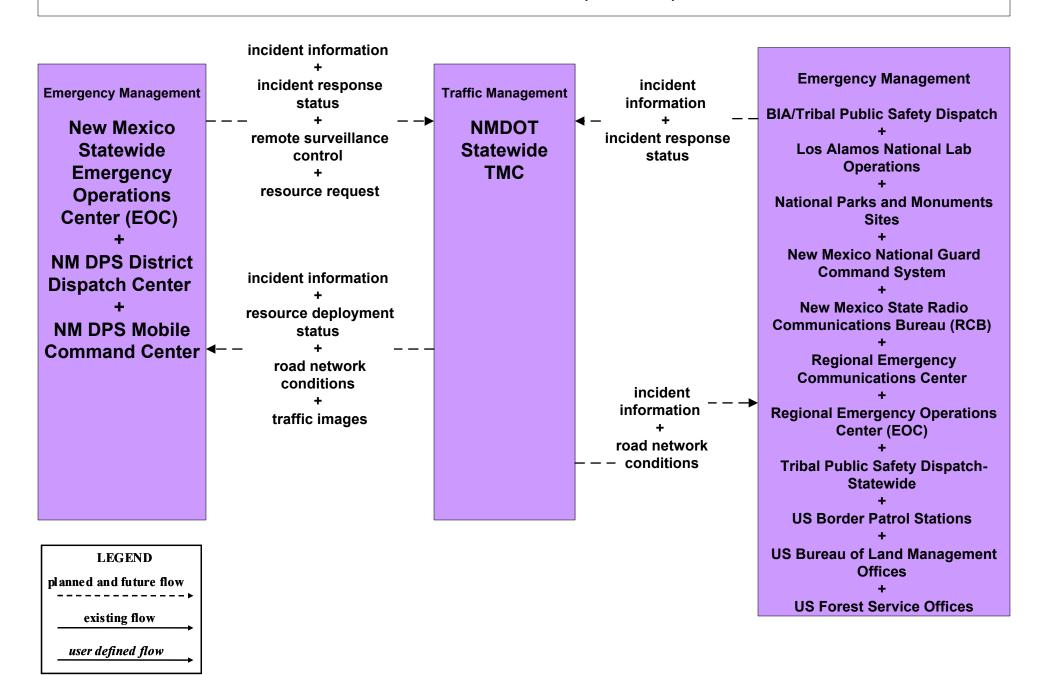
ATMS06 - Traffic Information Dissemination NMDOT District 5 TMC



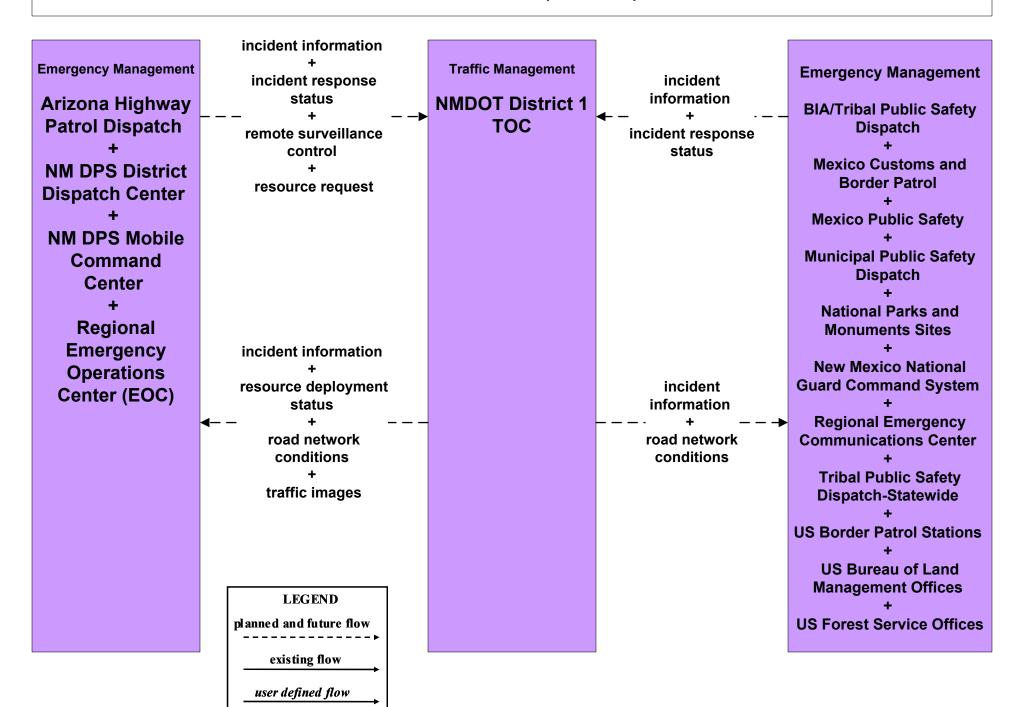
ATMS06 - Traffic Information Dissemination NMDOT District 6 TOC



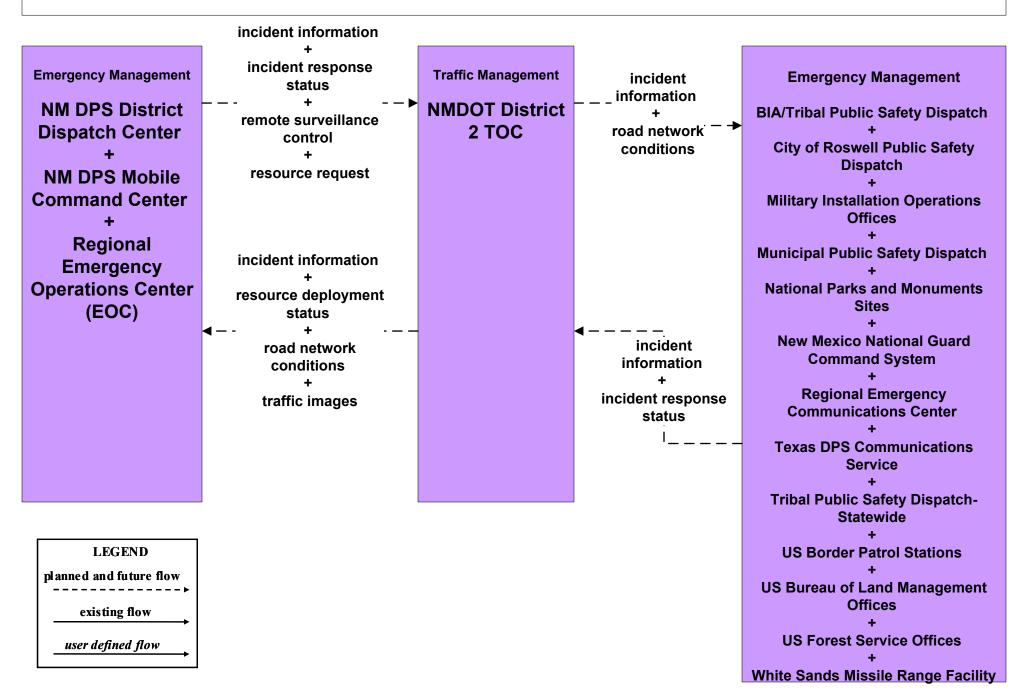
ATMS08 - Incident Management NMDOT Statewide TMC (TM to EM)



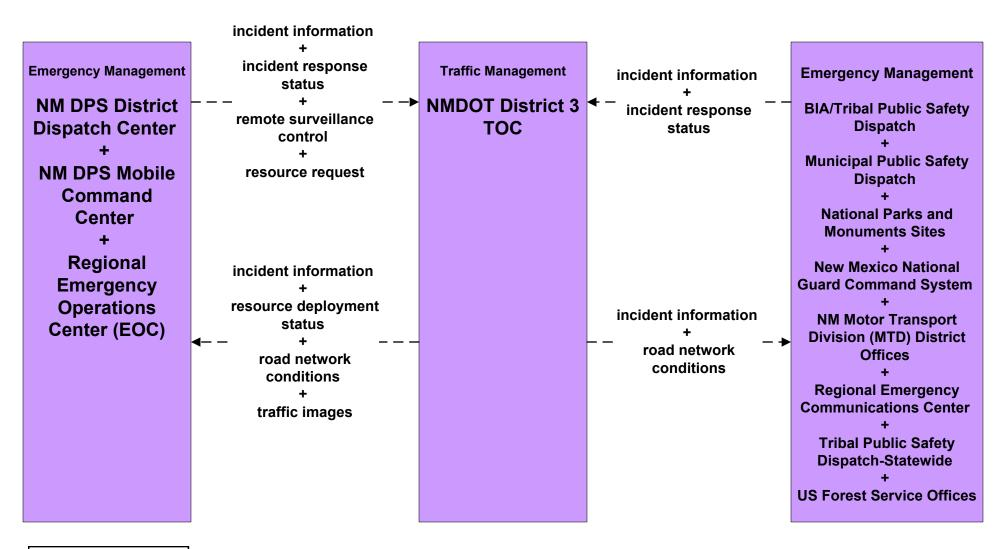
ATMS08 - Incident Management NMDOT District 1 (TM to EM)

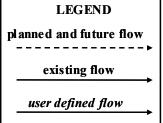


ATMS08 - Incident Management NMDOT District 2 (TM to EM)

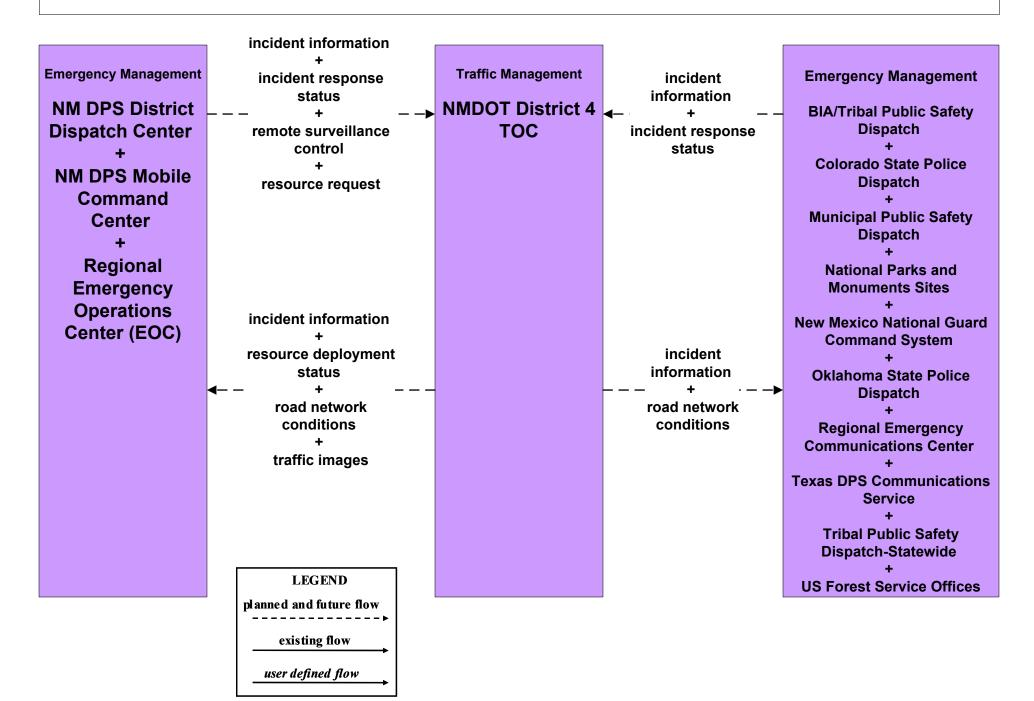


ATMS08 - Incident Management NMDOT District 3 (TM to EM)

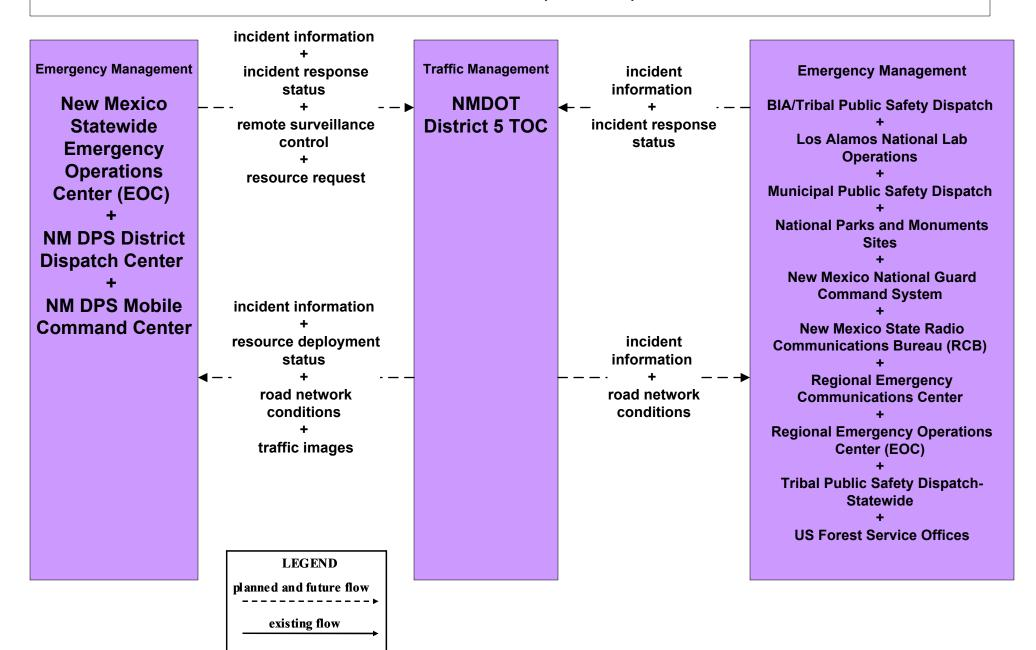




ATMS08 - Incident Management NMDOT District 4 (TM to EM)

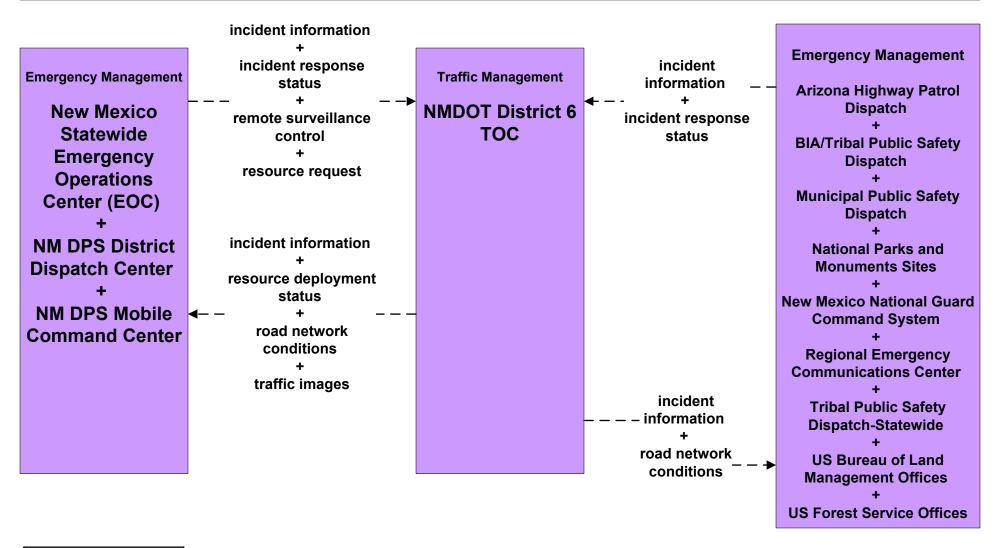


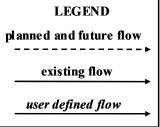
ATMS08 - Incident Management NMDOT District 5 (TM to EM)



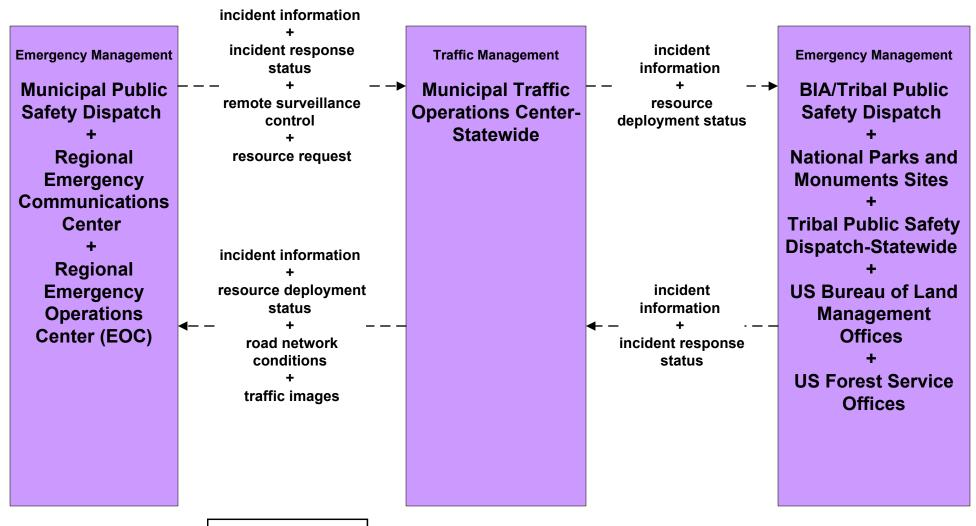
user defined flow

ATMS08 - Incident Management NMDOT District 6 (TM to EM)



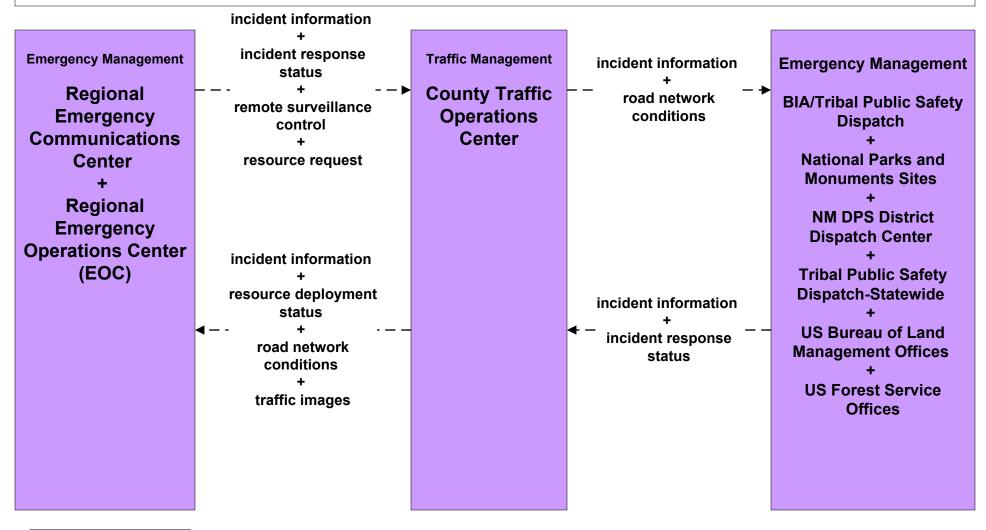


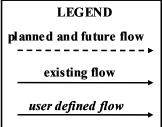
ATMS08 - Incident Management Municipalities (TM to EM)



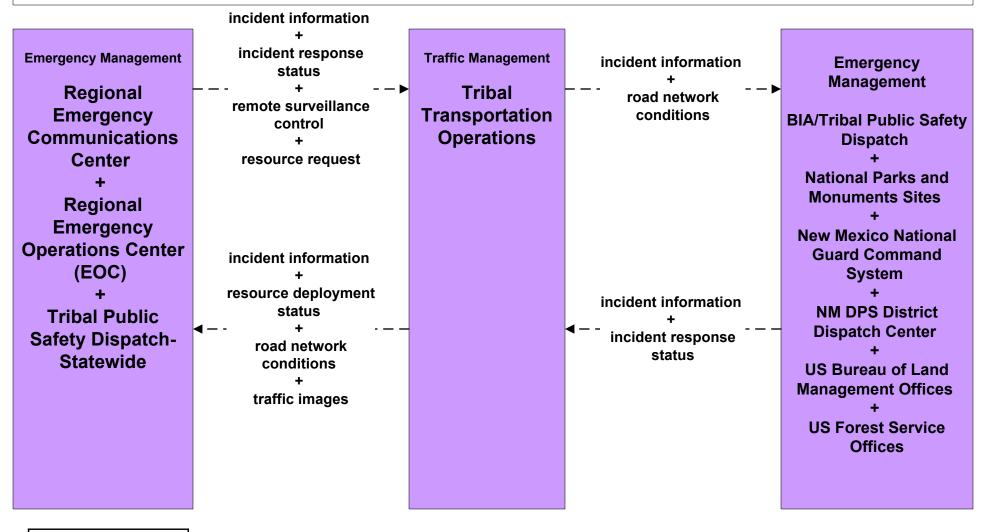
planned and future flow
----existing flow
user defined flow

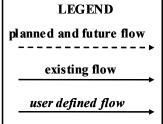
ATMS08 - Incident Management County (TM to EM)



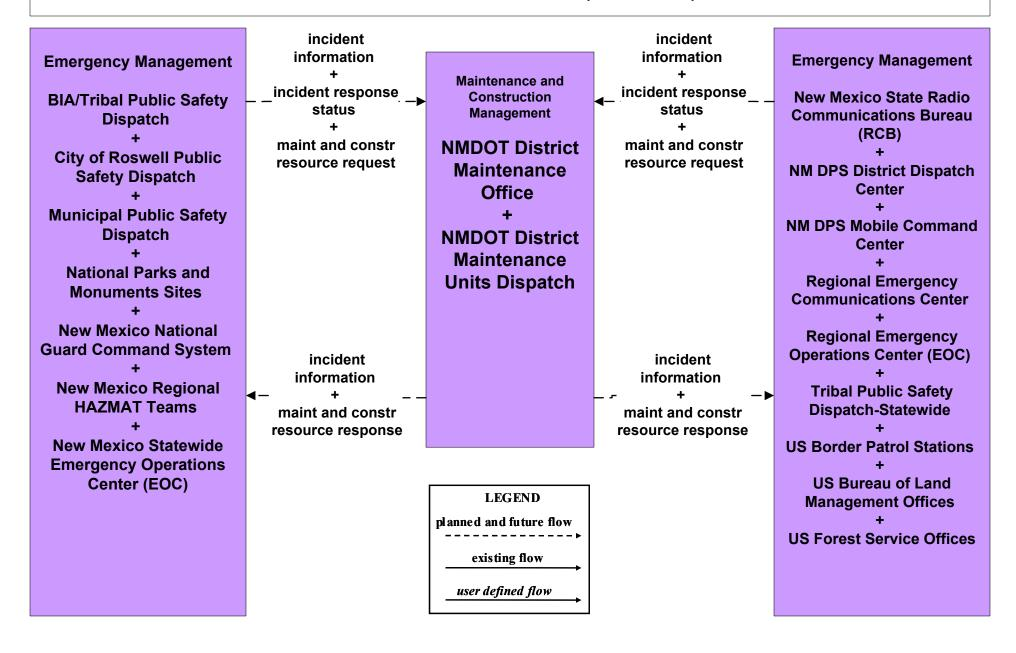


ATMS08 - Incident Management Tribal (TM to EM)

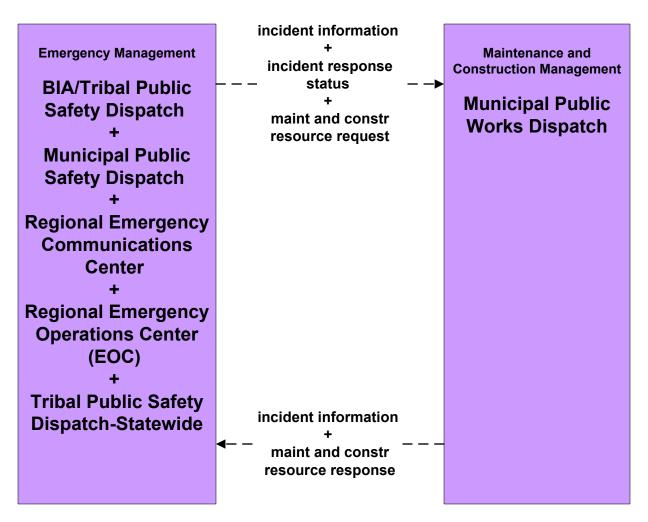


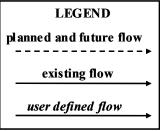


ATMS08 - Incident Management NMDOT District Maintenance (EM to MCM)

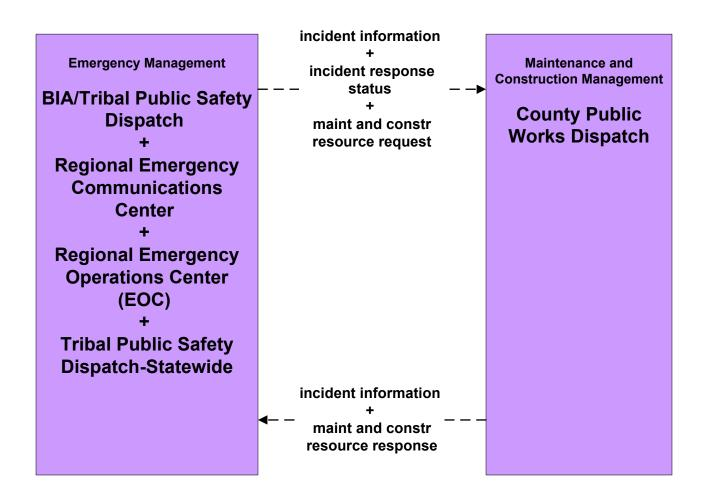


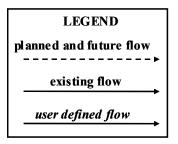
ATMS08 - Incident Management Municipalities (EM to MCM)



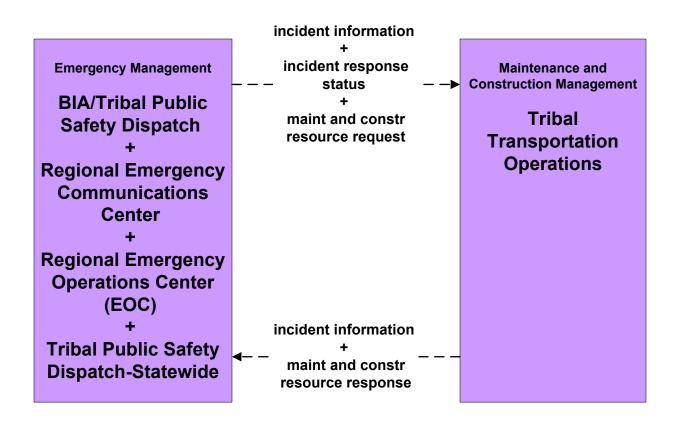


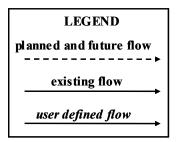
ATMS08 - Incident Management County (EM to MCM)



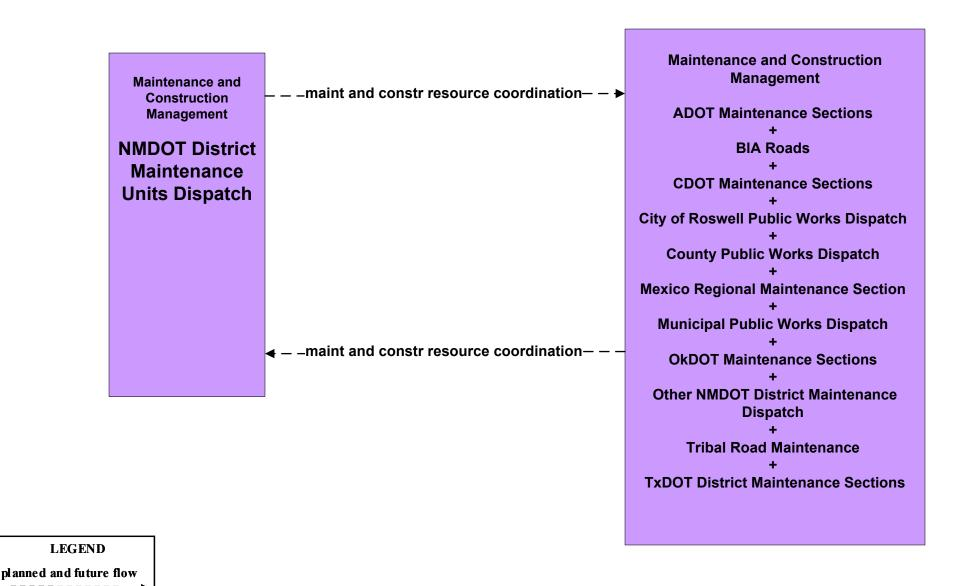


ATMS08 - Incident Management Tribal (EM to MCM)





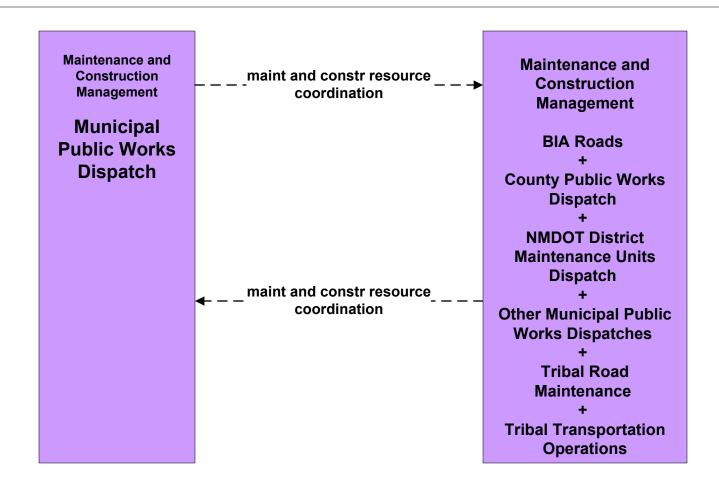
ATMS08 - Incident Management NMDOT District Maintenance (MCM to MCM)

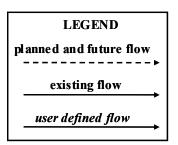


existing flow

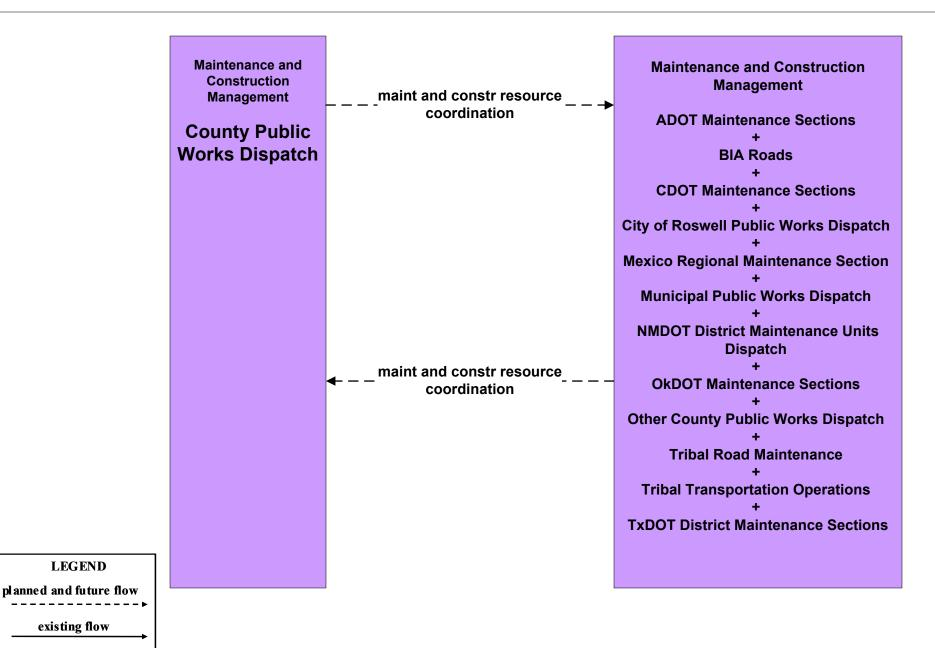
user defined flow

ATMS08 - Incident Management Municipalities (MCM to MCM)



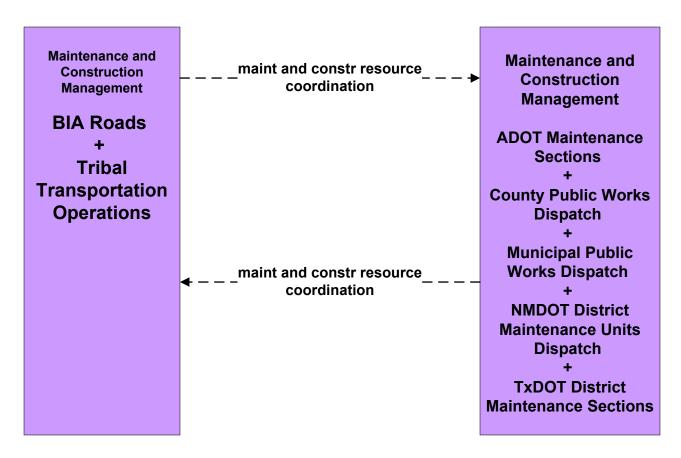


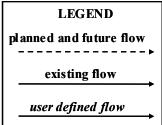
ATMS08 - Incident Management County (MCM to MCM)



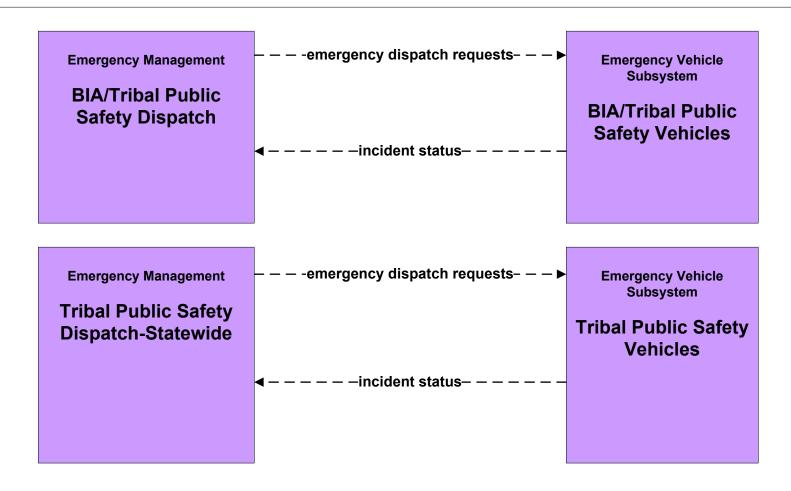
user defined flow

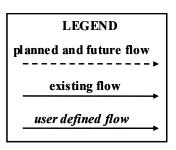
ATMS08 - Incident Management Tribal (MCM to MCM)



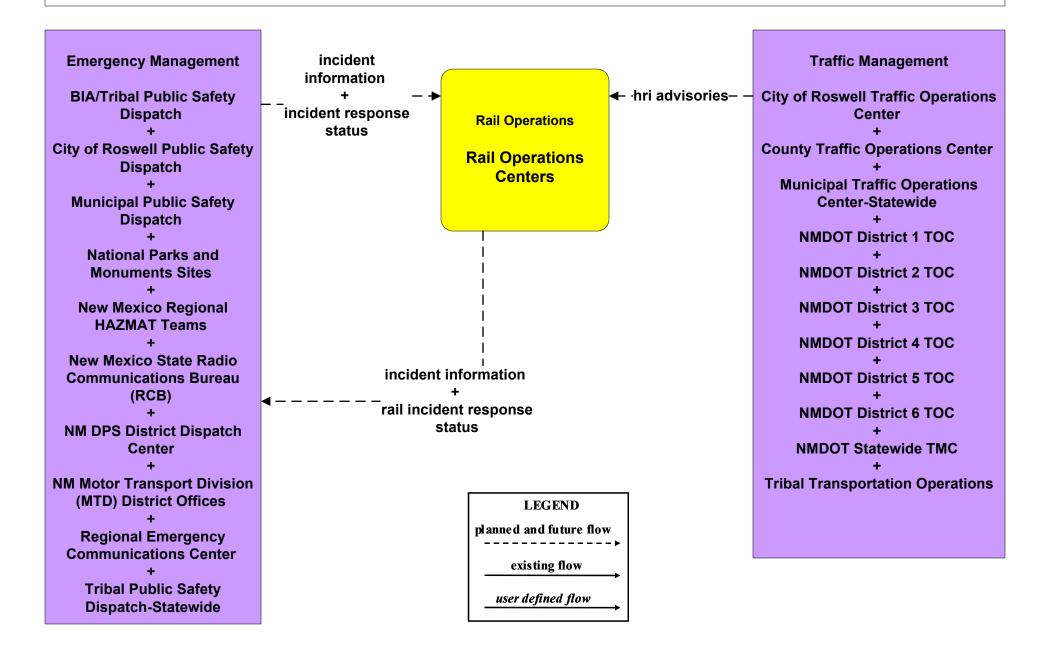


ATMS08 - Incident Management BIA and Tribal (EM to EVS)

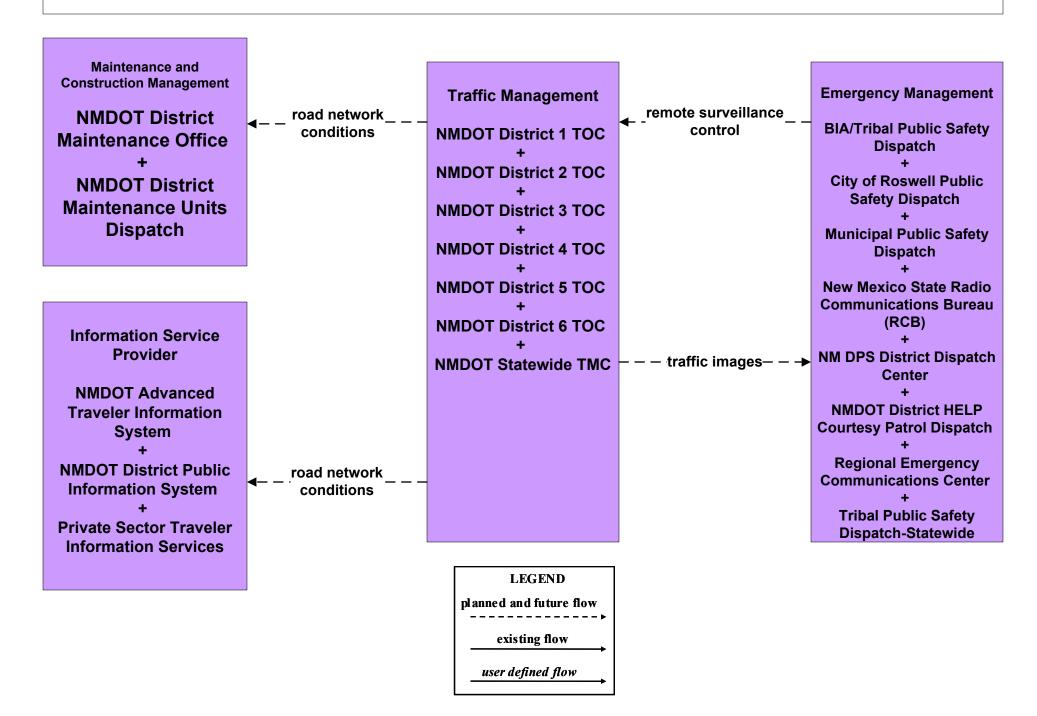




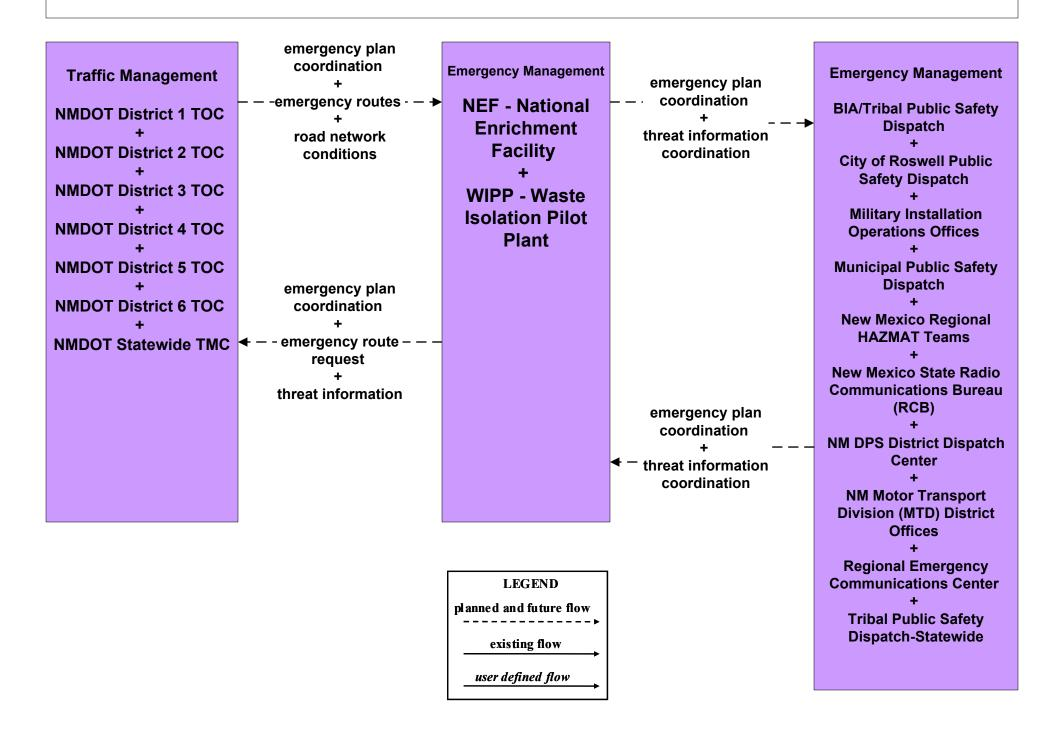
ATMS08 - Incident Management Rail Operations Coordination



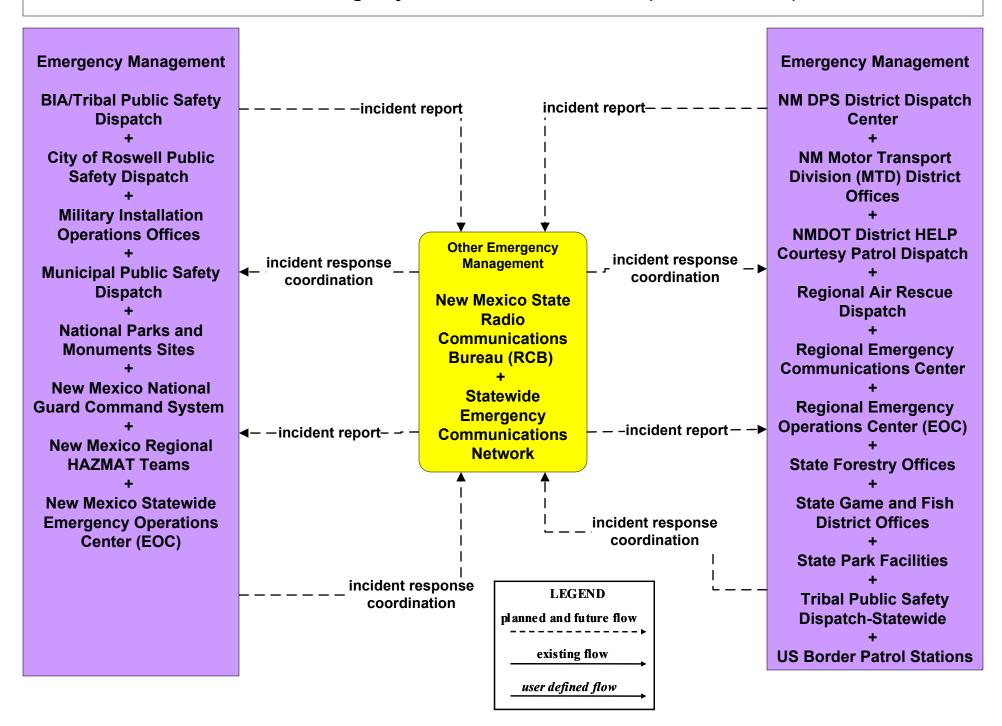
ATMS21 - Roadway Closure Management NMDOT (2 of 2)



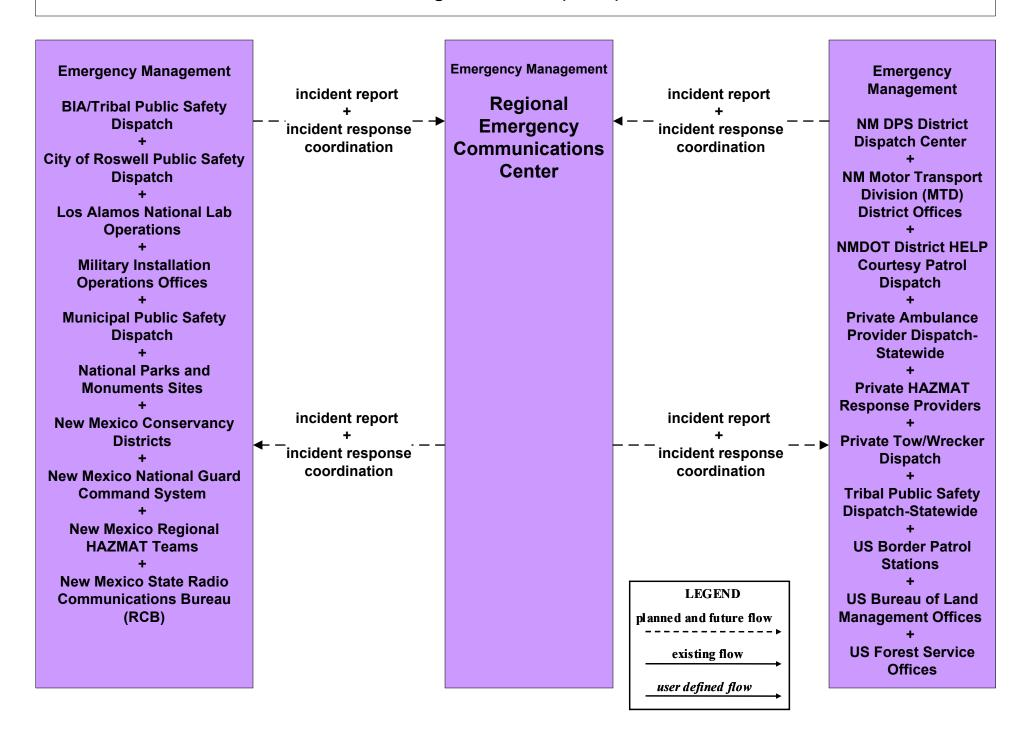
CVO10 - HAZMAT Management NEF / WIPP



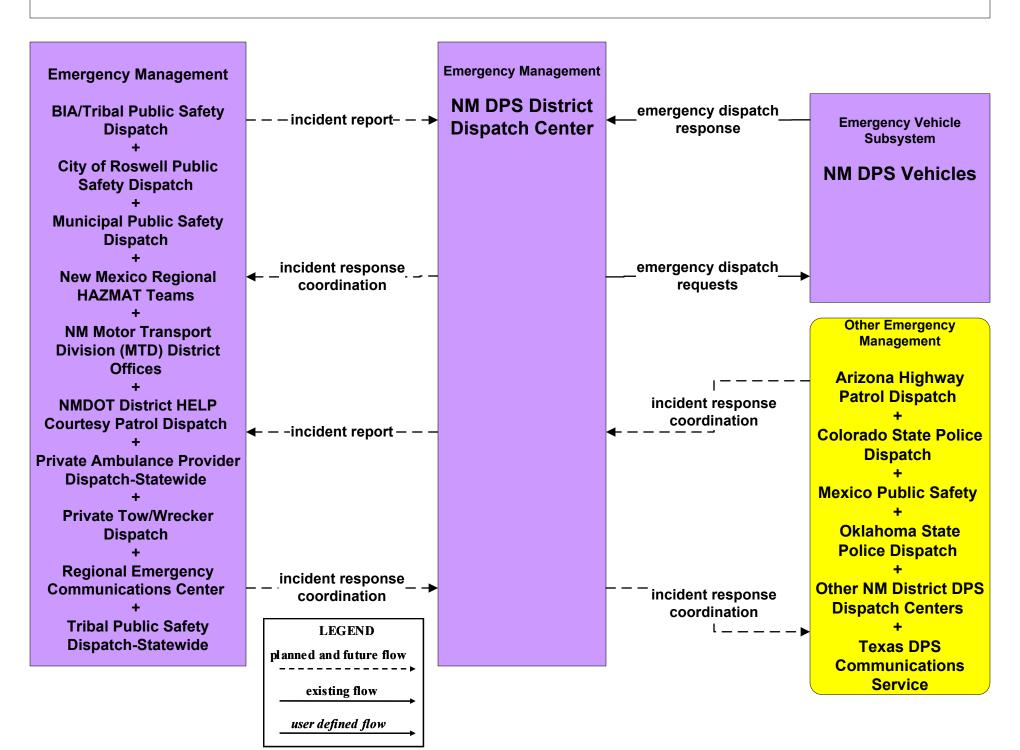
EM01 - Emergency Call-Taking and Dispatch Statewide Emergency Communications Network (EM to Other EM)



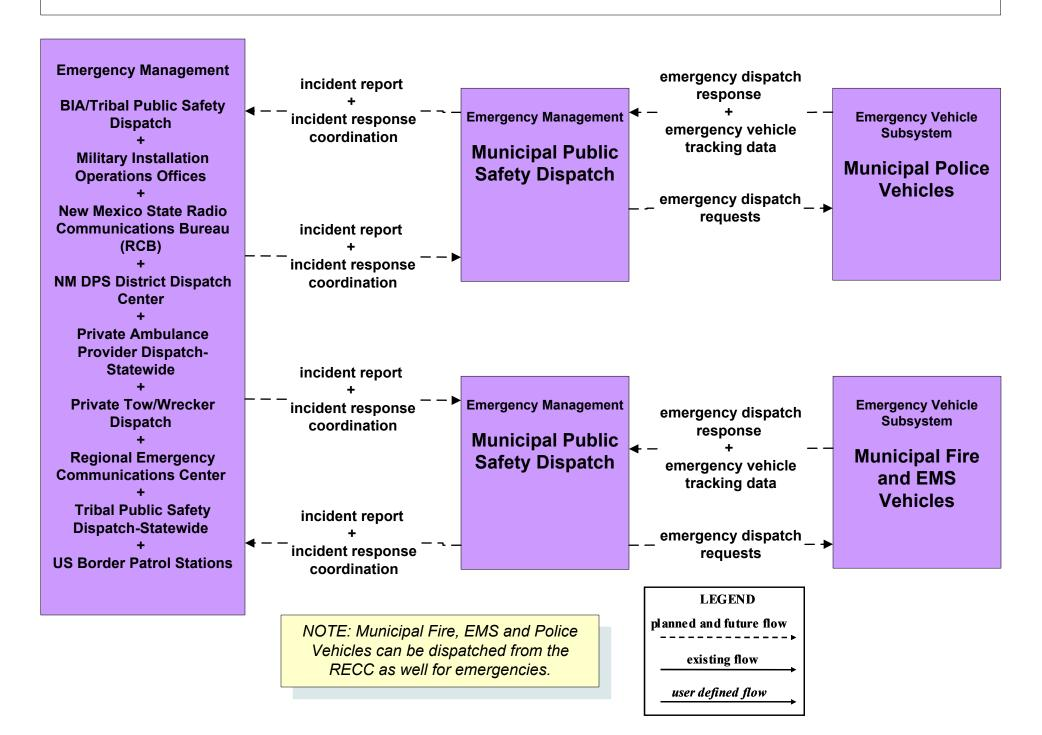
EM01 - Emergency Call-Taking and Dispatch Regional PSAPs (1 of 2)



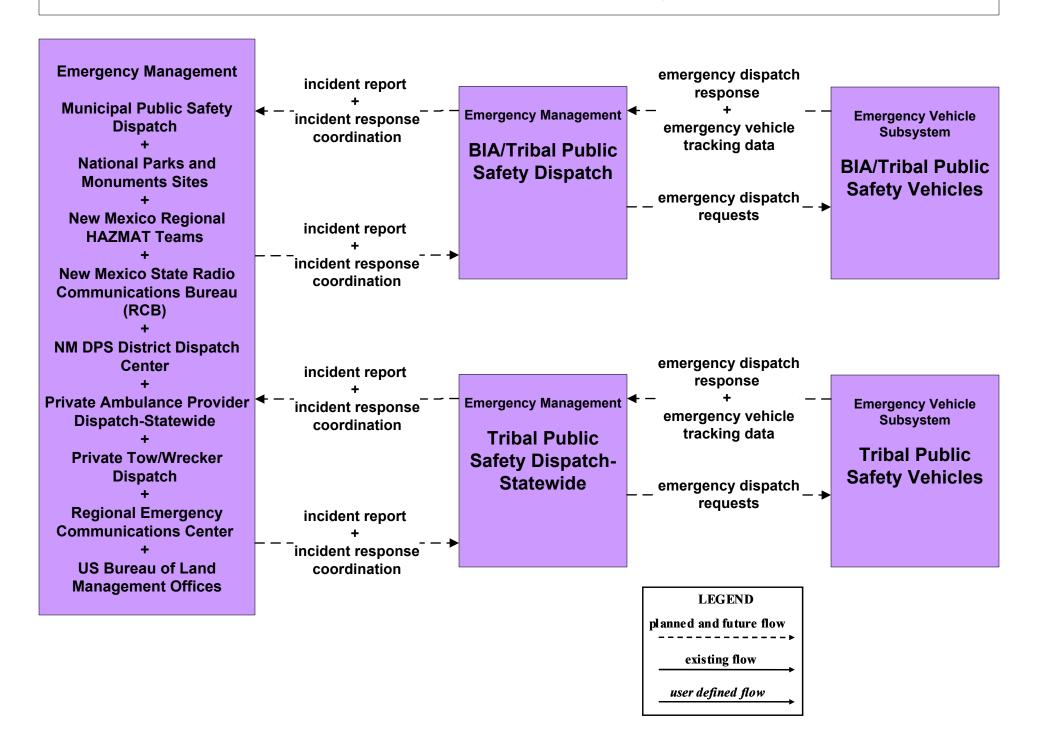
EM01 - Emergency Call-Taking and Dispatch NM DPS



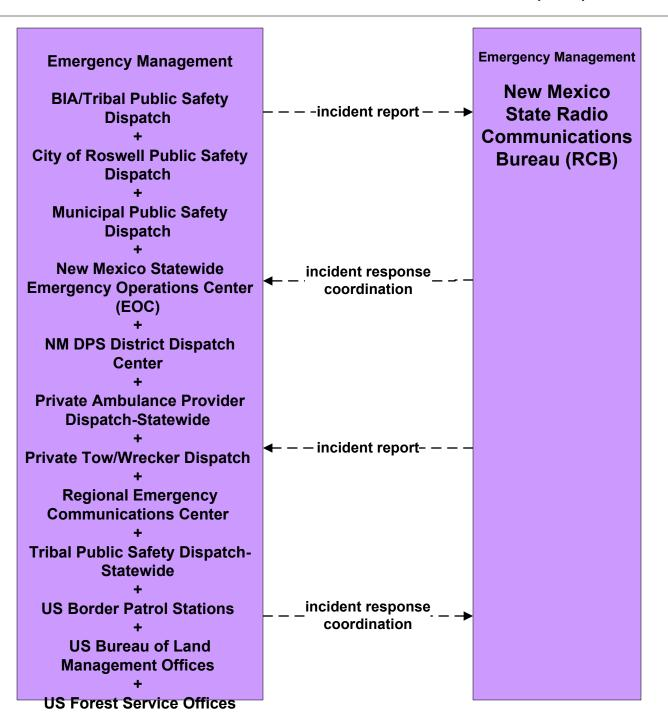
EM01 - Emergency Call-Taking and Dispatch Municipalities

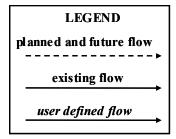


EM01 - Emergency Call-Taking and Dispatch BIA/Tribal and Tribal Public Safety

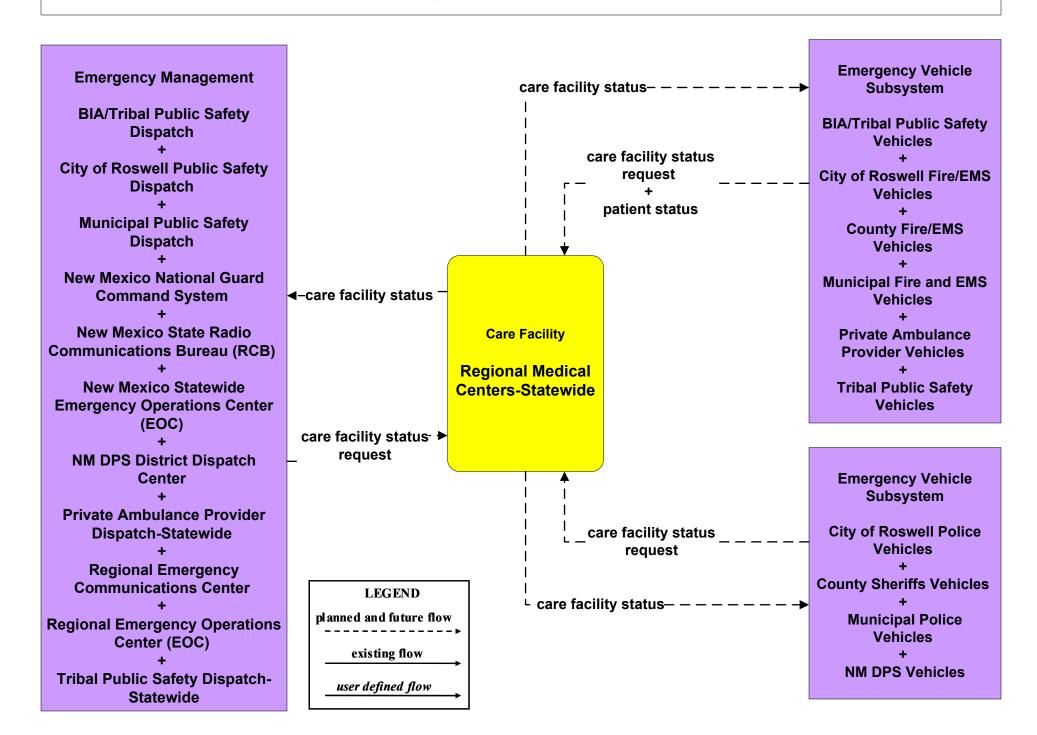


EM01 - Emergency Call-Taking and Dispatch NM State Radio Communications Bureau (RCB)

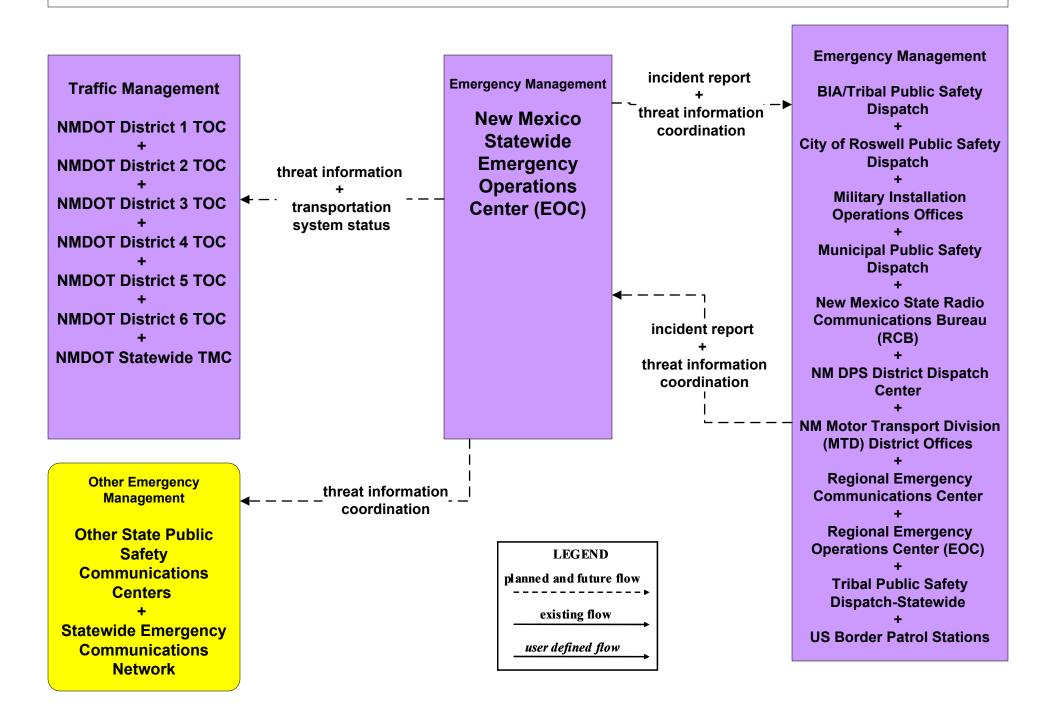




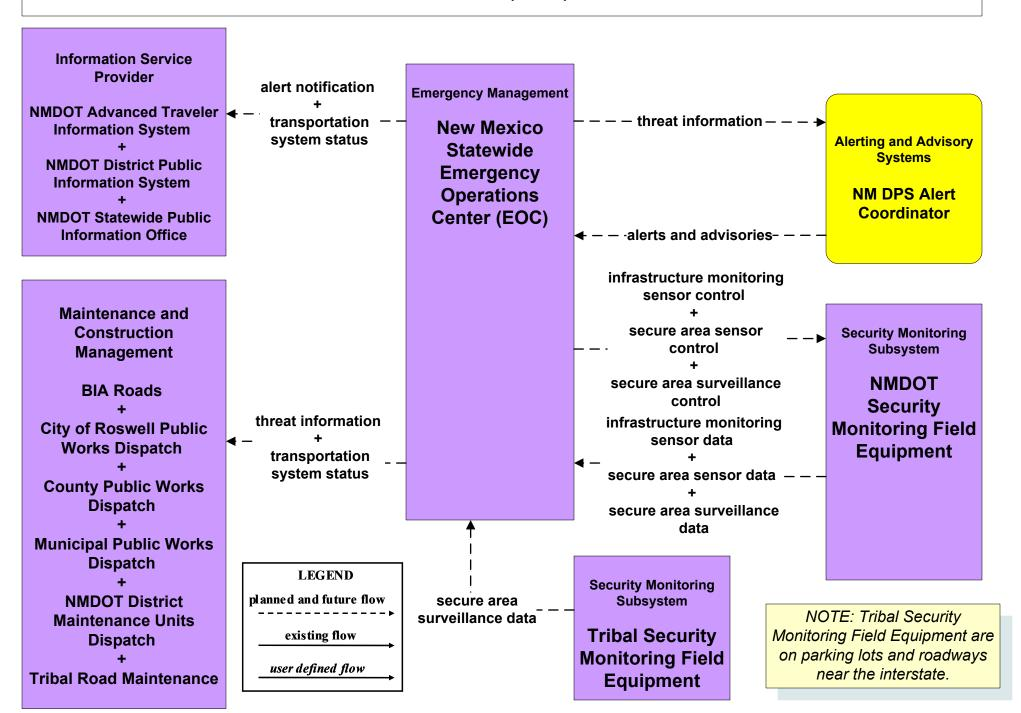
EM02 - Emergency Routing Regional Medical Centers



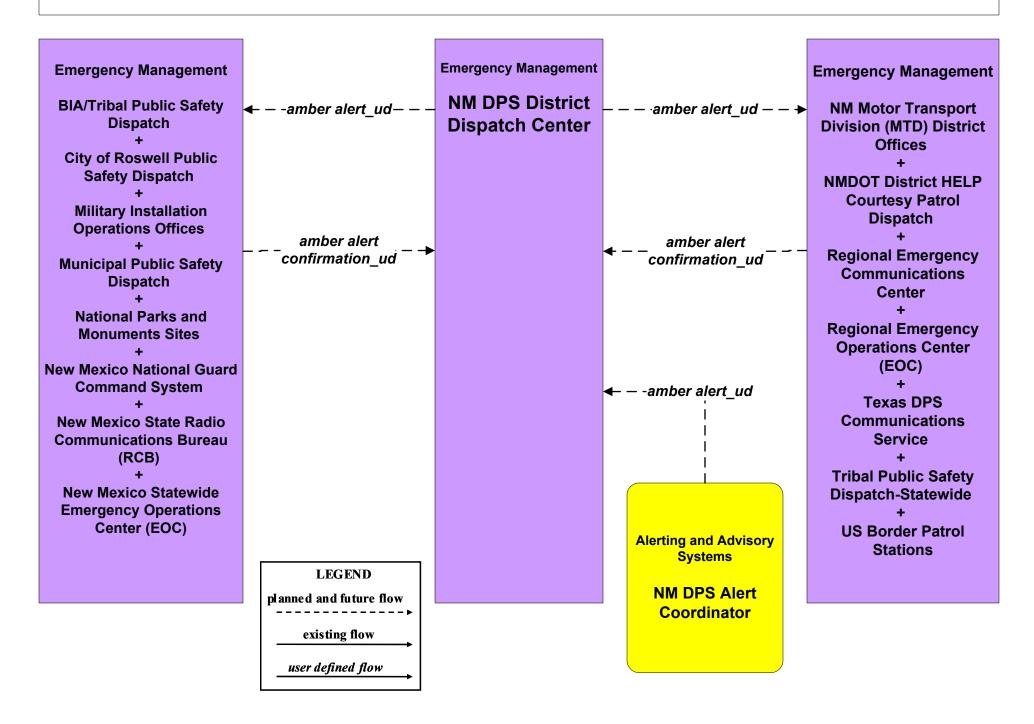
EM05 - Transportation Infrastructure Protection NMDOT (1 of 2)



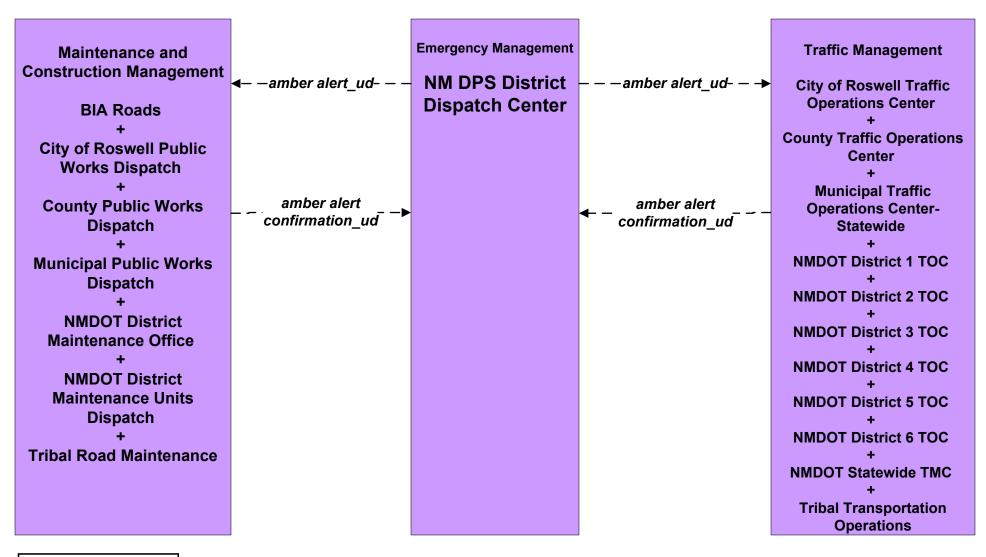
EM05 - Transportation Infrastructure Protection NMDOT (2 of 2)

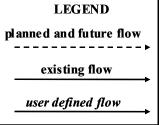


EM06 - Wide Area Alert Amber Alert (2 of 3)

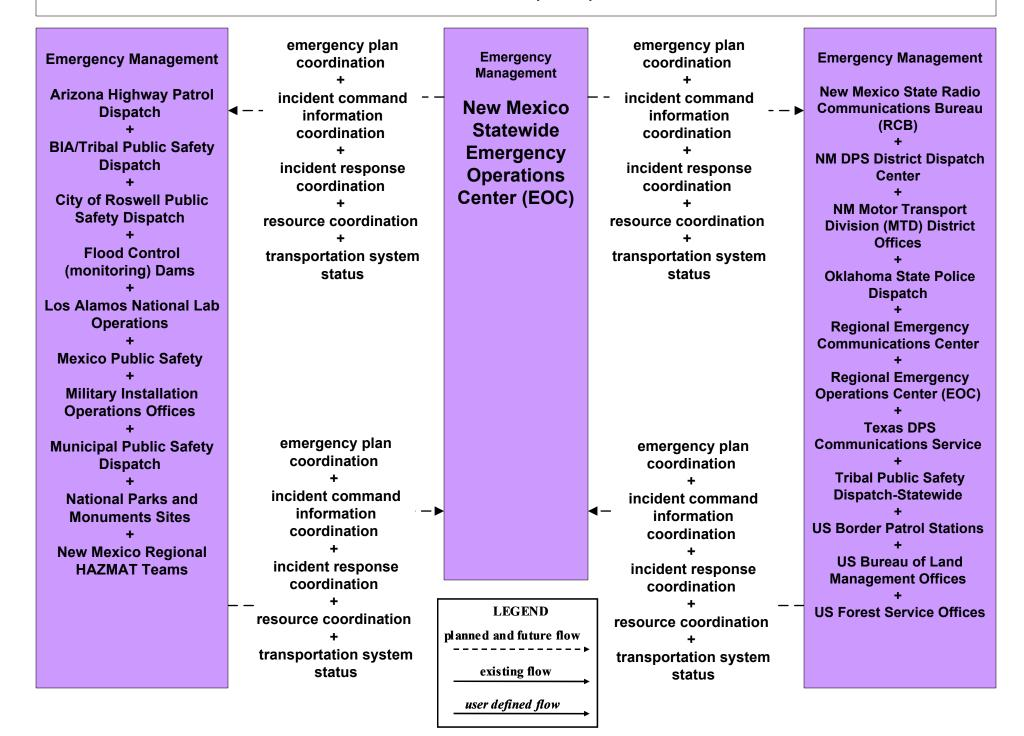


EM06 - Wide Area Alert Amber Alert (3 of 3)

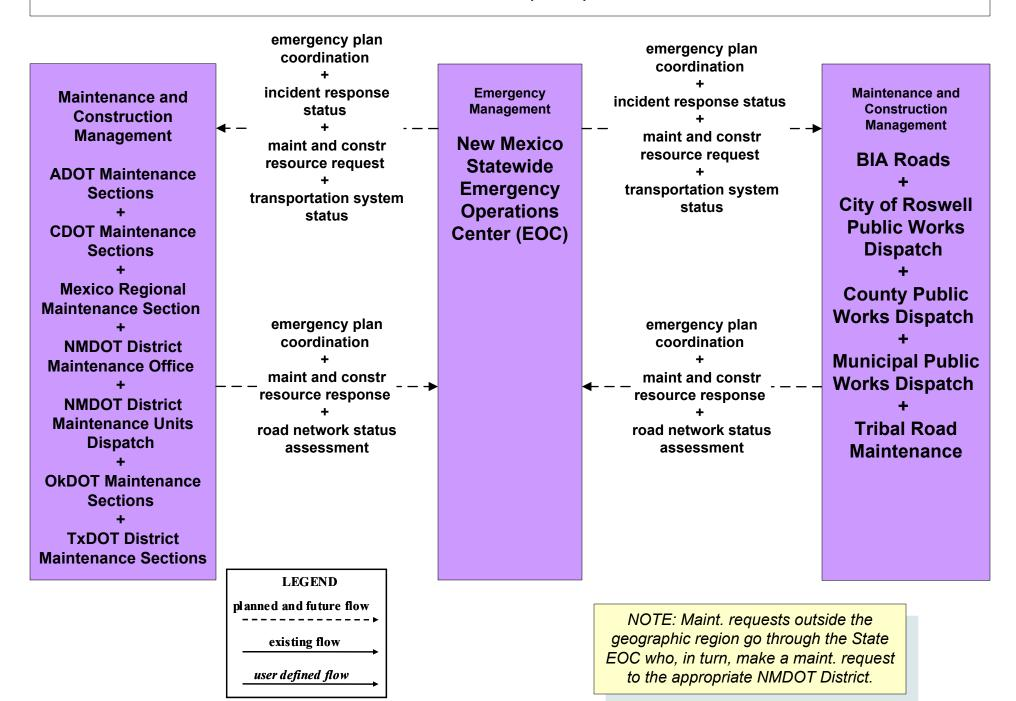




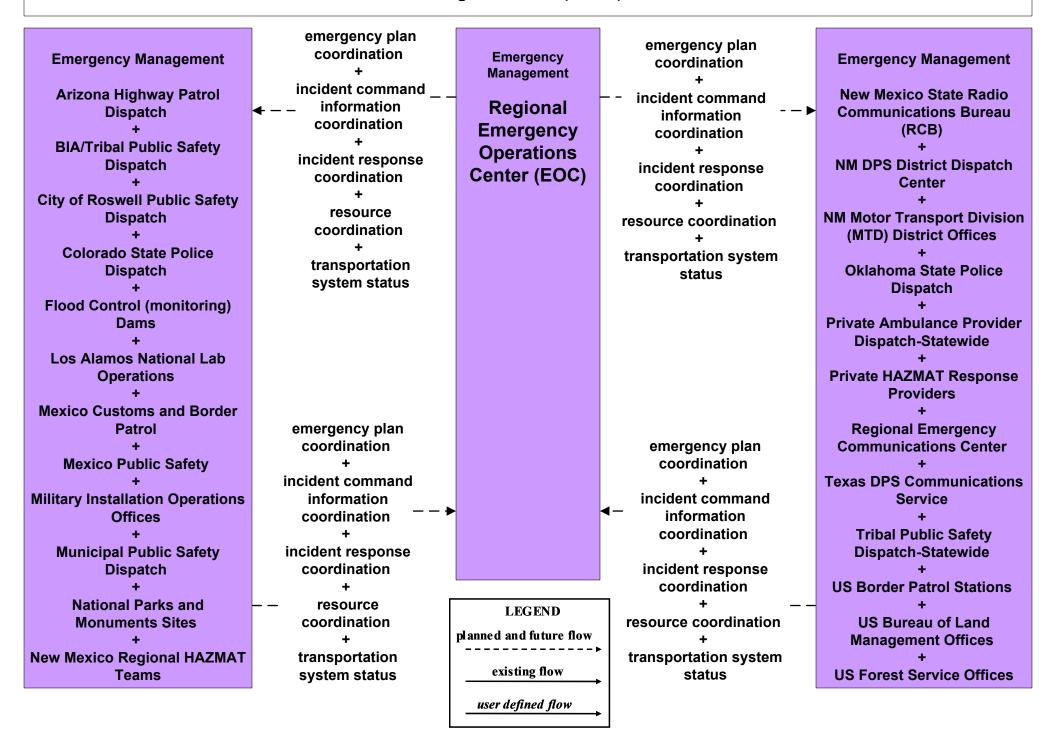
EM08 - Disaster Response and Recovery State EOC (1 of 3)



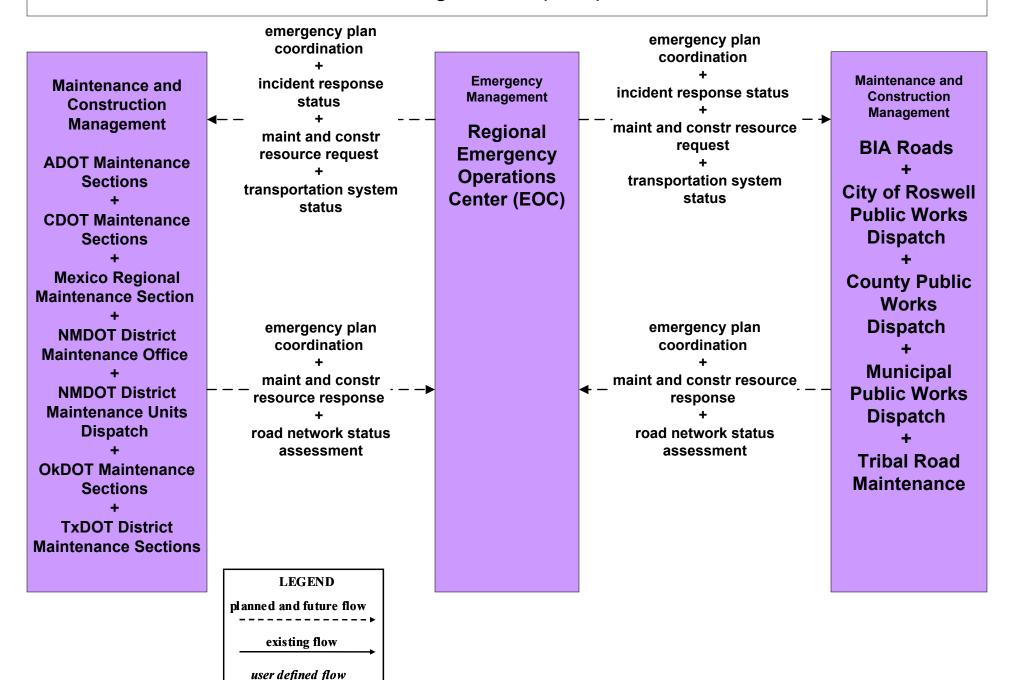
EM08 - Disaster Response and Recovery State EOC (2 of 3)



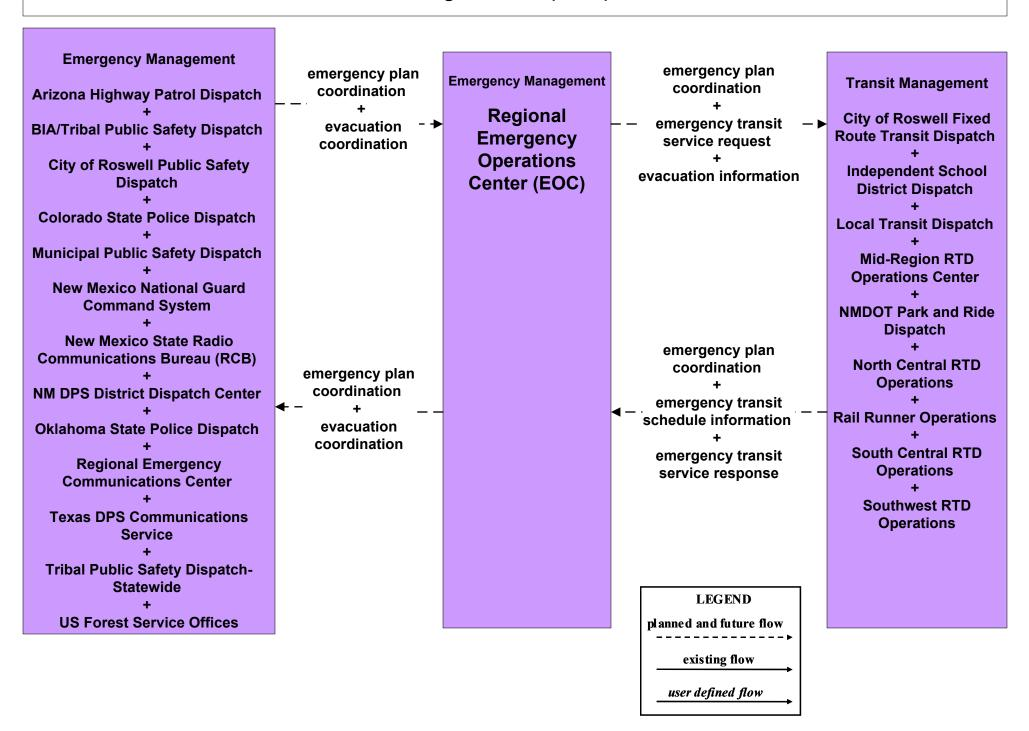
EM08 - Disaster Response and Recovery Regional EOC (1 of 3)



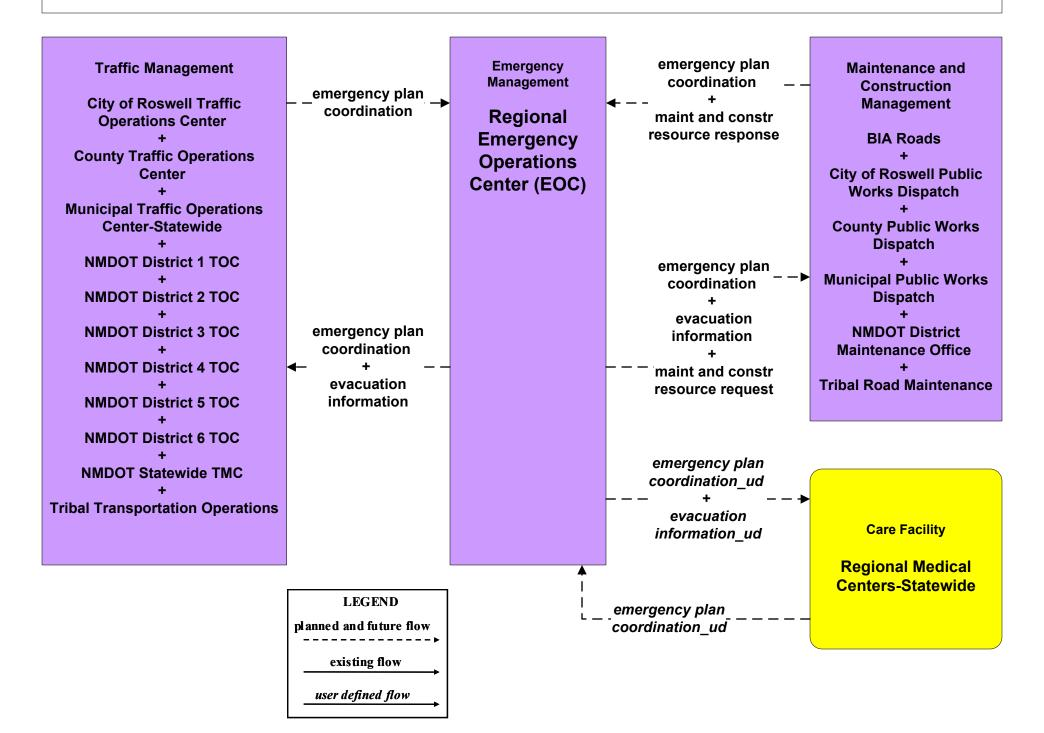
EM08 - Disaster Response and Recovery Regional EOC (2 of 3)



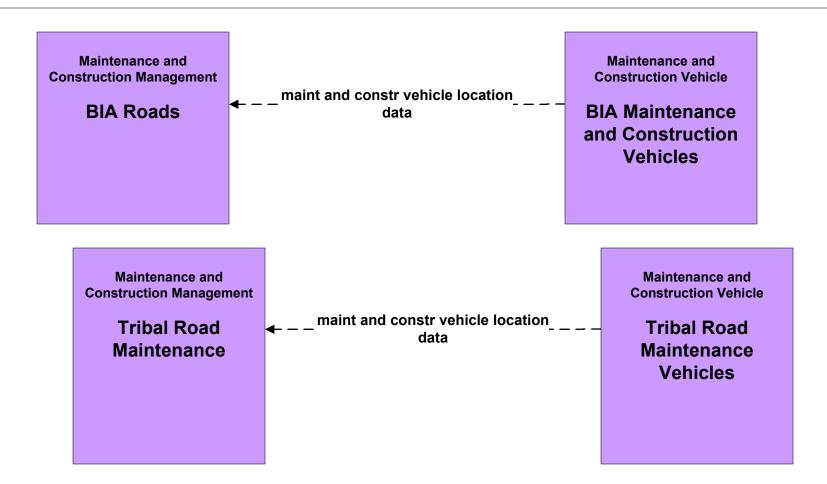
EM09 - Evacuation and Reentry Management Regional EOC (1 of 2)

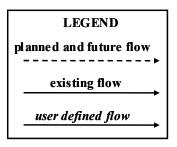


EM09 - Evacuation and Reentry Management Regional EOC (2 of 2)

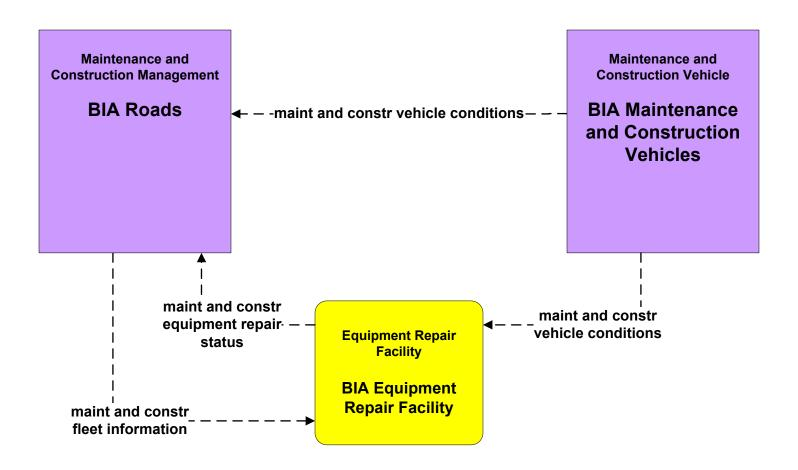


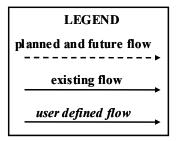
MC01 - Maintenance and Construction Vehicle and Equipment Tracking BIA and Tribal



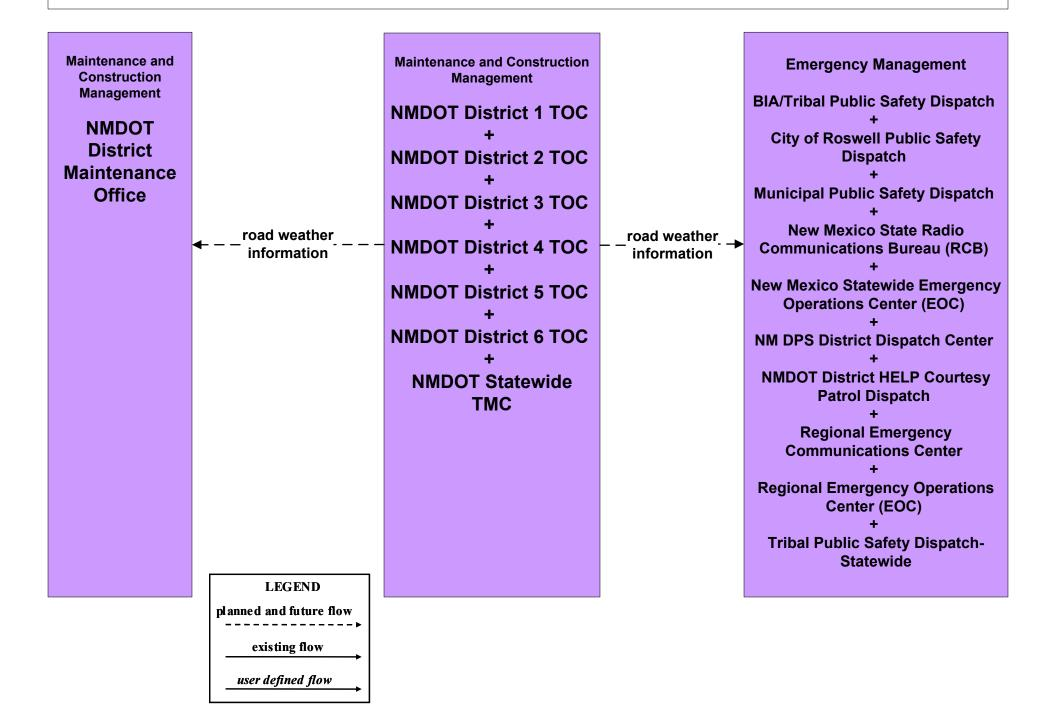


MC02 - Maintenance and Construction Vehicle Maintenance BIA

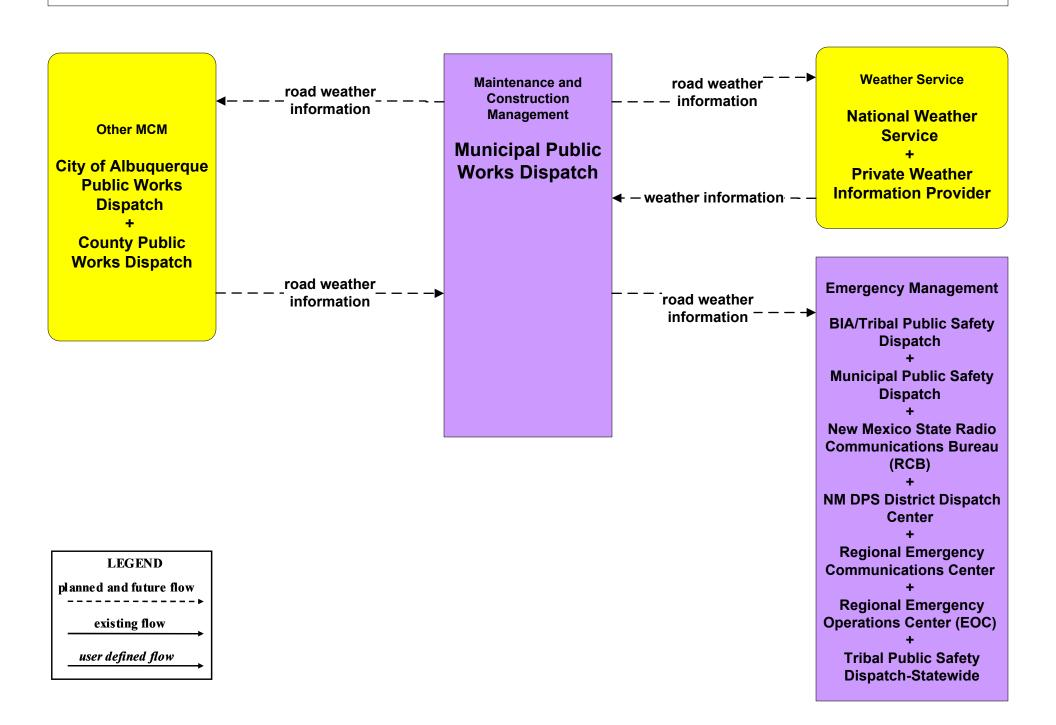




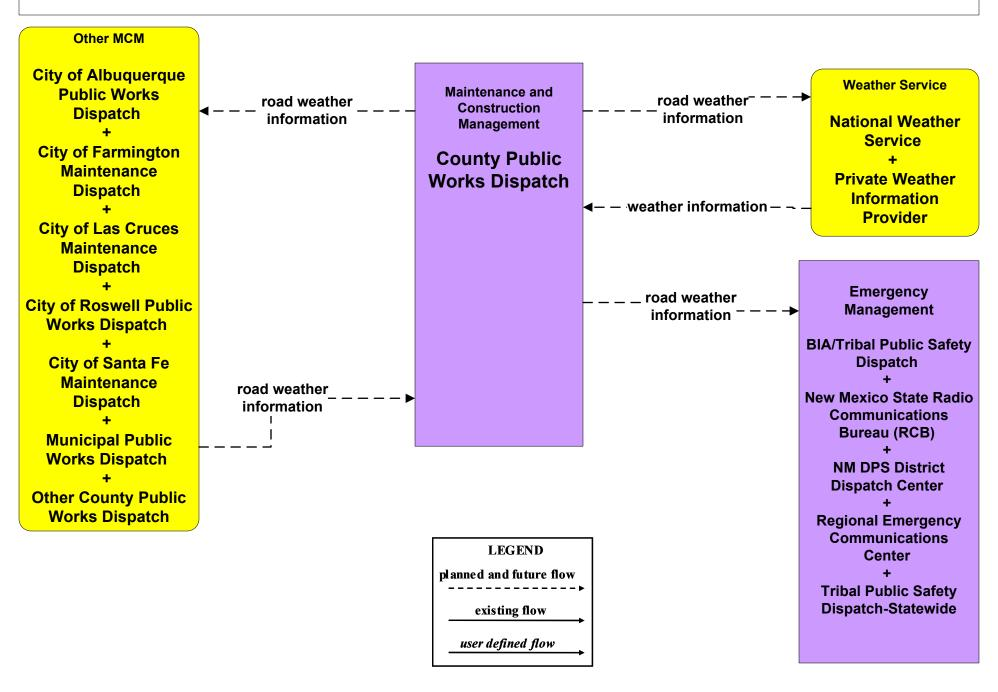
MC04 - Weather Information Processing and Distribution NMDOT (1 of 8)



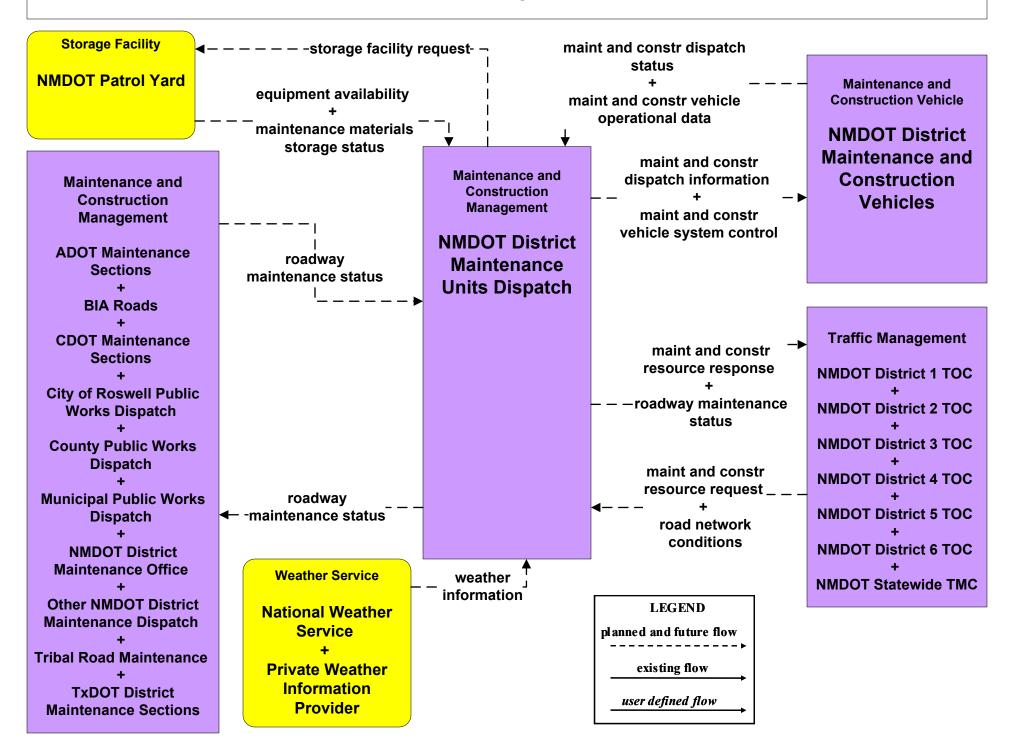
MC04 - Weather Information Processing and Distribution Municipalities (1 of 2)



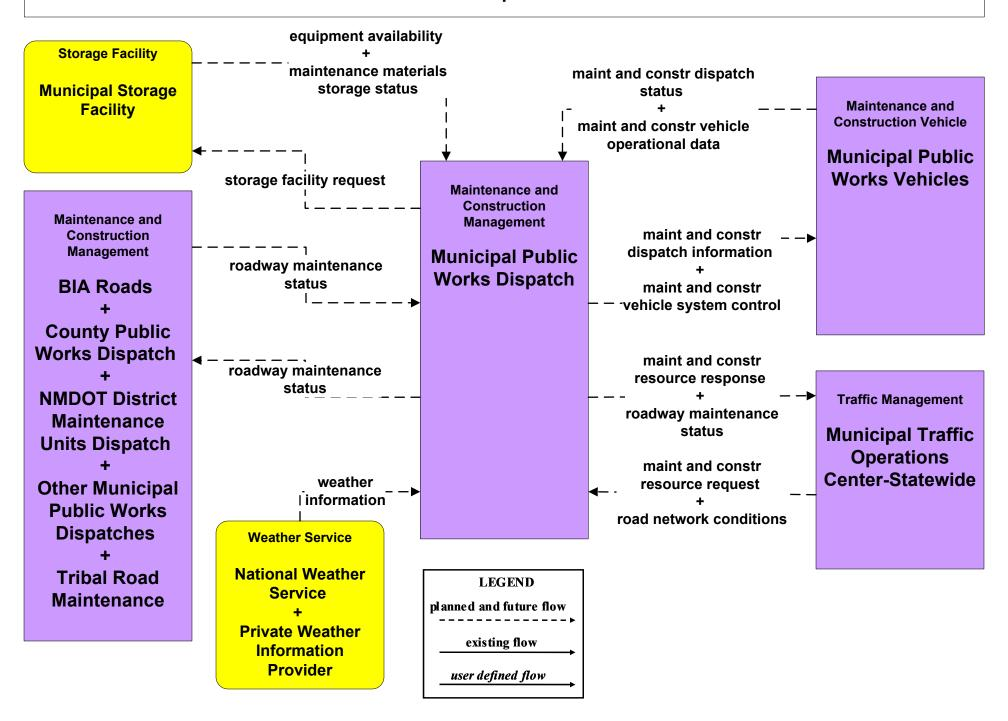
MC04 - Weather Information Processing and Distribution Counties (1 of 2)



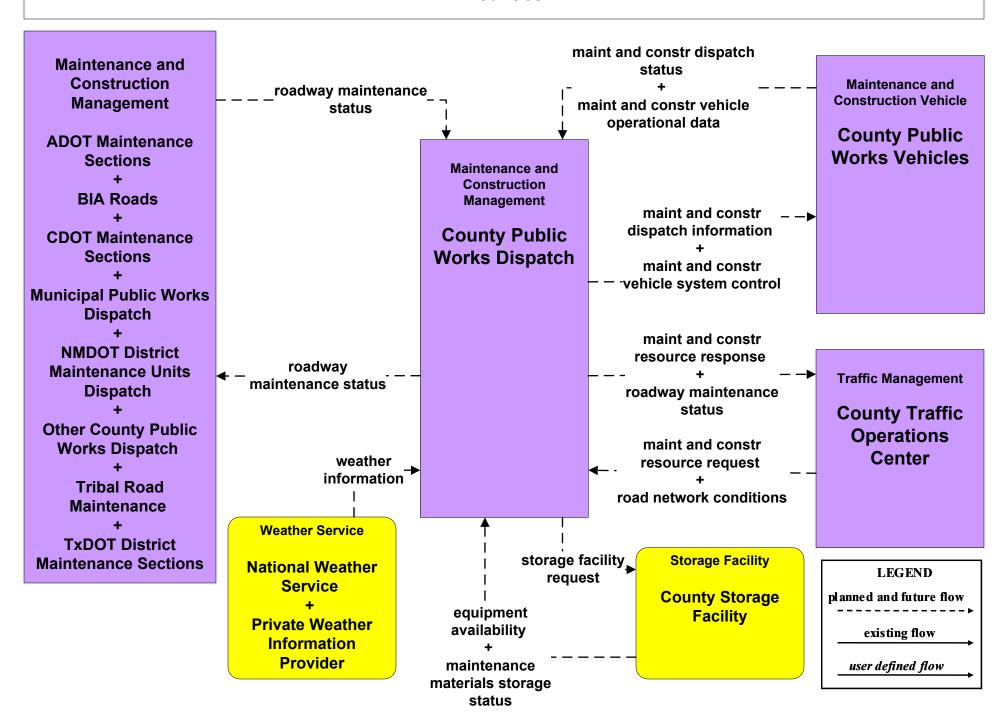
MC06 - Winter Maintenance NMDOT



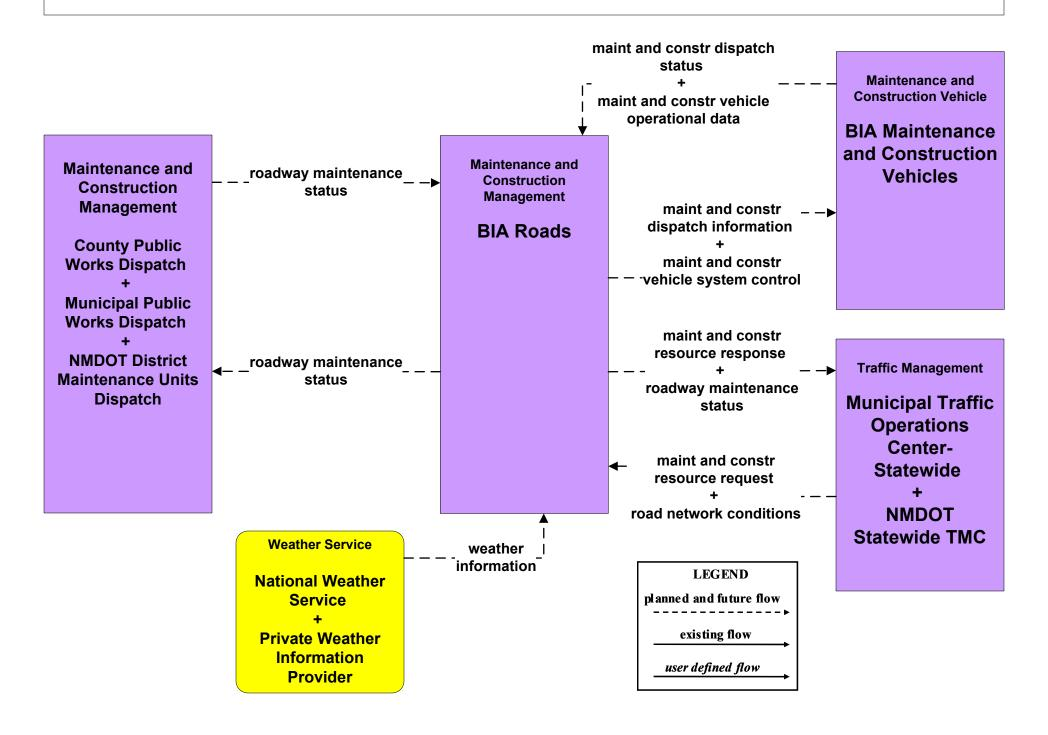
MC06 - Winter Maintenance Municipalities



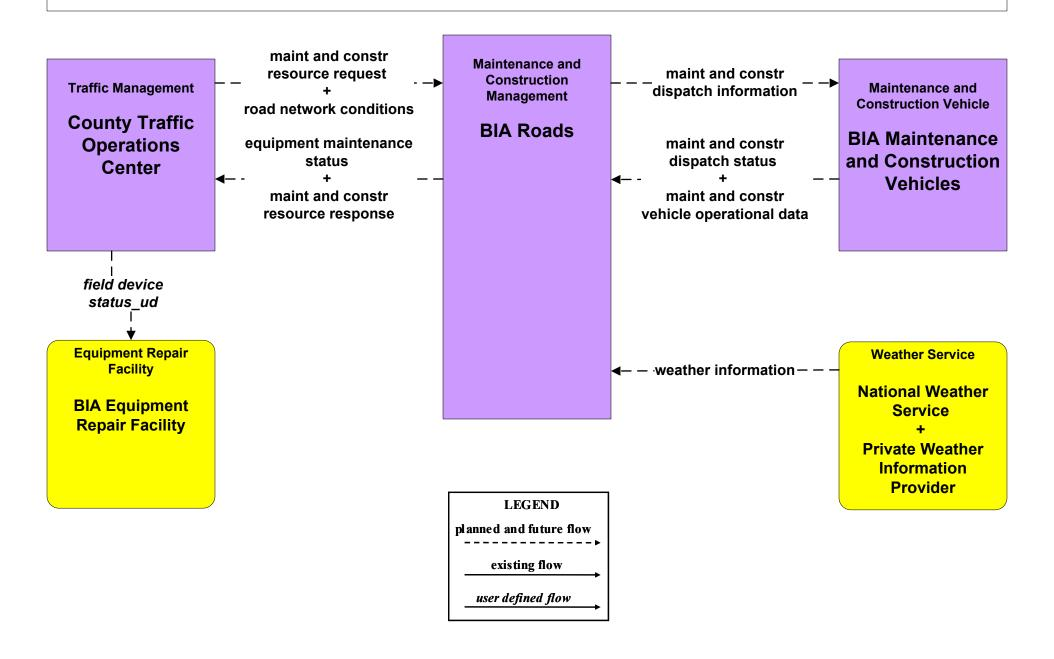
MC06 - Winter Maintenance Counties



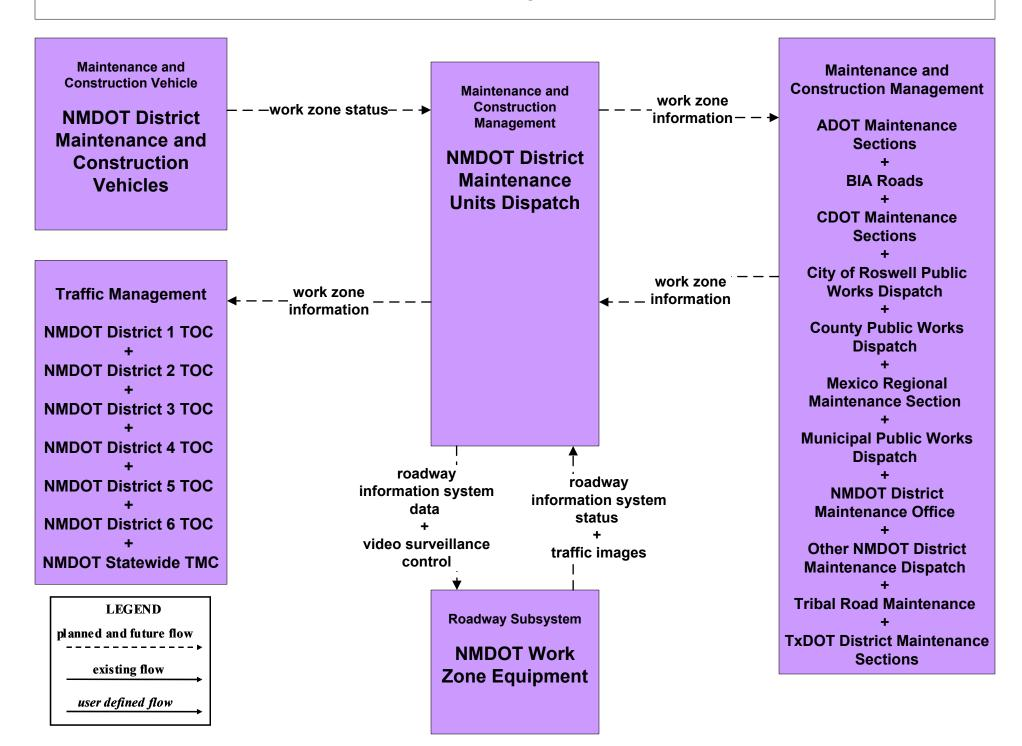
MC06 - Winter Maintenance BIA



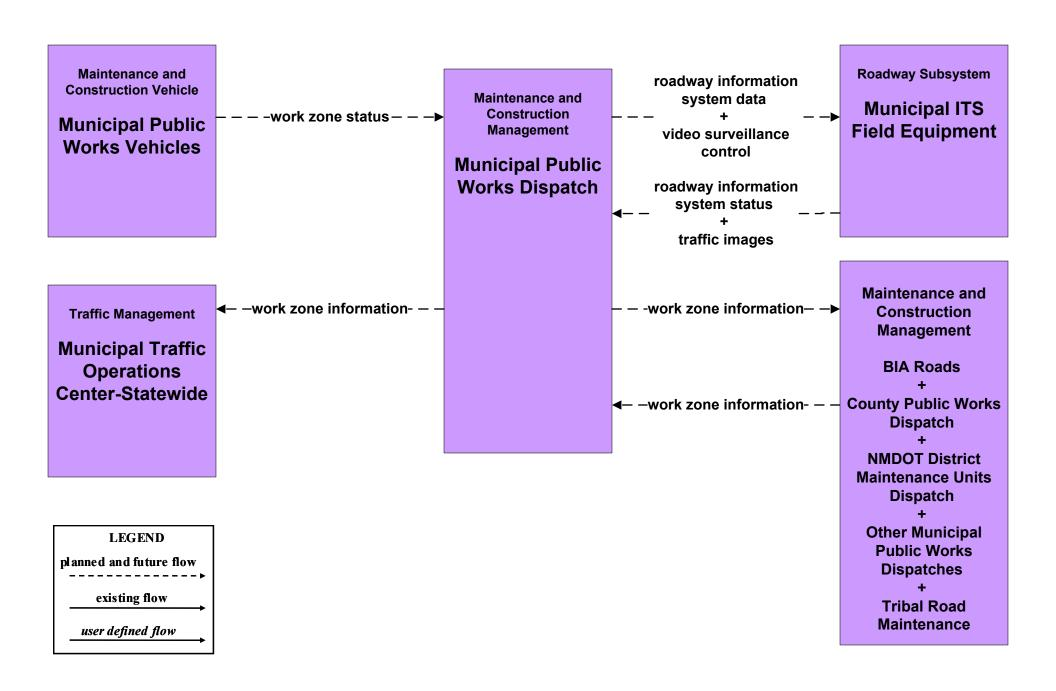
MC07 - Roadway Maintenance and Construction BIA



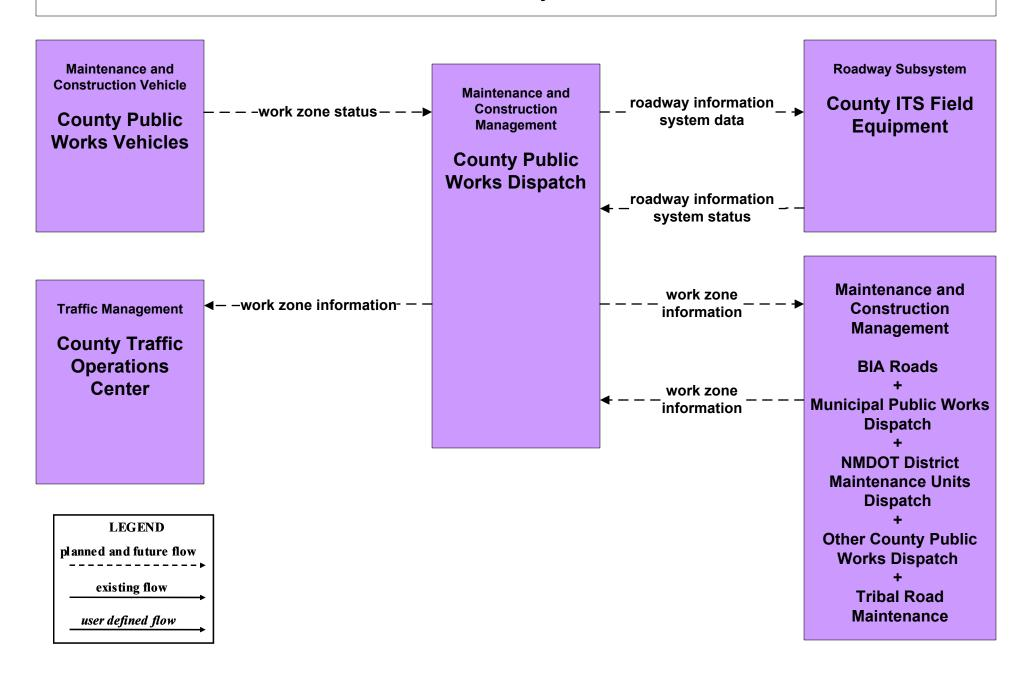
MC08 - Work Zone Management NMDOT



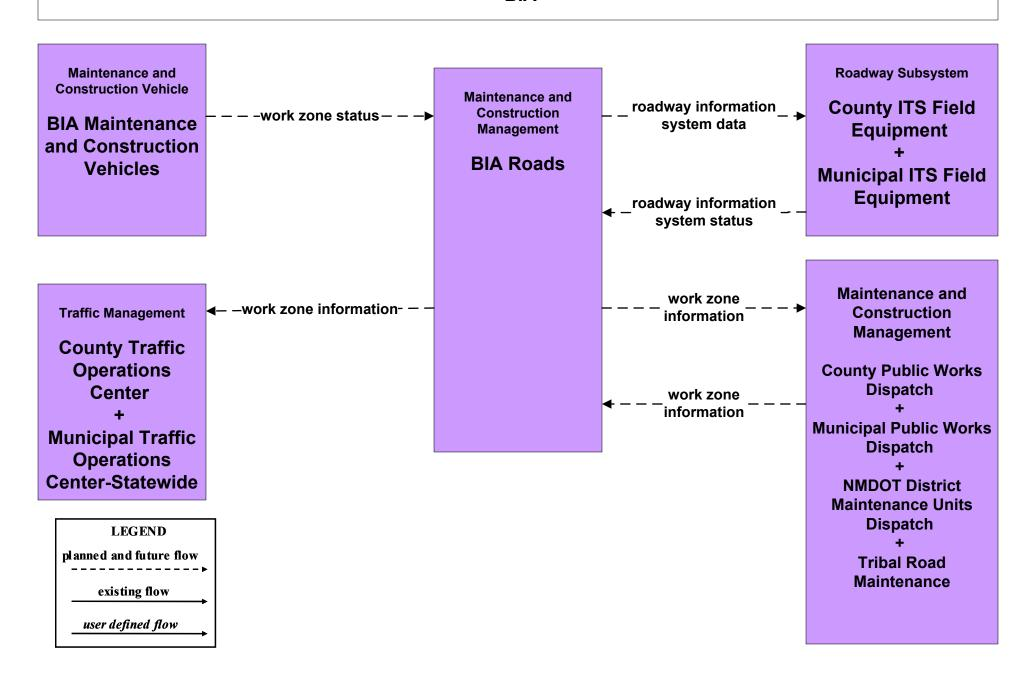
MC08 - Work Zone Management Municipal Public Works



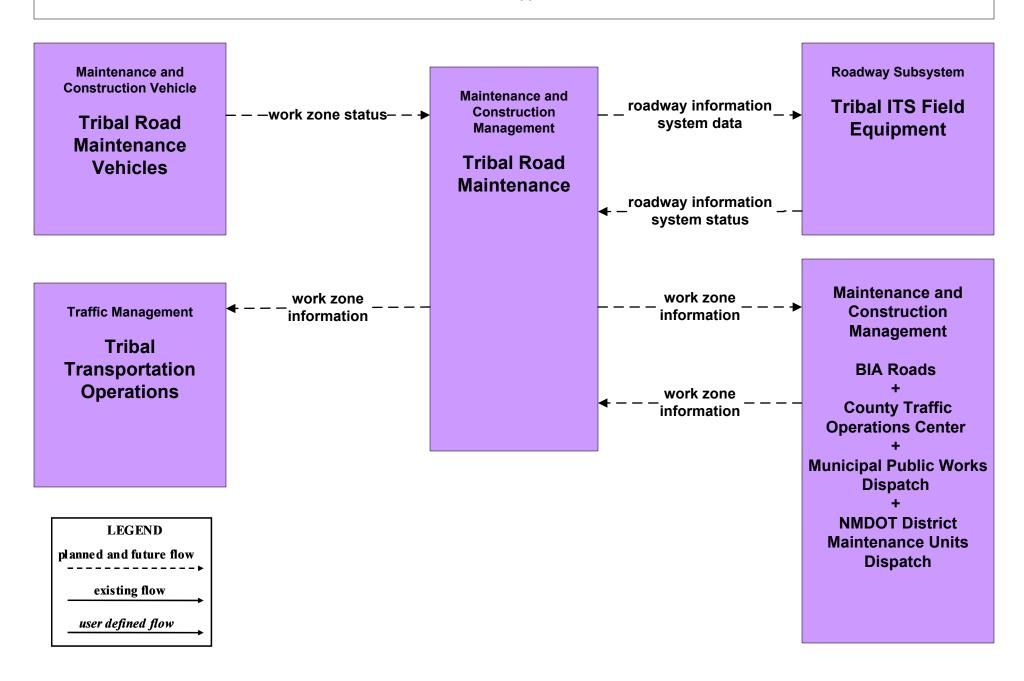
MC08 - Work Zone Management County



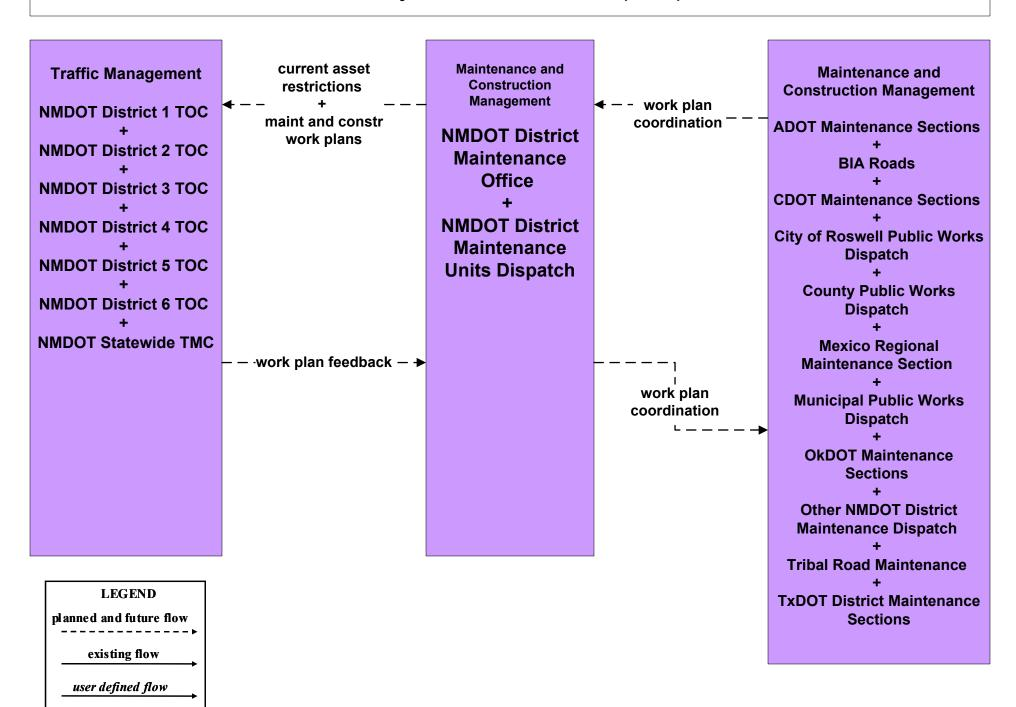
MC08 - Work Zone Management BIA



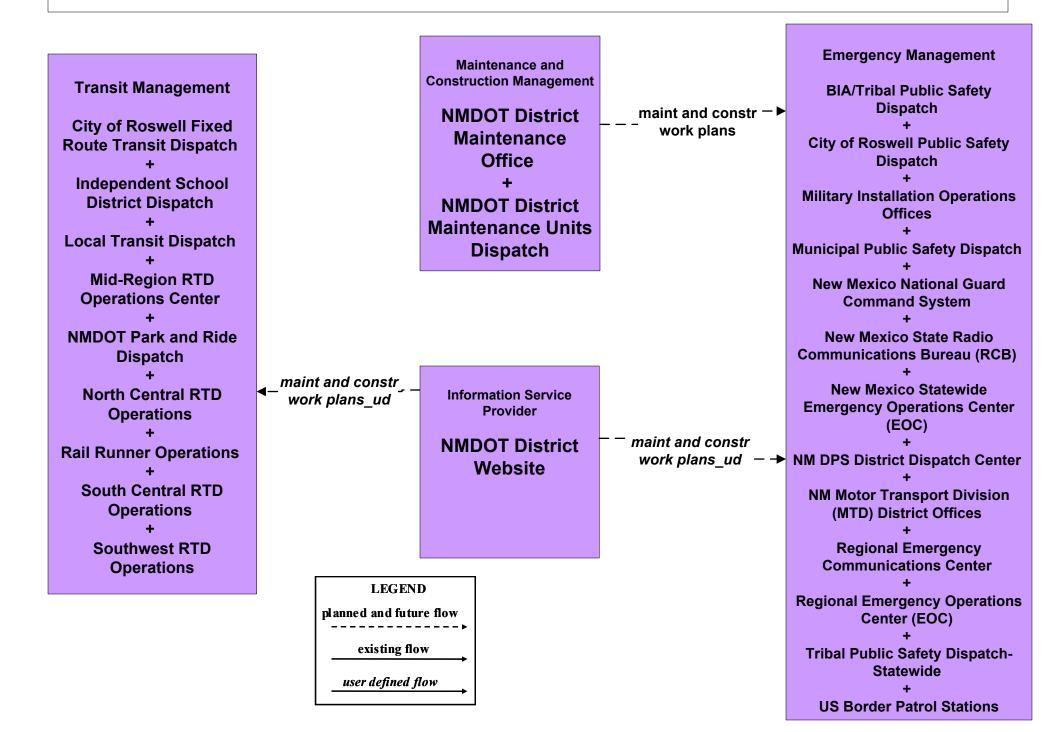
MC08 - Work Zone Management Tribal



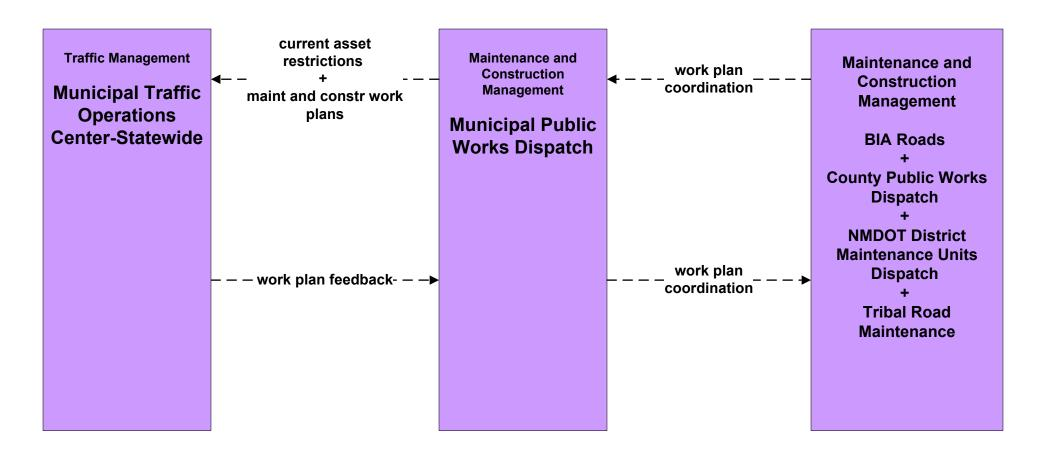
MC10 - Maintenance and Construction Activity Coordination Activity Coordination - NMDOT (1 of 3)

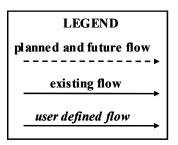


MC10 - Maintenance and Construction Activity Coordination Activity Coordination - NMDOT (3 of 3)

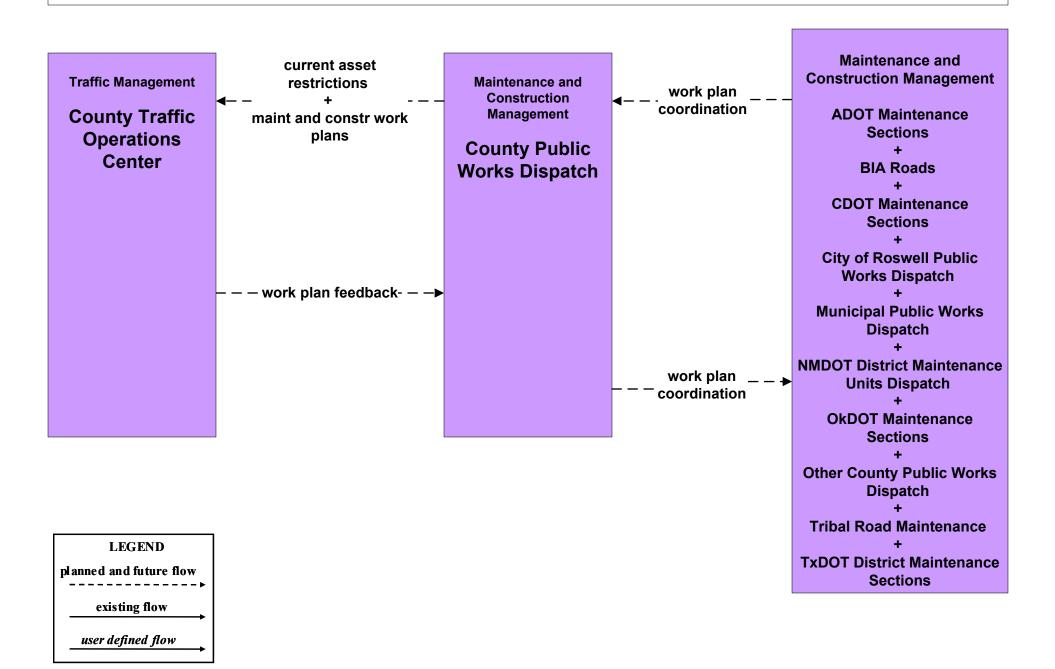


MC10 - Maintenance and Construction Activity Coordination Municipalities (1 of 2)

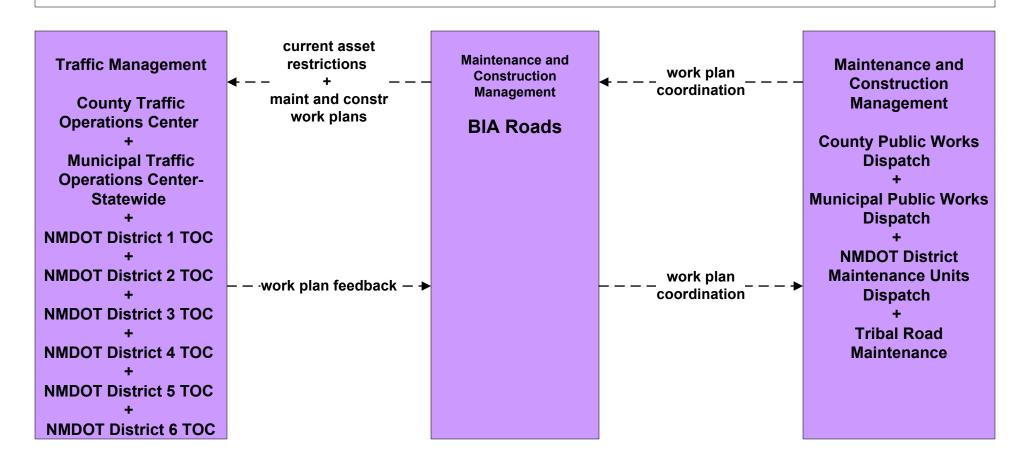


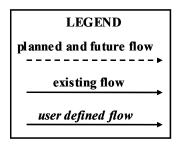


MC10 - Maintenance and Construction Activity Coordination Counties (1 of 2)

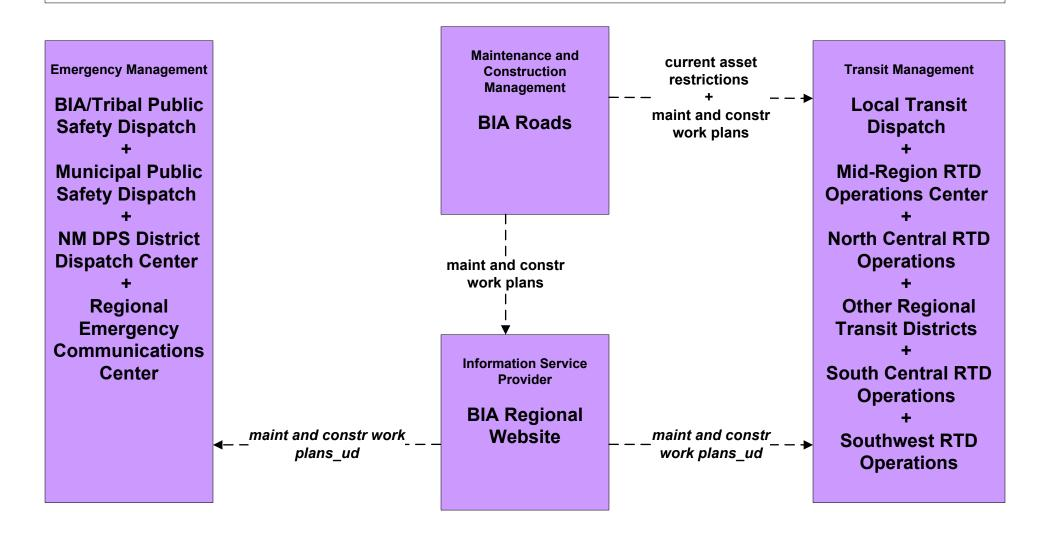


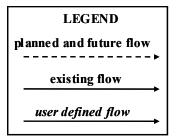
MC10 - Maintenance and Construction Activity Coordination BIA (1 of 2)





MC10 - Maintenance and Construction Activity Coordination BIA (2 of 2)





MC10 - Maintenance and Construction Activity Coordination Tribal (1 of 2)

