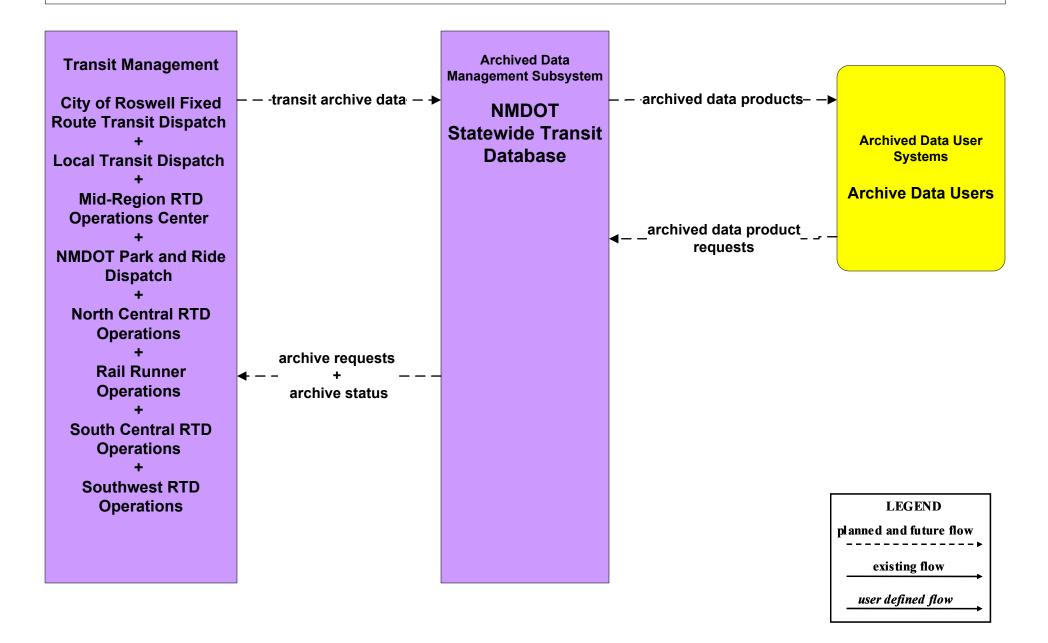
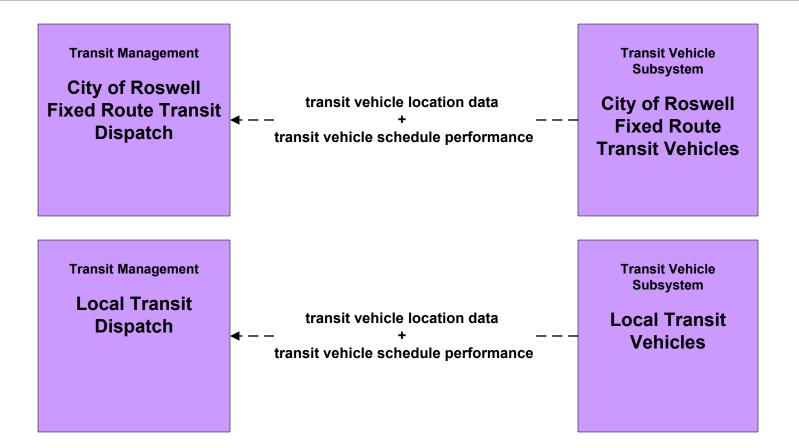
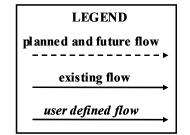
AD1 - ITS Data Mart NMDOT Statewide Transit Database

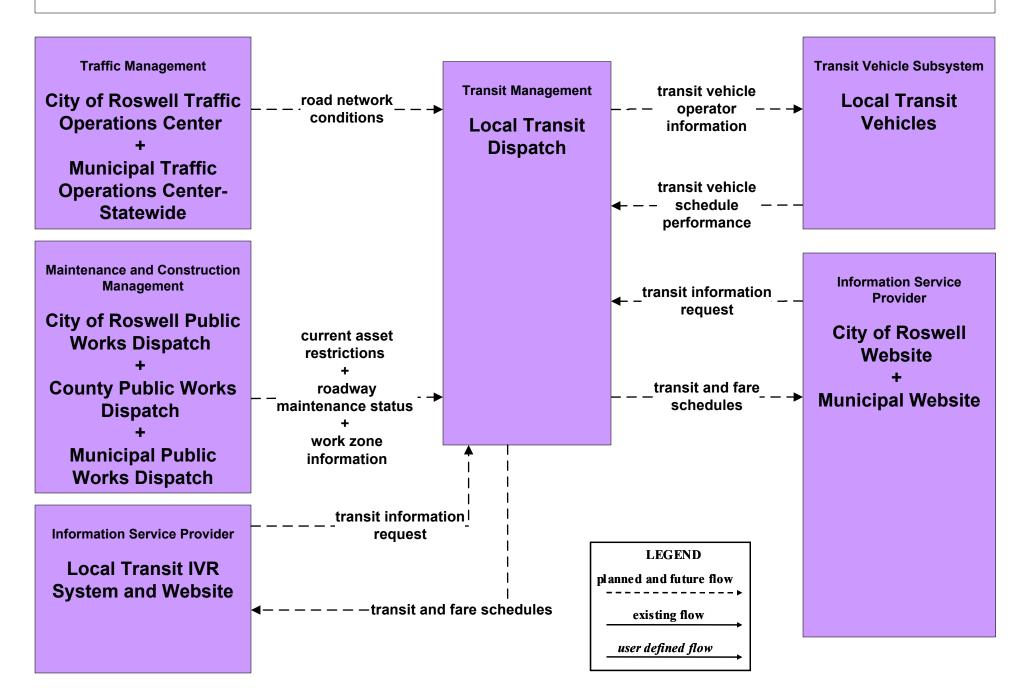


APTS1 - Transit Vehicle Tracking Regional Transit Providers (1 of 4)

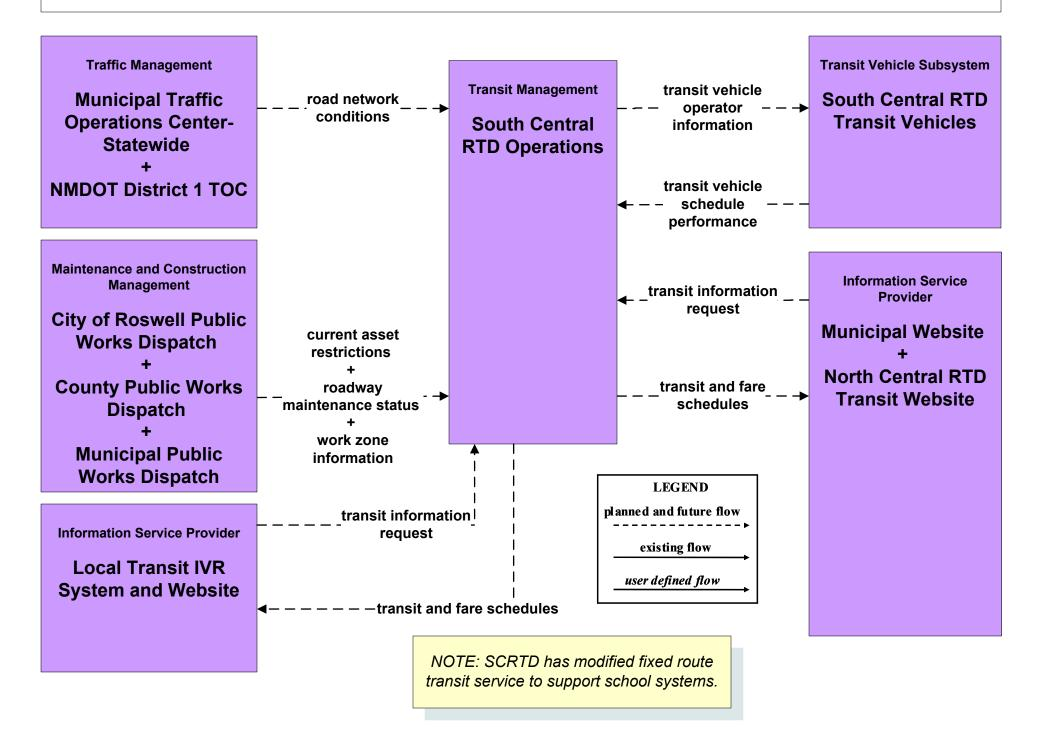


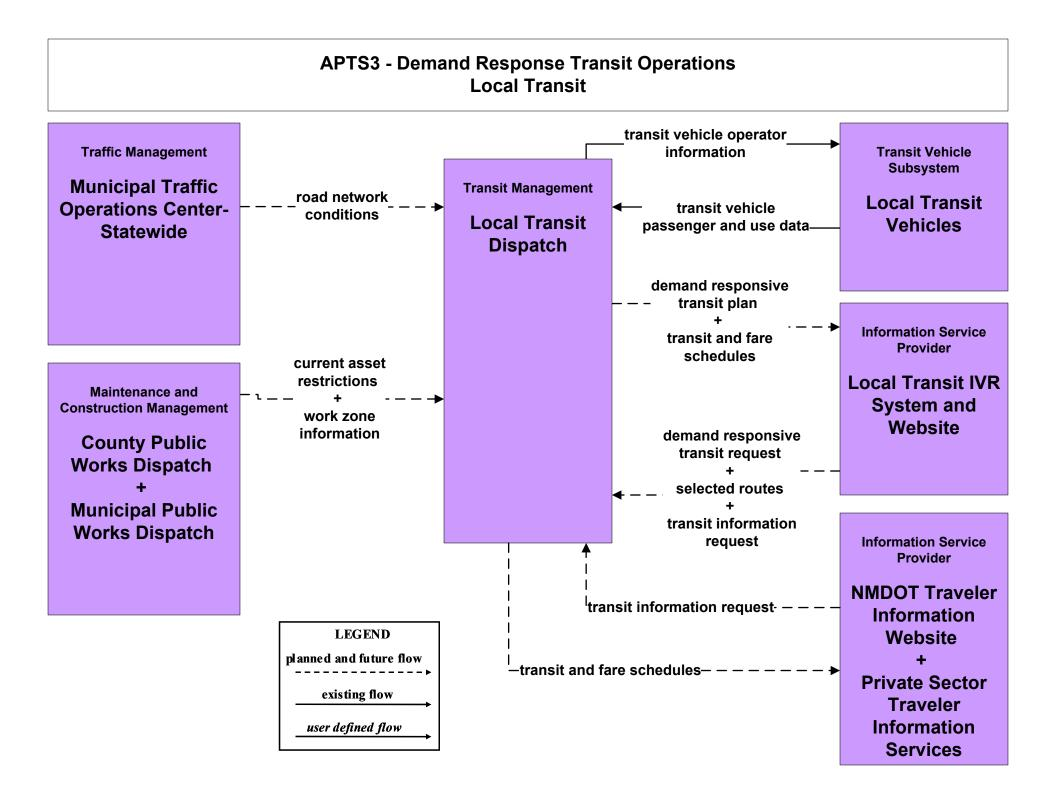


APTS2 - Transit Fixed-Route Operations Local Transit

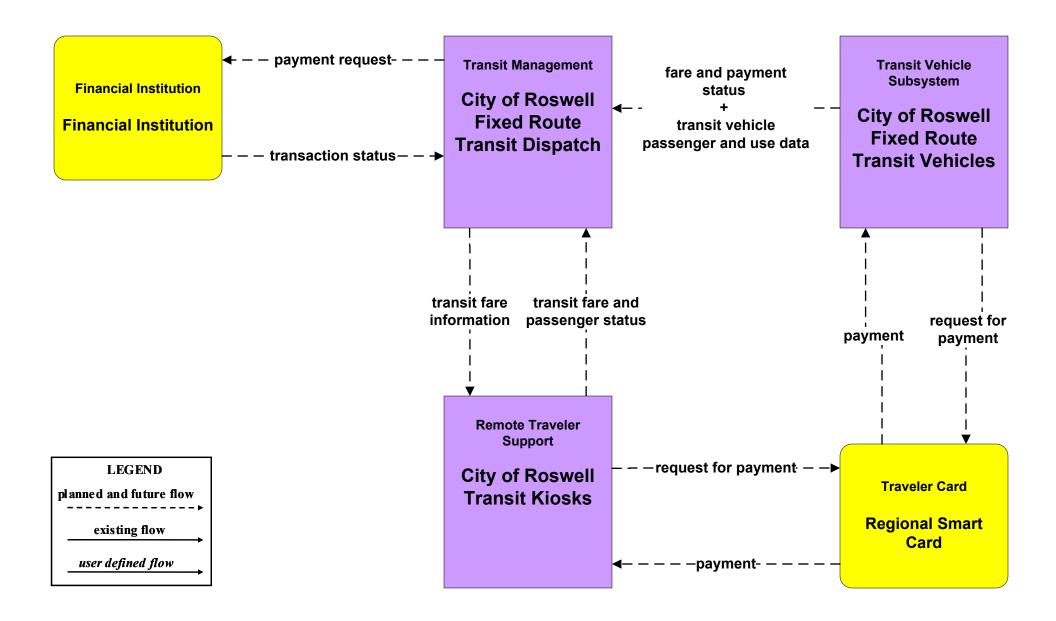


APTS2 - Transit Fixed-Route Operations South Central RTD

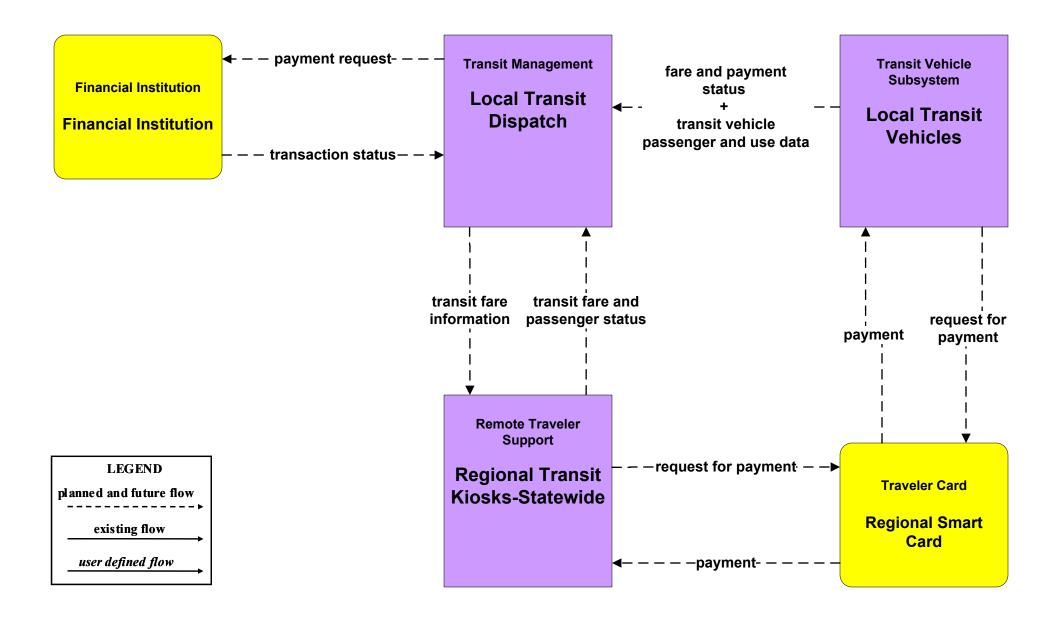


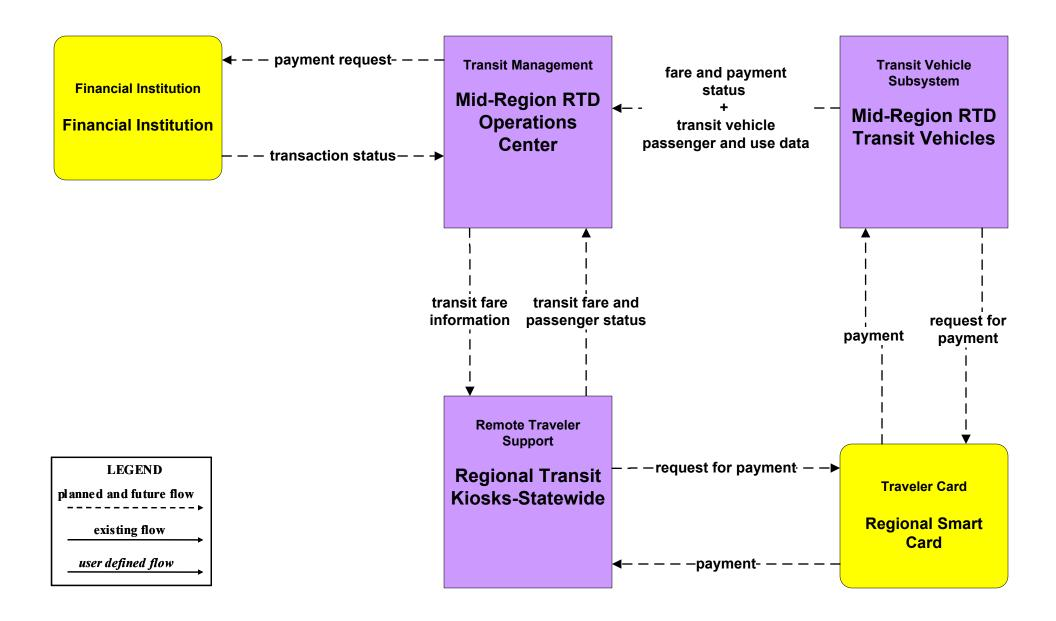


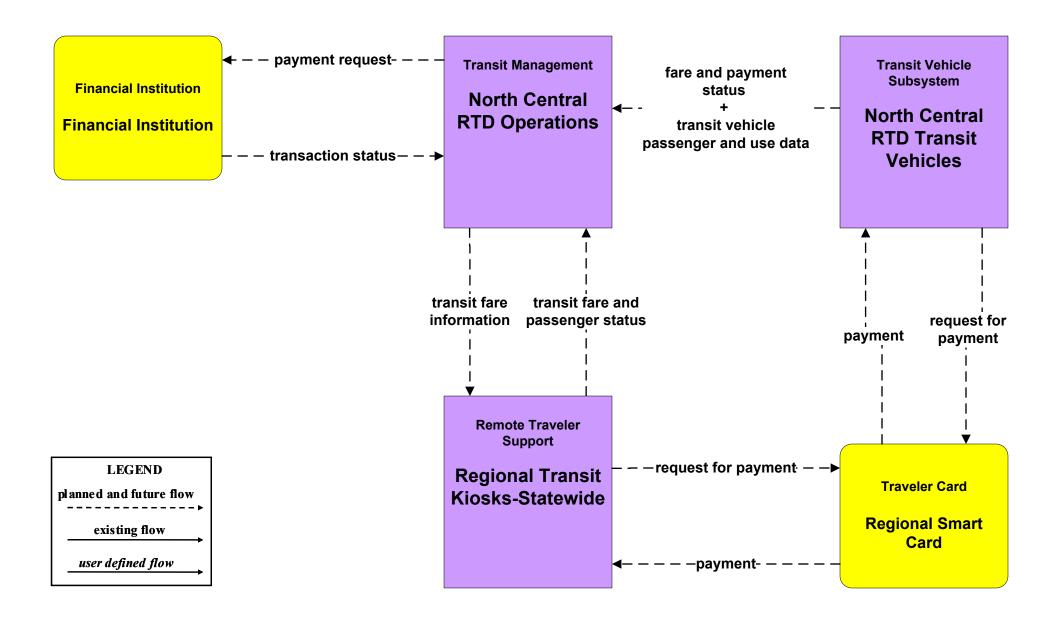
APTS4 - Transit Passenger and Fare Management City of Roswell

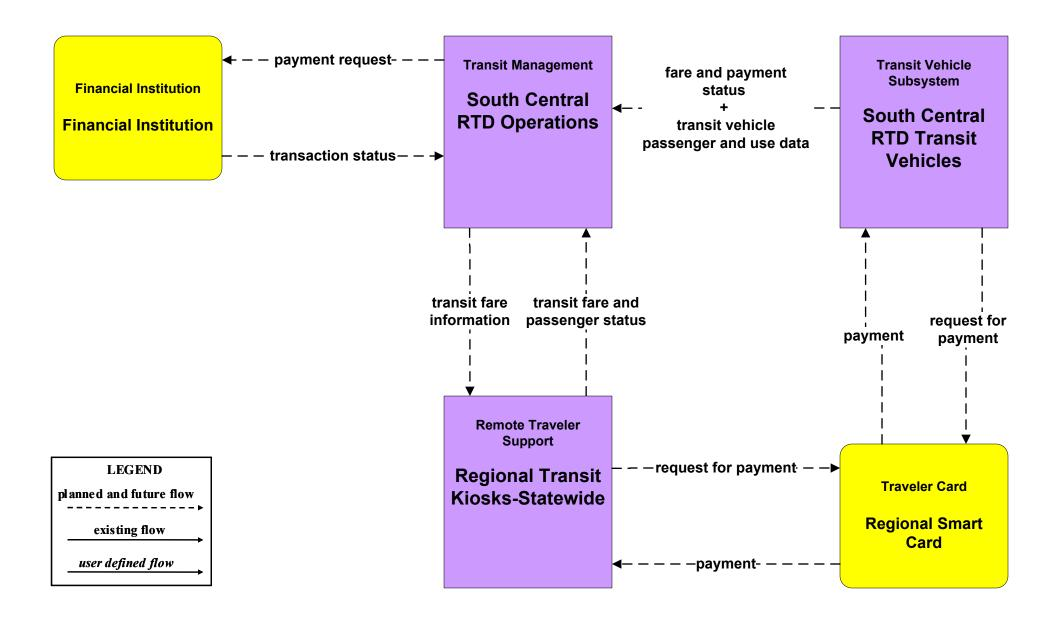


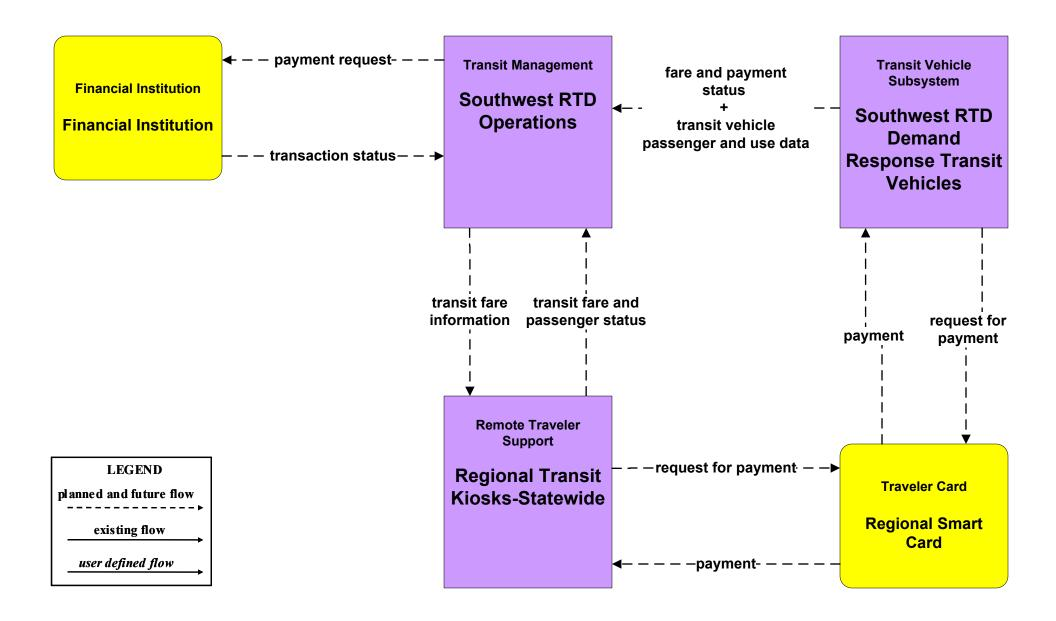
APTS4 - Transit Passenger and Fare Management Local Transit Operations



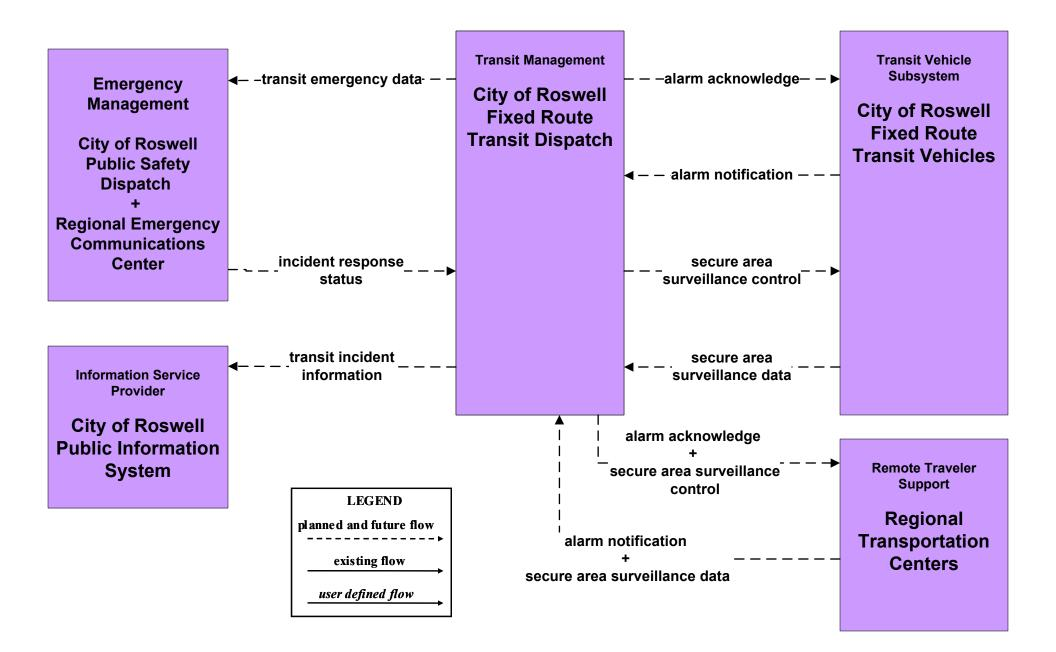




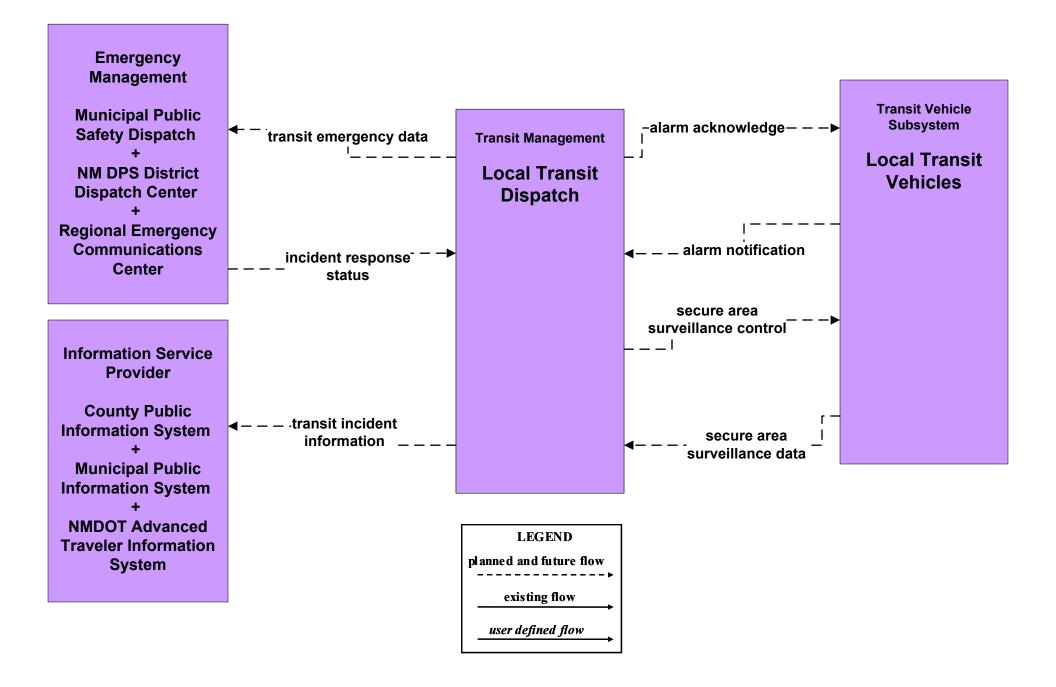




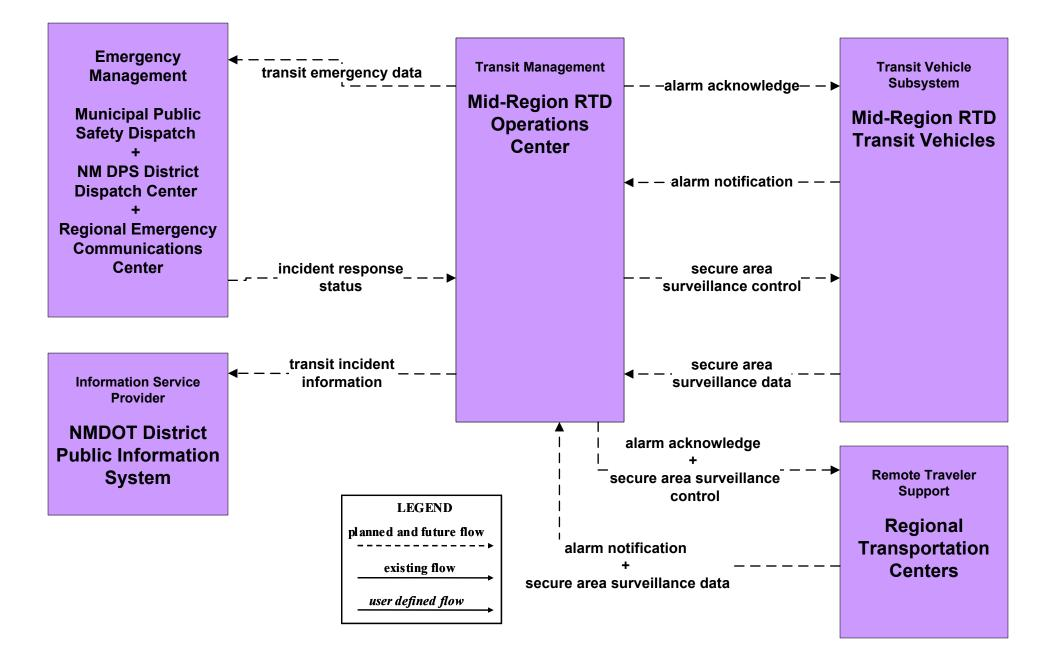
APTS5 - Transit Security City of Roswell



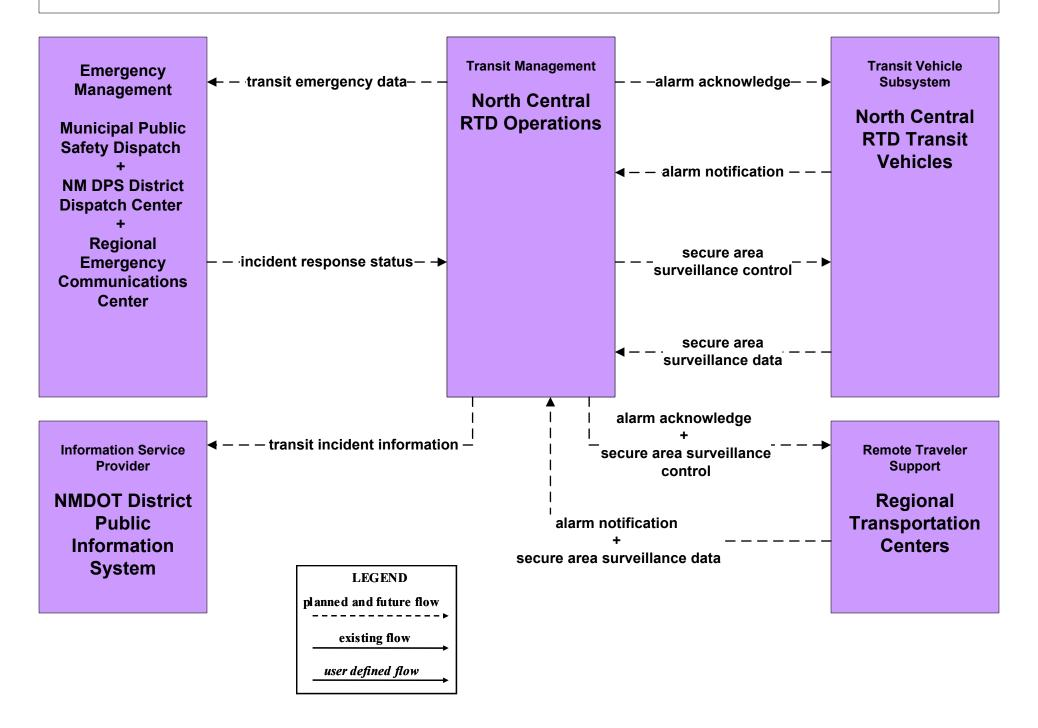
APTS5 - Transit Security Local Transit



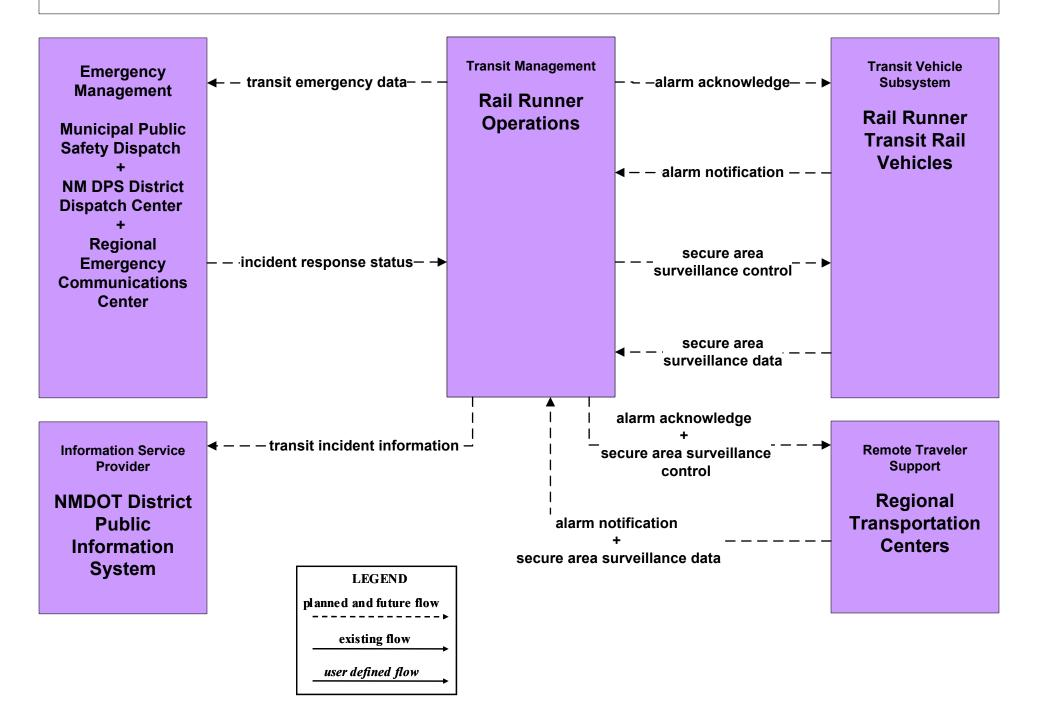
APTS5 - Transit Security MidRTD Operations



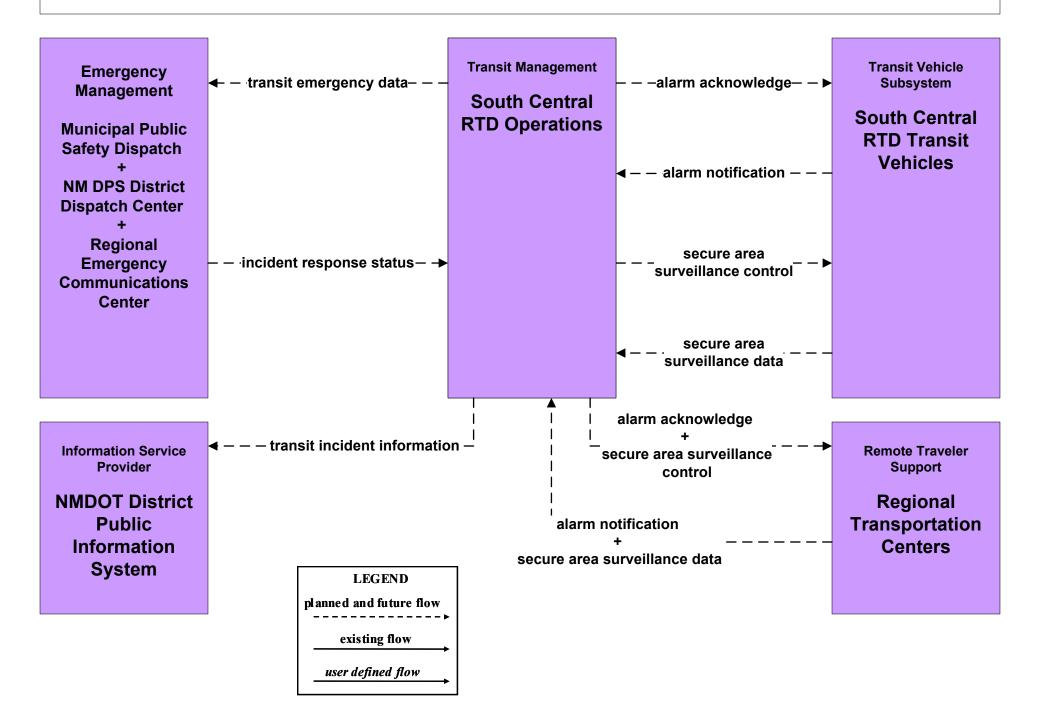
APTS5 - Transit Security North Central RTD



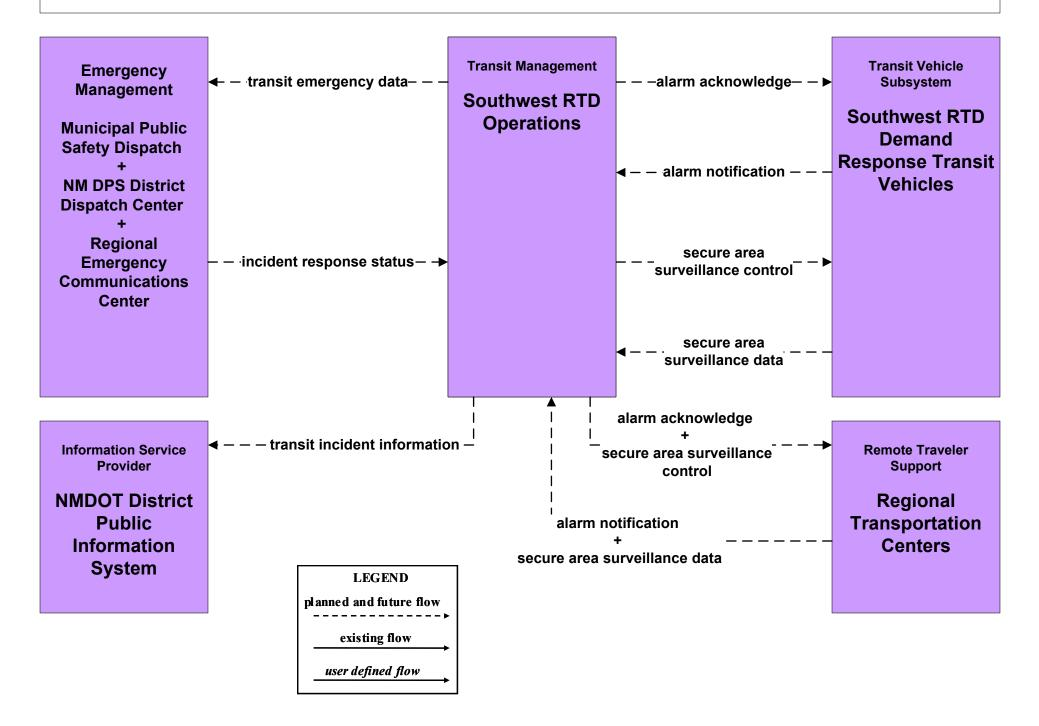
APTS5 - Transit Security Rail Runner Operations



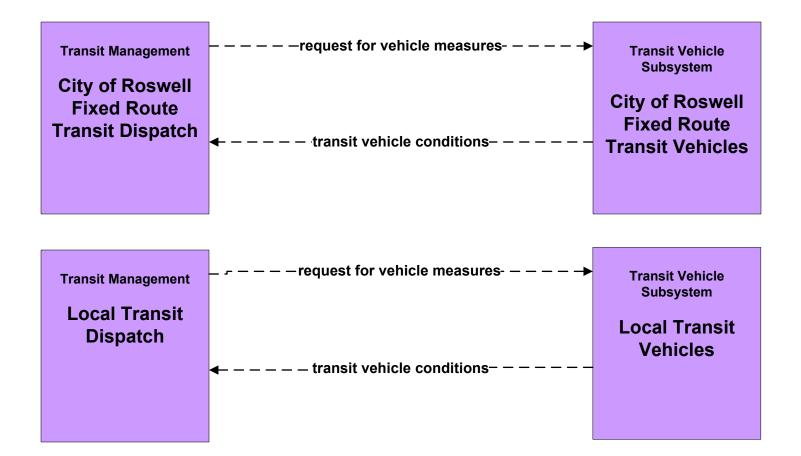
APTS5 - Transit Security South Central RTD Operations

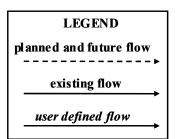


APTS5 - Transit Security Southwest RTD Operations

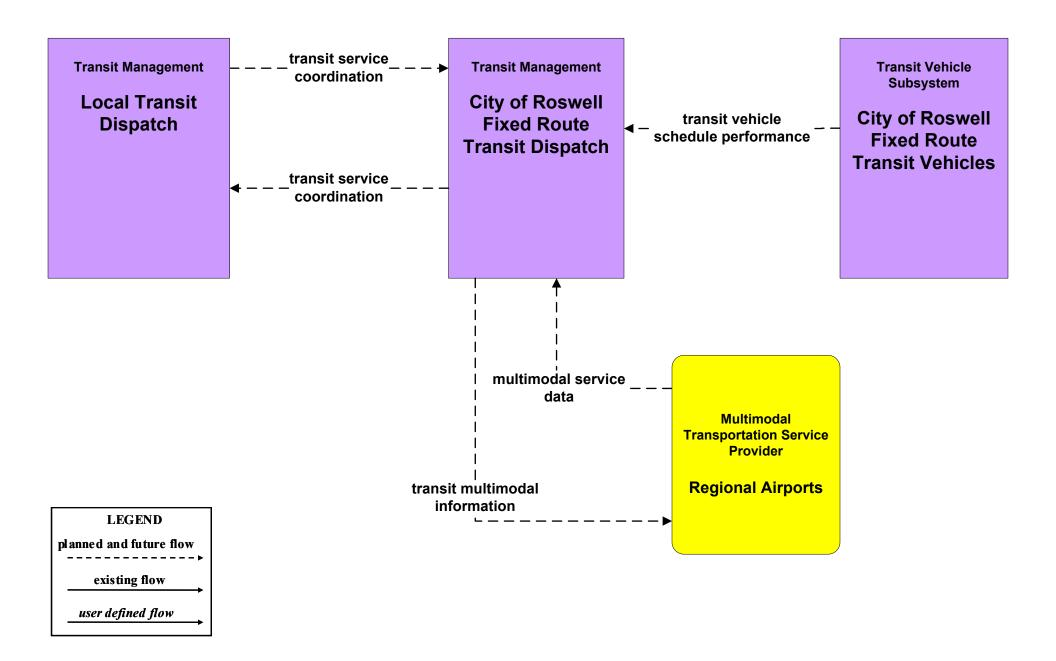


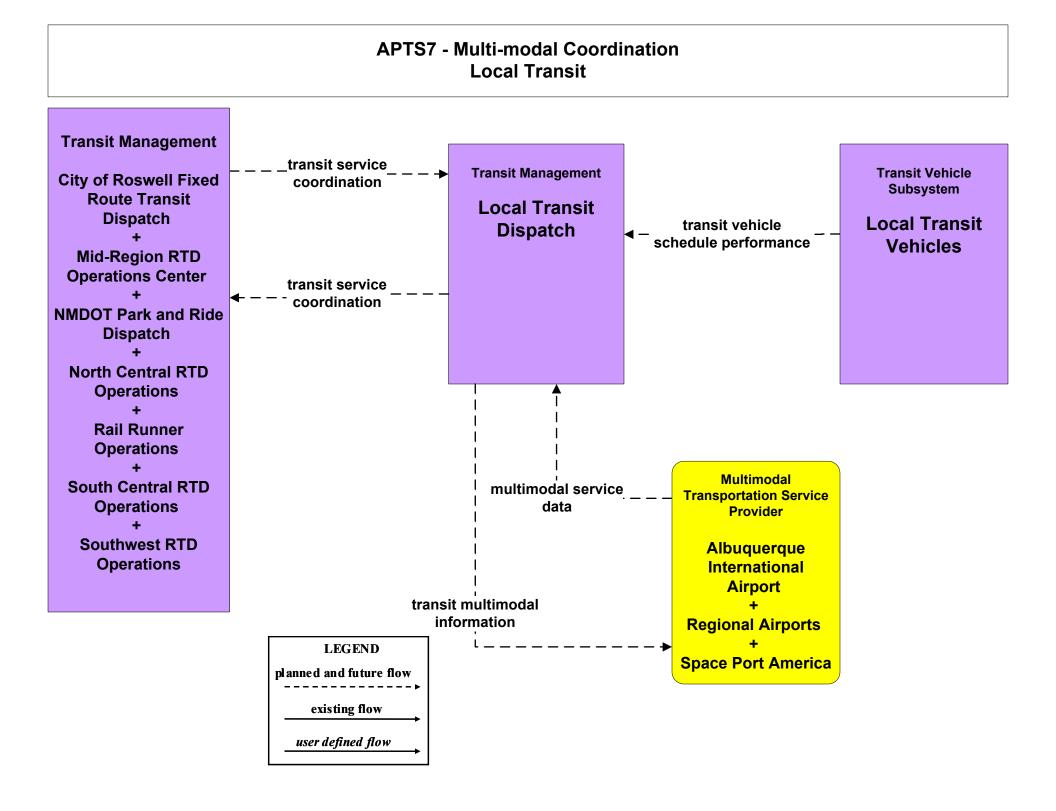
APTS6 - Transit Maintenance City of Roswell / Local



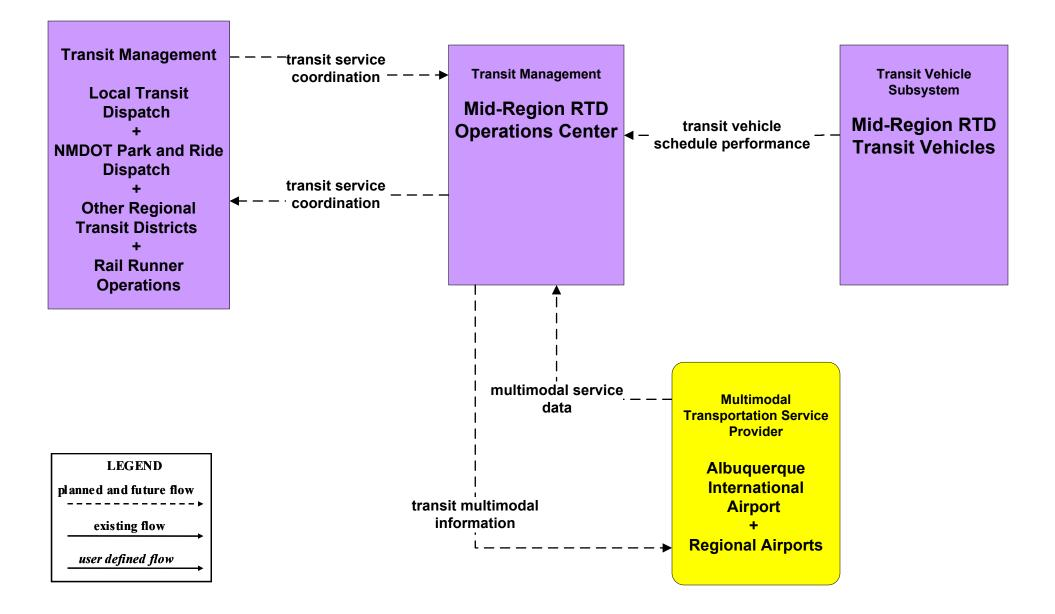


APTS7 - Multi-modal Coordination City of Roswell

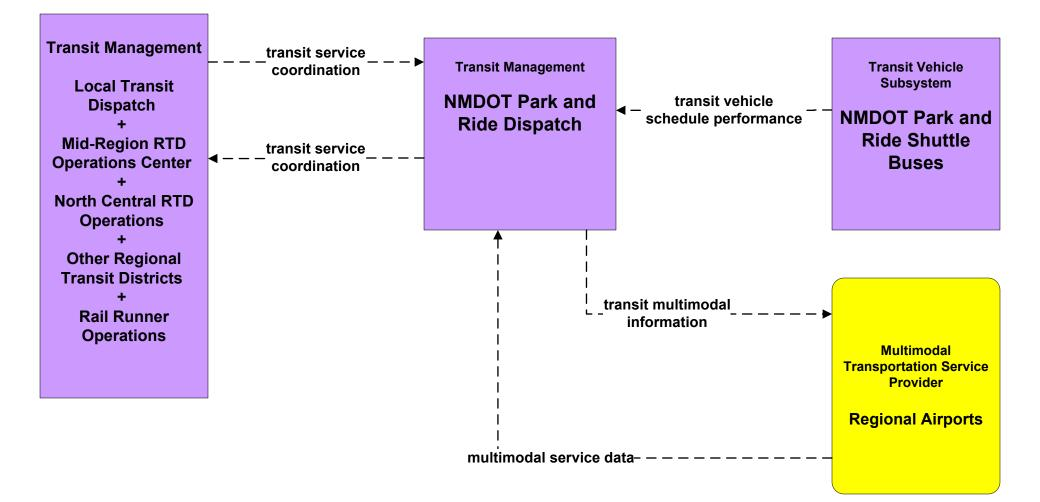


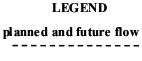


APTS7 - Multi-modal Coordination MidRTD Operations



APTS7 - Multi-modal Coordination NMDOT Park and Ride

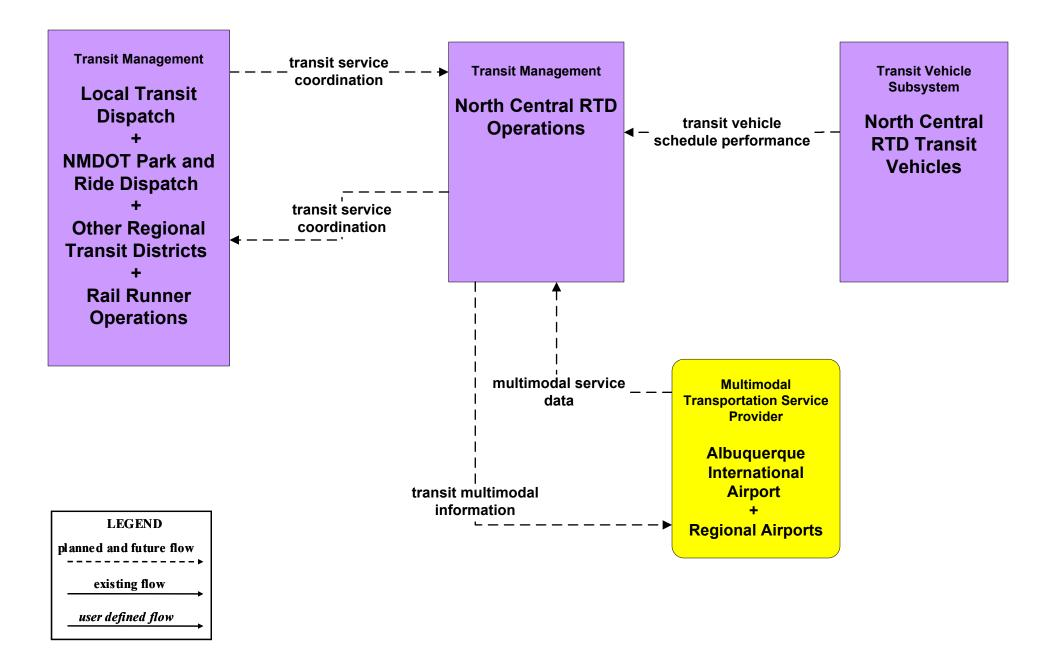




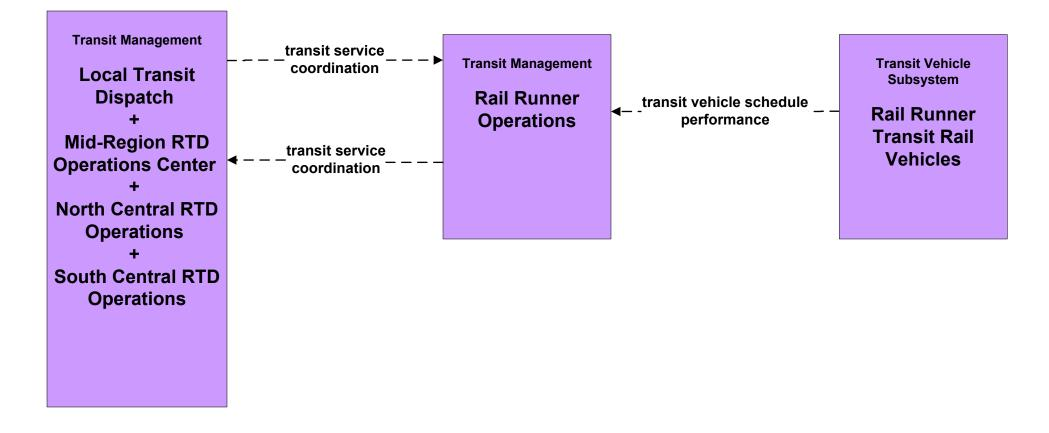
existing flow

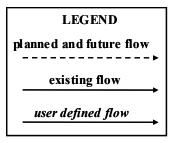
user defined flow

APTS7 - Multi-modal Coordination North Central RTD

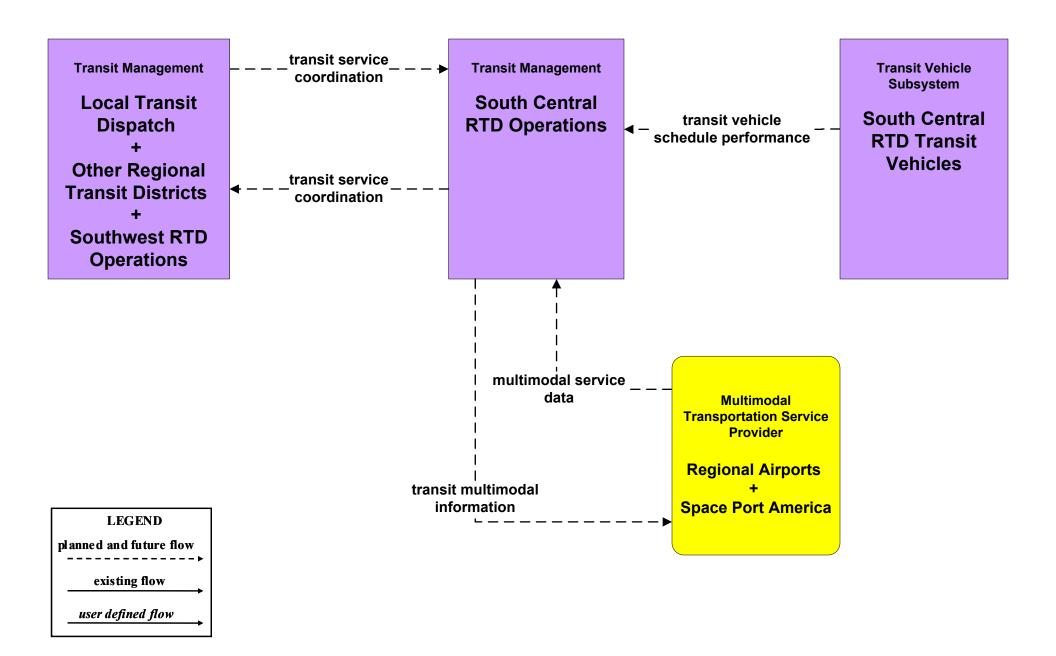


APTS7 - Multi-modal Coordination Rail Runner Operations

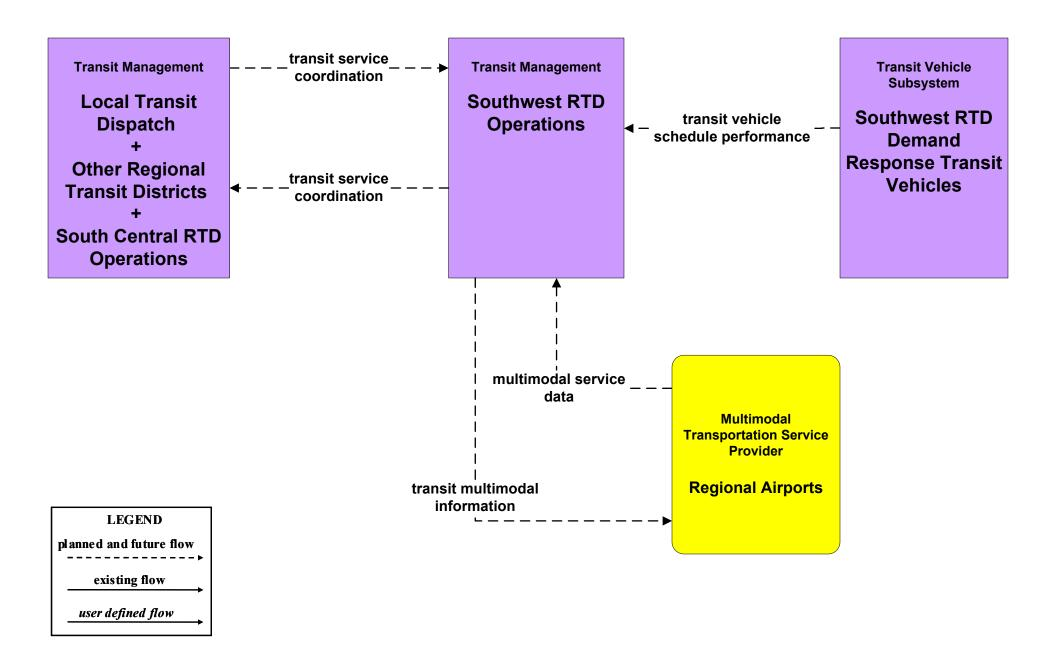


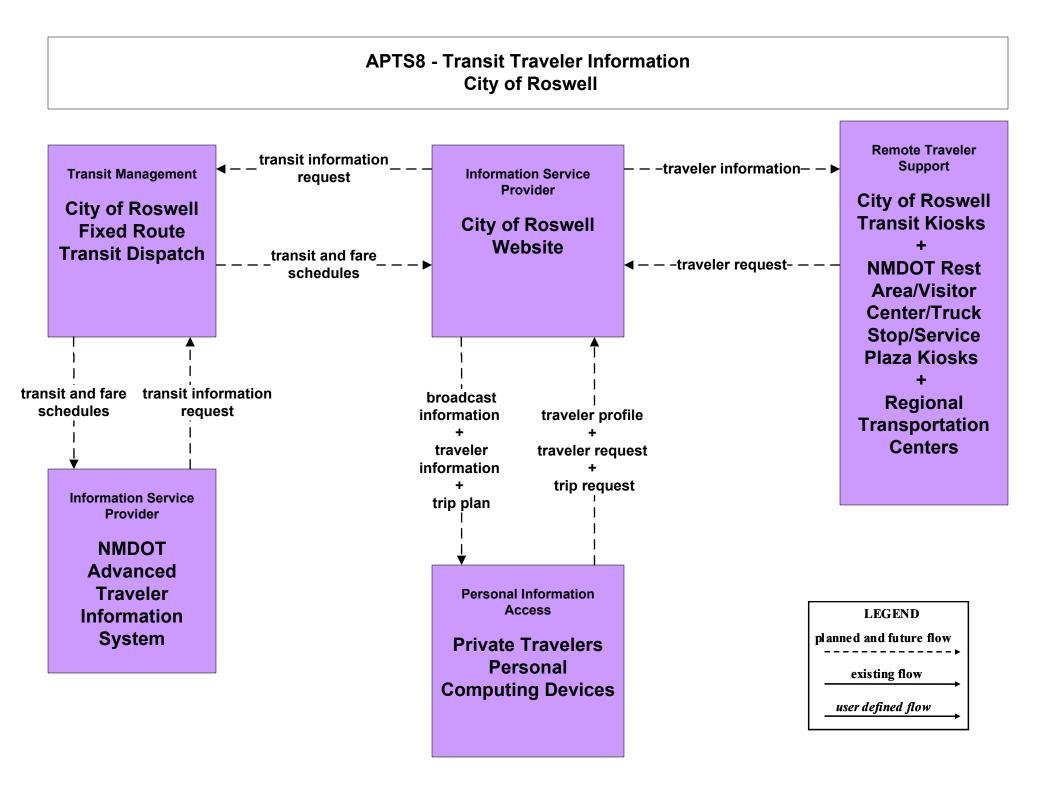


APTS7 - Multi-modal Coordination South Central RTD

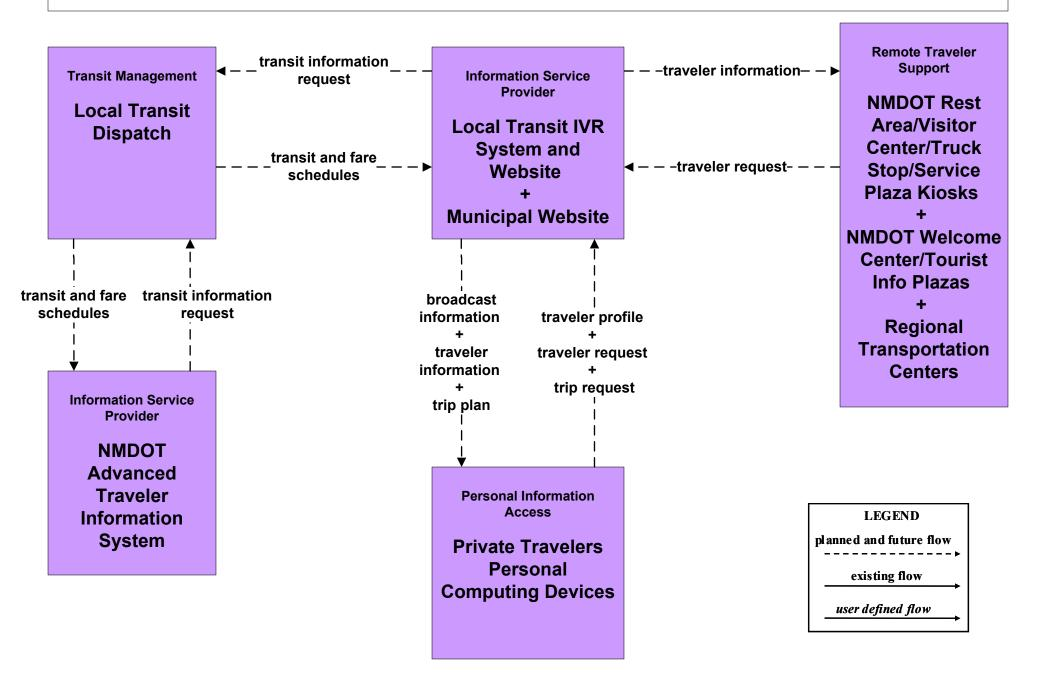


APTS7 - Multi-modal Coordination Southwest RTD

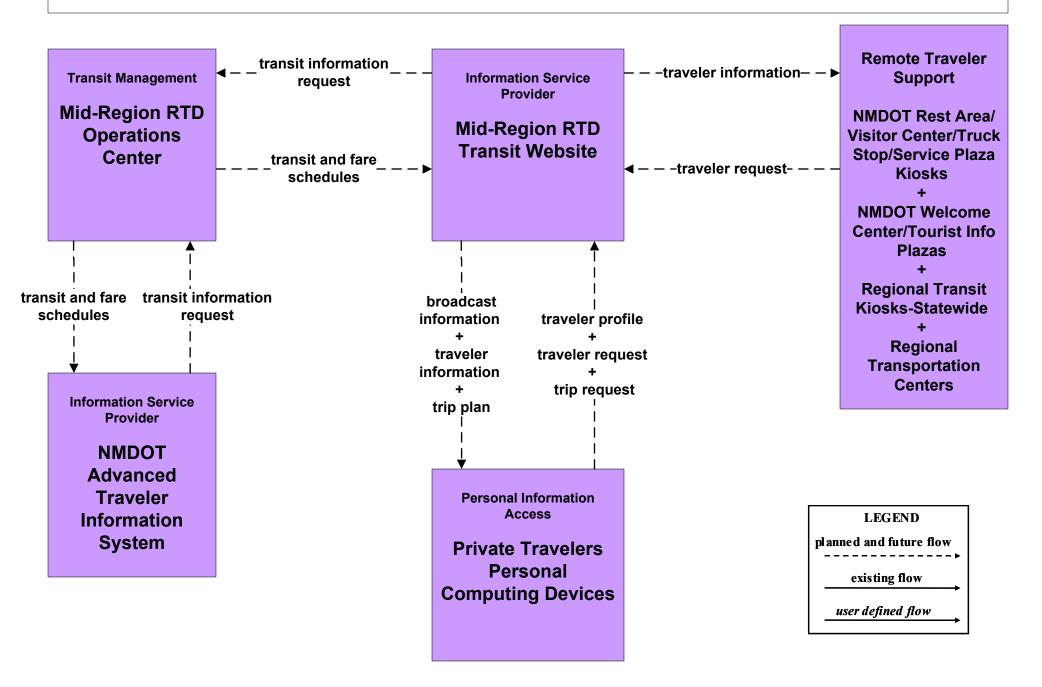




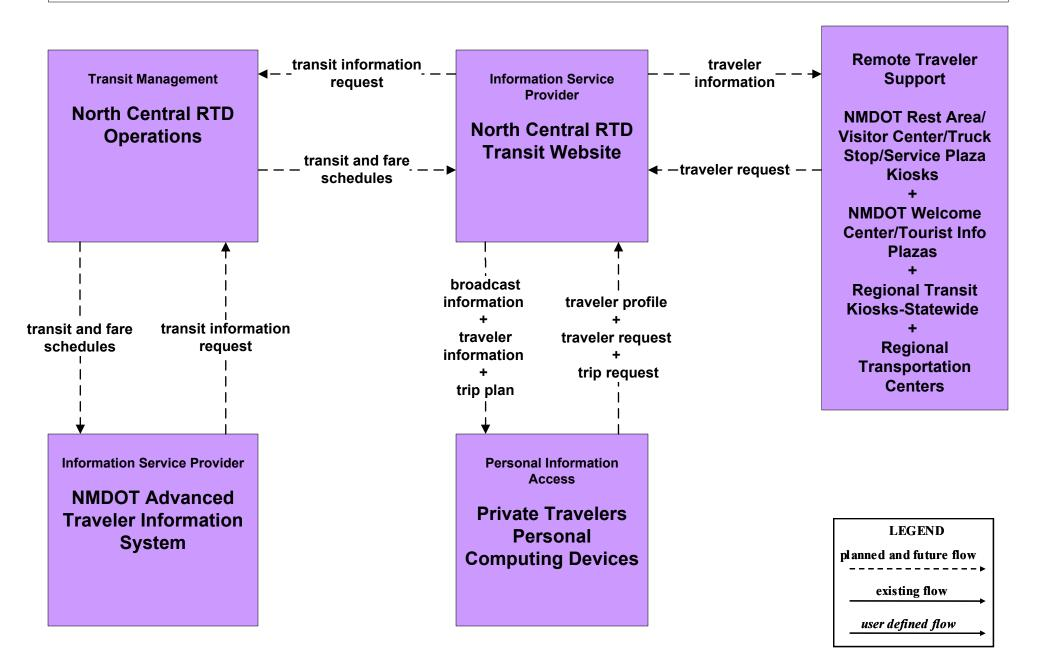
APTS8 - Transit Traveler Information Local Transit Operations



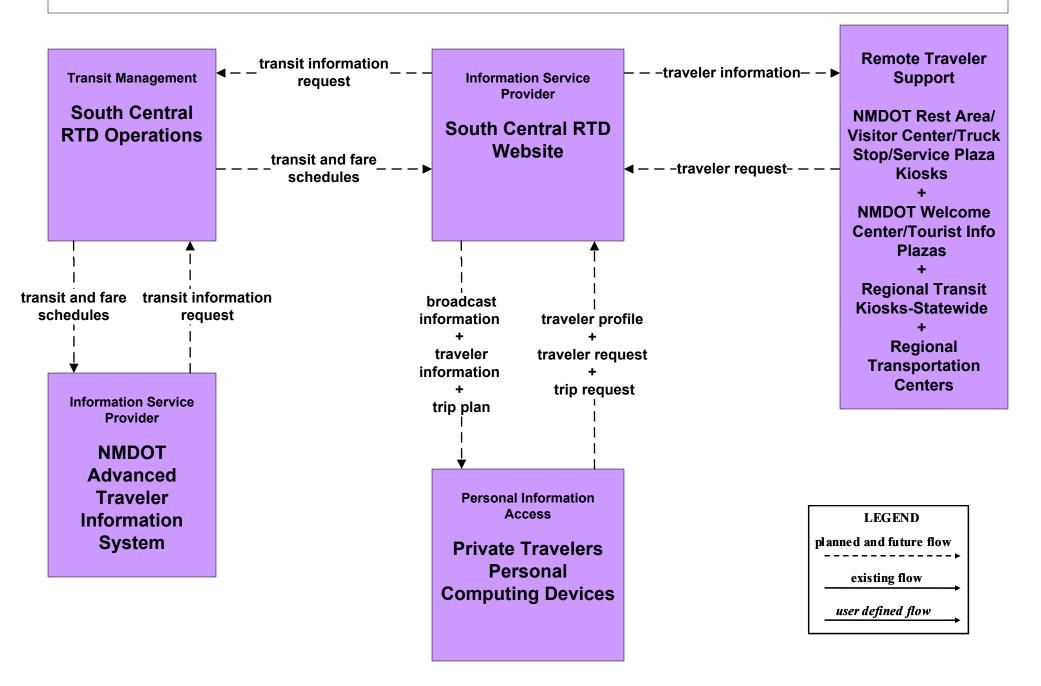
APTS8 - Transit Traveler Information MidRTD Operations



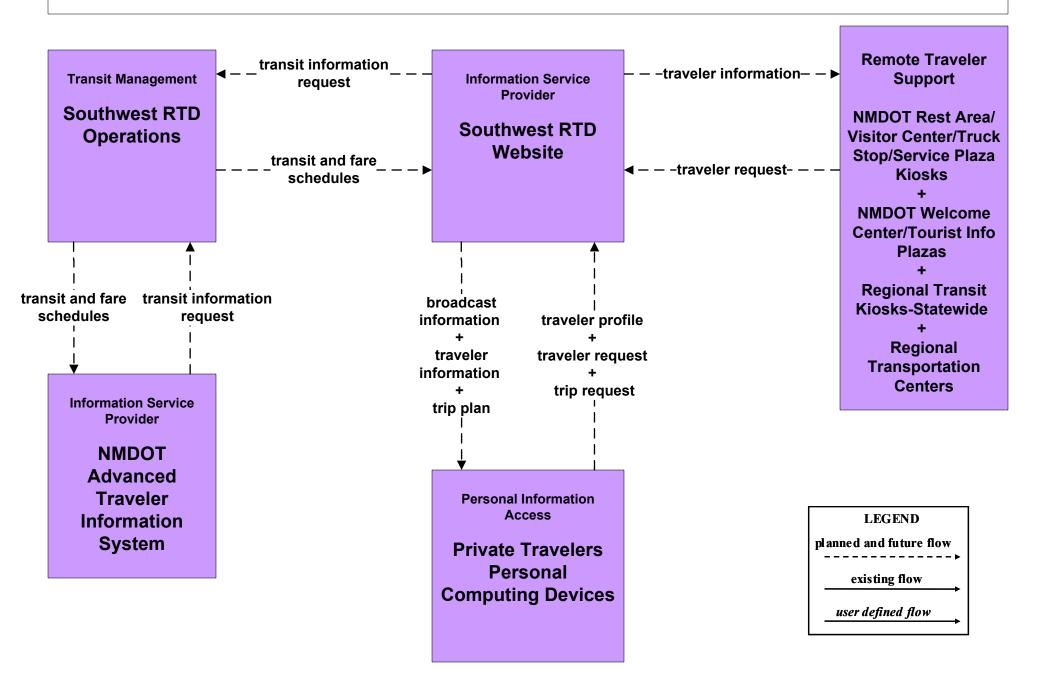
APTS8 - Transit Traveler Information North Central RTD



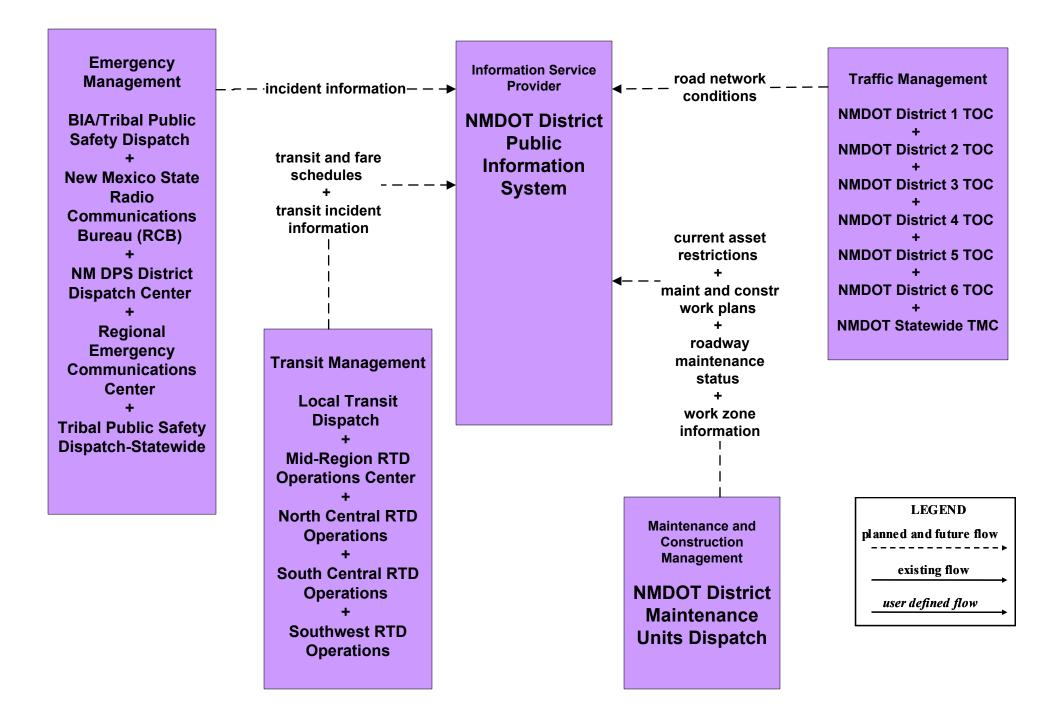
APTS8 - Transit Traveler Information South Central RTD



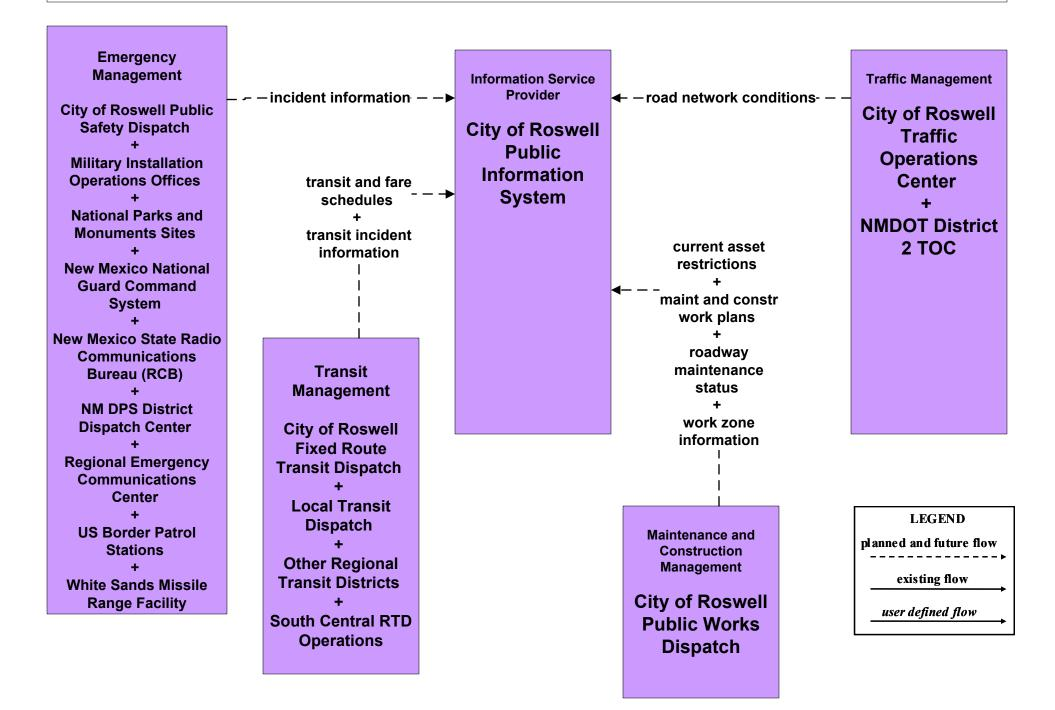
APTS8 - Transit Traveler Information Southwest RTD Operations



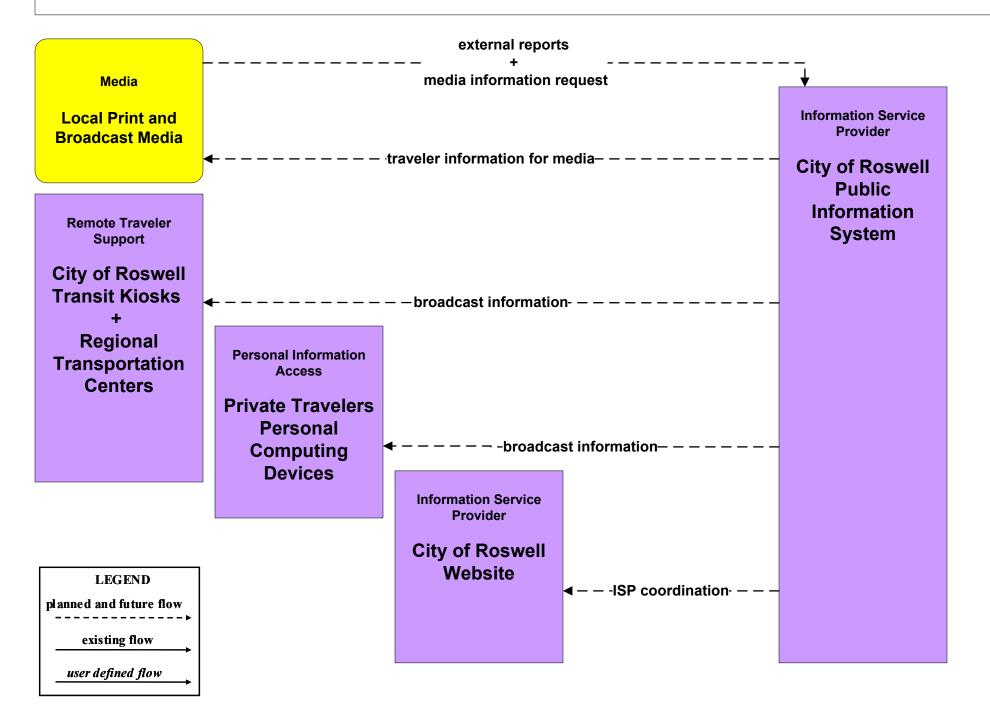
ATIS1 - Broadcast Traveler Information NMDOT District Public Information System (Inputs)



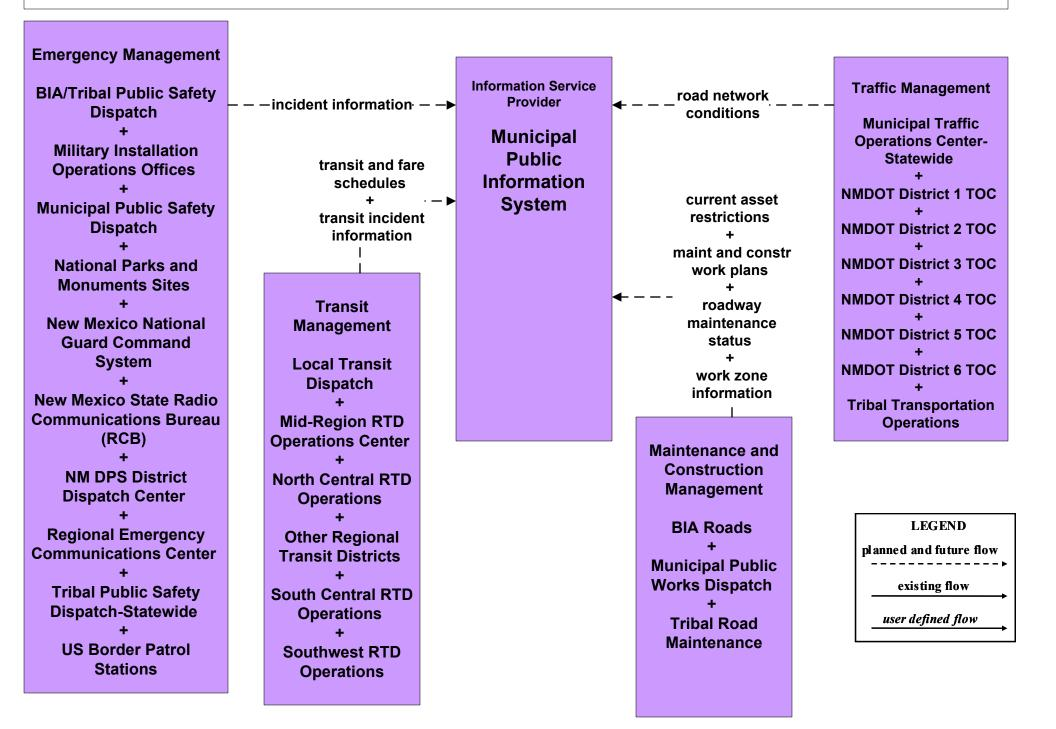
ATIS1 - Broadcast Traveler Information City of Roswell Public Information System (Inputs)



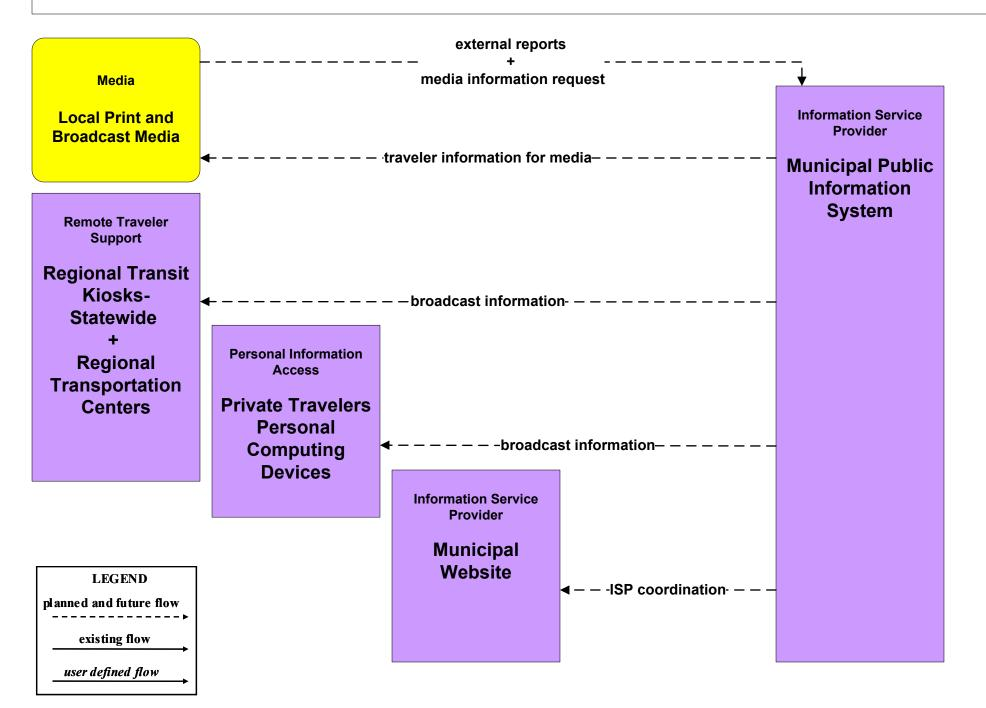
ATIS1 - Broadcast Traveler Information City of Roswell (Outputs)



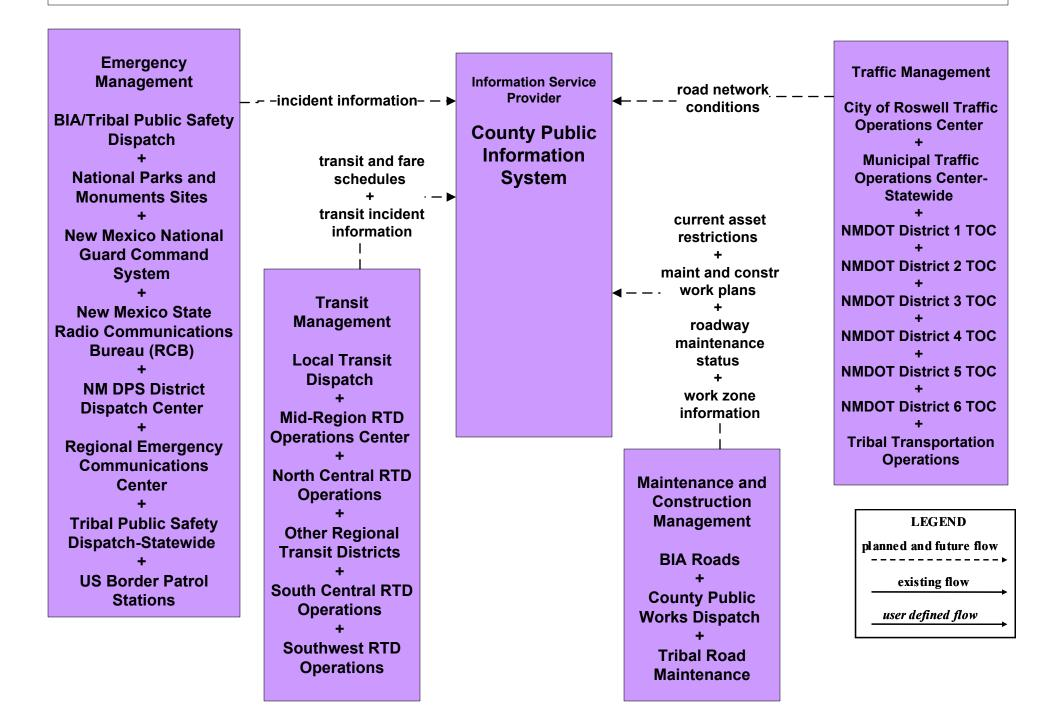
ATIS1 - Broadcast Traveler Information Municipal Public Information System (Inputs)



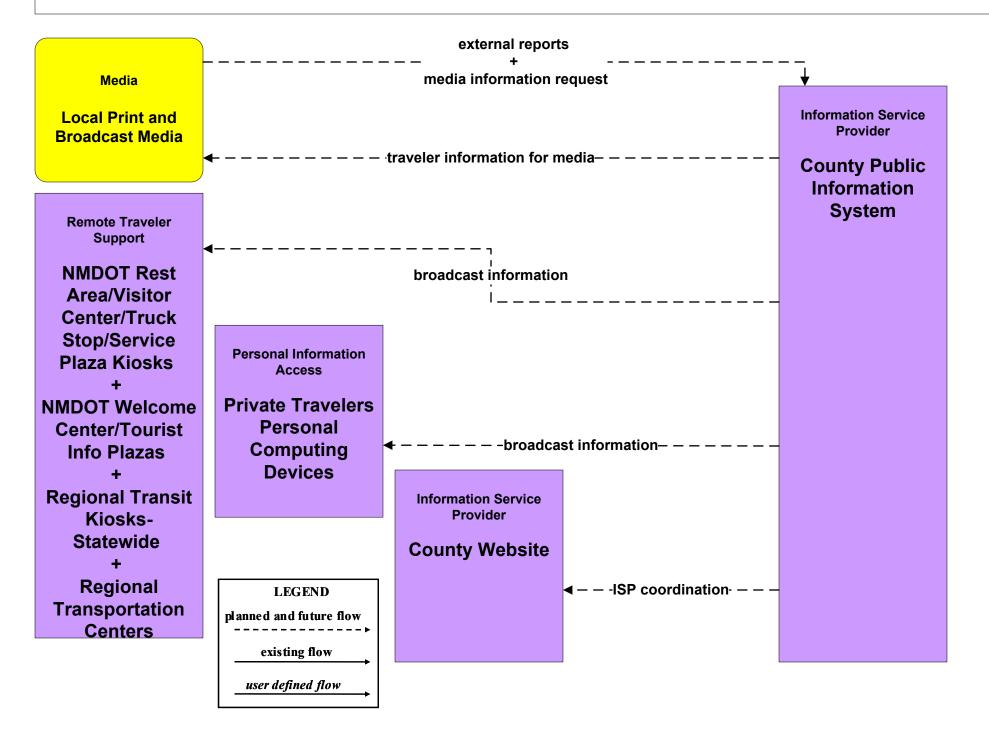
ATIS1 - Broadcast Traveler Information Municipal Public Information System (Outputs)

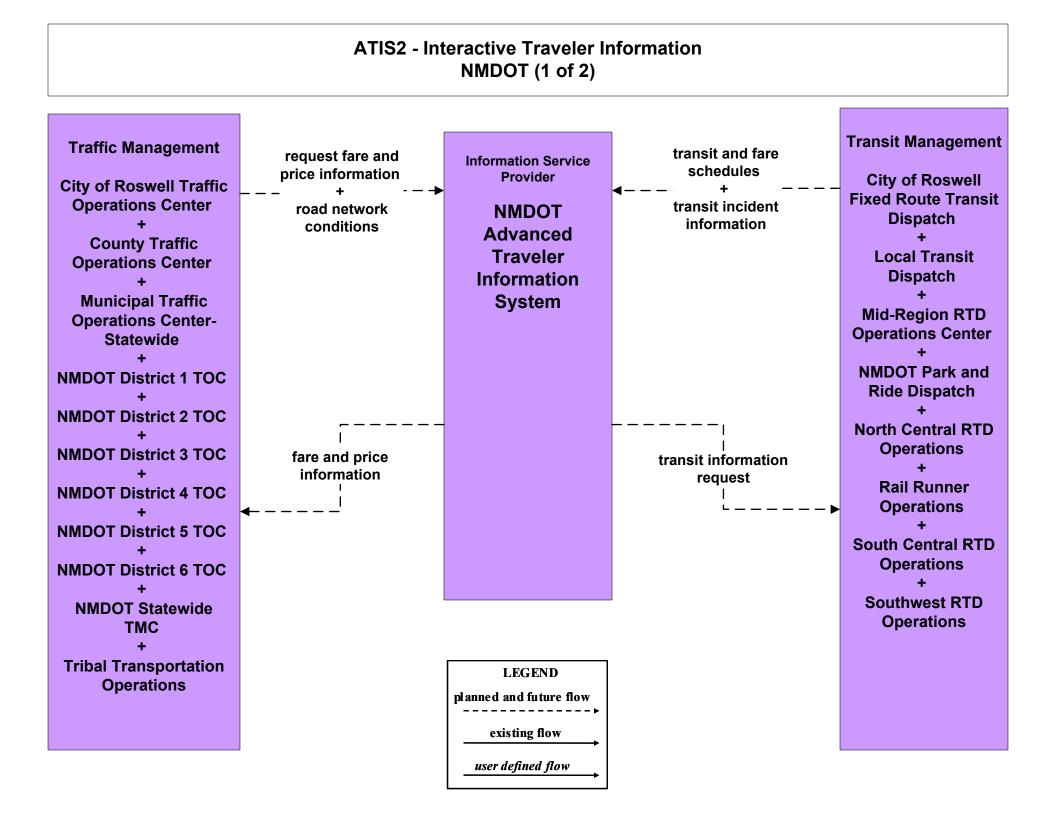


ATIS1 - Broadcast Traveler Information County Public Information System (Inputs)

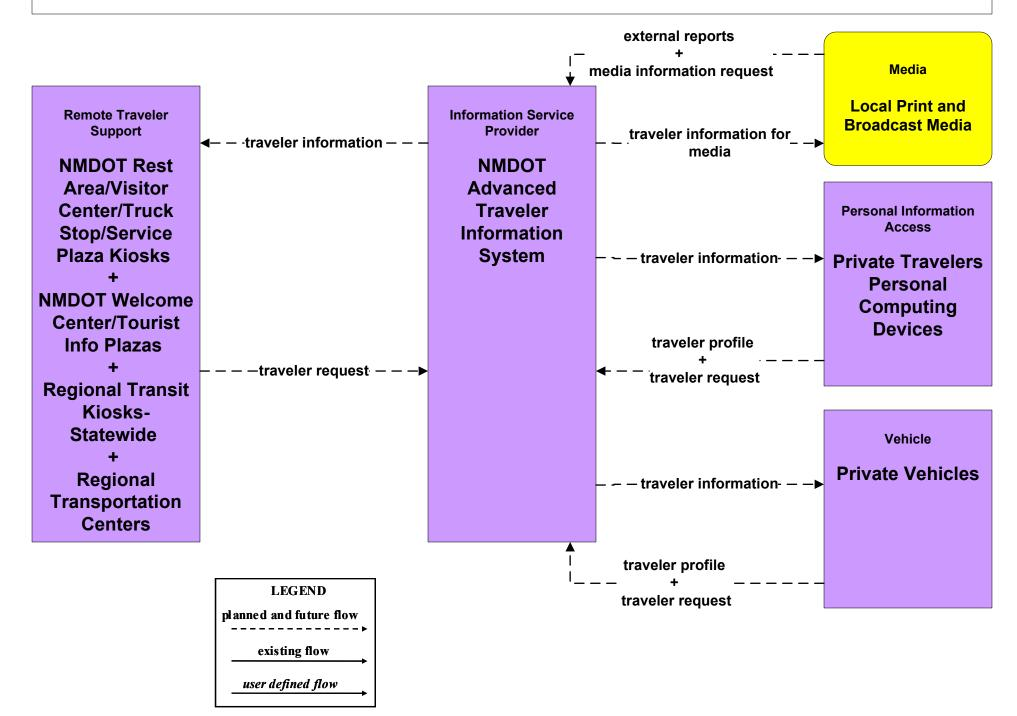


ATIS1 - Broadcast Traveler Information County Public Information System (Outputs)

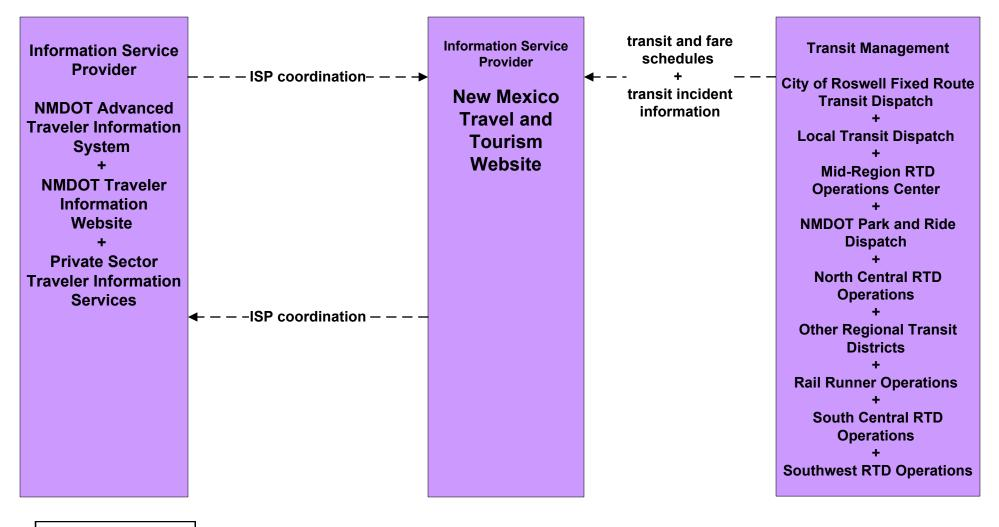


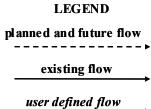


ATIS2 - Interactive Traveler Information NMDOT (2 of 2)

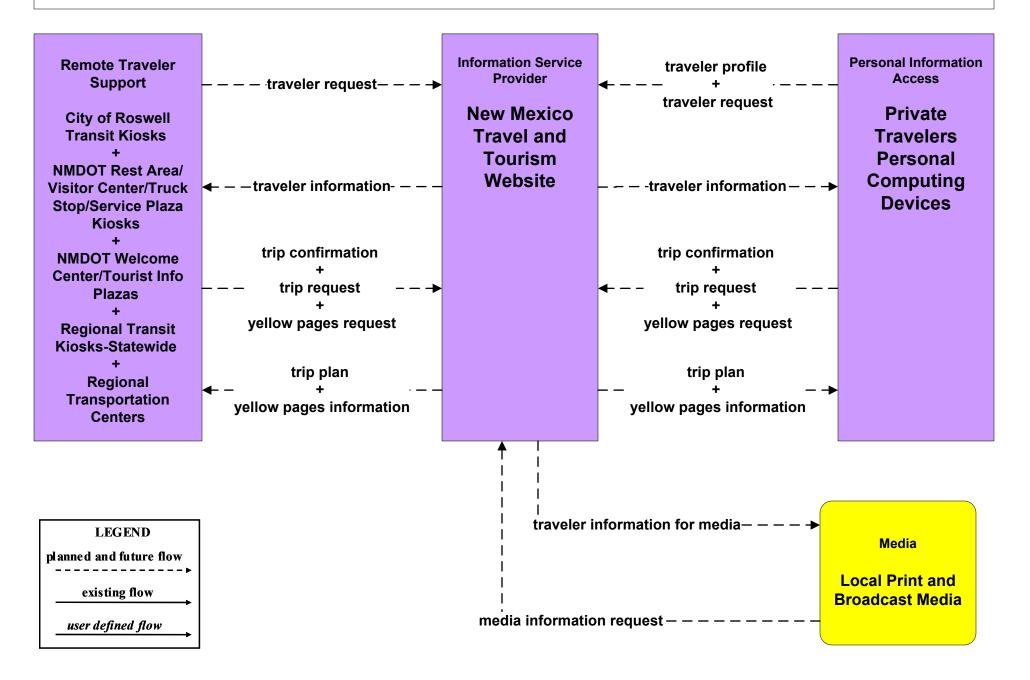


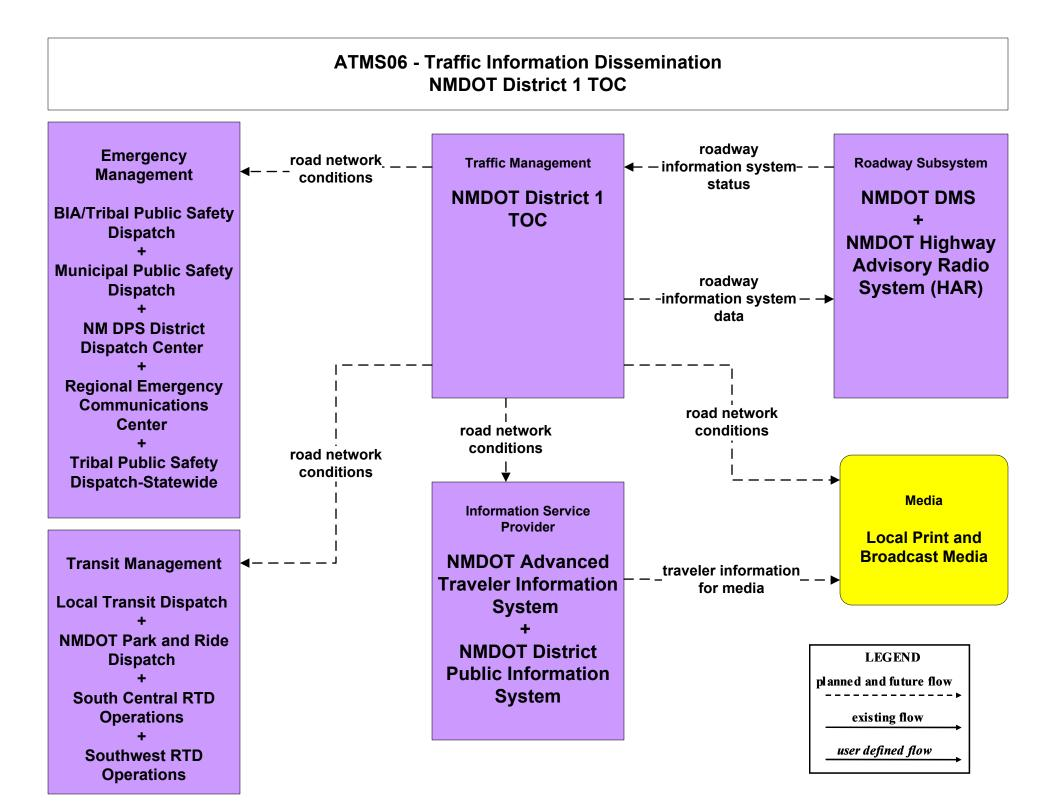
ATIS2 - Interactive Traveler Information New Mexico Travel and Tourism (Inputs) (2 of 3)



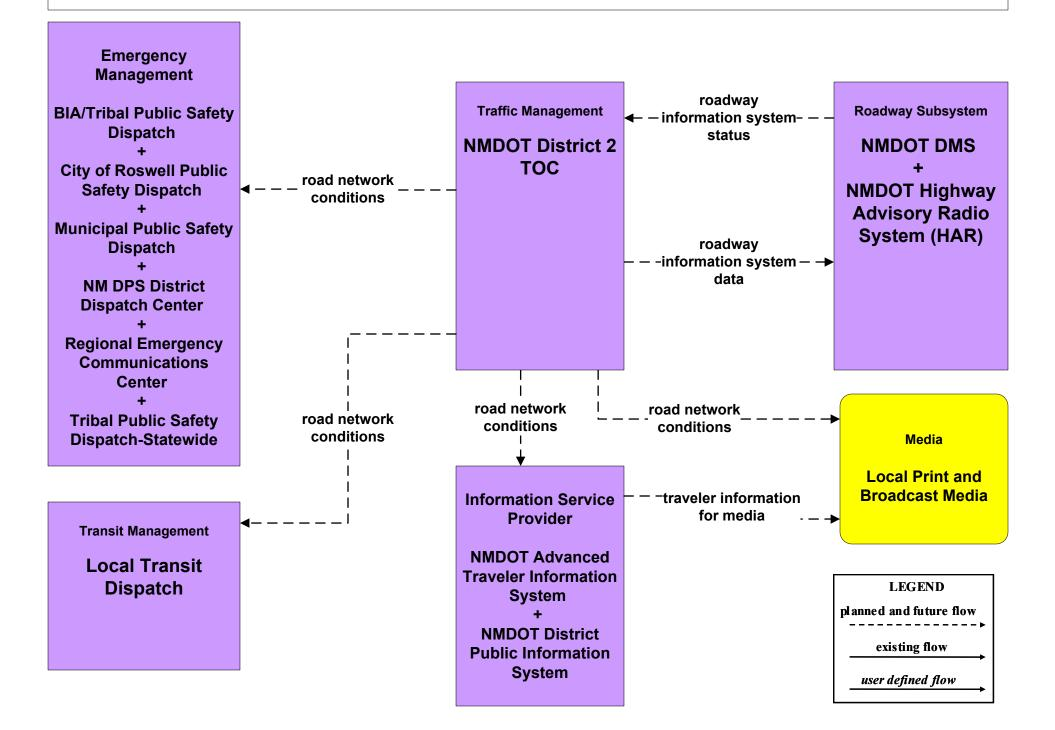


ATIS2 - Interactive Traveler Information New Mexico Travel and Tourism (Outputs) (3 of 3)

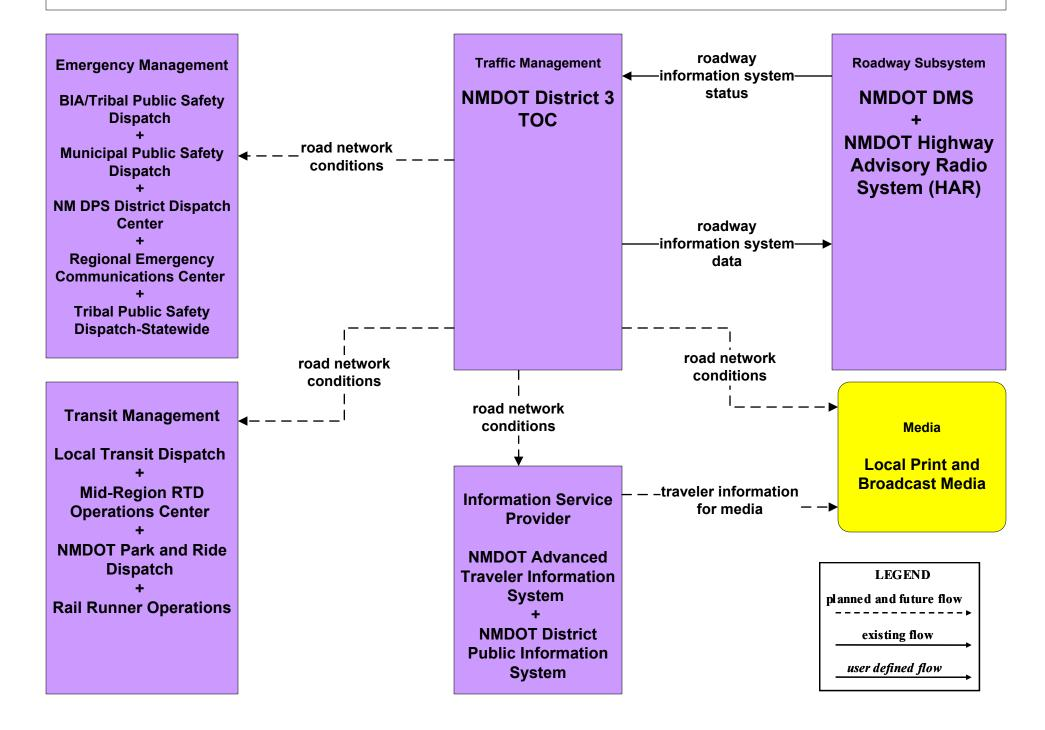




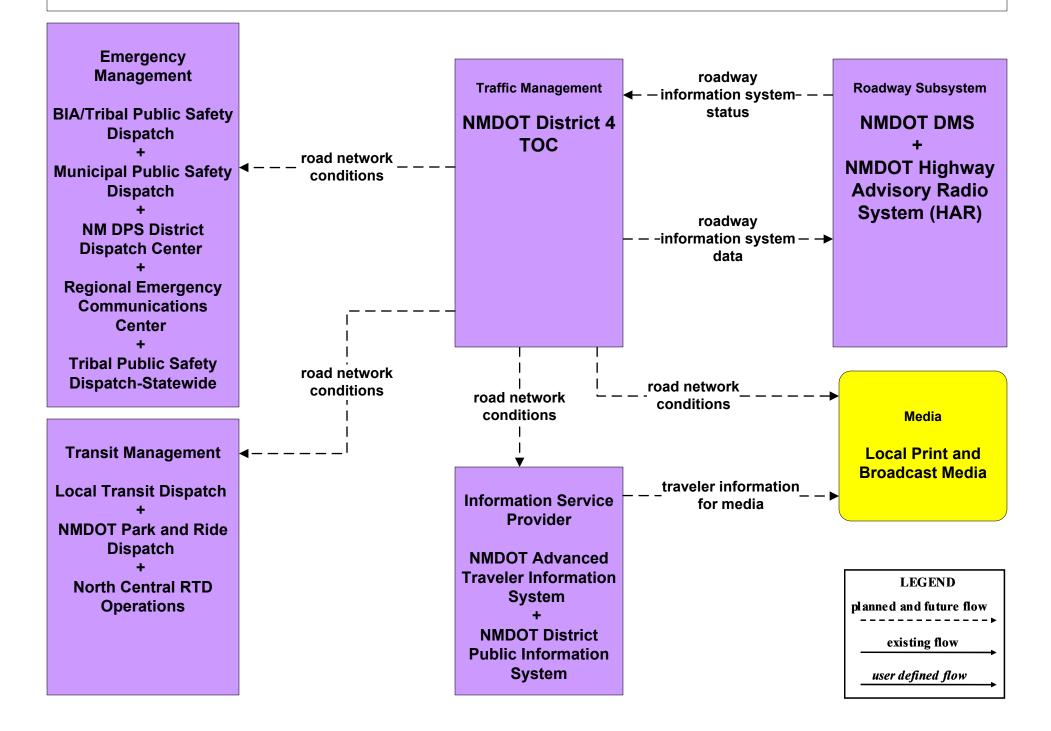
ATMS06 - Traffic Information Dissemination NMDOT District 2 TOC



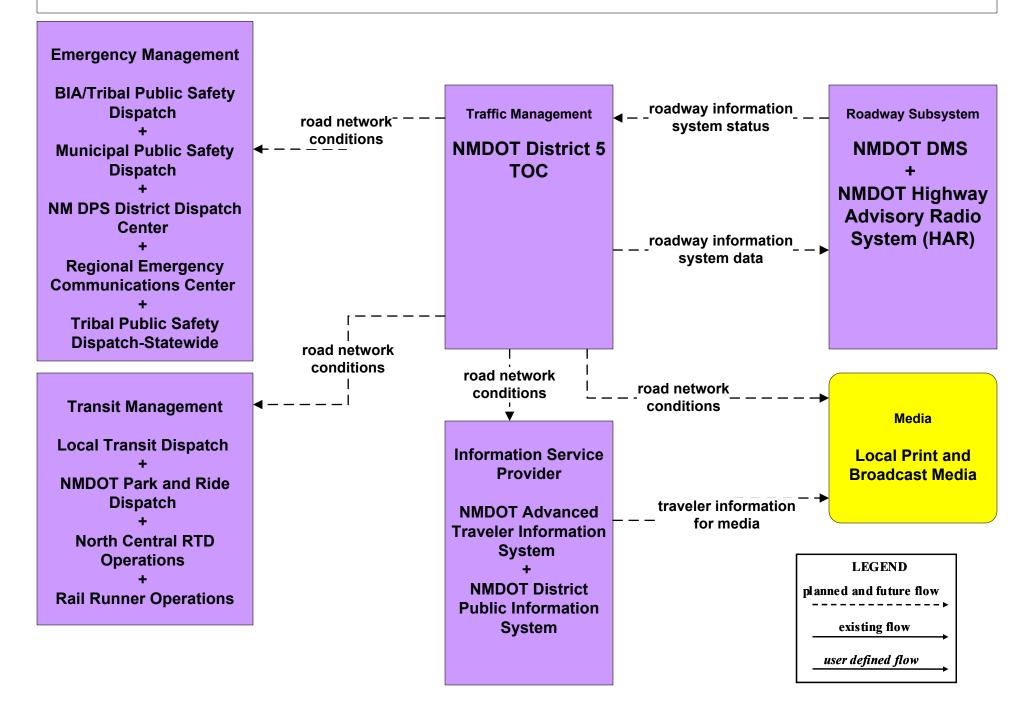
ATMS06 - Traffic Information Dissemination NMDOT District 3 TOC



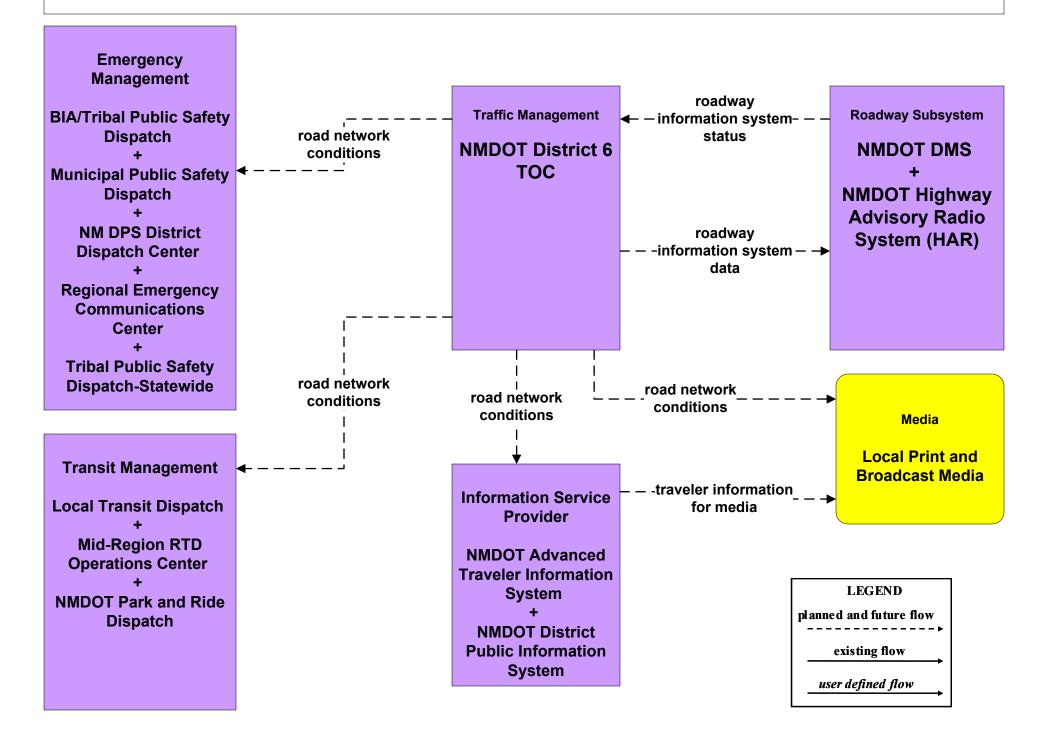
ATMS06 - Traffic Information Dissemination NMDOT District 4 TOC



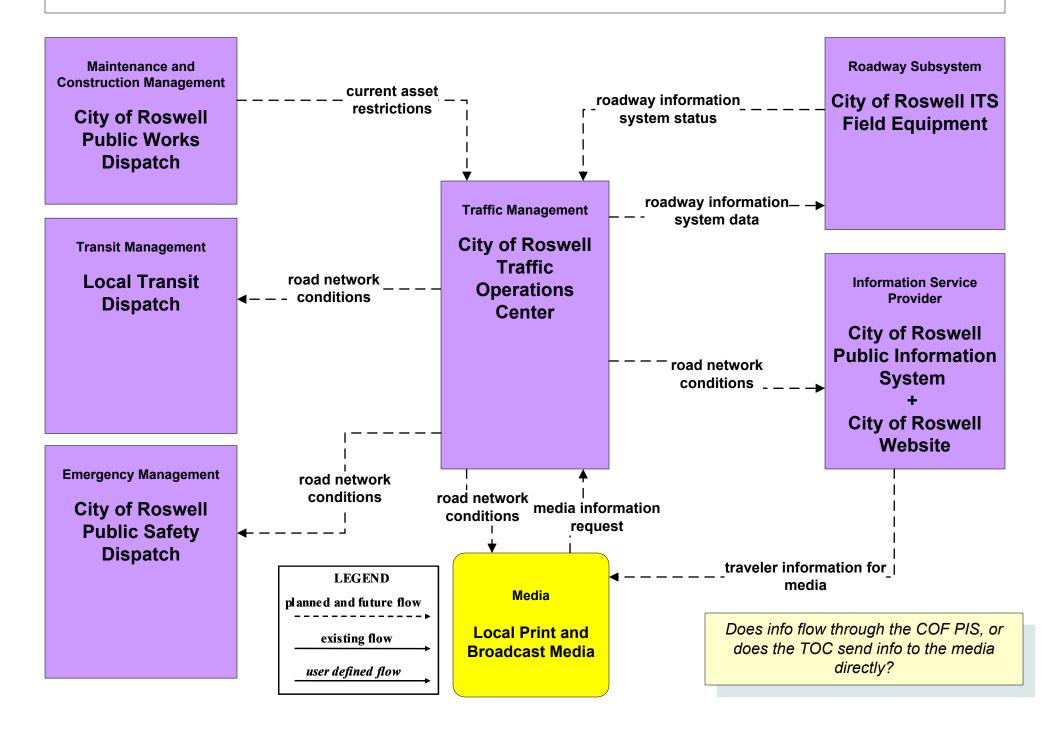
ATMS06 - Traffic Information Dissemination NMDOT District 5 TMC



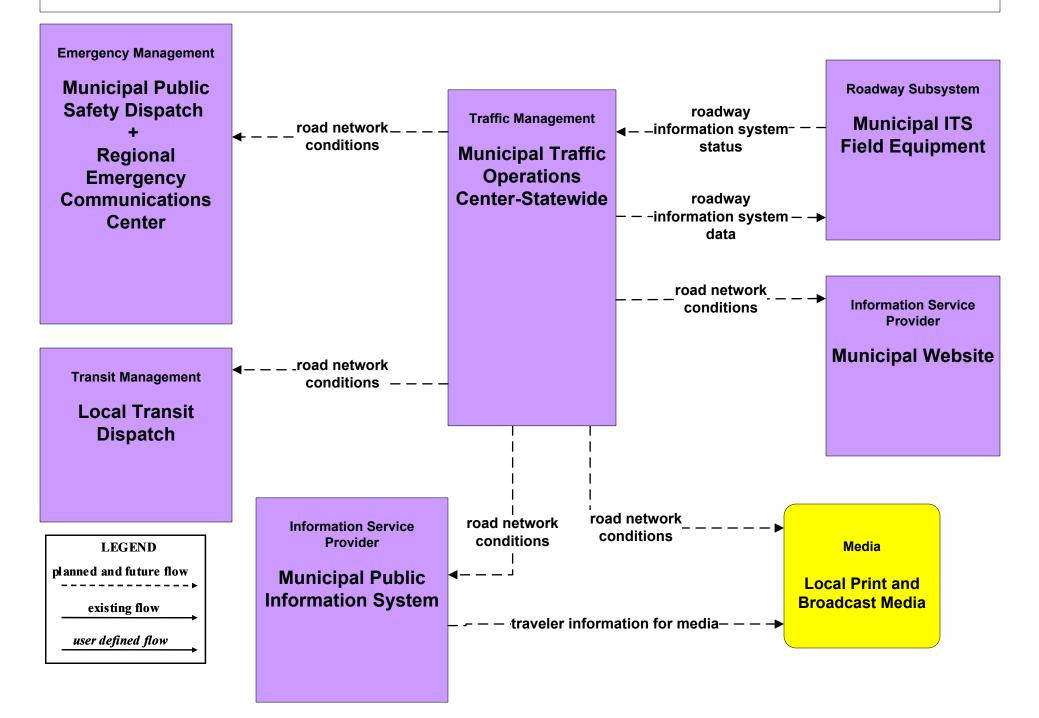
ATMS06 - Traffic Information Dissemination NMDOT District 6 TOC



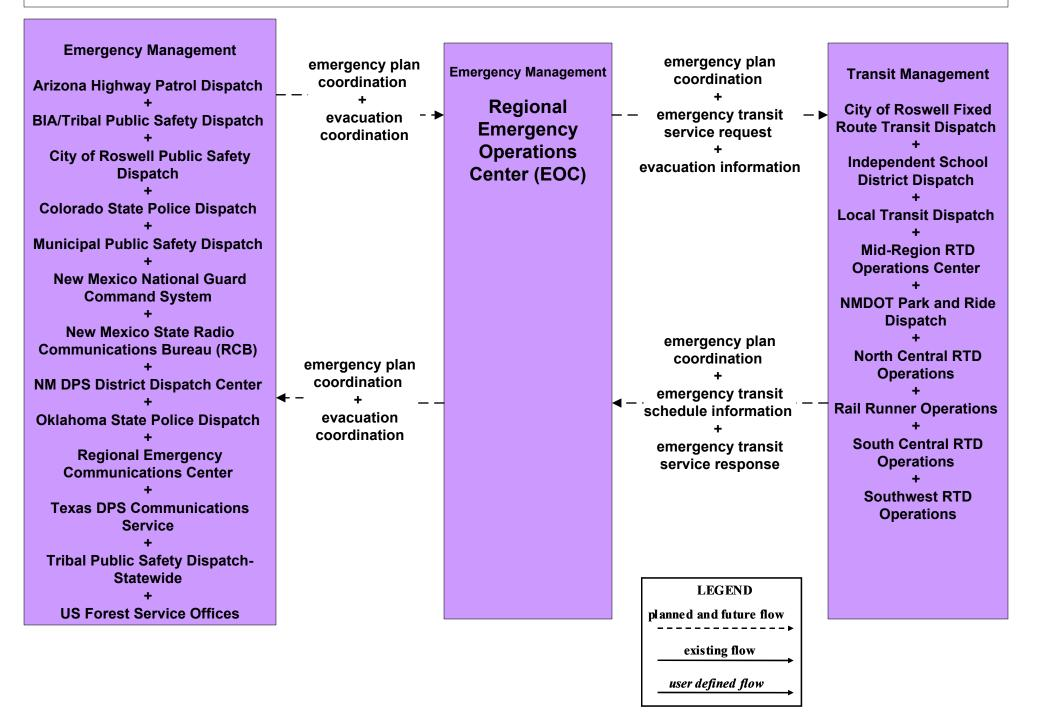
ATMS06 - Traffic Information Dissemination City of Roswell



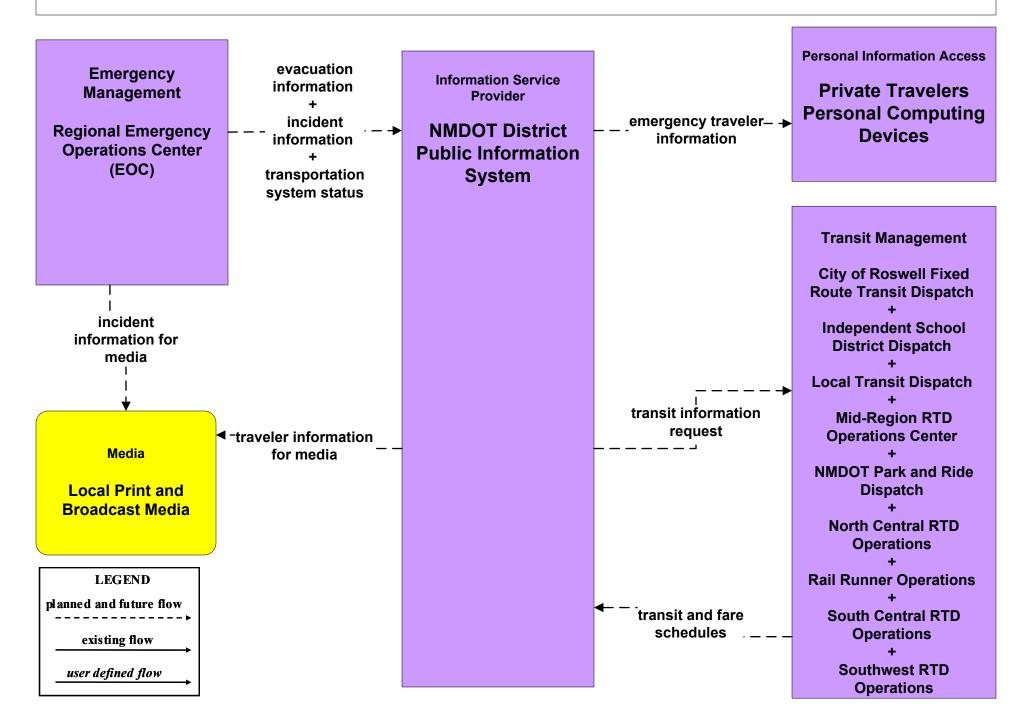
ATMS06 - Traffic Information Dissemination Municipalities



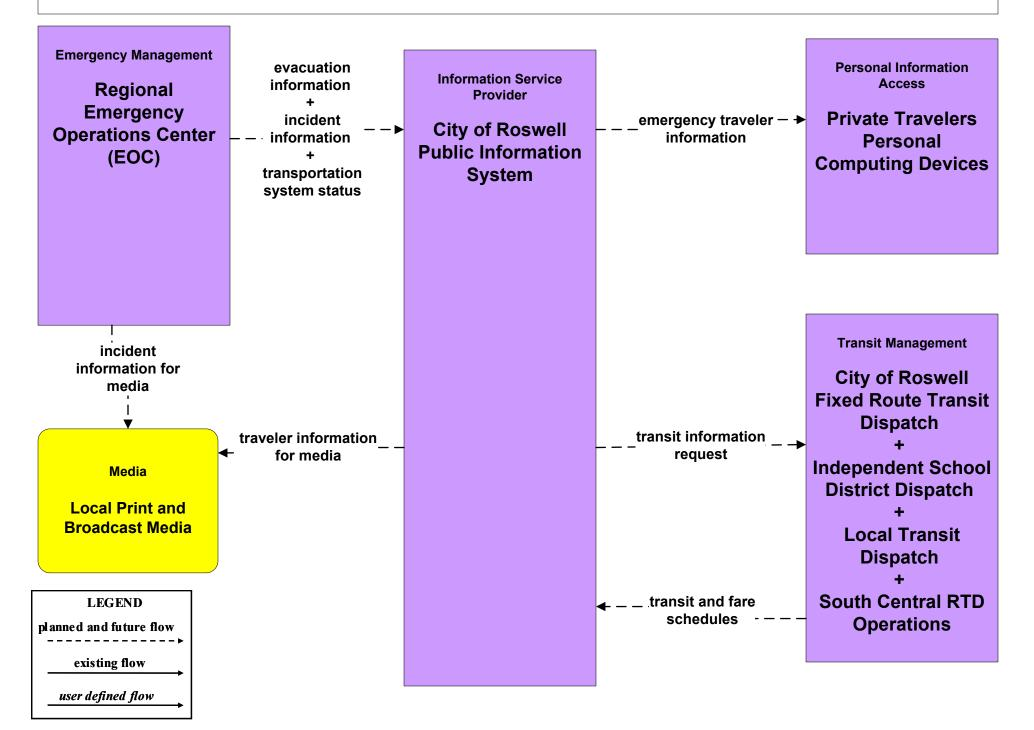
EM09 - Evacuation and Reentry Management Regional EOC (1 of 2)



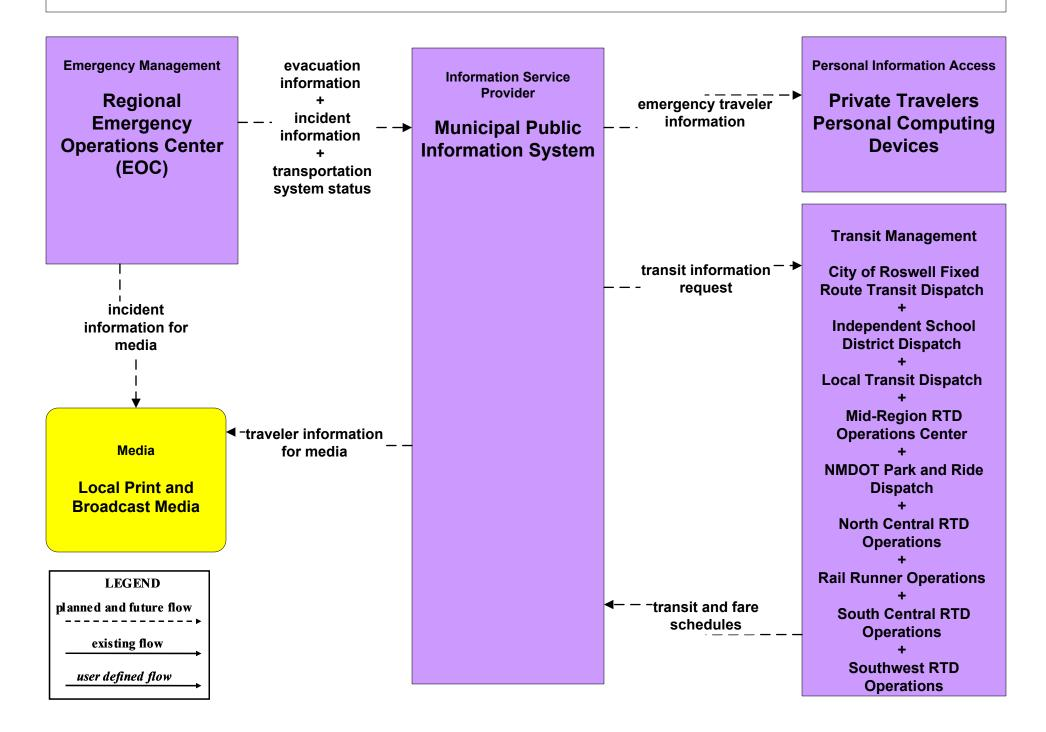
EM10 - Disaster Traveler Information NMDOT District Public Information System



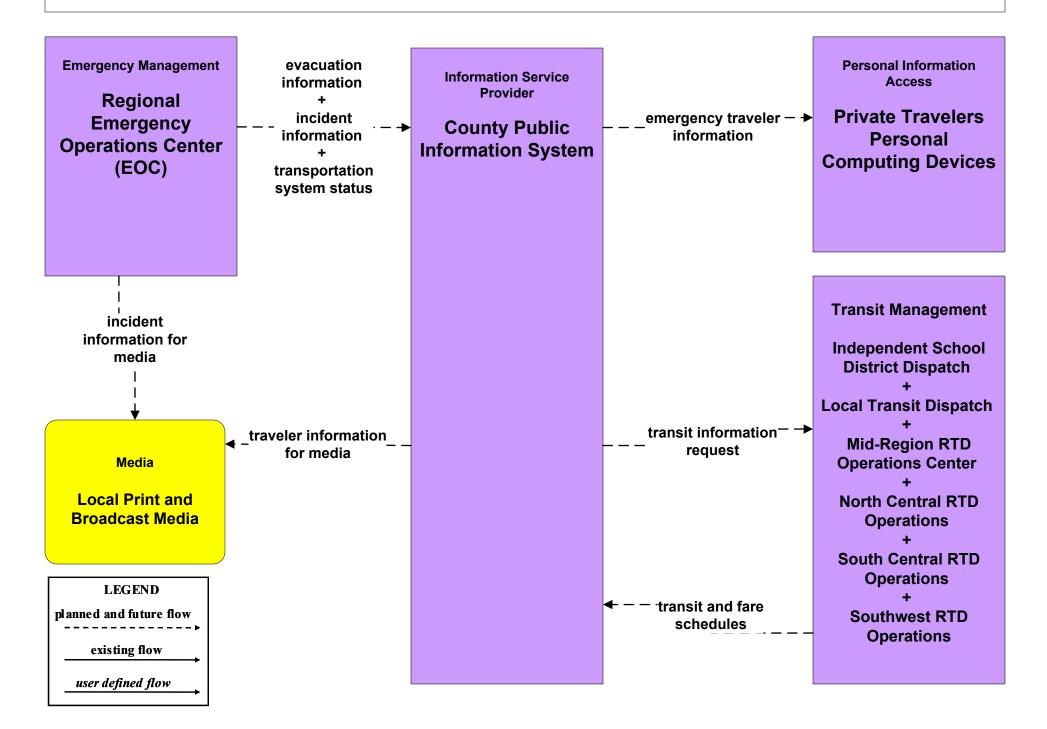
EM10 - Disaster Traveler Information City of Roswell Public Information System



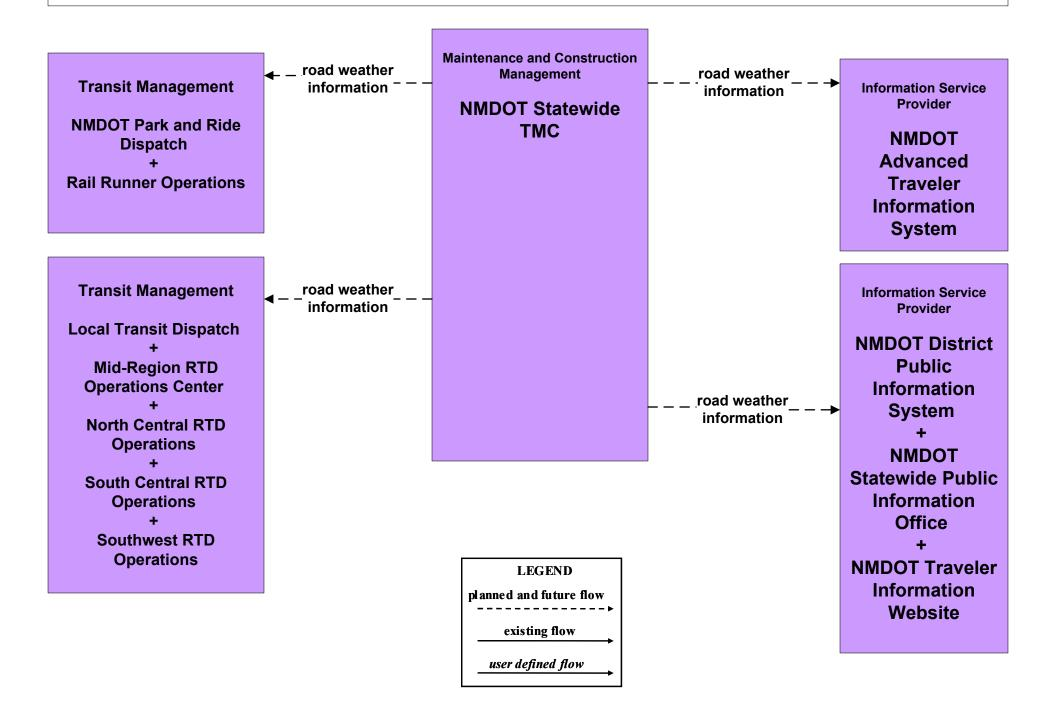
EM10 - Disaster Traveler Information Municipal Public Information Office

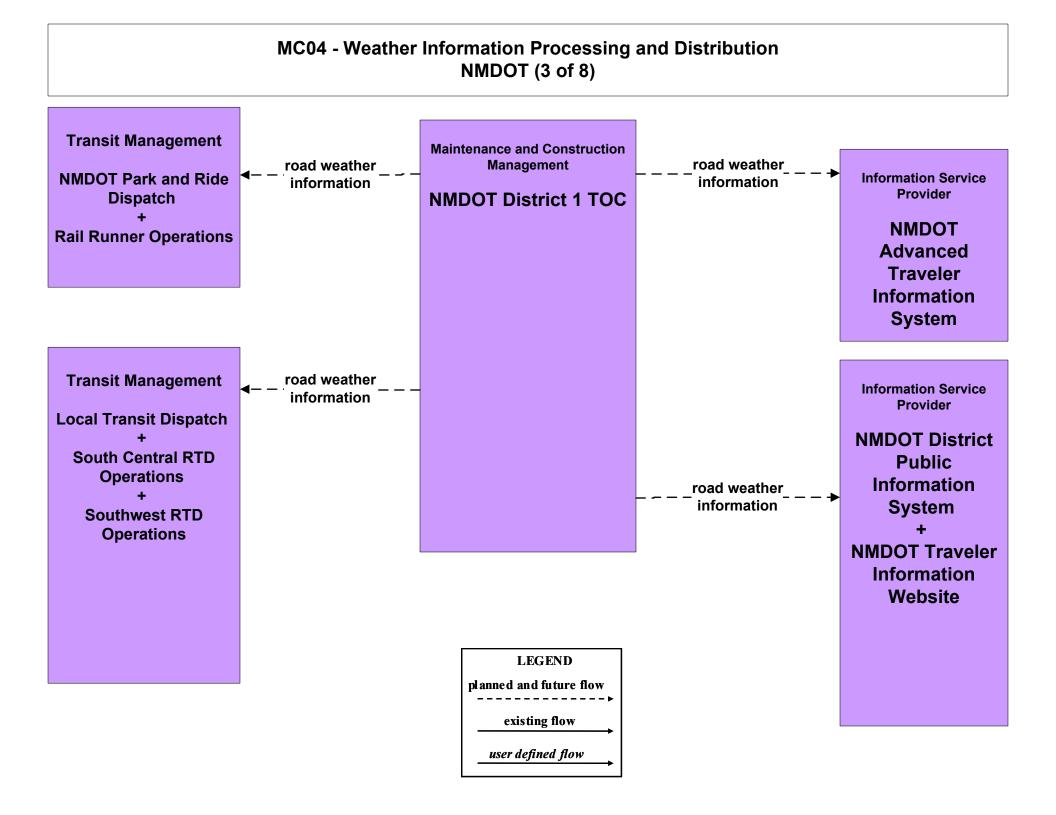


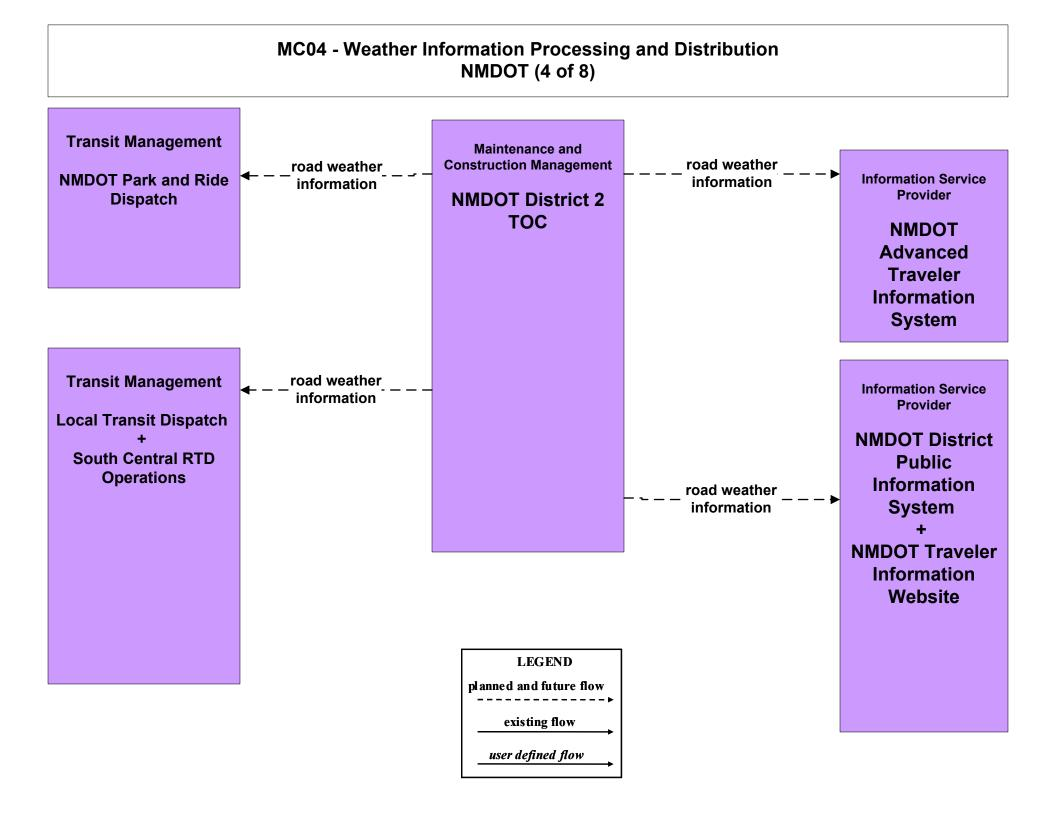
EM10 - Disaster Traveler Information County Public Information System

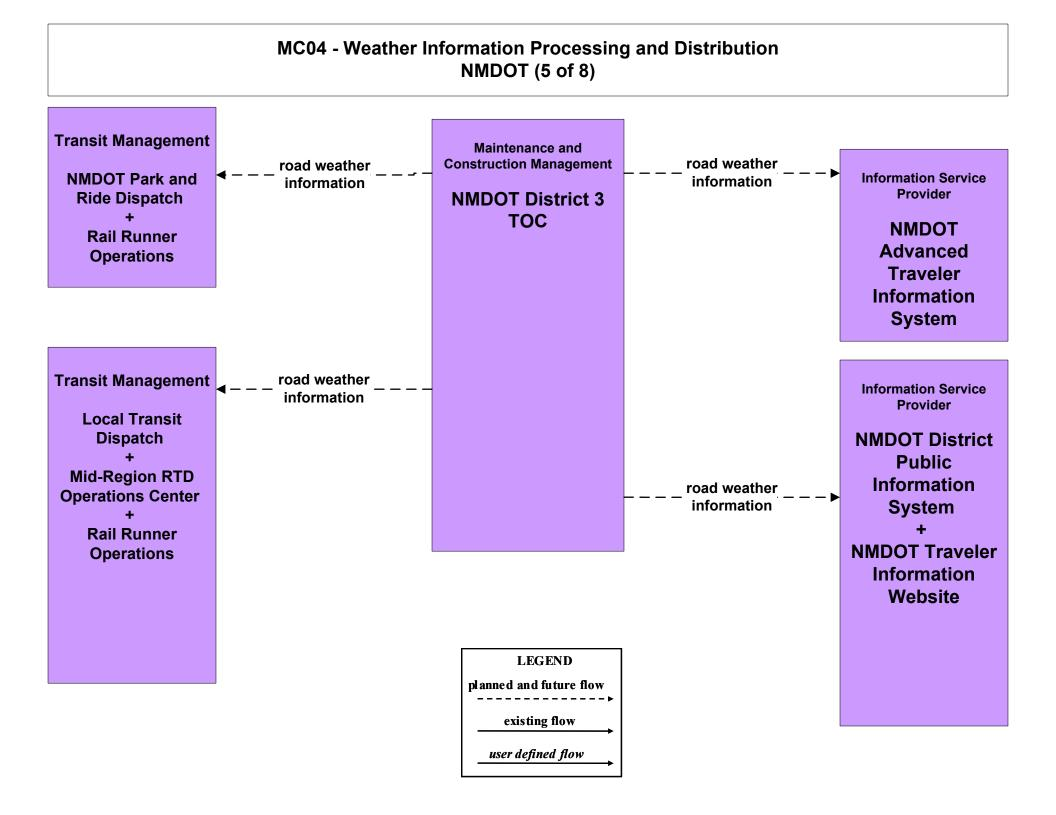


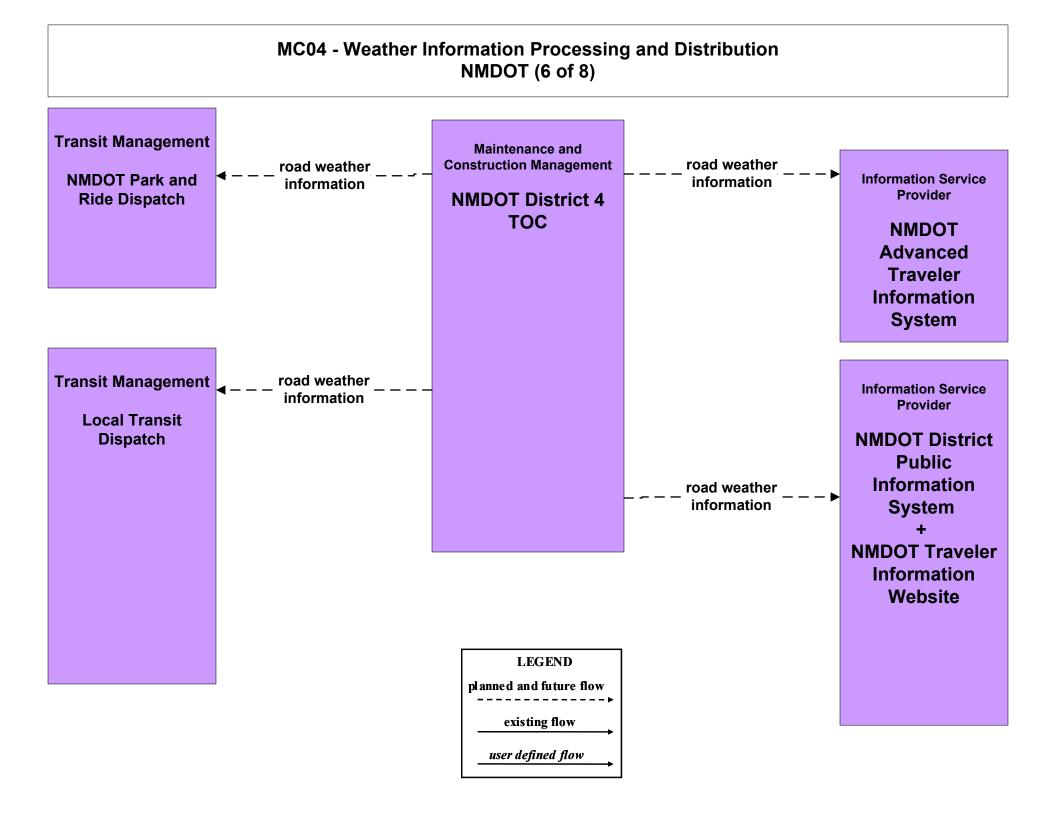
MC04 - Weather Information Processing and Distribution NMDOT (2 of 8)

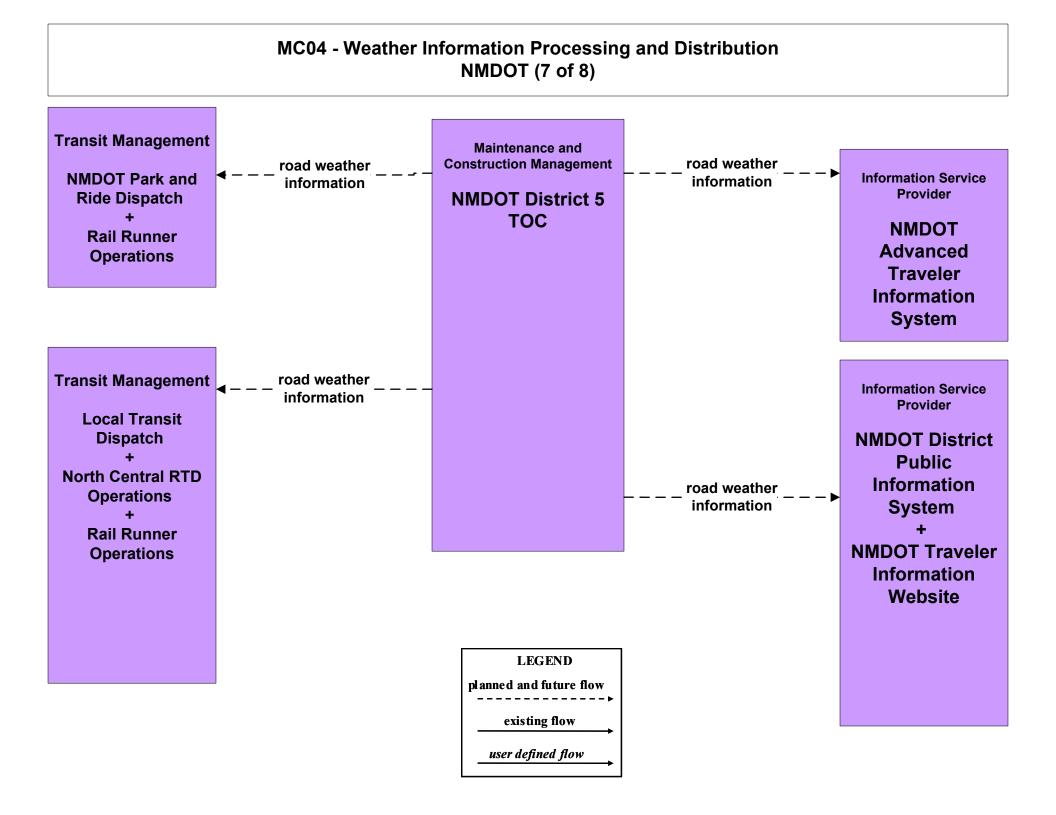


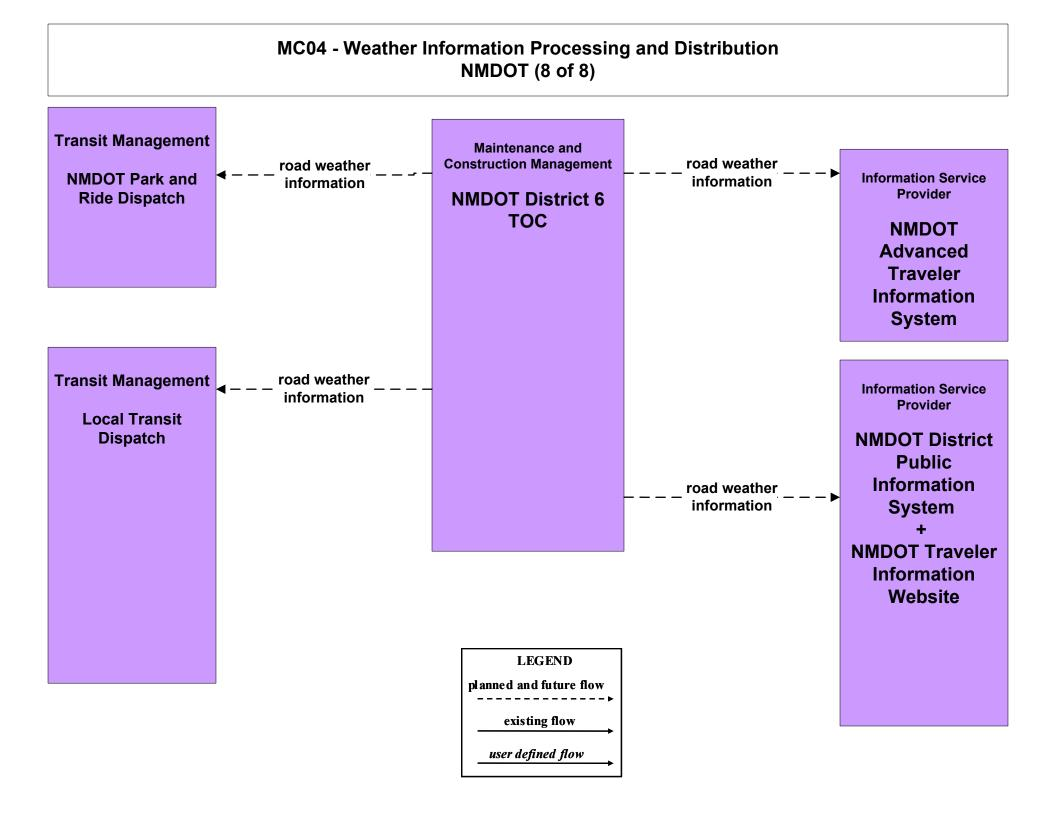




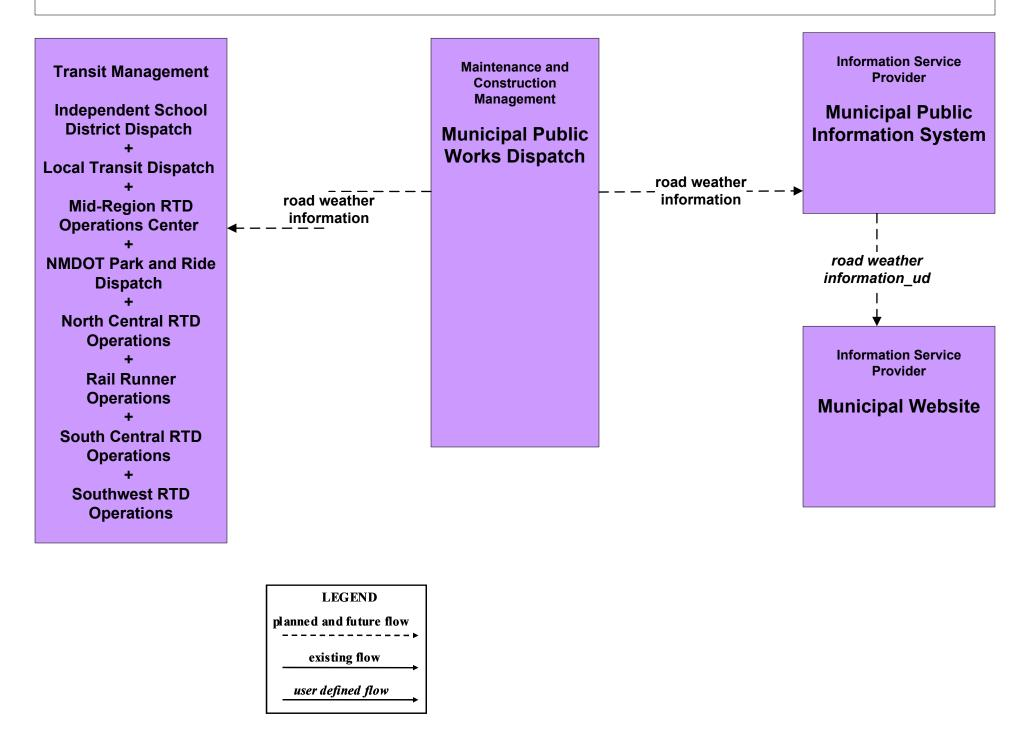







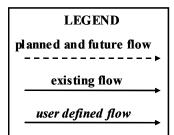


MC04 - Weather Information Processing and Distribution Municipalities (2 of 2)

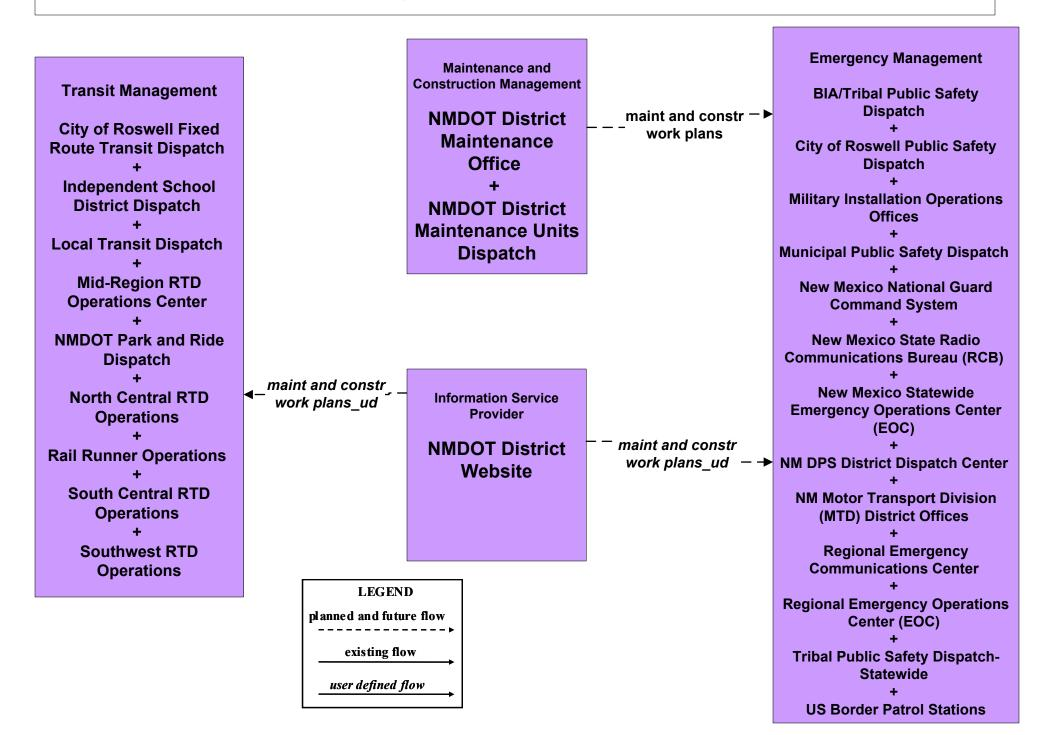


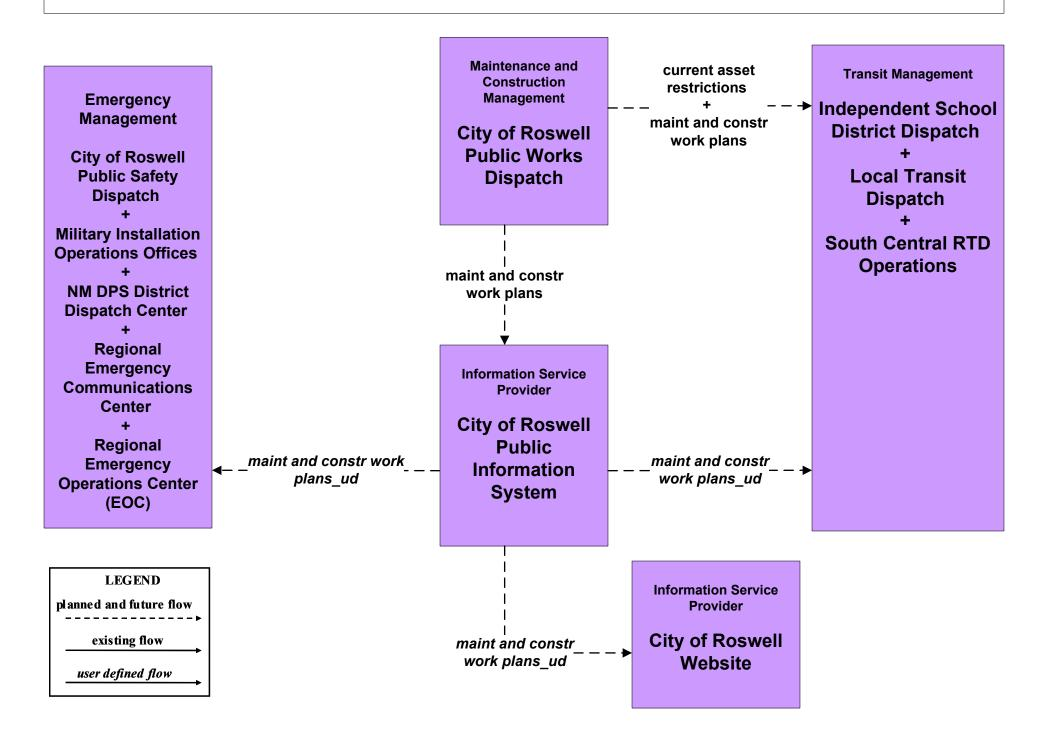
MC04 - Weather Information Processing and Distribution Counties (2 of 2)

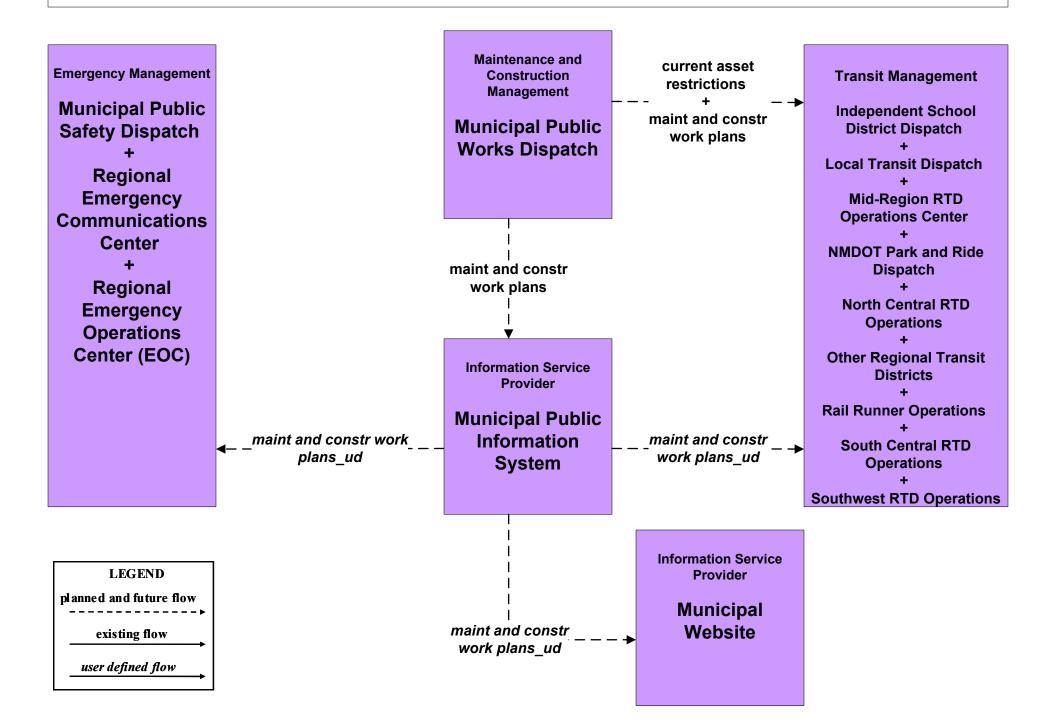




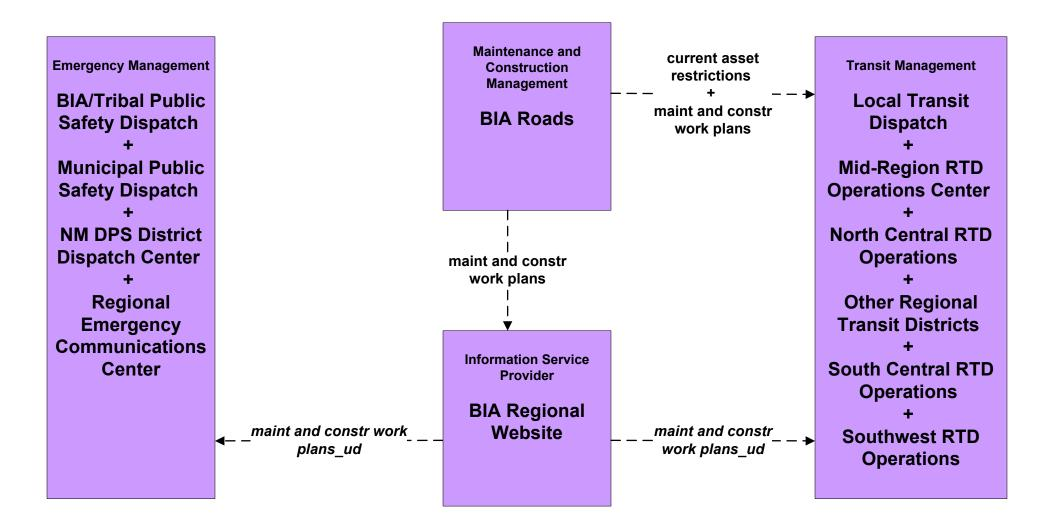
MC10 - Maintenance and Construction Activity Coordination Activity Coordination - NMDOT (3 of 3)

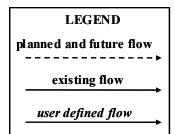






MC10 - Maintenance and Construction Activity Coordination BIA (2 of 2)





MC10 - Maintenance and Construction Activity Coordination Tribal (2 of 2)

