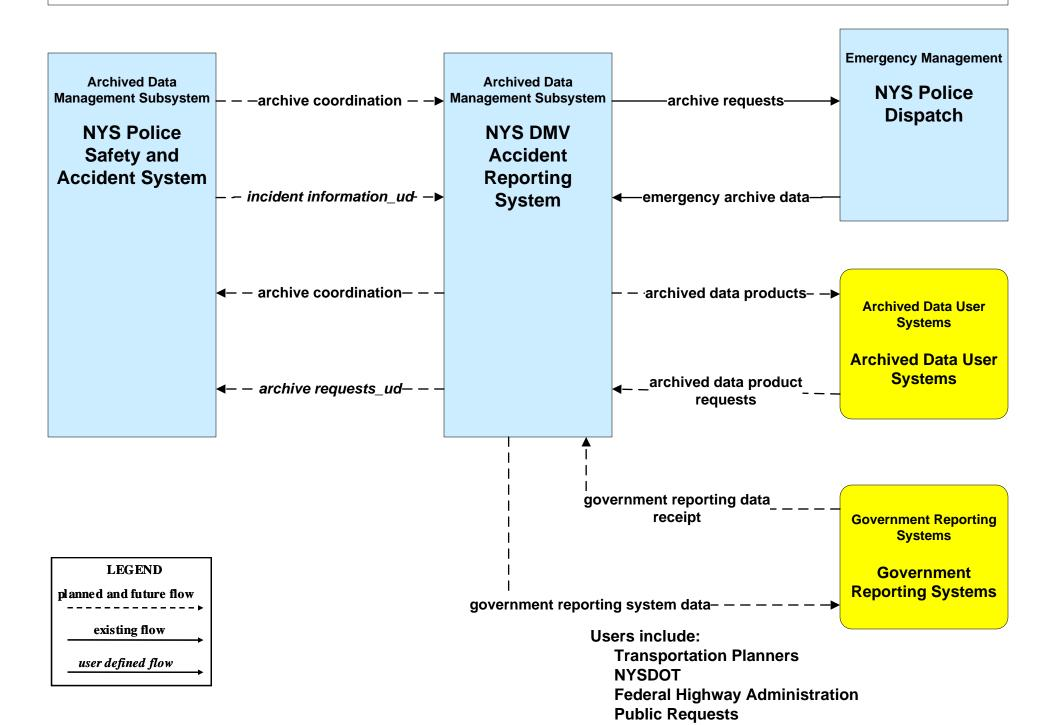
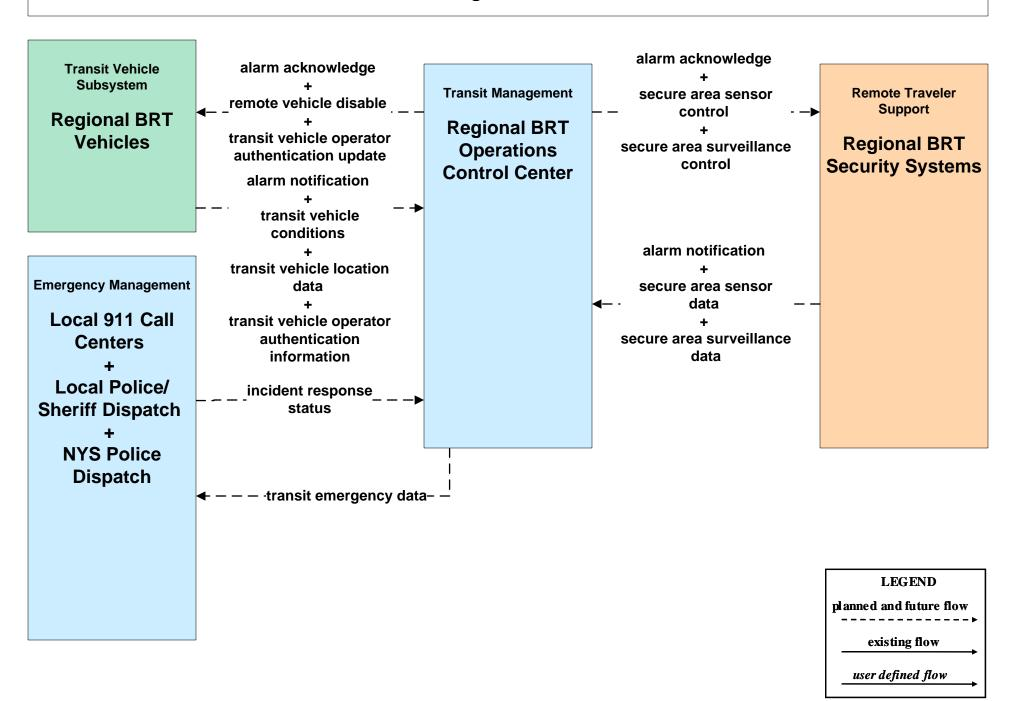
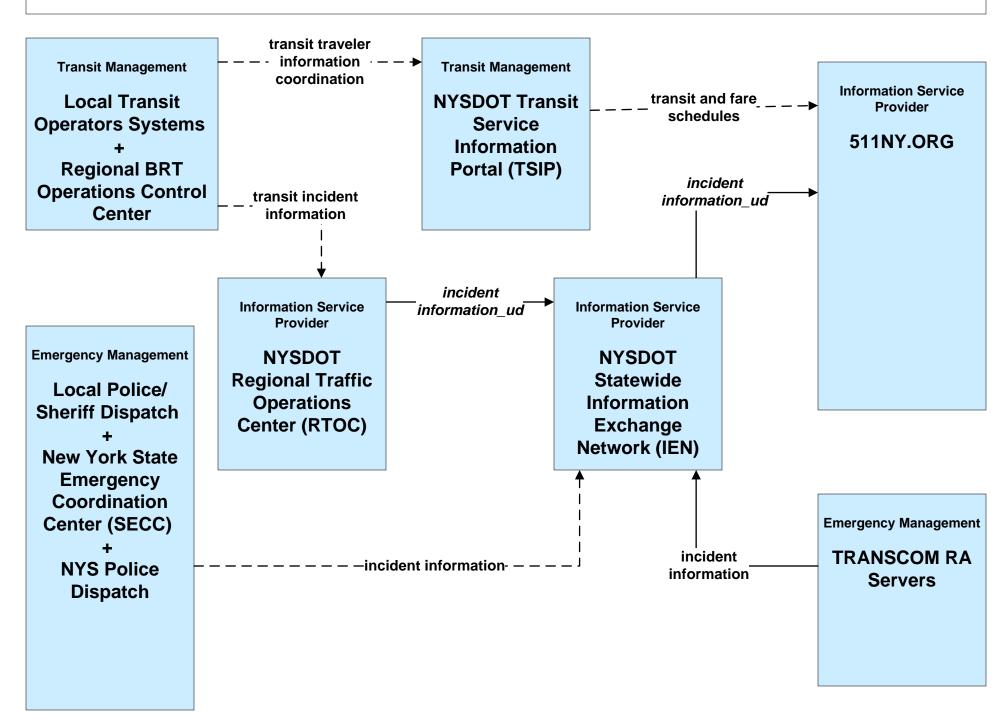
AD1 - ITS Data Mart NYS DMV Accident Reporting System



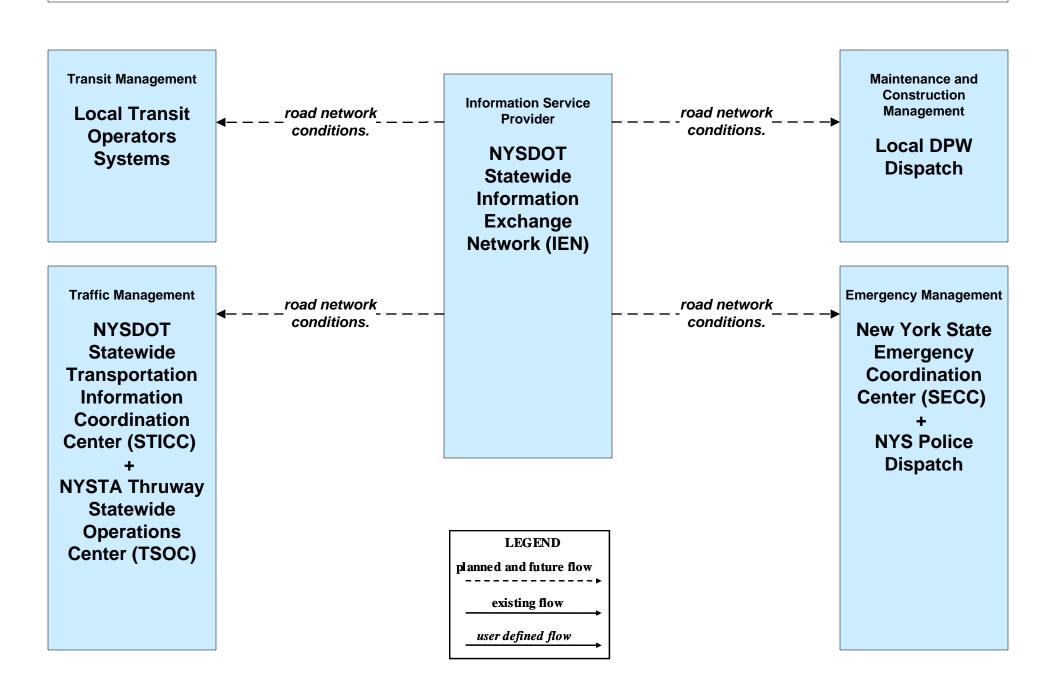
APTS05 - Transit Security Regional BRT



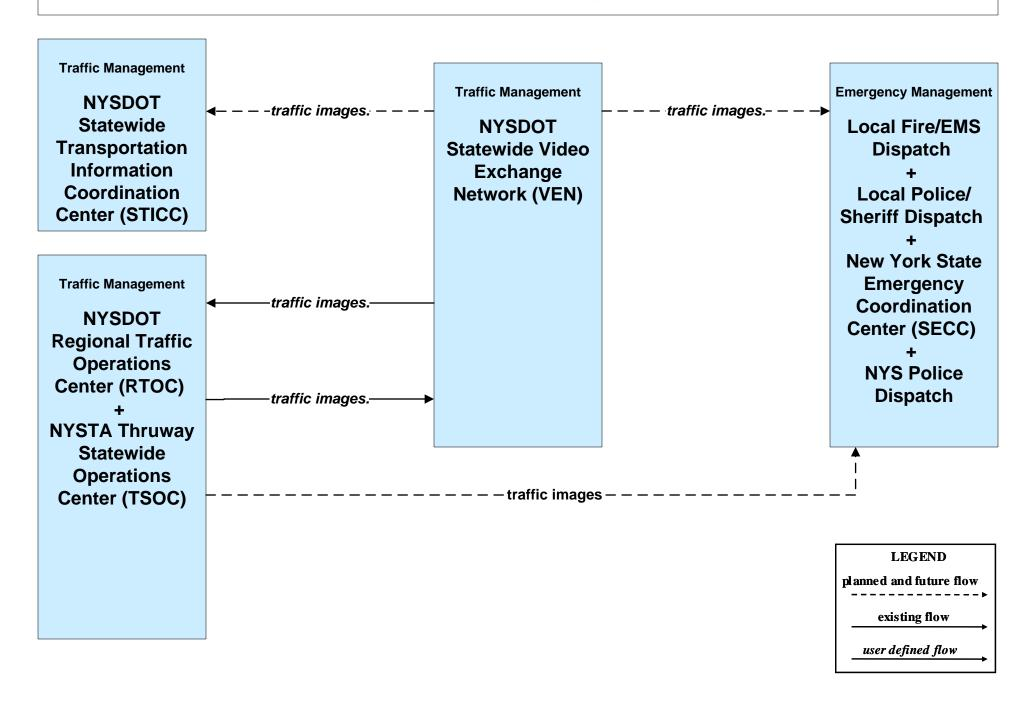
ATIS01 - Broadcast Traveler Information 511NY.ORG - Incidents (2 of 3)



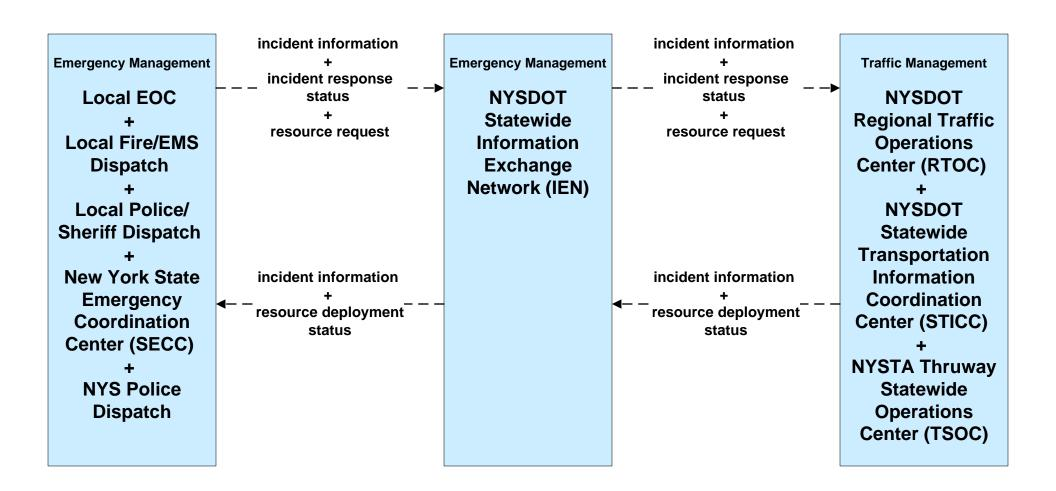
ATMS06 - Traffic Information Dissemination NYSDOT (3 of 3)

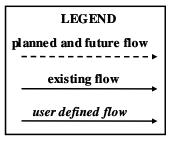


ATMS07 - Regional Traffic Management NYSDOT Statewide Video Exchange Network (VEN)

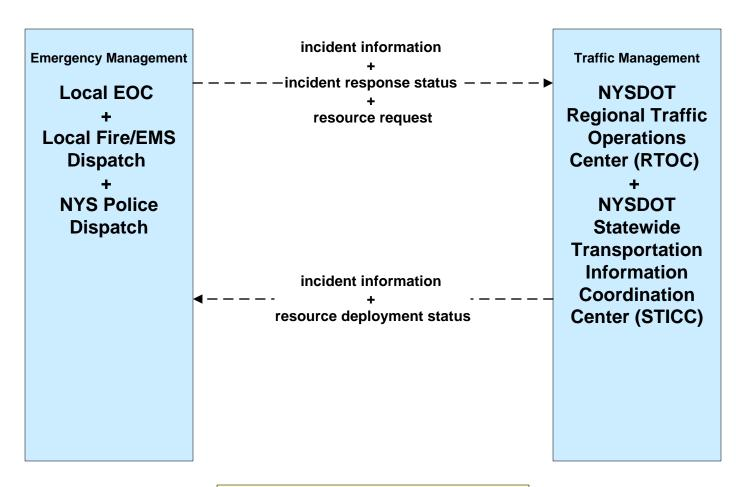


ATMS08 - Incident Management NYSDOT IEN (TM to EM)





ATMS08 - Incident Management NYSDOT RTOC (TM to EM)



LEGEND

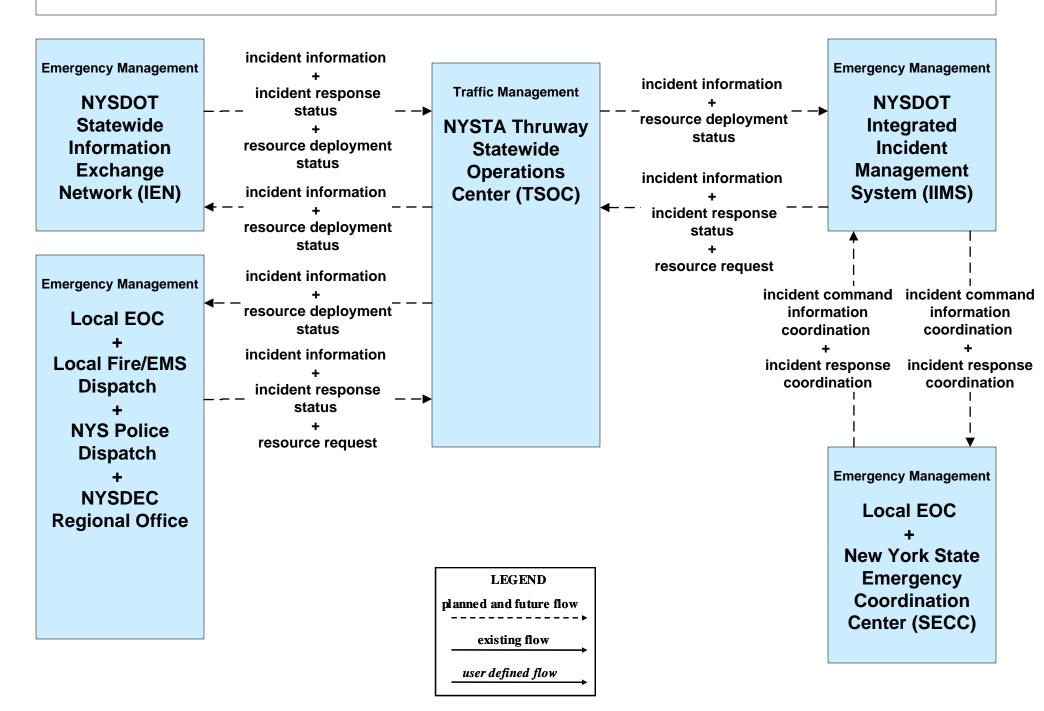
planned and future flow

existing flow

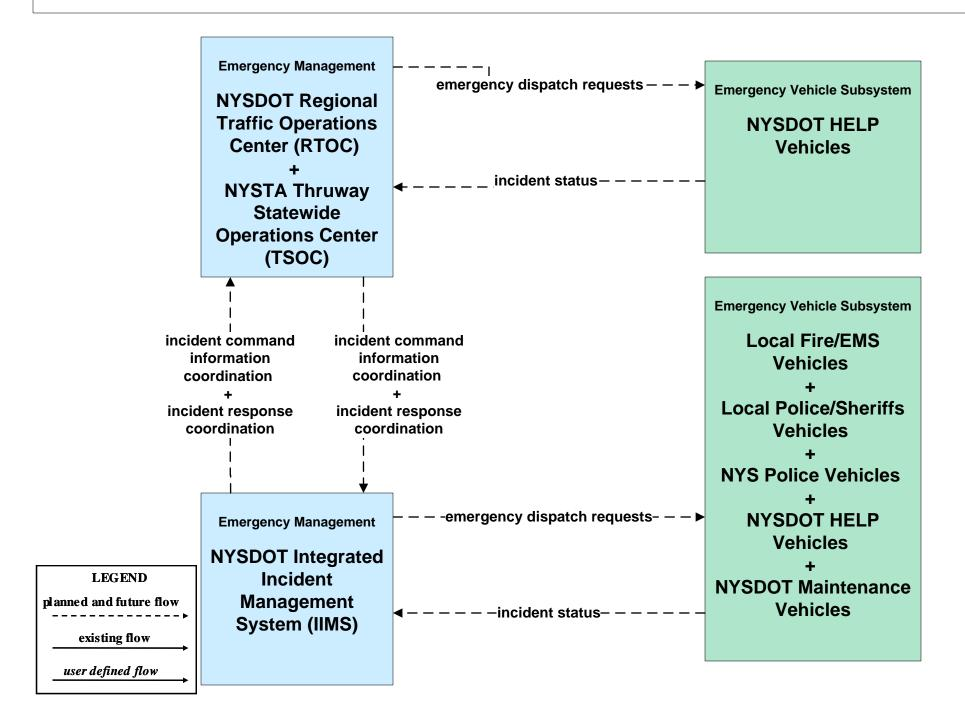
user defined flow

This diagram shows those local public safety agencies that do not now or do not plan to connect to the NYSDOT IEN, and prefer to connect directly to the RTOC or the STICC, but a business case would have to be made.

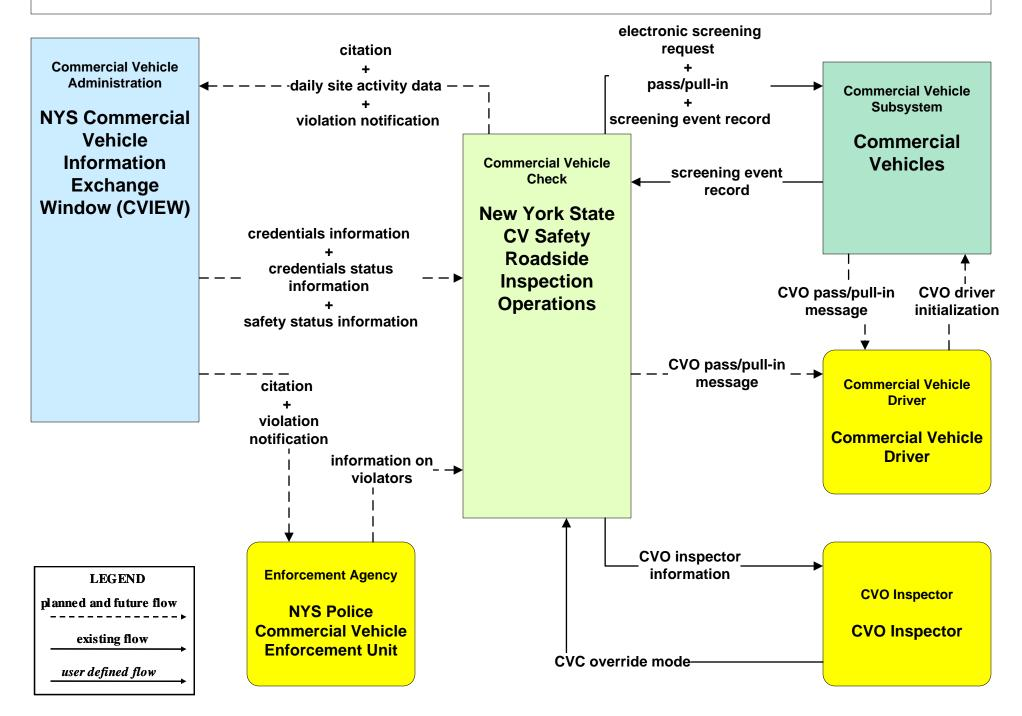
ATMS08 - Incident Management NYSTA (TM to EM)



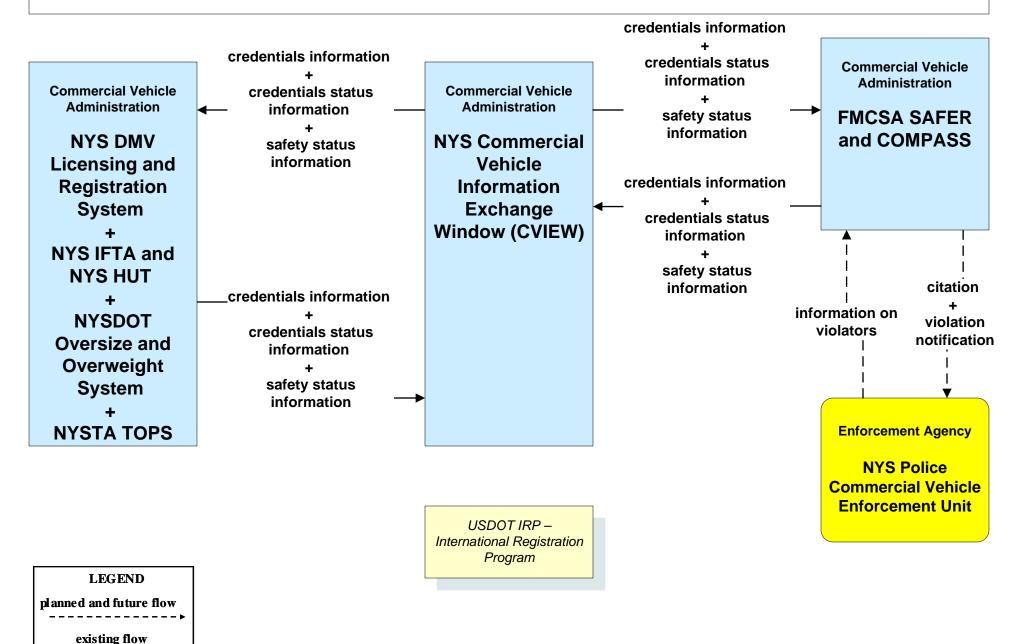
ATMS08 - Incident Management NYSDOT Regional TOCs, NYSTA and IIMS



CVO03 - Electronic Clearance New York State Commercial Vehicle Safety Roadside Inspection Operations (1 of 2)

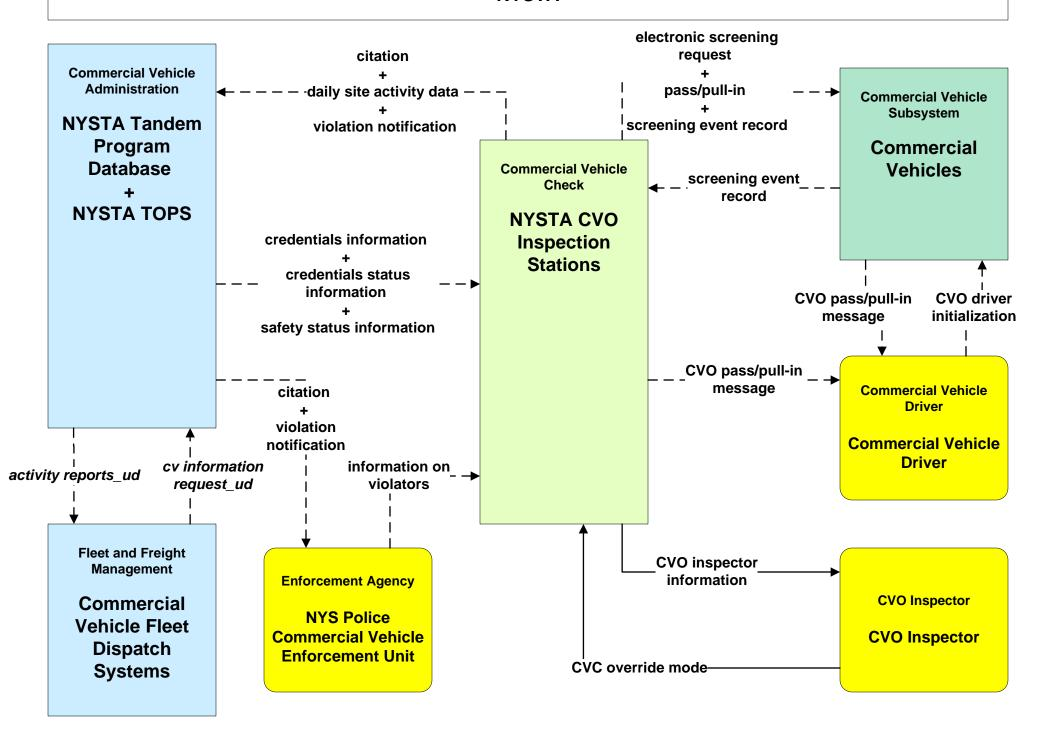


CVO03 - Electronic Clearance New York State Commercial Vehicle Safety Roadside Inspection Operations (2 of 2)

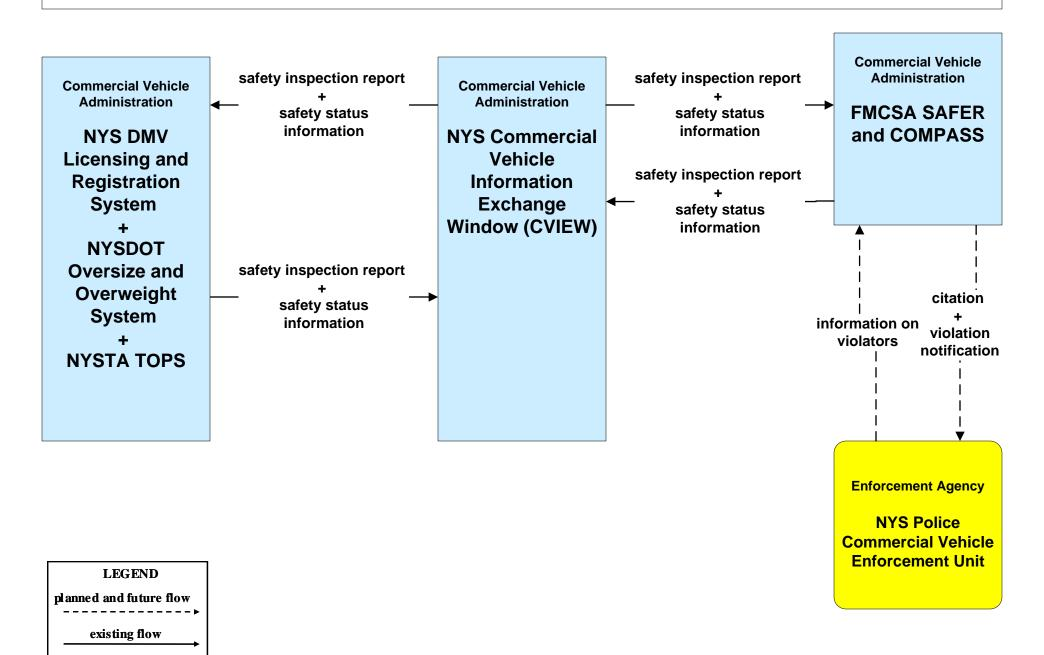


user defined flow

CVO03 - Electronic Clearance NYSTA

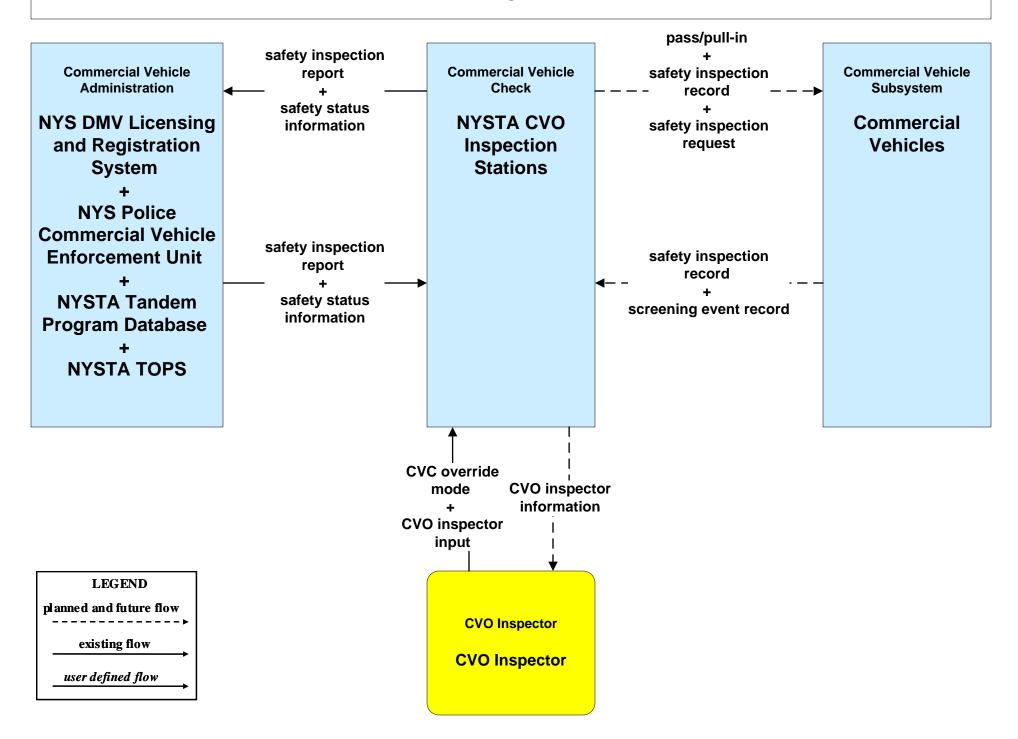


CVO07 - Roadside CVO Safety New York State (2 of 2)

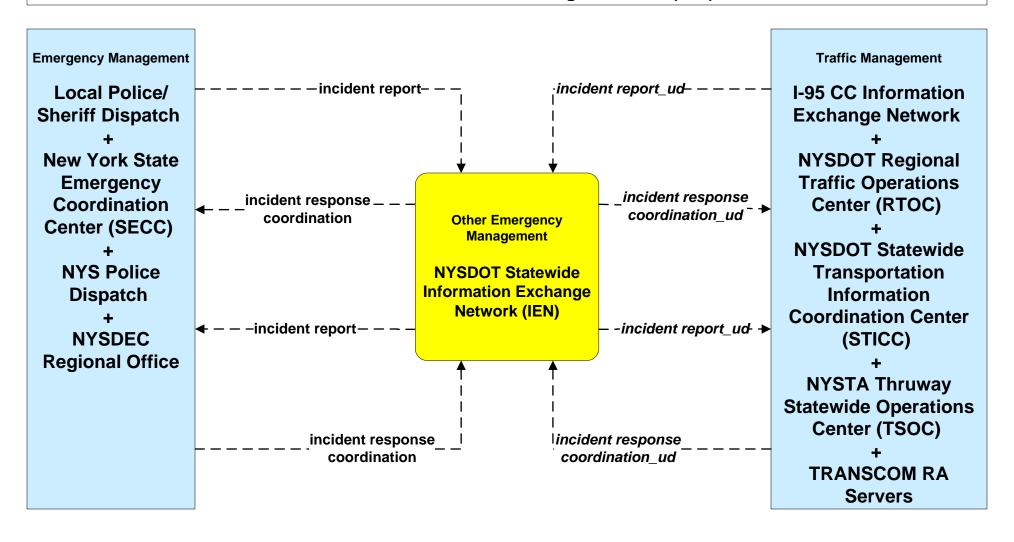


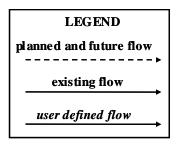
user defined flow

CVO07 - Roadside CVO Safety NYSTA

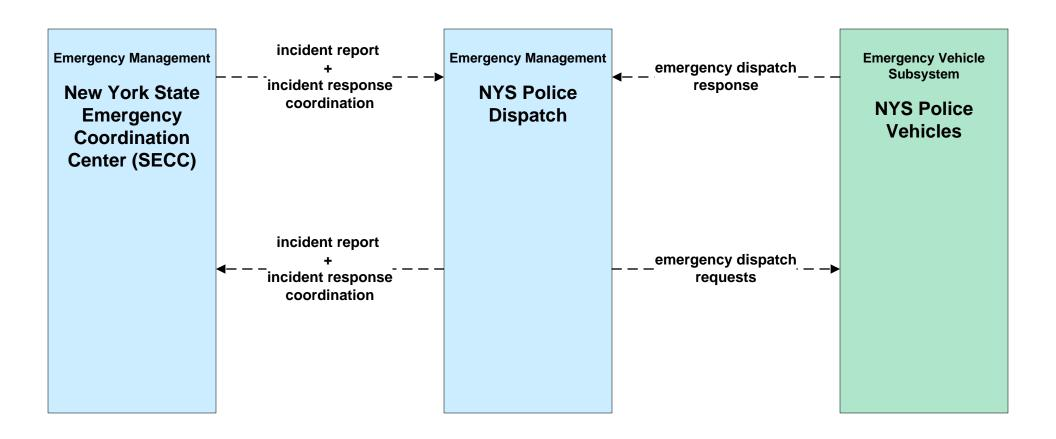


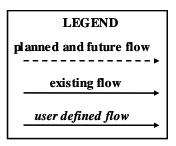
EM01 - Emergency Call-Taking and Dispatch NYSDOT Statewide Transportation Information Control Center (STICC) and Statewide Information Exchange Network (IEN)



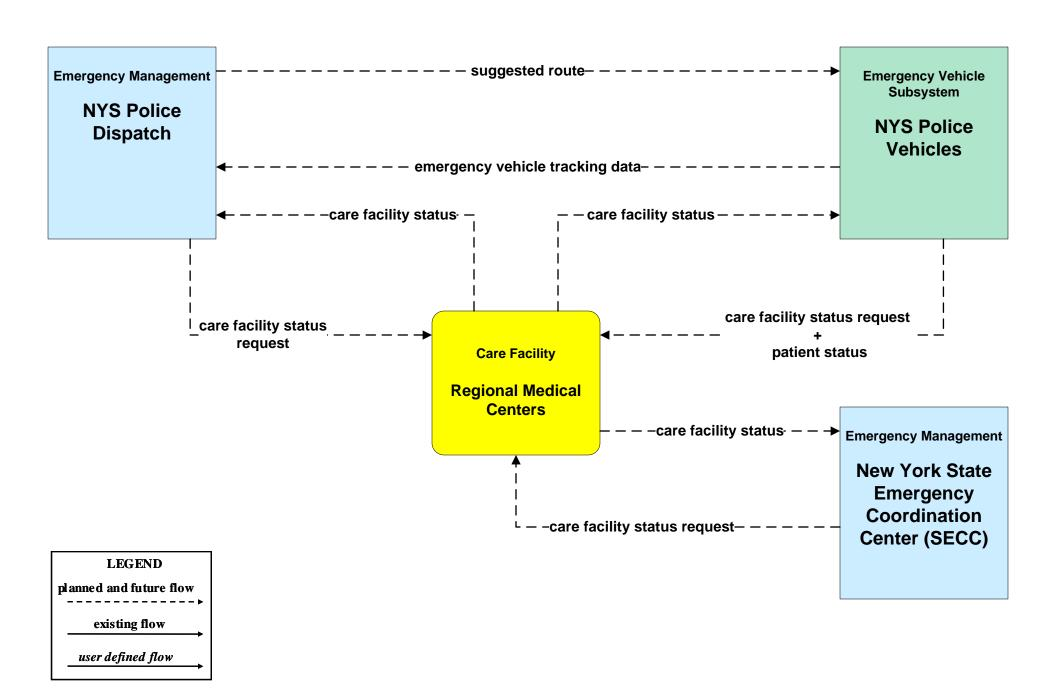


EM01 - Emergency Call-Taking and Dispatch State Police Dispatch

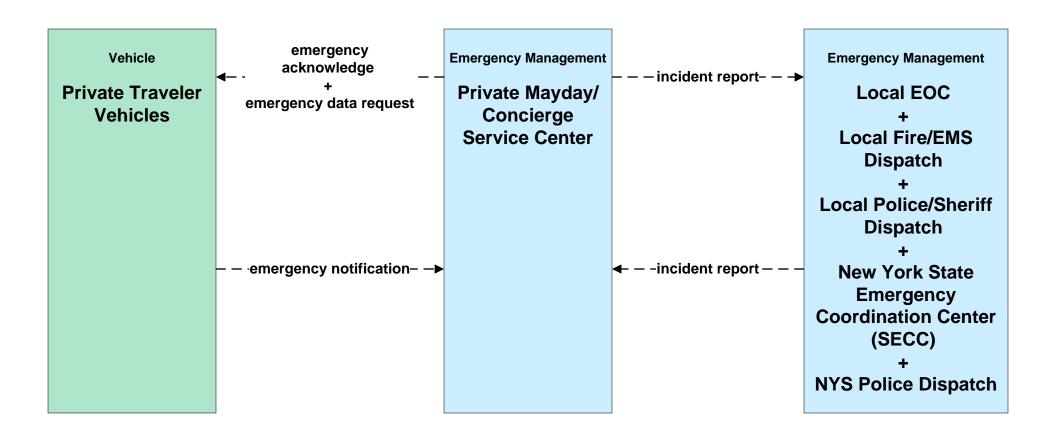


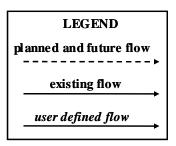


EM02 - Emergency Routing New York State Police Vehicles / SECC

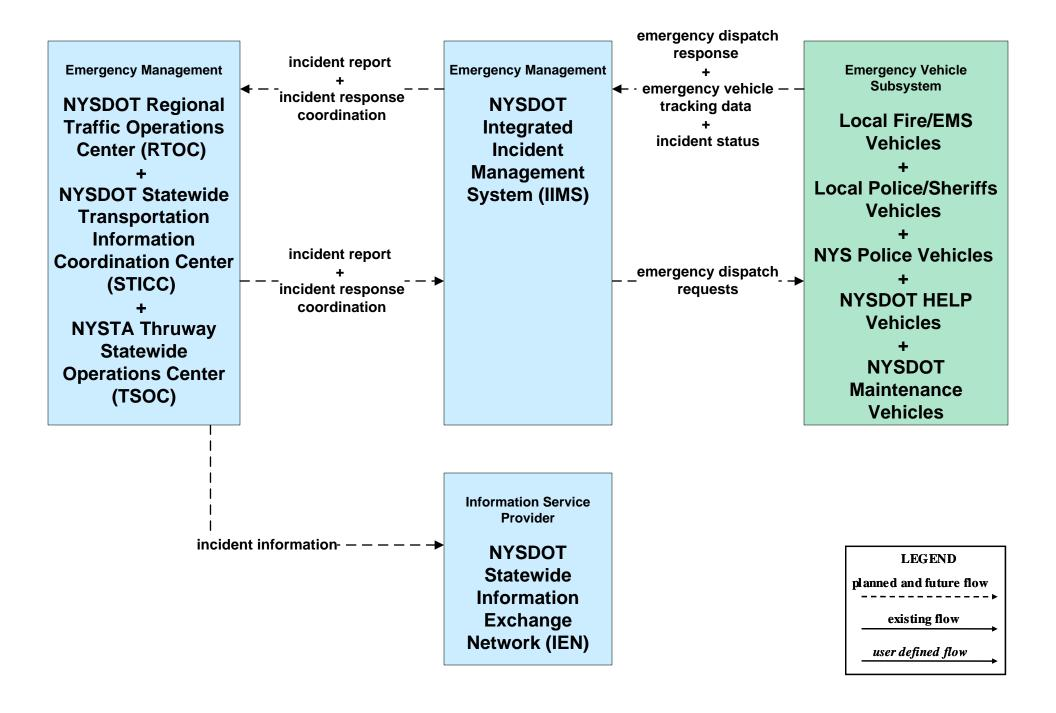


EM03 - Mayday Support Mayday/Concierge Service Center

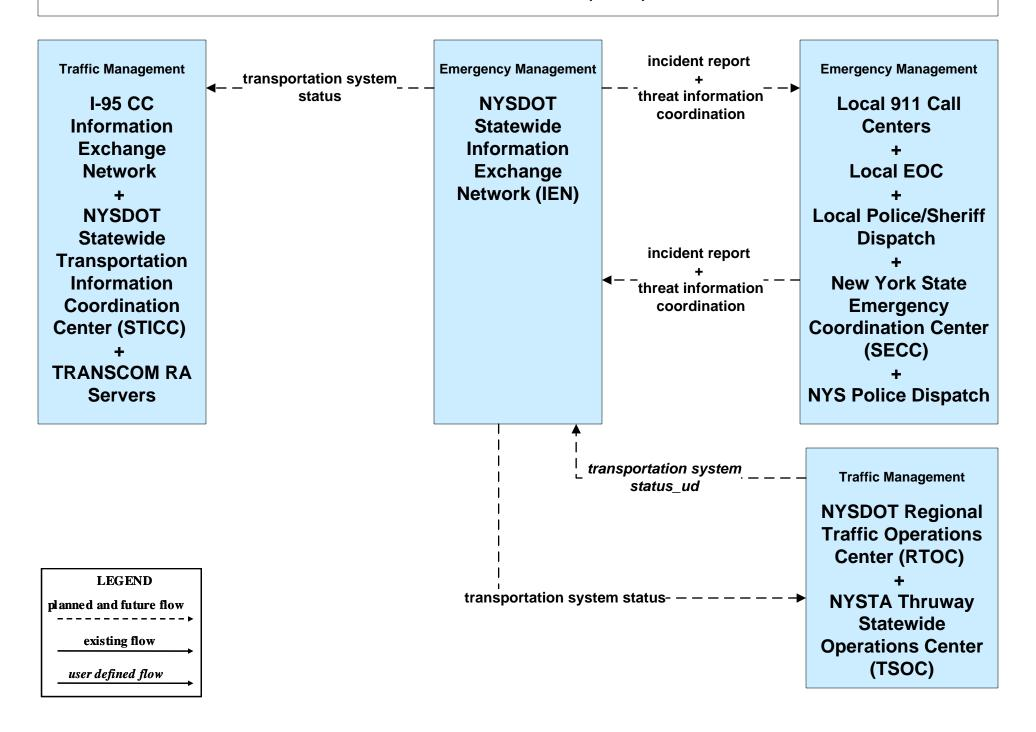




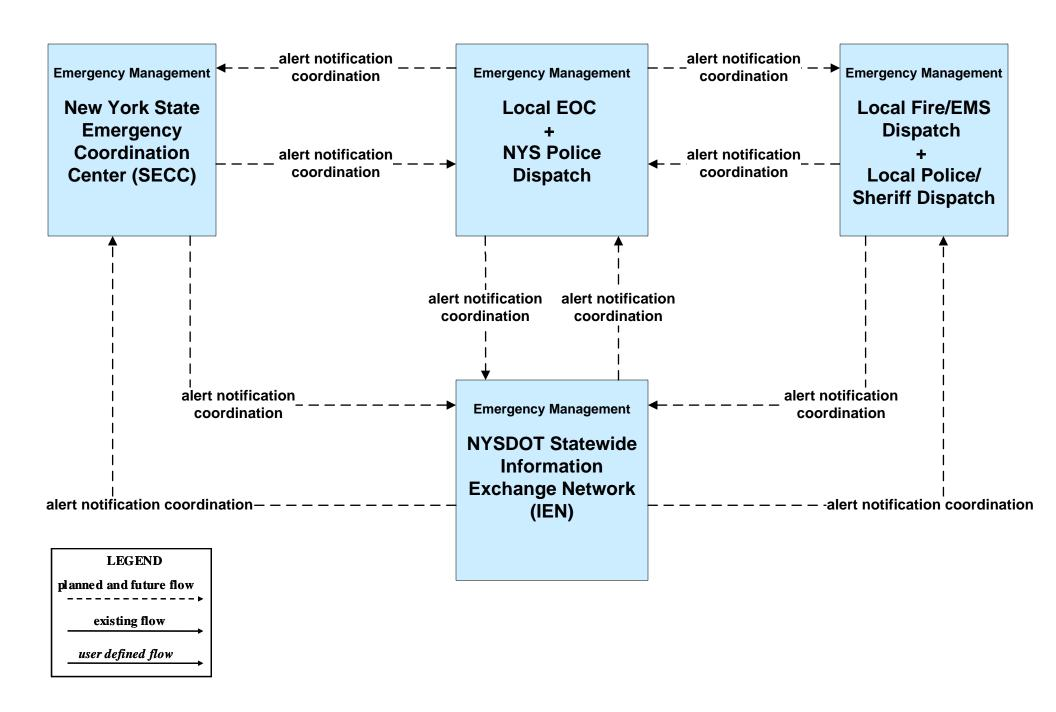
EM04 - Roadway Service Patrols NYSDOT IIMS Vehicles



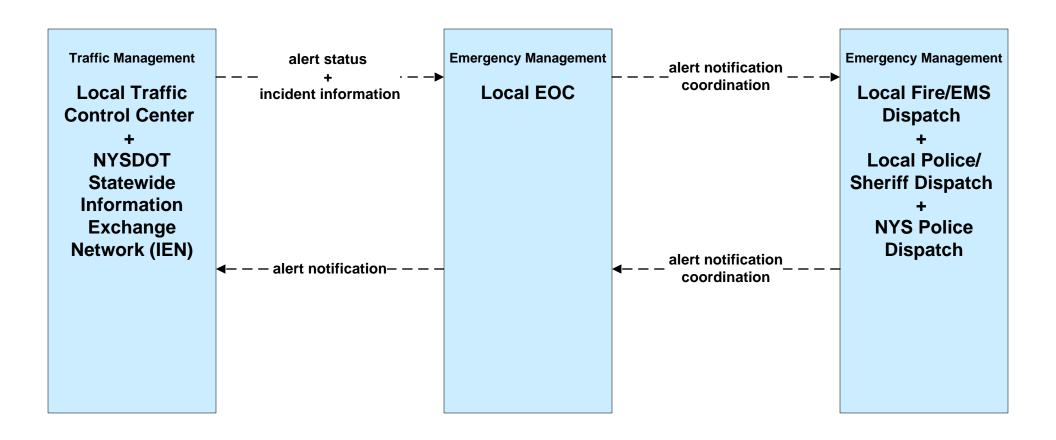
EM05 - Transportation Infrastructure Protection NYSDOT RTOCs / IEN (2 of 2)

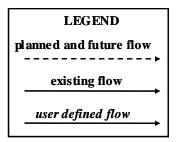


EM06 - Wide Area Alert New York SECC / Local EOC / NYSDOT IEN

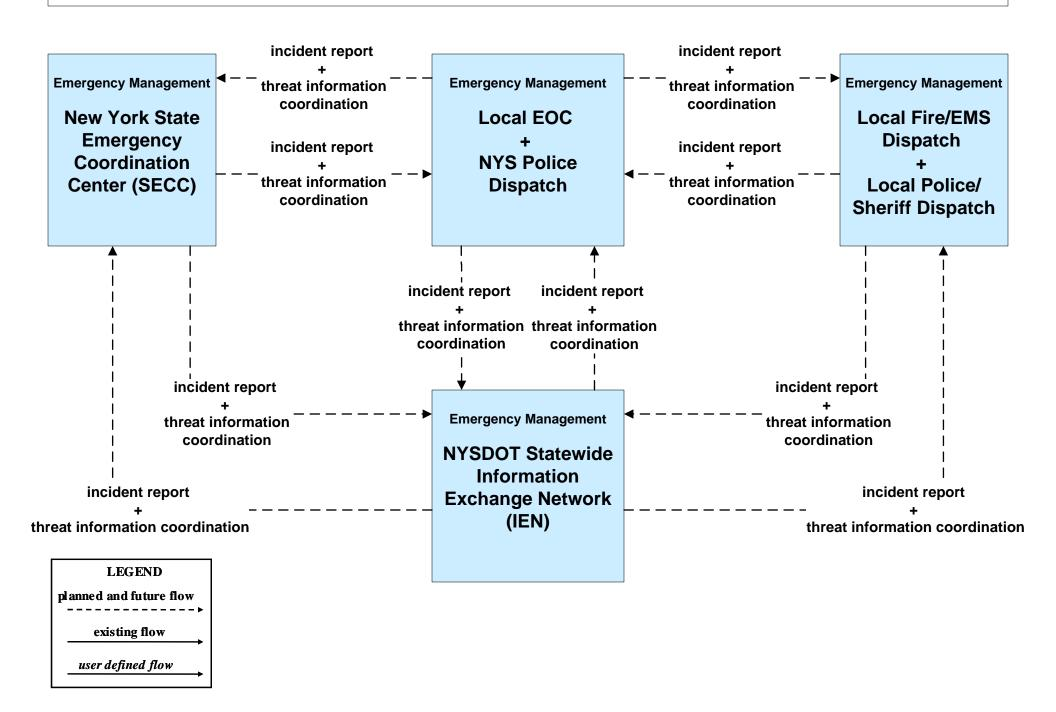


EM06 - Wide Area Alert Local EOC (1 of 2)

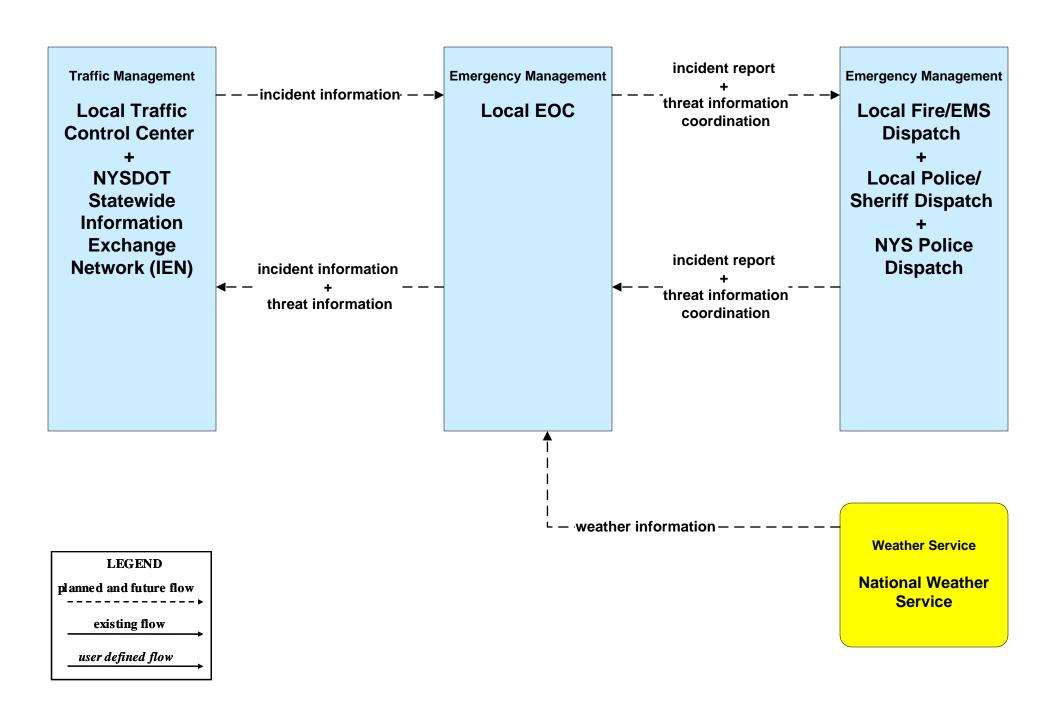




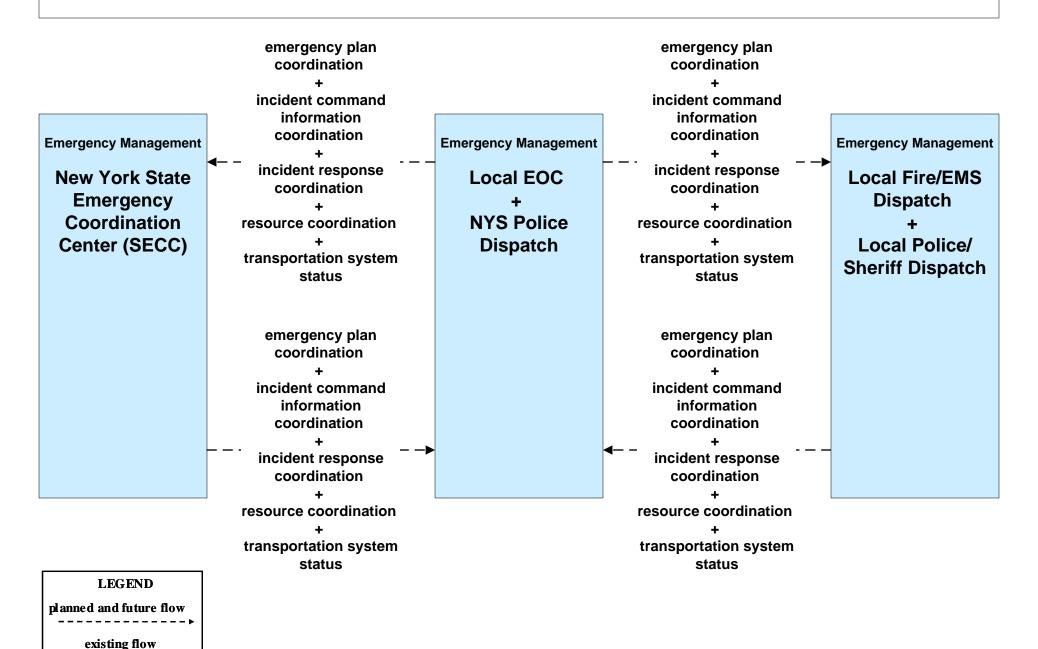
EM07 - Early Warning System New York SECC / Local EOC / NYSDOT IEN



EM07 - Early Warning System Local EOC (1 of 2)

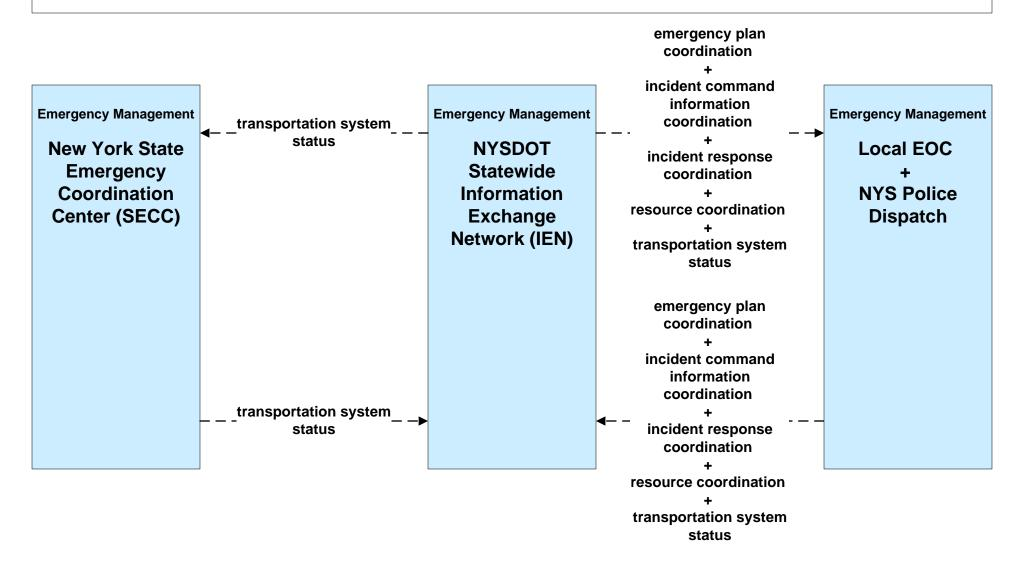


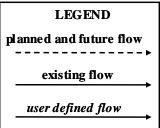
EM08 - Disaster Response and Recovery New York SECC / Local EOC



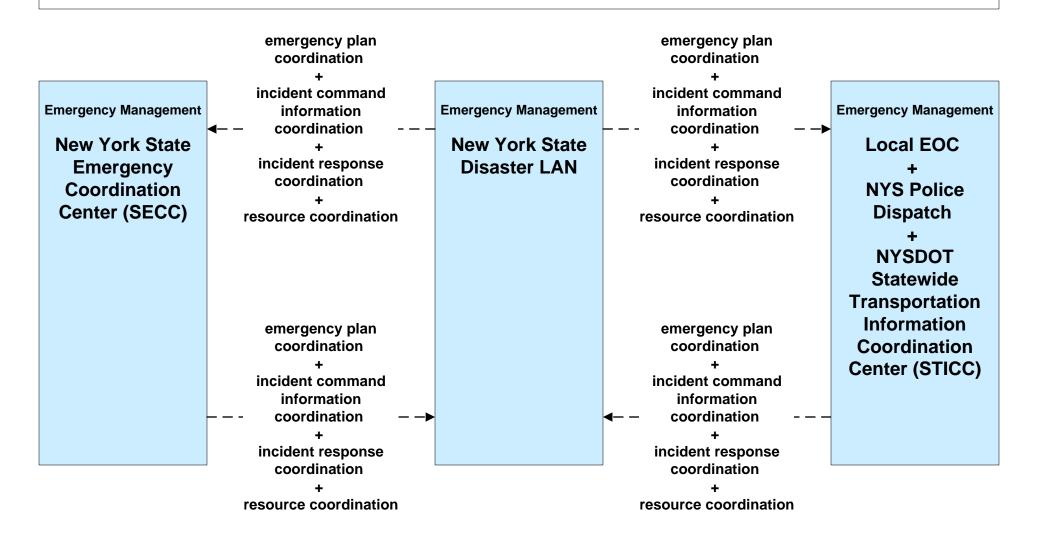
user defined flow

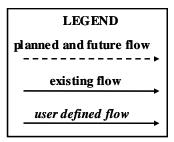
EM08 - Disaster Response and Recovery New York SECC / Local EOC / NYSDOT IEN



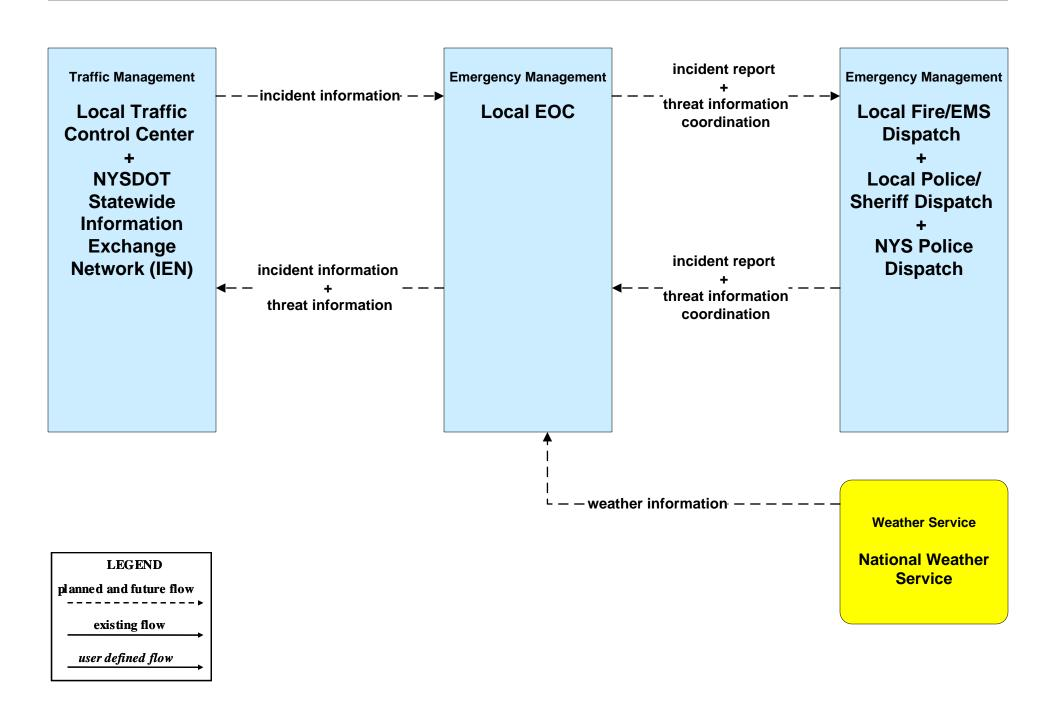


EM08 - Disaster Response and Recovery New York State Disaster LAN

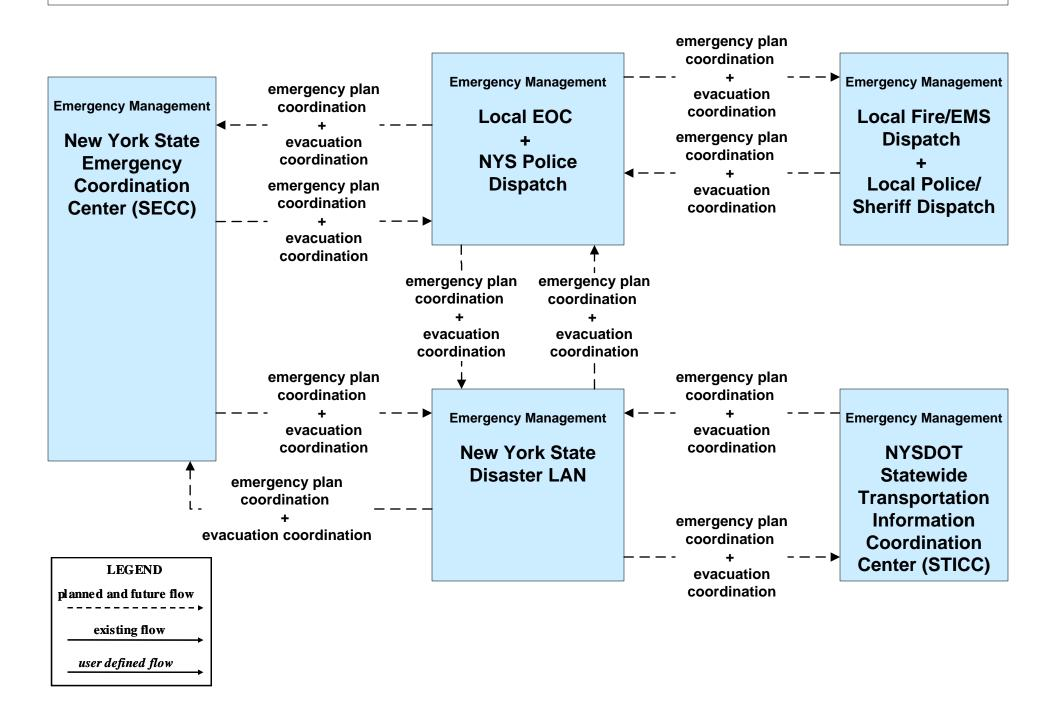




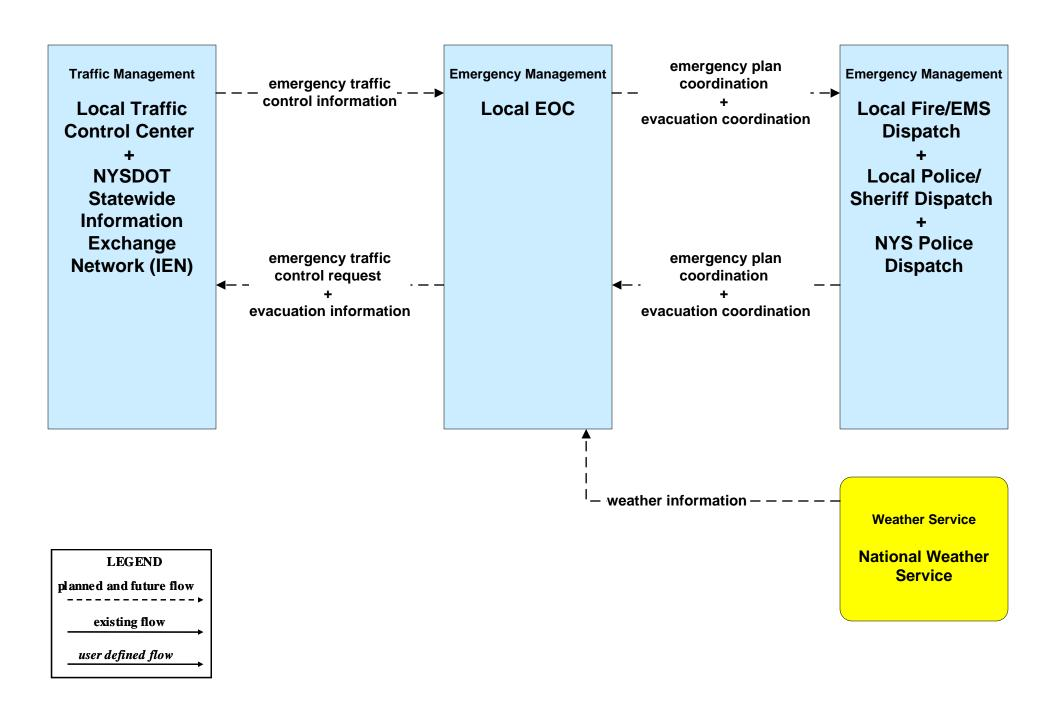
EM08 – Disaster Recovery and Response Local EOC (1 of 2)



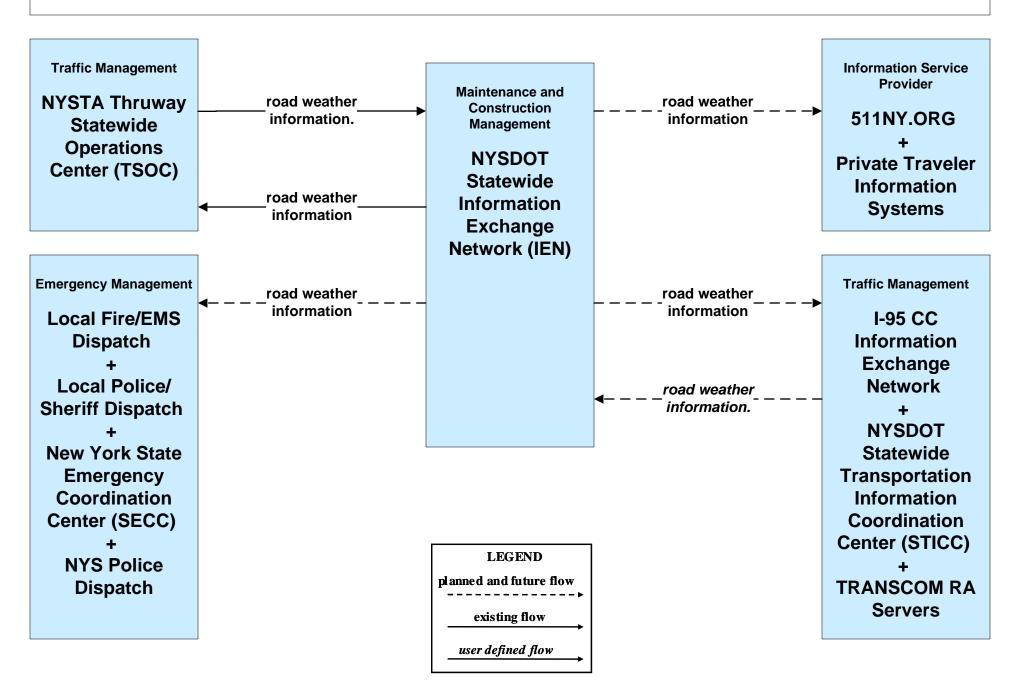
EM09 – Evacuation and Reentry Management New York SECC / Local EOC / NYSDOT STICC



EM09 – Evacuation and Reentry Management Local EOC (1 of 2)



MC04 – Weather Information Processing and Distribution NYSDOT (2 of 2)



MC06 – Winter Maintenance NYSDOT (3 of 3)

