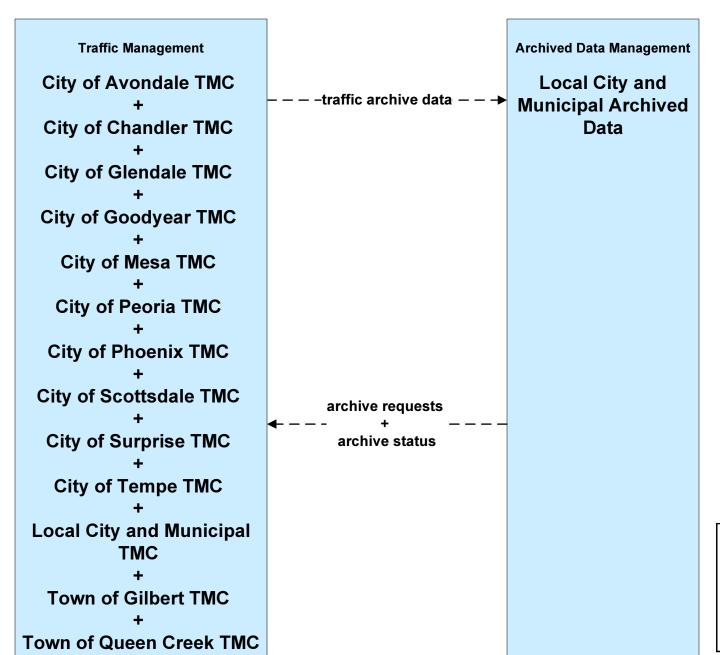
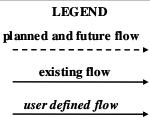
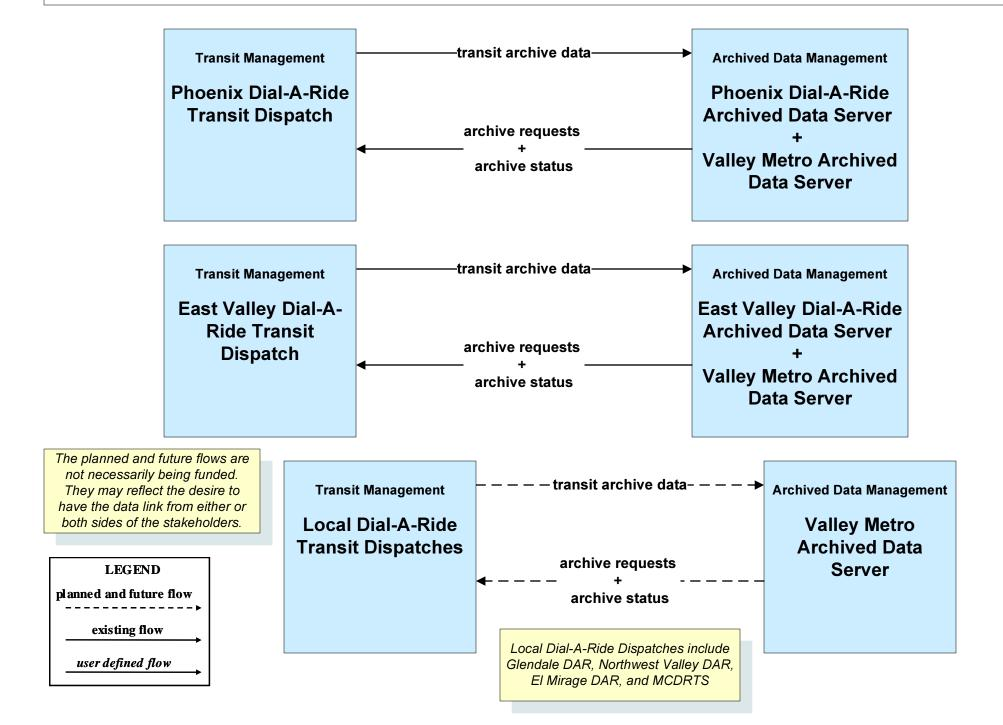
### AD1 - ITS Data Mart Local Archives

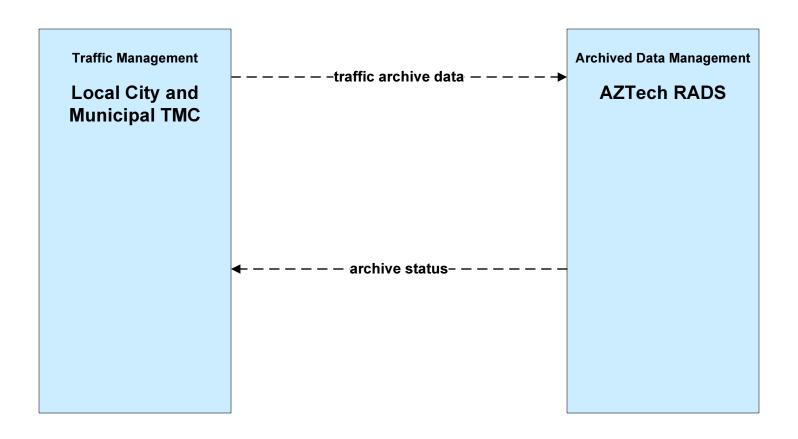




#### AD1 - ITS Data Mart Local Dial-A-Ride Transit Systems



### AD2 - ITS Data Warehouse AZTech RADS - Generic



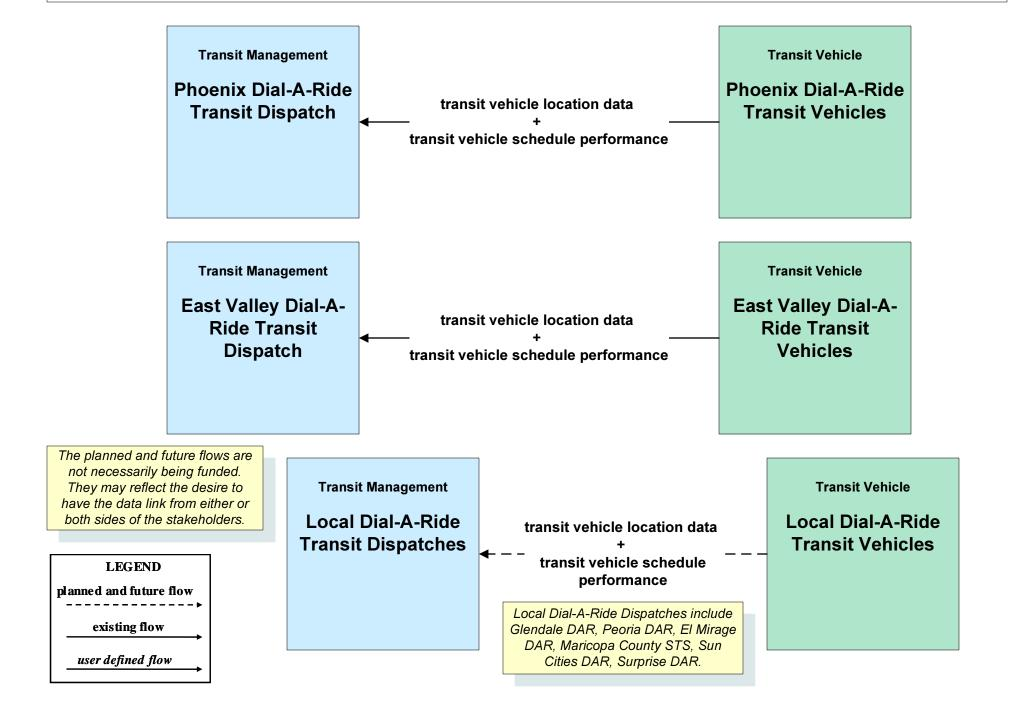
LEGEND

planned and future flow

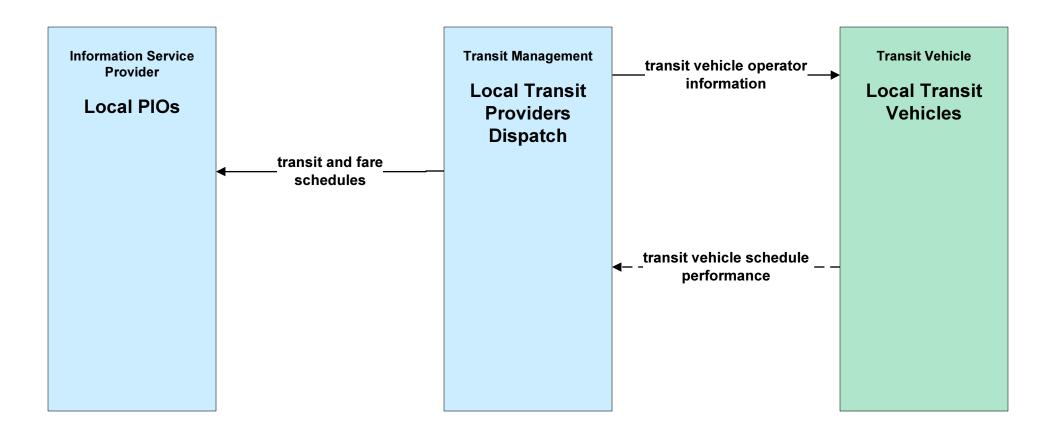
existing flow

user defined flow

#### **APTS01 - Transit Vehicle Tracking Local Dial-A-Ride Transit Systems**



#### APTS02 - Transit Fixed-Route Operations Local Transit Systems



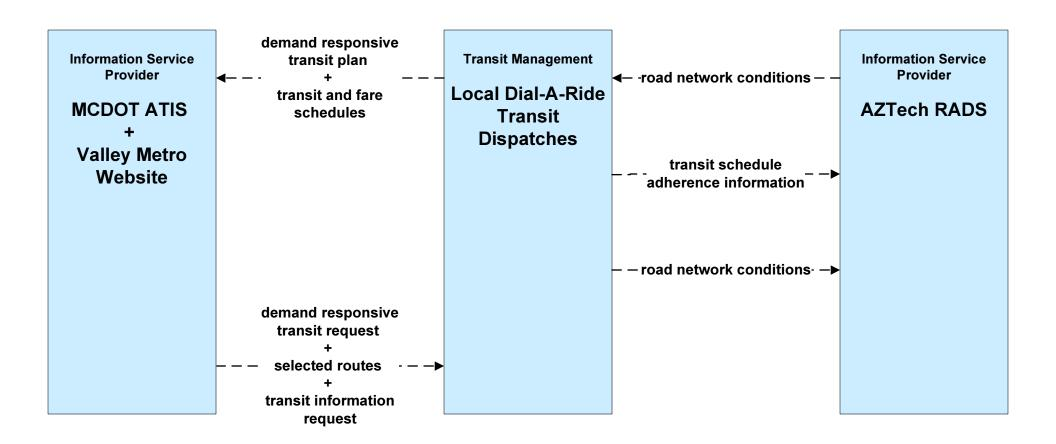
LEGEND

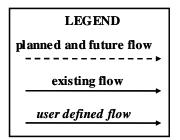
planned and future flow

----
existing flow

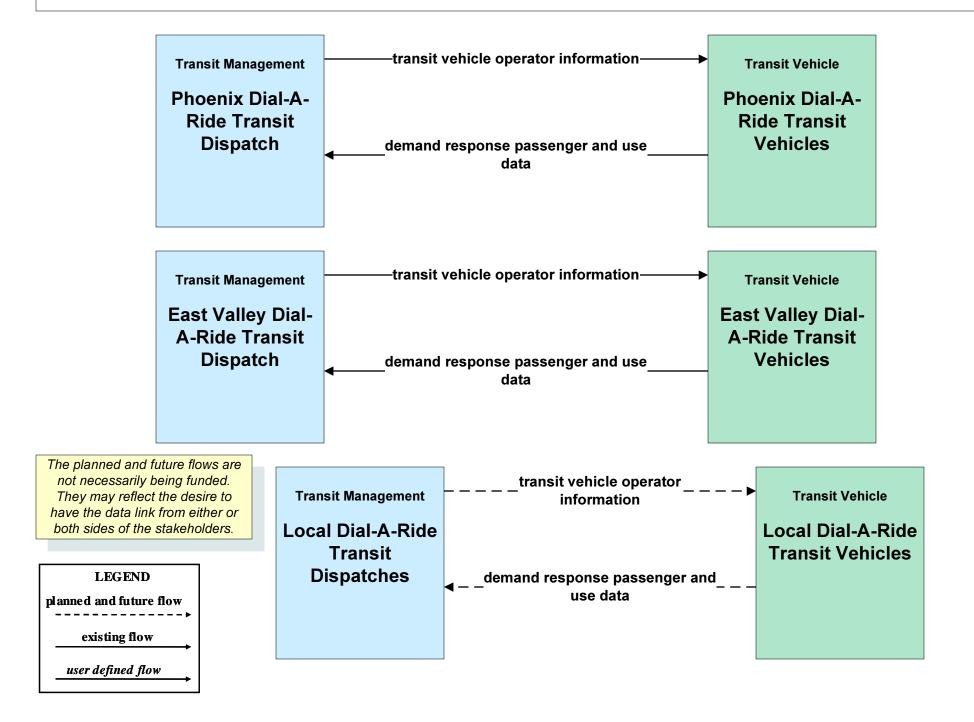
user defined flow

# **APTS03 - Demand Response Transit Operations Local Dial-A-Ride Transit Systems (1 of 2)**

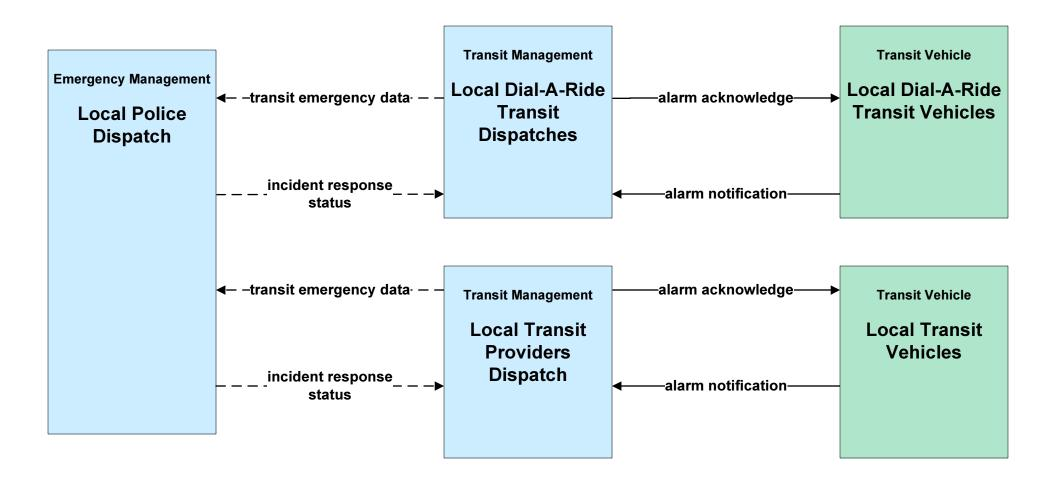


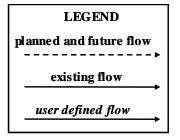


#### APTS03 - Demand Response Transit Operations Local Dial-A-Ride Transit Systems (2 of 2)

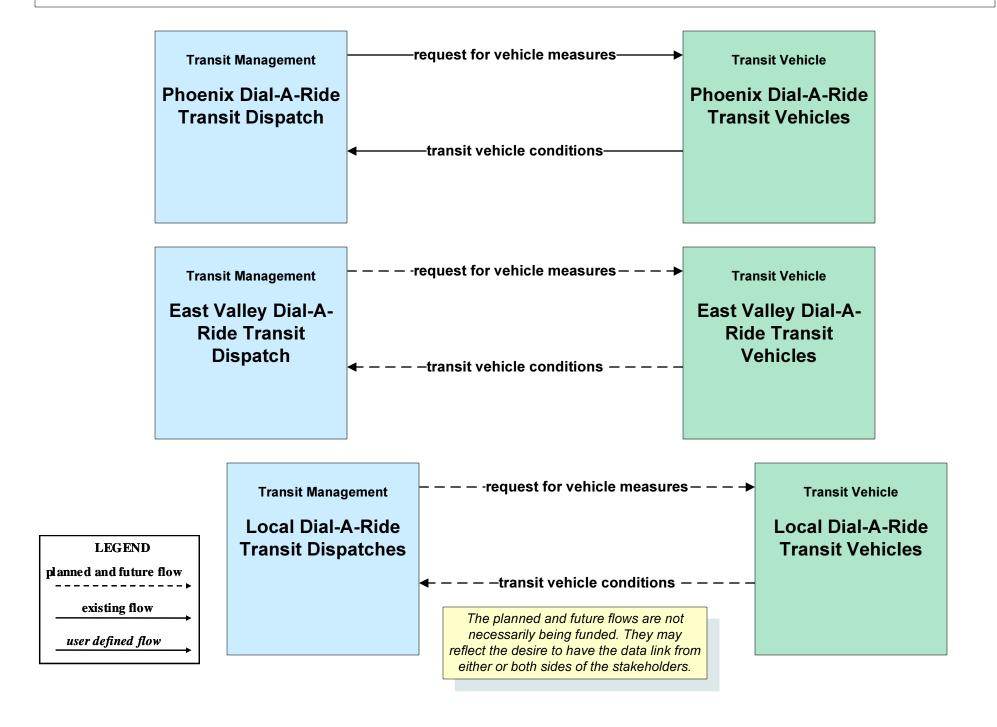


# APTS05 - Transit Security Local Dial-A-Ride and Local Transit Systems

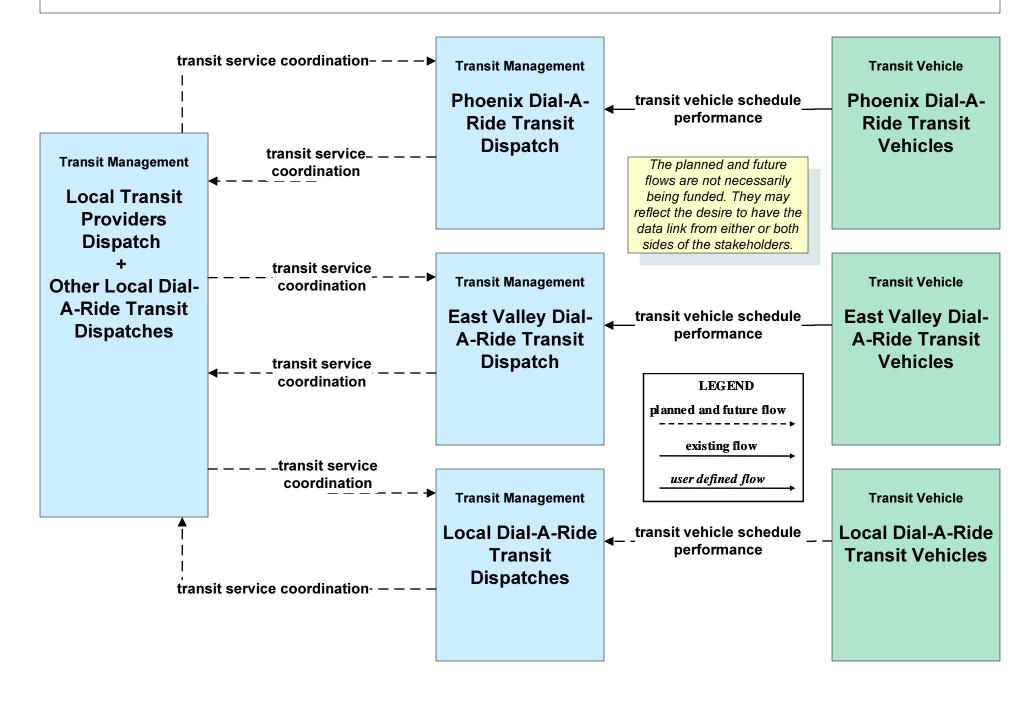




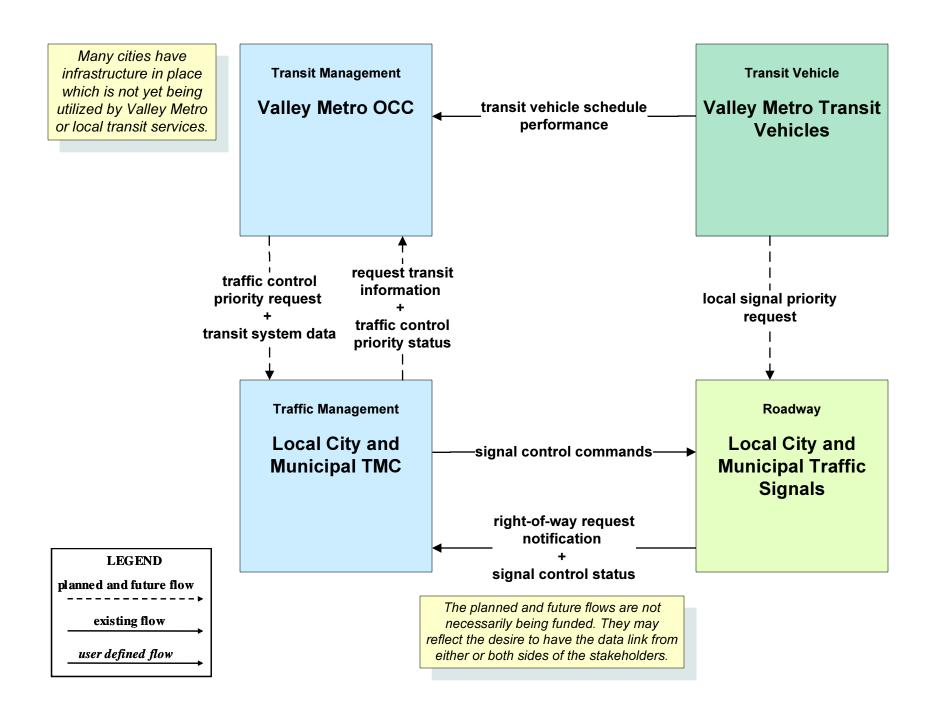
### APTS06 - Transit Fleet Management Local Dial-A-Ride Transit Systems



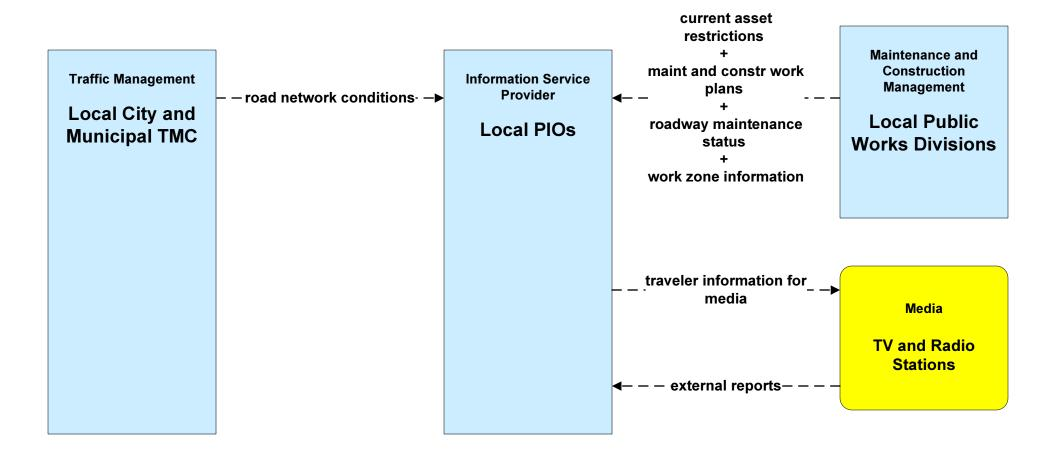
# **APTS07 - Multi-modal Coordination Local Dial-A-Ride Transit Systems**



### APTS09 – Transit Signal Priority Valley Metro – Local Cities and Municipalities - Generic



# ATIS01 - Broadcast Traveler Information Local Cities and Municipalities - Generic



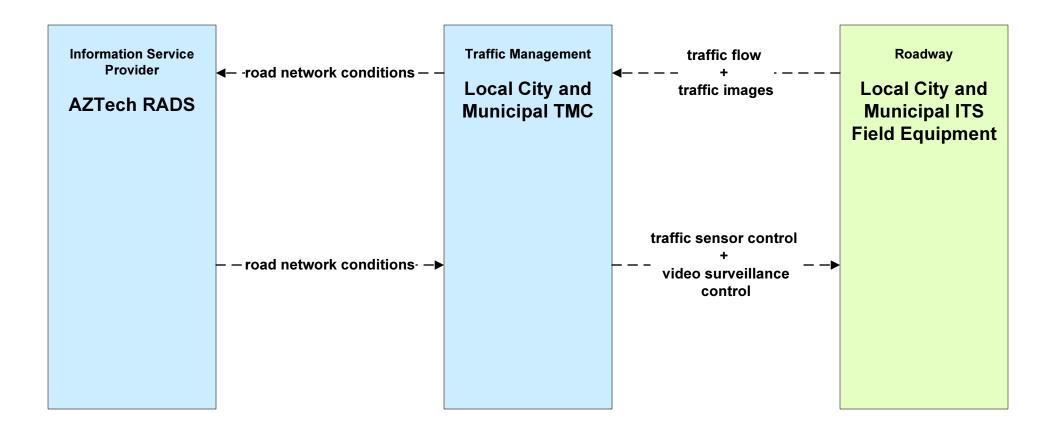
LEGEND

planned and future flow

----
existing flow

user defined flow

#### ATMS01 - Network Surveillance Local Cities and Municipalities - Generic



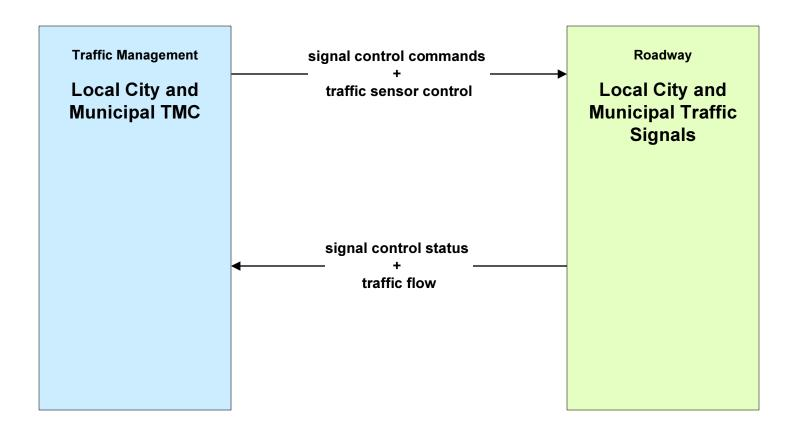
LEGEND

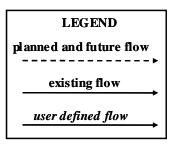
planned and future flow

existing flow

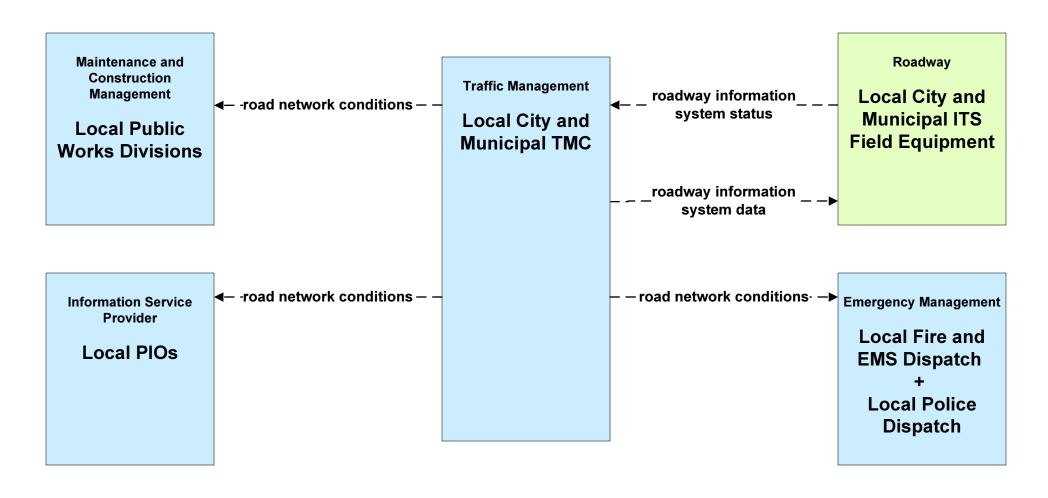
user defined flow

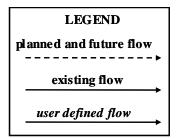
#### ATMS03 - Traffic Signal Control Local Cities and Municipalities - Generic



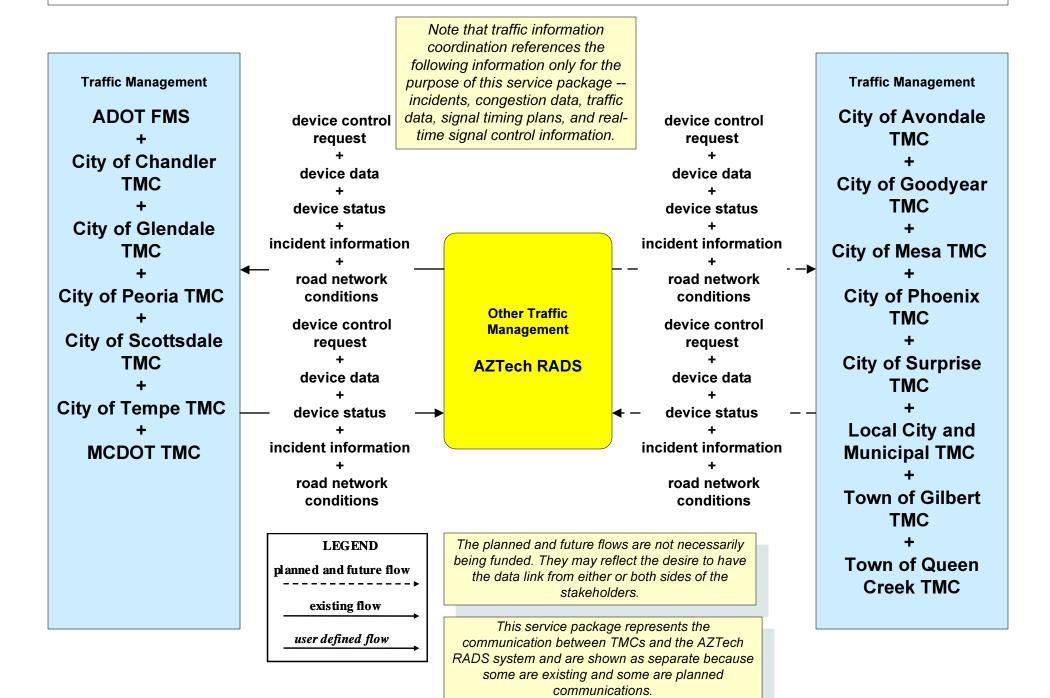


# ATMS06 - Traffic Information Dissemination Local Cities and Municipalities - Generic





### ATMS07 - Regional Traffic Management AZTech C2C TMS Network



### ATMS07 - Regional Traffic Management AZTech C2C DMS Network

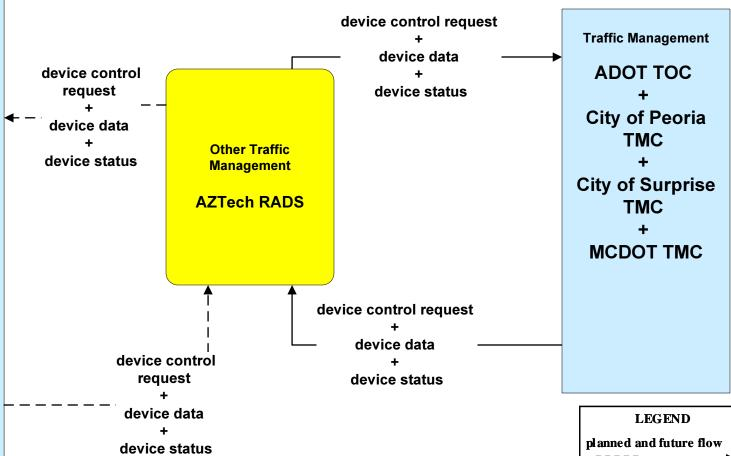
This service package represents the communication between TMCs and the AZTech RADS system and are shown as separate because some are existing and some are planned communications. The existing flows to TMCs represent the coordination occurring along the Bell Road corridor.

The planned and future flows are not necessarily being funded. They may reflect the desire to have the data link from either or both sides of the stakeholders.

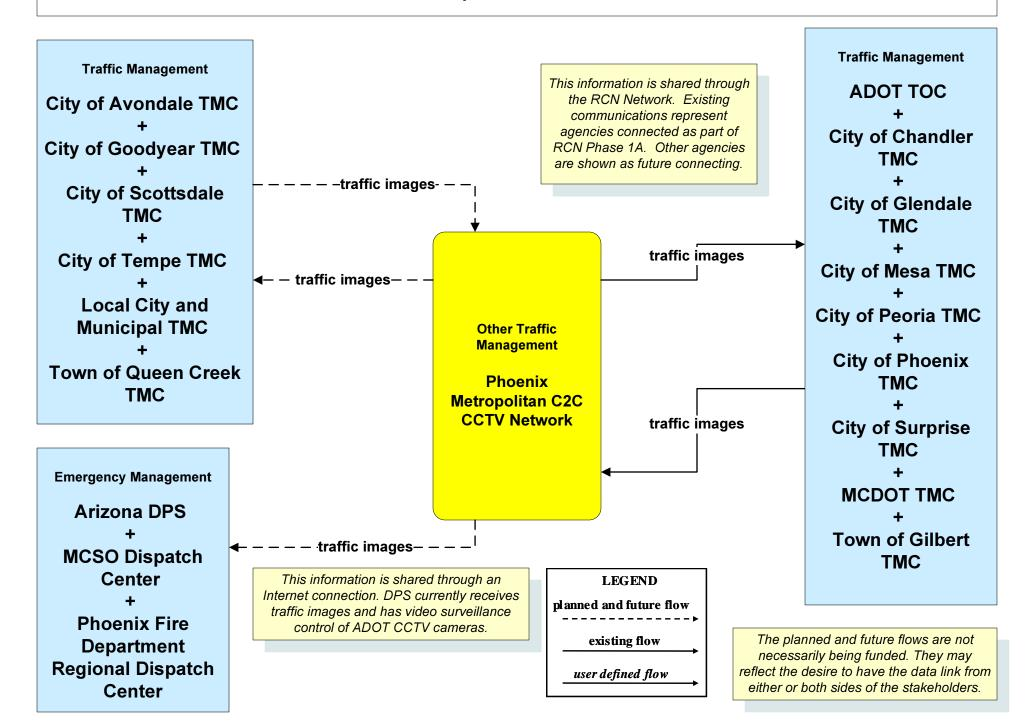
existing flow

user defined flow

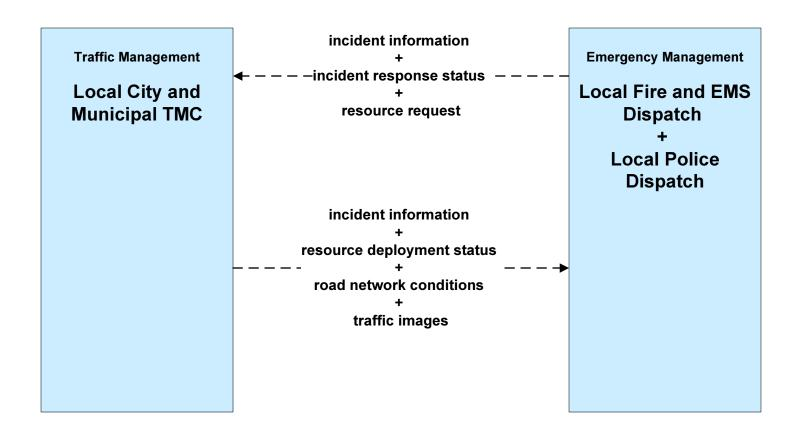




### ATMS07 - Regional Traffic Management Phoenix Metropolitan C2C CCTV Network



## ATMS08 - Traffic Incident Management System Local Cities and Municipalities – Generic (TM to EM)



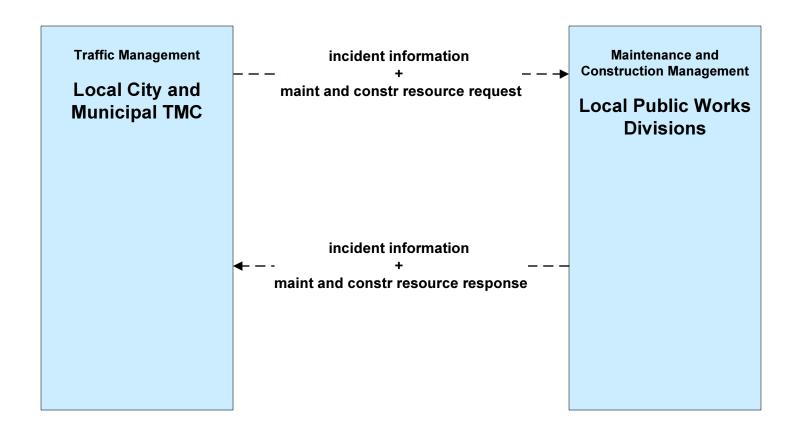
LEGEND

planned and future flow

existing flow

user defined flow

# ATMS08 - Traffic Incident Management System Local Cities and Municipalities – Generic (TM to MCM)



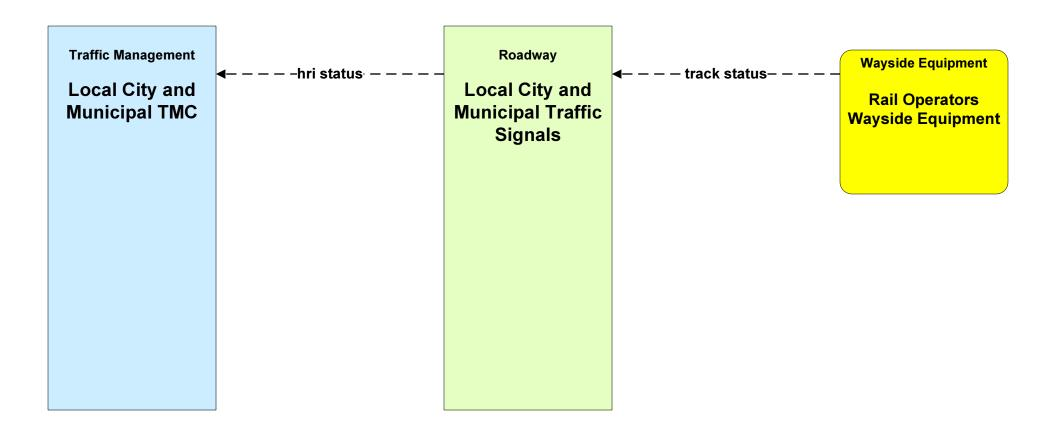
LEGEND

planned and future flow

existing flow

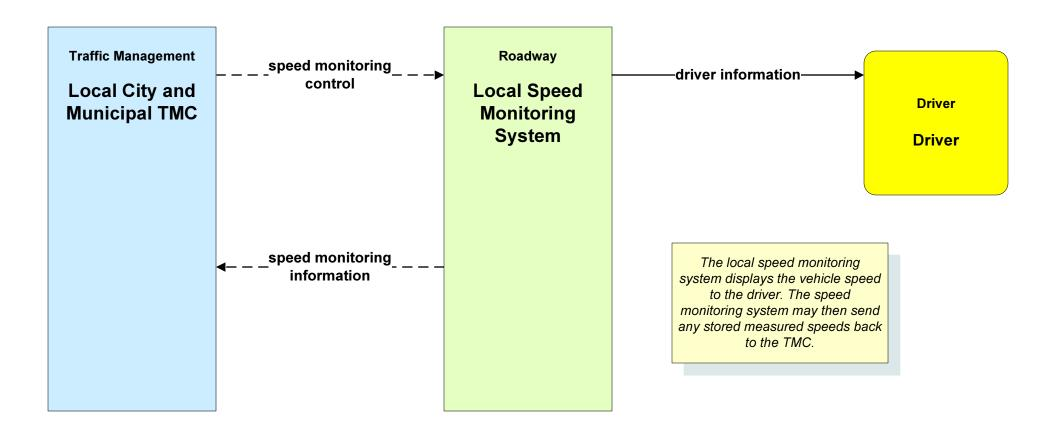
user defined flow

# ATMS13 - Standard Railroad Grade Crossing Local Cities and Municipalities - Generic



planned and future flow
----existing flow
user defined flow

# ATMS19 - Speed Warning and Enforcement Local Cities and Municipalities



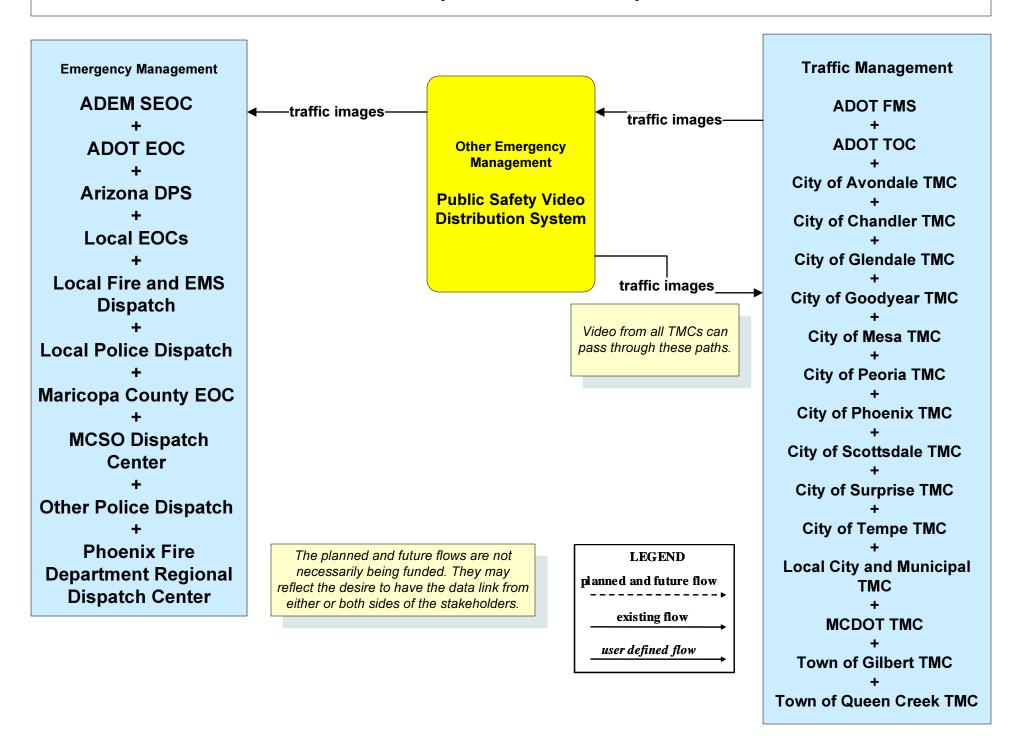
LEGEND

planned and future flow

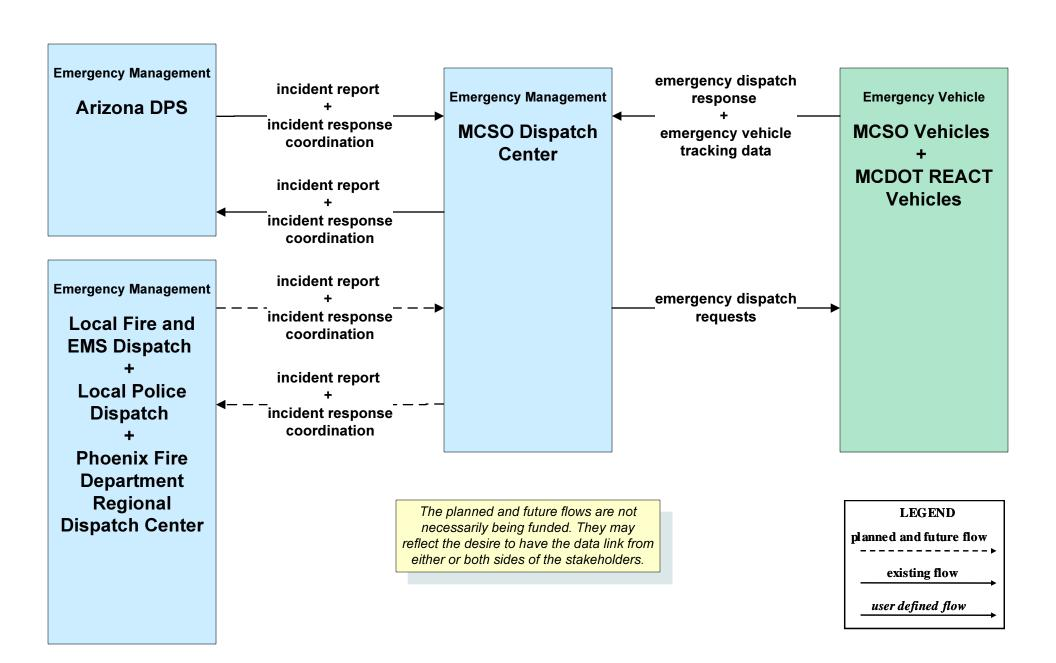
existing flow

user defined flow

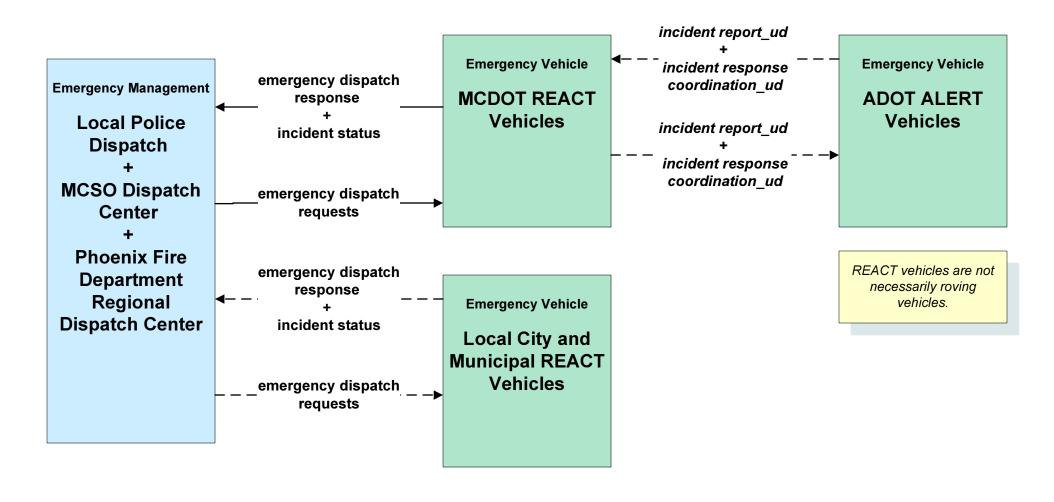
### EM01 - Emergency Call-Taking and Dispatch Public Safety Video Distribution System



#### EM01 - Emergency Call-Taking and Dispatch Maricopa County Sheriff's Office



### EM01 - Call-Taking and Dispatch REACT Vehicles



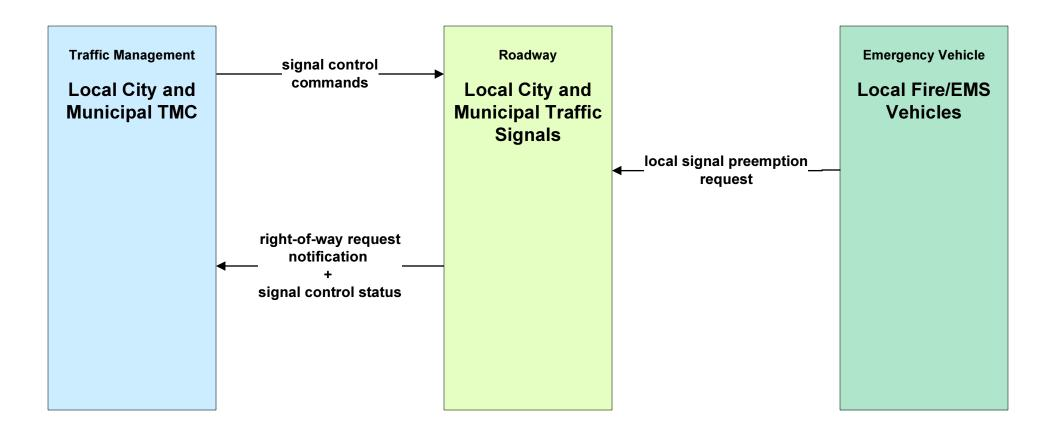
LEGEND

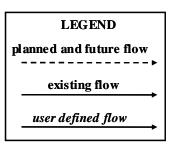
planned and future flow

existing flow

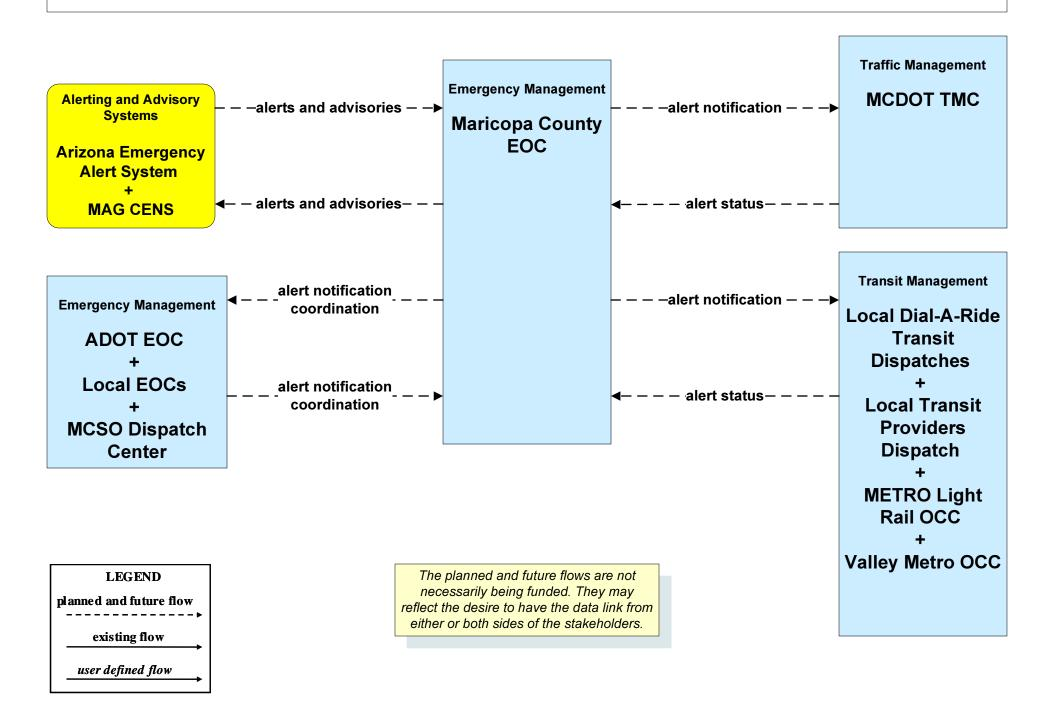
user defined flow

# EM02 - Emergency Routing Local Cities and Municipalities - Generic

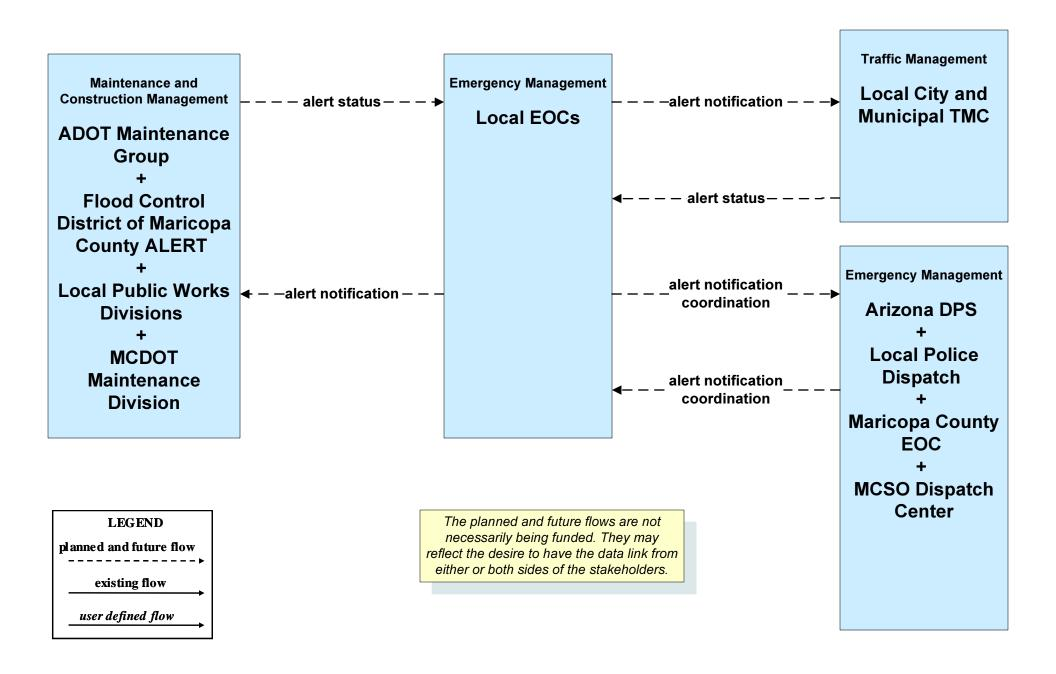




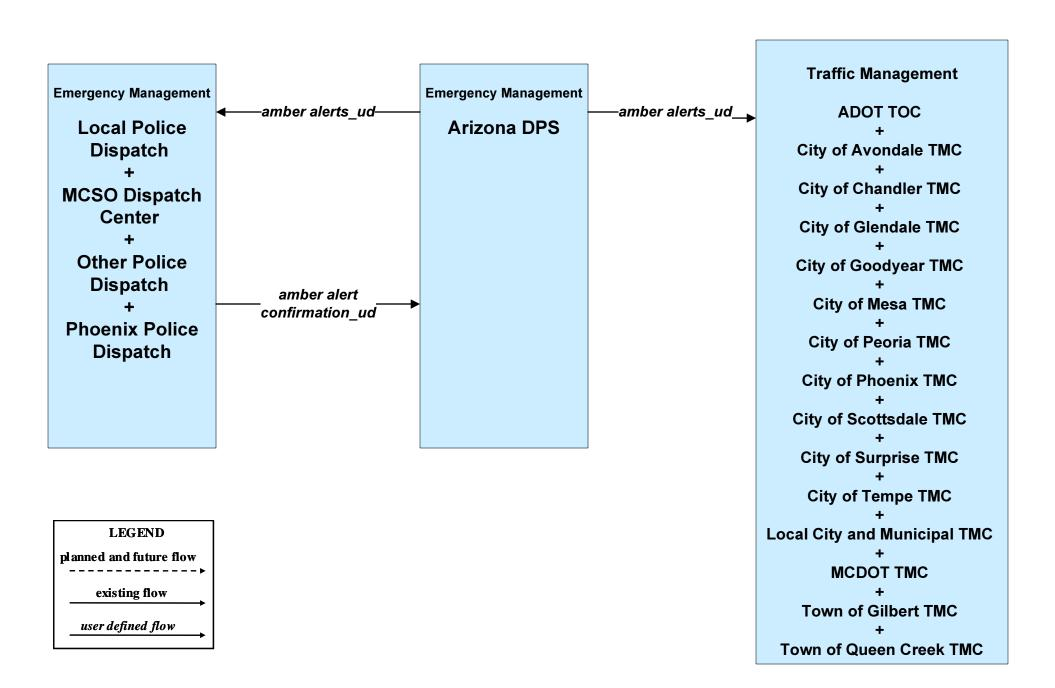
#### EM06 - Wide-Area Alert Maricopa County



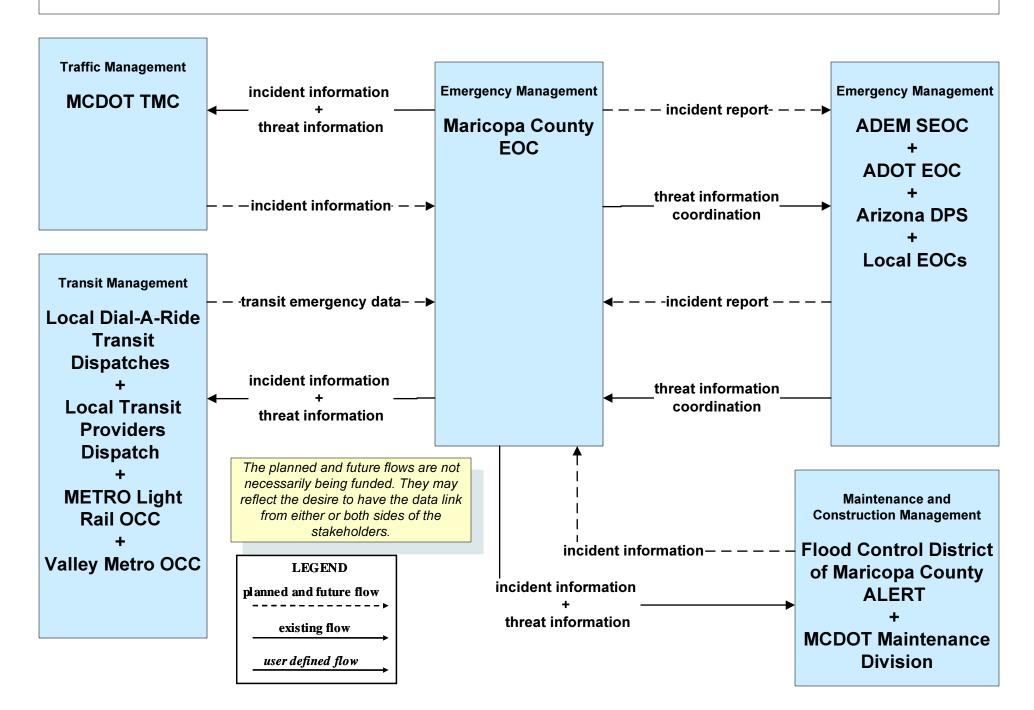
#### EM06 - Wide-Area Alert Local EOCs - Generic



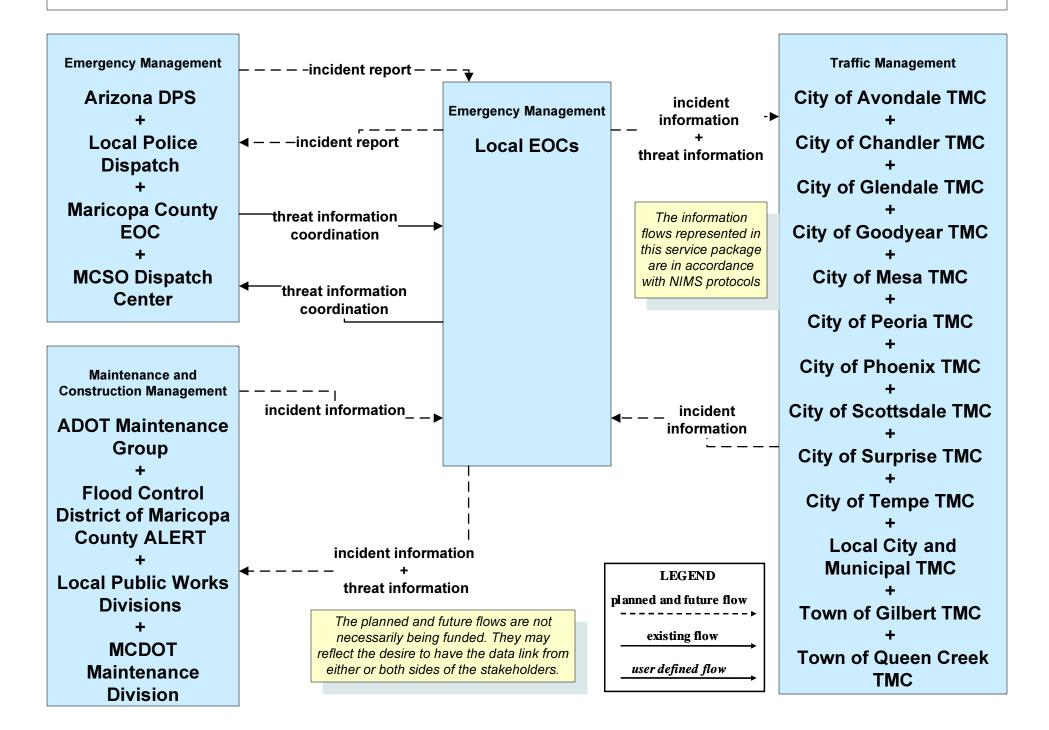
#### EM06 - Wide-Area Alert Amber Alerts



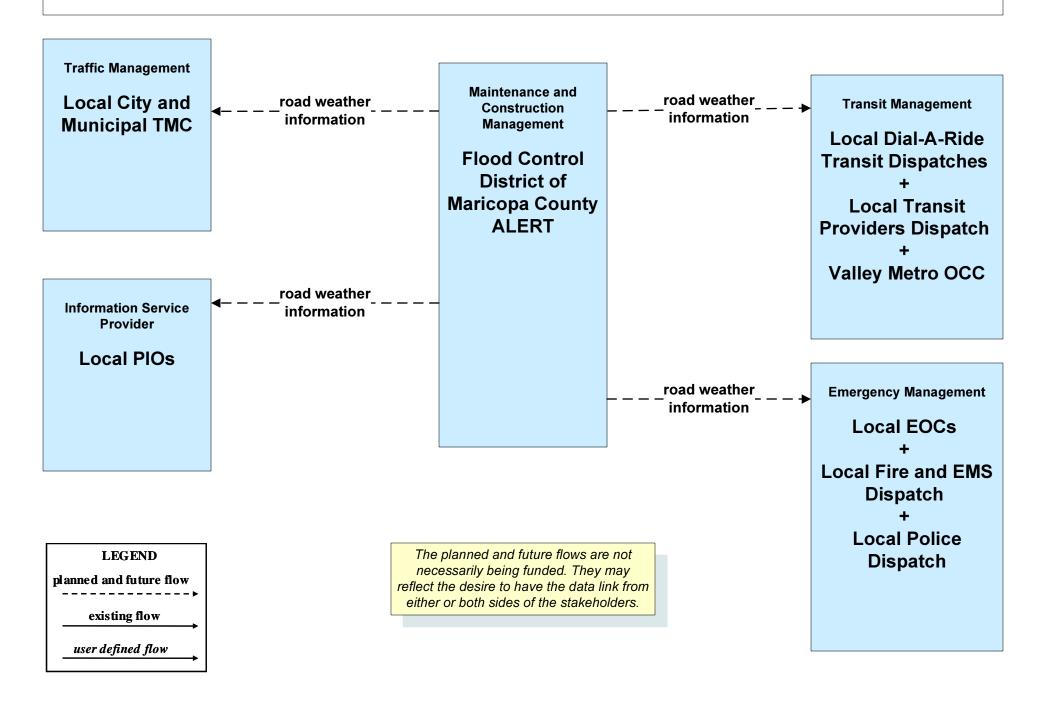
#### EM07 - Early Warning System Maricopa County EOC



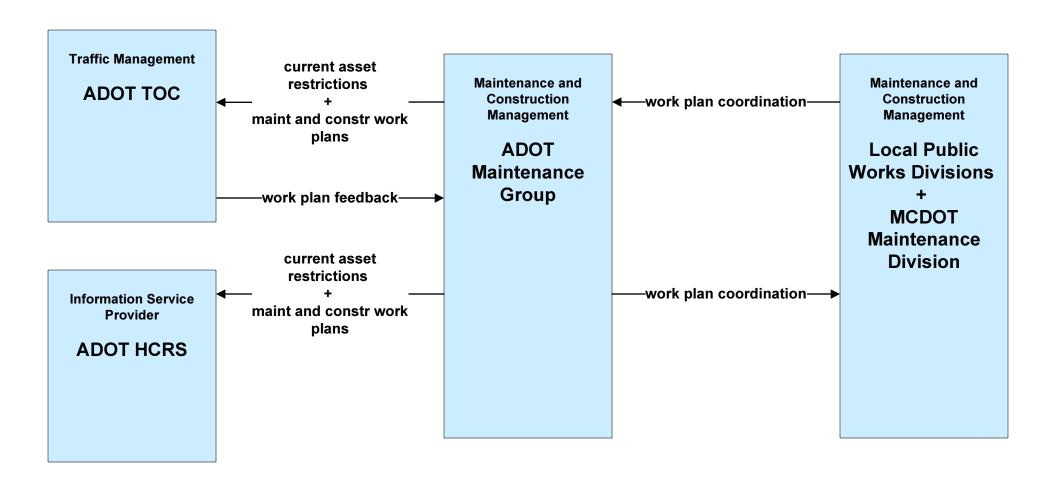
### EM07 - Early Warning System Local EOCs

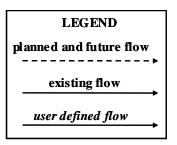


# MC04 - Weather Information Processing and Distribution Flood Control District of Maricopa County – Local Cities and Municipalities - Generic

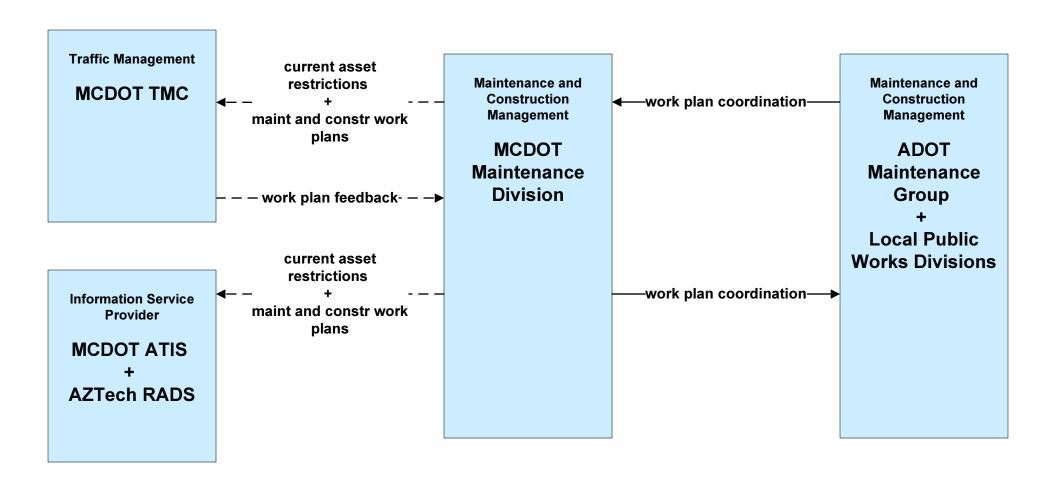


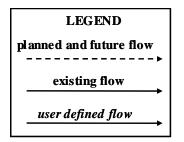
### MC10 - Maintenance and Construction Activity Coordination Arizona DOT





#### MC10 - Maintenance and Construction Activity Coordination Maricopa County





# MC10 - Maintenance and Construction Activity Coordination Local Cities and Municipalities

